Houston Pilots Forecast Package

Updated: 10:05 PM CT

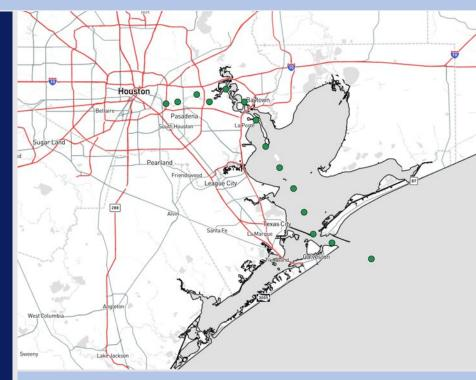
Friday, June 20, 2025





Weather Headlines

- Isolated showers and storms possible today.
 Scattered showers possible on Monday through 8PM.
- ➤ Scattered showers and storms are expected from 3PM 7PM Sunday. A few storms may contain frequent lightning, hail, and wind gusts of 30 40 kts.
- ➤ Wind gusts out of the SE of 20+ kts will be possible for all stations S of Morgan's Point Sunday.
- Waves will be a bit choppy around the Boarding Station at 3 ft through SUN PM.



Current Radar: 10:00 PM CT



As always, please do not hesitate to reach out to us with any forecast questions at (317)-560-8122. Press 1 for forecast questions.

You can also access real-time forecast updates and 24/7 meteorological chat assistance on your <u>Clarity</u> app. Click <u>here</u> for login assistance.

Houston Pilots Visibility Chart (miles)





Forecast Confidence

Above Normal



Below Normal

Visibility	Sat 12 am	Sat 1 am	Sat 2 am	Sat 3 am	Sat 4 am	Sat 5 am	Sat 6 am	Sat 7 am	Sat 8 am	Sat 9 am	Sat 10 am	Sat 11 am	Sat 12 pm	Sat 1 pm	Sat 2 pm	Sat 3 pm	Sat 4 pm	Sat 5 pm	Sat 6 pm	Sat 7 pm	Sat 8 pm	Sat 9 pm	Sat 10 pm	Sat 11 pm
Houston Pilots N - 610 Bridge	10	10	10	10	10	10	10	10	10	10	10	10	10	10	10	10	10	10	10	10	10	10	10	10
Houston Pilots M - Kinder 1	10	10	10	10	10	10	10	10	10	10	10	10	10	10	10	10	10	10	10	10	10	10	10	10
Houston Pilots L - Greens Bayou	10	10	10	10	10	10	10	10	10	10	10	10	10	10	10	10	10	10	10	10	10	10	10	10
Houston Pilots K - Shell Crude	10	10	10	10	10	10	10	10	10	10	10	10	10	10	10	10	10	10	10	10	10	10	10	10
Houston Pilots J - Lynchburg Ferries	10	10	10	10	10	10	10	10	10	10	10	10	10	10	10	10	10	10	10	10	10	10	10	10
Houston Pilots I - Exxon 3	10	10	10	10	10	10	10	10	10	10	10	10	10	10	10	10	10	10	10	10	10	10	10	10
Houston Pilots H - Morgans Point	10	10	10	10	10	10	10	10	10	10	10	10	10	10	10	10	10	10	10	10	10	10	10	10
Houston Pilots G - 75/76	10	10	10	10	10	10	10	10	10	10	10	10	10	10	10	10	10	10	10	10	10	10	10	10
Houston Pilots F - 63/64	10	10	10	10	10	10	10	10	10	10	10	10	10	10	10	10	10	10	10	10	10	10	10	10
Houston Pilots E - 51/52	10	10	10	10	10	10	10	10	10	10	10	10	10	10	10	10	10	10	10	10	10	10	10	10
Houston Pilots D - 37/38	10	10	10	10	10	10	10	10	10	10	10	10	10	10	10	10	10	10	10	10	10	10	10	10
Houston Pilots C - 25/26	10	10	10	10	10	10	10	10	10	10	10	10	10	10	10	10	10	10	10	10	10	10	10	10
Houston Pilots B - 11/12	10	10	10	10	10	10	10	10	10	10	10	10	10	10	10	10	10	10	10	10	10	10	10	10
Houston Pilots A - 1 & 2 Bravo	10	10	10	10	10	10	10	10	10	10	10	10	10	10	10	10	10	10	10	10	10	10	10	10

NOTE: This is automated data that may/may not agree with the official BAM thinking that's found on the daily slides or special visibility report slides. This data should be used as a guide only

Houston Pilots Wind Chart





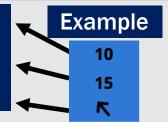
Forecast Confidence



Sustained Wind 10 Knots

Gusts 15 Knots

Wind from the SE



Wind	Sat 12 am	Sat 1 am	Sat 2 am	Sat 3 am	Sat 4 am	Sat 5 am	Sat 6 am	Sat 7 am	Sat 8 am	Sat 9 am	Sat 10 am	Sat 11 am	Sat 12 pm	Sat 1 pm	Sat 2 pm	Sat 3 pm	Sat 4 pm	Sat 5 pm	Sat 6 pm	Sat 7 pm	Sat 8 pm	Sat 9 pm	Sat 10 pm	Sat 11 pm			
Houston Pilots N - 610 Bridge	8	7	7	6	6	6	6	6	6	6	7	8	9	10	10	10	10	12	12	12	10	10	9	8			
	15	14	14	13	13	13	12	12	10	13	14	16	18	20	22	22	23	23	23	22	21	20	17	16			
	~	1	1	1	1	1	1	1	1	1	1	个	个	个	*	*	*	*	7	*	*	*	K	~			
Houston Pilots M - Kinder 1	8	7	7	6	6	6	6	6	6	6	7	8	9	10	10	10	10	12	12	12	10	10	8	8			
	15	14	14	13	13	13	12	12	10	13	14	16	18	20	22	22	22	23	22	22	20	20	17	16			
	1	*	1	1	1		1	1	T	1	<u> </u>	1	1	1	*	*	*	*	Λ.	~	7	1	~	*			
Houston Pilots L - Greens Bayou	7	7	6	6	6	6	6	6	5	6	7	8	9	10	10	10	12	12	12	10	10	9	8	8			
	15 /r	14	13 1	13 1	13	13	12 ↑	12 1	10	12	14	16 ጥ	17 ^	20 /\fr	21	22 /\(\(\tau\)	22 *	22 /\(\(\)	22 /\(\(\sigma\)	22 /\(\(\sigma\)	20 /<	18 / <u>~</u>	17 /5	15			
	7	7	7	-1	-(-1			-1	6	7	8	9	10	10		12	12	12		10	9	- 7	-\			
Houston Pilots K - Shell Crude	15	14	13	13	13	13	6 12	6 12	10	13	14	16	17	20	21	10 22	22	22	22	10 21	20	18	17	15			
Houston Filots R - Shell Clude	A-	1 ²²	4	A	13 14	13 4	12 A	12 1	A	13 1	14	· ·	4	20 15	4	× ×	× ×	7	7	7	70	7	5	7			
	7	6	6	6	6	6	6	5		6	6	8	9	10	10	10	12	12	12	10	10	9	8	8			
Houston Pilots J - Lynchburg Ferries		14	13	13	13	13	10	10	10	12	13	16	17	20	21	22	22	22	22	21	20	18	17	15			
	Λ.	1	1	4	· ·	·~	· ·	· ·	· ·	· ·	· ·	·~	Ϋ́	4	4	7	K	R	~	~	7	~	K	~			
Houston Pilots I - Exxon 3	12	12	12	10	10	10	10	9	9	9	10	10	12	12	13	13	14	14	15	15	14	14	13	13			
	17	17	17	16	16	16	15	15	14	15	15	17	18	20	21	22	22	23	22	22	21	20	18	17			
	4	Ŷ	Ŷ	4	1	1	1	1	1	1	^	4	7	4	K	K	K	K	K	~	K	K	7	15			
Houston Pilots H - Morgans Point	13	12	12	12	10	10	10	9	9	10	10	10	12	12	13	13	14	14	14	14	14	13	13	13			
	17	17	17	16	16	16	15	15	14	15	15	17	18	20	21	22	22	22	22	22	20	20	18	17			
	ተ	4	4	4	1	个	1	个	1	个	ተ	个	7	4	7	7	K	K	~	7	7	4	7	7			
	13	13	13	13	13	13	13	12	10	10	12	12	12	13	13	13	14	14	15	15	15	14	14	13			
Houston Pilots G - 75/76	20	20	20	20	18	17	17	16	16	17	17	17	20	20	22	22	22	23	23	22	21	21	20	20			
	*	4	4	4	1	个	1	个	个	个	个	个	~	*	N,	K	K	~	K	~	~	~	K	~			
	13	13	14	13	13	13	13	12	12	12	12	12	12	13	13	13	13	14	14	14	14	14	14	13			
Houston Pilots F - 63/64	20	20	20	20	18	18	17	17	17	17	17	17	20	20	21	22	22	22	22	22	20	21	20	20			
	*	个	1	1	1	<u> </u>	1	1	1	1	^	个	*	1	1	7	~	~	~	~	~	~	~	7			
	14	14	14	14	14	13	13	13	13	12	13	13	13	13	13	13	13	13	14	14	14	14	14	14			
Houston Pilots E - 51/52	20	20	21	20	20	18	18	17	17	17	18	18	20	20	21	21	22	21	21	21	20	20	20	20			
	Λ	*	^	↑	1	<u> </u>	<u> </u>	<u>↑</u>	<u>^</u>	1	<u>^</u>	1	1	1	*	~	Λ.	Α	~	*	~	~	Λ.	~			
Hauston Bilata D. 27/38	13	14	14	14	14	14	13	13	13	13	13	13	13	13	13	13	13	13	13	13	14	14	13	13			
Houston Pilots D - 37/38	20 1	20 *	21 1	20 1	20 1	20 1	18 1	18 ↑	17 ↑	17	18 ↑	18 소	20 1	20	21 ^	21 ^	21 *	21 *	21 /5	21	20 /<	20 /<	18 <i>I</i> Ç	20			
	13			_	13		13	T 13	T 12	12		13	13		13	13	13	-		~		13	13	*			
Houston Pilots C - 25/26	18	13 20	13 20	13 20	18	13 18	18	13		12 17	12 18	13	13	13 20	13 20	13 20	13 20	13 20	13	13 20	13 20	13 20	18	13 18			
	18	20 1	20 1	ተ	18 个	18 个	18 ↑	17 1	17 T	1'/ 1	18 1	4	18 1	20 1	20 1	20 1	20 1	20 1	20 /\(\sigma	20 /s	20 /s	20 / C	78	76			
	12	12	12	12	12	12	12	10	10	10	10	10	12	12	12	12	12	13	13	13	12	12	12	12			
Houston Pilots B - 11/12	18	18	20	20	18	18	17	17	17	17	17	17	17	18	18	18	18	18	18	18	18	18	17	18			
Ned3coll 1 lloc3 B - 1 ll 12	^	\ \	<u>ν</u>	4	· "	\ \rac{10}{4}	Ϋ́	*	Α	一	*	· ·	4	^	۸	۸.	Λ.	Λ.	R	7	70	Α.	75	- T			
	14	14	15	15	14	14	14	13	13	13	12	12	12	12	12	12	12	12	13	13	13	13	13	13			
Houston Pilots A - 1 & 2 Bravo	20	21	21	20	20	20	20	18	17	17	17	17	17	17	17	17	18	18	18	18	20	20	18	20			
	4	4	4	4	4		1	1	1	1	4	1	7	7	7	~	~	~	7	~	7	7	~	~			

NOTE: This is automated data that may/may not agree with the official BAM thinking that's found on the daily slides.

This data should be used as a guide only.

Houston Pilots: SAT. 6/21/2025





Forecast Discussion

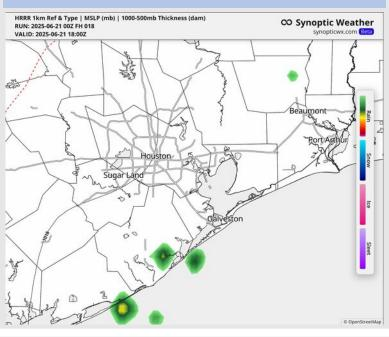
Precip: Dry conditions favored outside of isolated showers/storms from 3AM – 7AM and from 12 PM – 8 PM.

Wind: Winds will be from the SE today. N of Morgan's Point: Winds will be at 5 – 12 kts. S of Morgan's Point: Winds will at 9 - 16 kts.

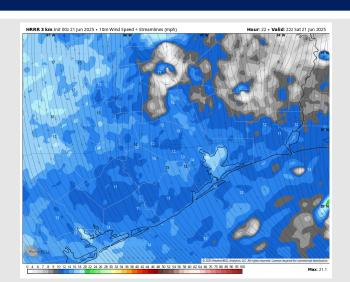
High Temps: N of Morgan's Point: Mid 90s F. S of Morgan's Point: Mid to Upper 80s F.

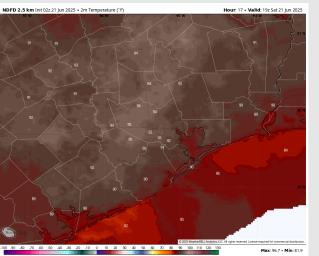
Visibility: No visibility concerns today.

Precip Image: 1 PM CT



Wind Speed: 5 PM CT





High Temps Today

Houston Pilots: SUN. 6/22/2025





Forecast Discussion

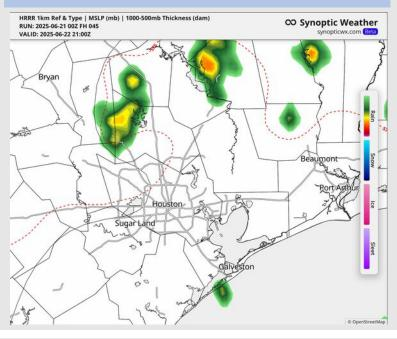
Precip: Scattered showers and storms are expected from 3PM – 7PM Sunday. Potential for storm coverage to stay North. A few storms may contain frequent lightning, hail, and wind gusts of 30 – 40 kts.

Wind: Winds will be out of the SE Sunday. N of Morgan's Point: Winds will be at 5 – 12 kts. S of Morgan's Point: Winds will be 11 – 17 kts. Wind gusts of 20 kts will be possible for all stations S of Morgan's Point.

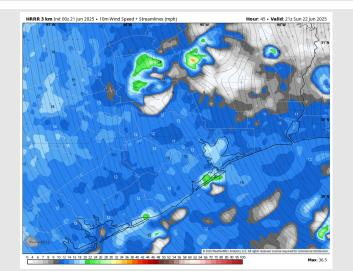
High Temps: N of Morgan's Point: Mid 90s F. S of Morgan's Point: Low 90s F.

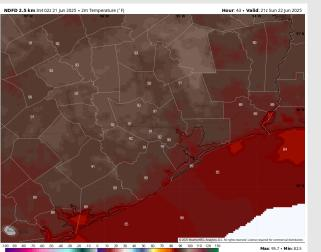
Visibility: No fog concerns Sunday, however, a few downpours may limit visibility.

Precip Image: 4 PM CT



Wind Speed: 4 PM CT





High Temps Sunday

Houston Pilots: Mon 6/23/2025





Forecast Discussion

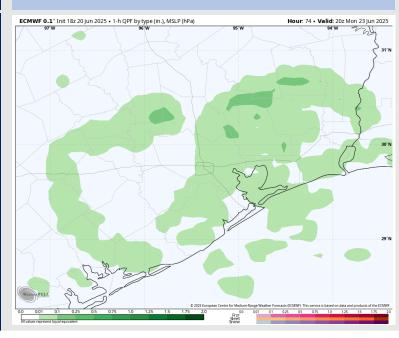
Precip: Scattered showers will be possible through 8PM. Then dry conditions favored for the remainder of the night Monday.

Wind: Winds are from the S/SE. N of Morgan's Point: Winds will be at 4 - 10 kts. S of Morgan's Point: Winds will be at 8 – 14 kts throughout the day.

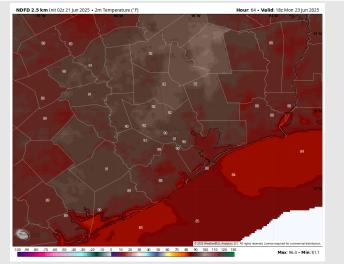
High Temps: N of Morgan's Point: Lower 90s F. S of Morgan's Point: Mid to Upper 80s F.

Visibility: No visibility concerns Monday.

Precip Image: 3 PM CT



Wind Speed: 4 PM CT

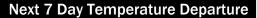


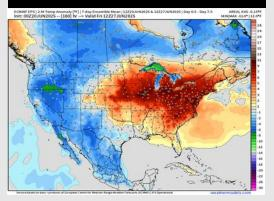
High Temps Monday

Houston Pilots: 6/21/25

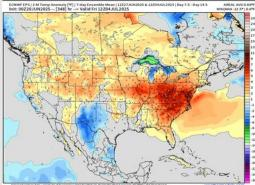








8-14 Day Temperature Departure



15-30 Day Temperature Departure

UPDATED 6/20/25

WEEK'S 3/4 TEMP DEPARTURE | PREPARED BY: KIPPER FORECAST RISK

COURTENT PREVIOUS

CONFIDENCE


CONFIDENCE

CONFIDENCE

CONFIDENCE

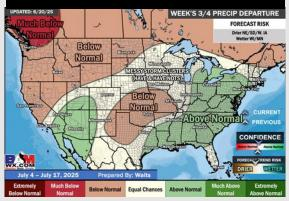
Next 7 Day Total Precipitation











- Temps are expected to be near normal the next 7 days. Scattered rain chances expected early to mid next week. Heavy downpours and strong to severe storms will be possible at times.
- Near normal temps and rainfall is favored for days 8 14.
- Near normal temperatures are favored into early July along with slightly above normal rainfall chances.