## **Houston Pilots Forecast Package**

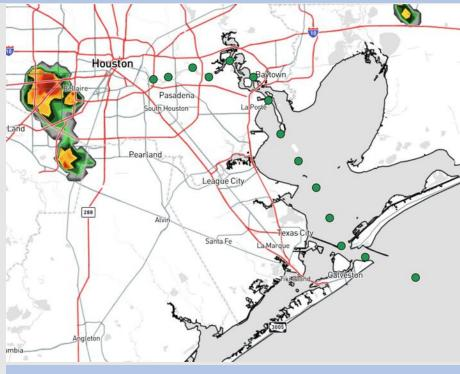
Updated: 1:15 PM CT

Tuesday, June 3, 2025

Forecaster: Hope Kleitsch

### **Weather Headlines**

- Only low-end rain chances favored over the next 72 hours, with majority of coverage missing Stations.
- Wind gusts of 20 23 MPH will be possible through Wednesday AM.



**Current Radar: 1:15 PM CT** 



As always, please do not hesitate to reach out to us with any forecast questions at (317)-560-8122. Press 1 for forecast questions.

You can also access real-time forecast updates and 24/7 meteorological chat assistance on your Clarity app. Click here for login assistance.

### **Houston Pilots Visibility Chart (miles)**





#### **Forecast Confidence**

Above Normal



					Normal								No	rmal										
Visibility	Tue 3 pm	Tue 4 pm	Tue 5 pm	Tue 6 pm	Tue 7 pm	Tue 8 pm	Tue 9 pm	Tue 10 pm	Tue 11 pm	Wed 12 am	Wed 1 am	Wed 2 am	Wed 3 am	Wed 4 am	Wed 5 am	Wed 6 am	Wed 7 am	Wed 8 am	Wed 9 am	Wed 10 am	Wed 11 am	Wed 12 pm	Wed 1 pm	Wed 2 pn
Houston Pilots N - 610 Bridge	10	10	10	10	10	10	10	10	10	10	10	10	10	10	10	10	10	10	10	10	10	10	10	10
Houston Pilots M - Kinder 1	10	10	10	10	10	10	10	10	10	10	10	10	10	10	10	10	10	10	10	10	10	10	10	10
Houston Pilots L - Greens Bayou	10	10	10	10	10	10	10	10	10	10	10	10	10	10	10	10	10	10	10	10	10	10	10	10
Houston Pilots K - Shell Crude	10	10	10	10	10	10	10	10	10	10	10	10	10	10	10	10	10	10	10	10	10	10	10	10
Houston Pilots J - Lynchburg Ferries	10	10	10	10	10	10	10	10	10	10	10	10	10	10	10	10	10	10	10	10	10	10	10	10
Houston Pilots I - Exxon 3	10	10	10	10	10	10	10	10	10	10	10	10	10	10	10	10	10	10	10	10	10	10	10	10
Houston Pilots H - Morgans Point	10	10	10	10	10	10	10	10	10	10	10	10	10	10	10	10	10	10	10	10	10	10	10	10
Houston Pilots G - 75/76	10	10	10	10	10	10	10	10	10	10	10	10	10	10	10	10	10	10	10	10	10	10	10	10
Houston Pilots F - 63/64	10	10	10	10	10	10	10	10	10	10	10	10	10	10	10	10	10	10	10	10	10	10	10	10
Houston Pilots E - 51/52	10	10	10	10	10	10	10	10	10	10	10	10	10	10	10	10	10	10	10	10	10	10	10	10
Houston Pilots D - 37/38	10	10	10	10	10	10	10	10	10	10	10	10	10	10	10	10	10	10	10	10	10	10	10	10
Houston Pilots C - 25/26	10	10	10	10	10	10	10	10	10	10	10	10	10	10	10	10	10	10	10	10	10	10	10	10
Houston Pilots B - 11/12	10	10	10	10	10	10	10	10	10	10	10	10	10	10	10	10	10	10	10	10	10	10	10	10
Houston Pilots A - 1 & 2 Bravo	10	10	10	10	10	10	10	10	10	10	10	10	10	10	10	10	10	10	9	10	10	10	10	10

NOTE: This is automated data that may/may not agree with the official BAM thinking that's found on the daily slides or special visibility report slides. This data should be used as a guide only

### **Houston Pilots Wind Chart**





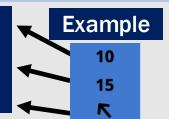
#### **Forecast Confidence**



**Sustained Wind 10 Knots** 

**Gusts 15 Knots** 

Wind from the SE



Wind	Tue 3 pm	Tue 4 pm	Tue 5 pm	Tue 6 pm	Tue 7 pm	Tue 8 pm	Tue 9 pm	Tue 10 pm	Tue 11 pm	Wed 12 am	Wed 1 am	Wed 2 am	Wed 3 am	Wed 4 am	Wed 5 am	Wed 6 am	Wed 7 am	Wed 8 am	Wed 9 am	Wed 10 am	Wed 11 am	Wed 12 pm	Wed 1 pm	Wed 2 pm
Houston Pilots N - 610 Bridge	13 25 K	13 26 K	13 25 K	13 26 /<	13 26 /5	13 25 K	12 23 K	10 22 /5	10 20	9 18 尺	8 16 5	7 15 K	6 13 K	6 13 /<	6 12	6 10 K	5 9 <b>K</b>	5 9 K	5 9 K	5 9 17	6 9 7	6 12 (5	6 12 <i>F</i> C	6 13 ~
Houston Pilots M - Kinder 1	13 25	13 26	13 25 F	13 26   <b>R</b>	13 26 <i>K</i>	13 24 	12 23 K	10 22 /5	10 20	9 18 K	8 16   <b>K</b>	7 15 K	6 13 K	6 13 K	6 12 F	6 10 K	5 9 K	5 9 K	5 9 K	5 9 <i>K</i>	6 10 7	5 12 17	6 13 <i>F</i>	7 13
Houston Pilots L - Greens Bayou	13 25 K	13 25	13 25 IÇ	14 26 K	13 25 	13 24   <b>K</b>	12 23  Ç	10 21 	9 20 K	8 18 尺	8 16	7 15 (5	6 13 /\(\cappa_	6 12 17	6 12 /\(\sigma	6 10 K	5 9 K	5 9 K	5 9 •	5 9 17	6 10 /\(\sigma	6 12 5	6 13 <i>F</i> C	7 13 K
Houston Pilots K - Shell Crude	13 25	13 25	13 25 K	14 25	13 25 K	13 24	12 22 K	10 21	10 20	9 18	8 16	7 15 4	7 13 K	6 13 <i>R</i>	6 12 <i>F</i> C	6 10 K	5 9 K	5 9 4	5 9 K	5 9 K	6 10 <i>R</i>	6 12 5	6 13 <i>R</i>	7 13 K
Houston Pilots J - Lynchburg Ferries	13 24  \$	14 25	14 25	14 26	13 25 5	13 23	10 22  \$	10 21	9 18	8 17 5	8 16 /5	7 15 45	6 13 -<	6 12 /5	6 12	5 9	5 9	3 9 /5	3 8	5 8 /(	6 9 <b>/</b> \(\(\sigma\)	6 12 ~	7 13 45	7 13
Houston Pilots I - Exxon 3	15 24	16 25	16 25	16 25	16 25	16 24	15 23 K	15 22	15 21	14 21	13 18	12 17 7	10 16	10 15 - 7	9 14	8 13	8 12 5	7 10 %	7 10 5	7 10 K	7 12	8 13	8 14	8 14
Houston Pilots H - Morgans Point	15 24	16 25	16 25	16 25	16 25	16 24	15 23	15 22	15 21	14 21	13 18	13 17	12 16	10 15	10 14	8 13	8 12	8 10 75	7 10	7 10	7 12	8 13	8 14	8 15
Houston Pilots G - 75/76	16 25	16 26	17 26	17 26	17 26	17 25	17 24	16 24	16 23	15 22	15 22	14 20	13 20	13 18	12 16	10 15	10 14	9 13	8 13	8 13	8 13	B 13	8 15	9 16
Houston Pilots F - 63/64	16 25	16 26	17 26	17 26	17 26	16 24	16 24	16 23	15 23	15 22	15 22	14 20	13 20	13 18	12 17	10 15	10 14	9 13	8 13	8 13	8 13	8 13	8 15	9 16
Houston Pilots E - 51/52	16 25	16 25	17 25	17 25	17 25	16 24	16 24	16 23	16 23	15 22	15 22	15 21	14 20	13 18	13 17	10 16	10 15	9	9	8 13	8 13	9	9 15	ام 9 16
Houston Pilots D - 37/38	15 24	16 25	16 25	16 25	16 25	16 23	16 23	16 23	15 23	15 22	尺 15 22	15 21	14 20	13 18	13 17	10 16	10 15	9	9	8 13	8 13	9	<i>P</i> ( 9 15	ابر 9 15
Houston Pilots C - 25/26	15 24	16 24	16 24	16 24	16 24	15 23	15 22	15 22	15 22	15 22	15 21	14 20	13 18	13 18	12 17	10 16	10 14	9	8 13	8 13	8 13	А; В 13	8 15	9 14
Houston Pilots B - 11/12	15 23	15 23	15 23	15 23	75 23	15 22	14 22	14 22	14 21	13 21	13 20	7 13 20	12 18	10 17	个 10 16	10 15	7 9 14	77 8 13	8 13	8 13	Λ 8 12	8 13	8 14	/\(\cap \)
Houston Pilots A - 1 & 2 Bravo	15 22	15 23	15 23	15 23	15 23	16 23	16 23	16 23	15 23	15 22	15 22	75 15 22 FS	14 21	13 20	13 18	12 16	10 15	10 14	9 14	8 13	8 12	Λ'ς B 13	8 13	۸۲ 8 13

NOTE: This is automated data that may/may not agree with the official BAM thinking that's found on the daily slides.

This data should be used as a guide only.

### Houston Pilots: TUE. 6/3/2025





#### **Forecast Discussion**

**Precip:** Isolated showers will be possible through 5PM, however the majority of coverage likely stays to the West of Stations.

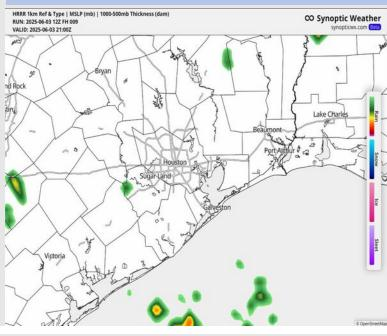
Wind: Winds will be out of the SE throughout the rest of the day. N of Morgan's Point: Winds will be at 5 - 10 kts. S of Morgan's Point: Winds will be at 13 - 18 kts. Intermittent wind gusts up to 23 kts in play for all Stations throughout the rest of the day.

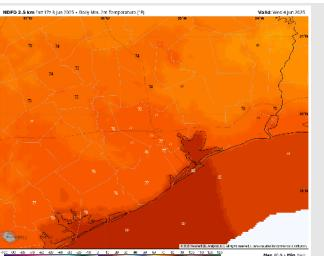
Low Temps: N of Morgan's Point: Upper 70s F. S of Morgan's Point: Near 80 F.

Visibility: No visibility concerns for today.

Wind Speed: 8 PM CT

#### Precip Image: 4 PM CT





**Low Temps WED AM** 

### Houston Pilots: WED. 6/4/2025





#### **Forecast Discussion**

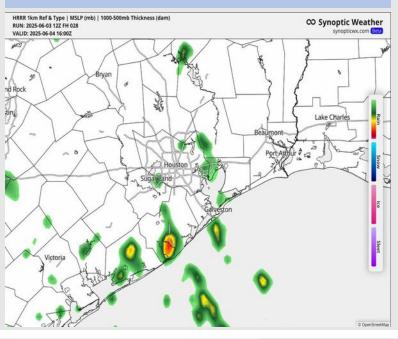
Precip: Scattered rain showers will be possible from 7AM to 5PM. The greatest coverage is currently favored to stay to the west of Stations. A few storms will be possible after 2PM, with lightning the main risk.

Wind: Winds will be out of the SE through Wednesday. N of Morgan's Point: Winds will be at 2 – 7 kts throughout Wednesday. S of Morgan's Point: Winds will at 12 – 17 kts will gradually decrease to 4 - 9 kts through 9 AM, settling there for the rest of the day. Wind gusts up to 20 kts will be possible for all Stations through 8AM.

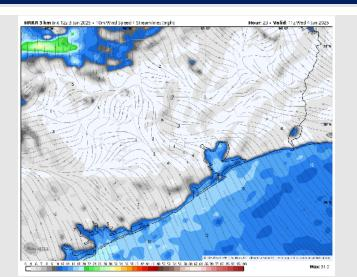
High Temps: N of Morgan's Point: Near 90 F. S of Morgan's Point: High 80s F.

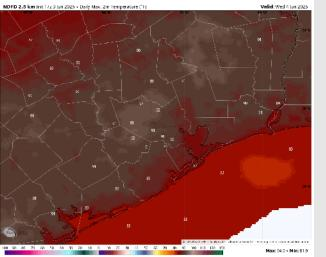
Visibility: No visibility concerns for Wednesday.

#### Precip Image: 11 AM CT



Wind Speed: 6 AM CT





High Temps Wednesday

### Houston Pilots: THU. 6/5/2025





#### **Forecast Discussion**

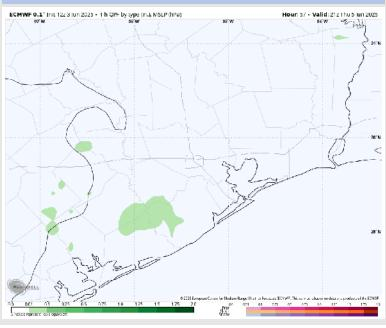
**Precip:** Favoring dry conditions for Thursday with coverage staying to the north and west of all Stations.

Wind: Winds will be generally out of the SE throughout the day. N of Morgan's Point: Winds will be at 2 - 7 kts. S of Morgan's Point: Winds will be at 4 – 9 kts.

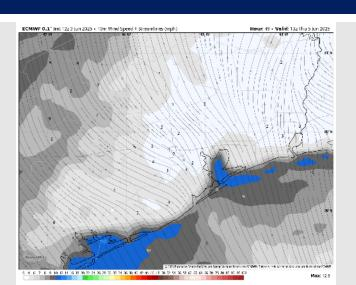
High Temps: N of Morgan's Point: Low 90s F. S of Morgan's Point: Upper 80s F.

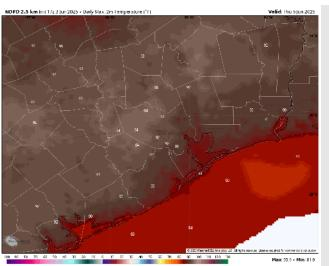
Visibility: No visibility concerns for Thursday.

# Precip Image: 4 PM CT



Wind Speed 8 AM CT





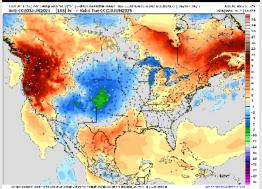
**High Temps Thursday** 

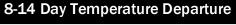
### **Houston Pilots: 6/3/25**

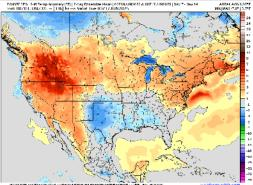




### Next 7 Day Temperature Departure



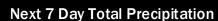


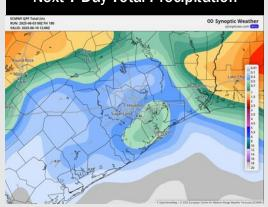


15-30 Day Temperature Departure

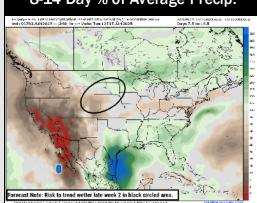
WEEK'S 3/4 TEMP DEPARTURE | PREPARED BY: WAL

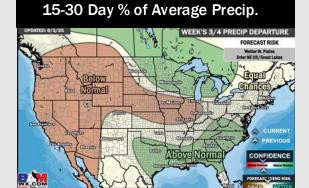












- > Temps are expected to be above normal the next 7 days. Isolated rain chances throughout the week, with the best chances arriving early next week.
- > Slightly below normal temps and above normal rainfall is favored for days 8 14.
- > Below normal temperatures are favored for mid to late June along with above normal rainfall chances.