Houston Pilots Forecast Package

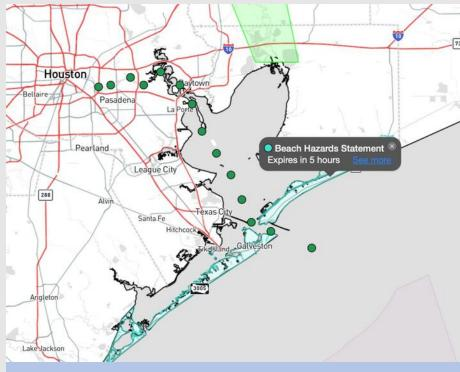
Updated: 3:15 PM CT

Thursday, May 15, 2025

Forecaster: Hope Kleitsch

Weather Headlines

- ➤ Choppy waters with 4' 5' waves at the Boarding Station will be possible throughout the end of the week and into the weekend.
- ➤ Light mist S. of Morgan's Point will reduce visibilities to 1 3 miles from 12AM to 7AM FRI.
- Wind gusts up to 25 kts will be possible over the next 72 hours.



Current Radar: 2:00 PM CT



As always, please do not hesitate to reach out to us with any forecast questions at (317)-560-8122. Press 1 for forecast questions.

You can also access real-time forecast updates and 24/7 meteorological chat assistance on your <u>Clarity</u> app. Click <u>here</u> for login assistance.

Houston Pilots Visibility Chart (miles)





Forecast Confidence

1 am

Fri

2 am

10

10

10

10

10

10

10

5.9

4.9

Above Normal

10 pm

Thu

5 pm

10

10

10

10

10

10

10

10

7.9

10

10

10

10

10

10

10

10

Visibility

Houston Pilots N - 610 Bridge

Houston Pilots M - Kinder 1

Houston Pilots L - Greens Bayou

Houston Pilots K - Shell Crude

Houston Pilots J - Lynchburg Ferries

Houston Pilots I - Exxon 3

Houston Pilots H - Morgans Point

Houston Pilots G - 75/76

Houston Pilots F - 63/64

Houston Pilots E - 51/52

Houston Pilots D - 37/38

Thu

6 pm

10

10

10

10

10

10

10

9

9

6.9

Thu

7 pm

10

10

10

10

10

10

10

7.9

7.9

6.9

6.9

Thu

8 pm

10

10

10

10

10

10

10

6.9

6.9

5.9

9 pm

10

10

10

10

10

9

9

5.9

5.9

4.9

7.9

7.9

6.9

6.9

5.9

Thu

11 pm

7.9

7.9

7.9

6.9

7.9

6.9

6.9

5.9

5.9

5.9

Fri

12 am

7.9

7.9

7.9

6.9

7.9

6.9

6.9

5.9

5.9

5.9

7.9

7.9

5.9

5.9

5.9



Fri

3 am

10

10

10

10

10

10

9

2.5

2.5

Fri

4 am

10

10

10

7.9

3.9

1.1

1.1

Fri

5 am

10

10

10

10

10

9

3.9

Fri

7 am

10

10

10

9

10

9

9

4.9

Fri

бam

10

7.9

3.9

Fri

9 am

6.9

6.9

6.9

6.9

6.9

6.9

5.9

2.9

Fri

8 am

6.9

6.9

6.9

6.9

2.9

Fri

10 am

7.9

7.9

6.9

6.9

6.9

6.9

3.9

2

Fri

12 pm

10

10

10

10

10

10

9

5.9

5.9

4.9

Fri

11 am

10

10

9

9

7.9

4.9

4.9

3.9

Fri

1 pm

10

10

10

10

10

10

10

6.9

5.9

5.9

5.9

Fri

2 pm

10

10

10

10

10

10

10

10

10

10

Fri

3 pm

10

10

10

10

10

10

10

10

10

9


Hauston Pilots C - 25/26	10	7.9	6.9	6.9	5.9	4.9	5.9	5.9	5.9	4.9	0.8	0.8	1.1	1.6	1.6	1.1	0.8	0.5	2	3.9	4.9	5.9	9	9
Houston Pilots B - 11/12	9	7.9	6.9	6.9	5.9	4.9	5.9	5.9	5.9	4.9	0.8	0.8	1.1	1.6	1.6	1.1	0.8	0.5	2	2.9	4.9	5.9	9	9
Houston Pilots A - 1 & 2 Bravo	5.9	4.9	4.9	3.9	3.9	3.9	4.9	4.9	4.9	4.9	0.8	0.8	0.8	1.1	1.6	0.8	8.0	0.3	1.6	2	2.9	2.9	9	9
NOTE: This is automated data that may/may not agree with the official BAM thinking that's found on the daily slides or special visibility report slides. This data should be used as a guide only														es										

Houston Pilots Wind Chart





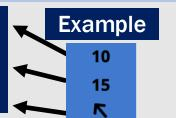
Forecast Confidence



Sustained Wind 10 Knots

Gusts 15 Knots

Wind from the SE



Wind	Thu 4 pm	Thu 5 pm	Thu 6 pm	Thu 7 pm	Thu 8 pm	Thu 9 pm	Thu 10 pm	Thu 11 pm	Fri 12 am	Fri 1 am	Fri 2 am	Fri 3 am	Fri 4 am	Fri 5 am	Fri 6 am	Fri 7 am	Fri 8 am	Fri 9 am	Fri 10 am	Fri 11 am	Fri 12 pm	Fri 1 pm	Fri 2 pm	Fri 3 pm
Houston Pilots N - 610 Bridge	14 30 ↑	14 29 个	14 28 ↑	14 28 个	13 24 T	12 24 ~	10 23 ~	10 22 ^	10 21 1	10 20 17	9 20 1	9 20 1	9 20 1	9 20 1	9 20 T	9 18 个	9 18 个	10 21 个	10 22 *	12 24 ↑	13 25 ↑	13 26 个	14 29 か	14 29 1
Houston Pilots M - Kinder 1	14 29 1	15 29 个	14 28 1	14 28	13 24 1	12 24 *	10 23	10 21 ~	10 21	10 20	9 20 1	9 20 1	9 20 1	9 20 个	9 20	9 18 ~	9 18 ተ	10 20	10 22 1	12 24 ↑	13 25 ↑	13 26 个	14 28 7	14 29 ↑
Houston Pilots L - Greens Bayou	14 29	14 28	14 28	14 26	13 24 1	12 23	10 22	10 21	10 21	10 20	9 18 1	18 1	9 18 ~	9 18 1	9 18	9 18 ~	9 18 个	10 20	10 21	12 23 ↑	13 25 ↑	13 26 个	14 28 个	14 28 ↑
Houston Pilots K - Shell Crude	14 28	14 28	14 26	14 26	13 24 1	12 23	10 22 1	10 21	10 21	9 20	9 18 1	9 18	9 18	9 20 个	9 20	9 18 1	9 18 个	10 20	10 21	12 23	13 25 ↑	13 26 小	14 26 个	14 28 ↑
Houston Pilots J - Lynchburg Ferries	15 28 小	15 28	15 26	14 26	13 24 ^	12 23	10 22 ^	10 21	10 21 ^	9 20	9 18	9 18	9 18	9 18 小	9 18	9 18	9 18	10 20 小	10 21	12 23 个	13 25	14 26 小	14 26	14 28
Houston Pilots I - Exxon 3	16 26 个	16 28	17 26	16 26	16 24 ^	15 23	15 22 ^	14 22	15 22 ^	14 21	14 21 1	14 21 1	14 21 *	14 21 个	14 21	14 20 个	13 20 ↑	14 21 小	15 22 ↑	15 23 个	15 24 ↑	15 25 个	15 26 ↑	16 26 个
Houston Pilots H - Morgans Point	16 26	16 26	17 26	16 25	15 24	15 23	15 22 ^	14 21	14 22 ^	14 21	14 21	14 21	14 21 ↑	14 21	14 21	13 20 1	13 20	14 21	14 22 ↑	15 23 ↑	15 24 ↑	15 25 小	15 25 ↑	15 26
Houston Pilots G - 75/76	16 28 个	17 28	17 26 4	17 26	16 24	16 24	15 23 *	15 23	15 23 ^	15 23 ^	15 23 1	15 23 ↑	15 23 ↑	15 23 ↑	15 23	15 22 ↑	15 22 †	15 23 个	15 23	16 24 ↑	16 25	16 26 个	16 26	16 26 个
Houston Pilots F - 63/64	16 26	16 25	16 26	16 25	15 24 ^	15 23	15 23 ^	15 22 ^	15 23 ^	15 23	15 23	16 23 ^	15 23 ↑	15 23 ↑	15 23	15 22 ↑	15 22 †	15 23	16 23	16 24 ↑	16 25	16 26 个	16 25	16 26 个
Houston Pilots E - 51/52	16 25	16 25	16 25	15 24 4	15 23	15 22	15 22 ~	15 22	16 23	16 23	16 23	16 23	16 23	16 23	16 23	15 23 ↑	15 22	15 23 ↑	16 23	16 24 ↑	16 25 ↑	16 25	15 25 ↑	15 25
Houston Pilots D - 37/38	16 24 ↑	15 24 1	15 24 ^	15 23	15 23 17	15 22	15 22 1	15 23	16 23 ^	16 23	16 23	16 23	16 23 ↑	16 23 ↑	16 23	16 23 个	15 23	15 23	15 23	16 24 ↑	16 25 ↑	15 25 小	15 25 ↑	15 25
Houston Pilots C - 25/26	15 24	15 23	15 24 ^	15 23	15 22 7	15 22	15 22	15 23	15 23	16 23	16 24	16 24	16 24 ↑	15 23	15 23	15 23 个	15 23	15 23	15 23	15 23	15 24 ↑	15 24 ↑	15 24 ↑	15 24 ↑
Houston Pilots B - 11/12	14 22 1	14 22	14 22 4	14 21	13 21	14 21	14 21 1	14 22	15 23 1	15 23	15 23	15 23	15 23	15 23	15 23	15 22 ↑	14 22 ↑	14 22 1	15 22 ↑	15 22	15 23	15 23 个	14 22 ↑	14 22 ↑
Houston Pilots A - 1 & 2 Bravo	13 21 个	13 22 17	13 21 4	14 21	15 22	15 22	16 23	16 24	17 24 4	17 25	17 25 1	17 25	17 24	17 24 1	17 24	16 24 ↑	16 24 1	15 23 1	15 23	15 23 ↑	15 23	15 23	14 22 个	14 21

NOTE: This is automated data that may/may not agree with the official BAM thinking that's found on the daily slides.

This data should be used as a guide only.

Houston Pilots: THU. 5/15/2025





Forecast Discussion

Precip: Favoring dry conditions for the rest of today.

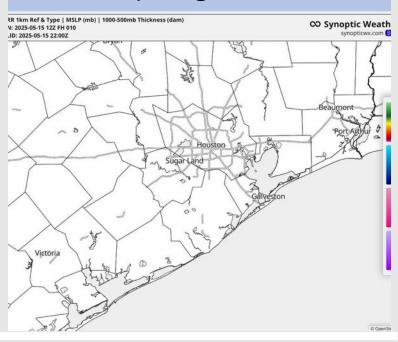
Wind: Winds will be out of the S/SSW for the rest of the day. N of Morgan's Point: Winds will be at 8 – 13 kts. S of Morgan's Point: Winds will be at 13 – 18 kts. Gusts up to 25 kts will be possible for all stations for the remainder of the PM.

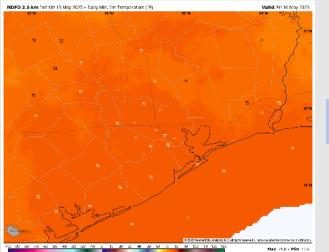
Low Temps: N of Morgan's Point: Mid 70s F. S of Morgan's Point: Mid 70s F.

Visibility: No visibility concerns the rest of today.

Wind Speed
6 PM CT

Precip Image: 6 PM CT





Low Temps FRI AM

Houston Pilots: FRI. 5/16/2025





Forecast Discussion

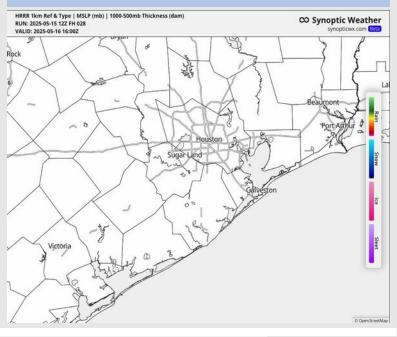
Precip: Some light mist/drizzle will be possible through 7AM for Stations S. of Morgan's Point. Dry conditions are then favored the rest of the day.

Wind: Winds will be out of the S for all of Friday. N of Morgan's Point: Winds will be at 8 – 13 kts for all of Friday. S of Morgan's Point: Winds will be at 13 – 18 kts for all of Friday. Wind gusts of 20 – 25 kts will be possible for ALL stations Friday.

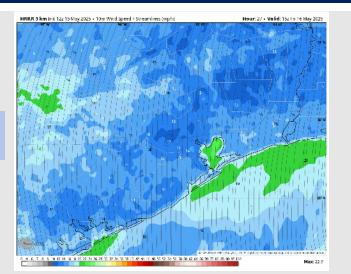
High Temps: N of Morgan's Point: Low 90s F. S of Morgan's Point: Mid 80s F.

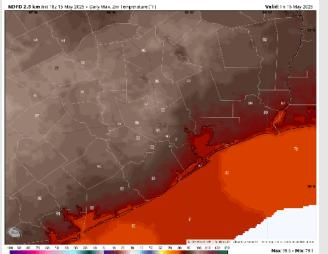
Visibility: Light mist for Stations S. of Morgan's Point may reduce visibilities to 1 – 3 miles.

Precip Image: 11 AM CT



Wind Speed: 12 PM CT





High Temps Friday

Houston Pilots: SAT. 5/17/2025



Precip Image: 5 PM CT



Forecast Discussion

Precip: Favoring dry conditions Saturday.

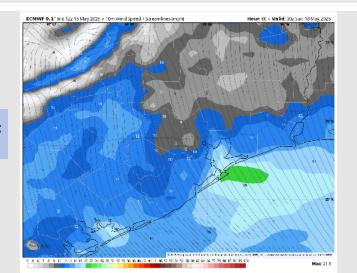
Wind: Winds will be out of the SSE throughout the day. N of Morgan's Point: Winds will be at 5 – 10 kts. S of Morgan's Point: Winds will be at 13 - 18 kts. Wind gusts up to 25 kts possible for ALL stations throughout the day.

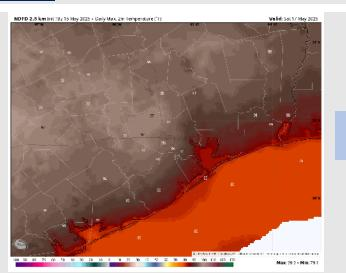
High Temps: N of Morgan's Point: Low 90s F. S of Morgan's Point: Mid 80s F.

Visibility: No visibility concerns Saturday.

ECMWF 0.1' Ing 18z 14 May 2025 • 1-h QPF by type (in.), MSLP (hPa) Hour. 76 • Valid: 22z Sat 17 May 2025 **ECMWF 0.1' Ing 18z 14 May 2025 • 1-h QPF by type (in.), MSLP (hPa) **ECMWF 0.1' Ing 18z 14 May 2025 • 1-h QPF by type (in.), MSLP (hPa) **ECMWF 0.1' Ing 18z 14 May 2025 • 1-h QPF by type (in.), MSLP (hPa) **ECMWF 0.1' Ing 18z 14 May 2025 • 1-h QPF by type (in.), MSLP (hPa) **ECMWF 0.1' Ing 18z 14 May 2025 • 1-h QPF by type (in.), MSLP (hPa) **ECMWF 0.1' Ing 18z 14 May 2025 • 1-h QPF by type (in.), MSLP (hPa) **ECMWF 0.1' Ing 18z 14 May 2025 • 1-h QPF by type (in.), MSLP (hPa) **ECMWF 0.1' Ing 18z 14 May 2025 • 1-h QPF by type (in.), MSLP (hPa) **ECMWF 0.1' Ing 18z 14 May 2025 • 1-h QPF by type (in.), MSLP (hPa) **ECMWF 0.1' Ing 18z 14 May 2025 • 1-h QPF by type (in.), MSLP (hPa) **ECMWF 0.1' Ing 18z 14 May 2025 • 1-h QPF by type (in.), MSLP (hPa) **ECMWF 0.1' Ing 18z 14 May 2025 • 1-h QPF by type (in.), MSLP (hPa) **ECMWF 0.1' Ing 18z 14 May 2025 • 1-h QPF by type (in.), MSLP (hPa) **ECMWF 0.1' Ing 18z 14 May 2025 • 1-h QPF by type (in.), MSLP (hPa) **ECMWF 0.1' Ing 18z 14 May 2025 • 1-h QPF by type (in.), MSLP (hPa) **ECMWF 0.1' Ing 18z 14 May 2025 • 1-h QPF by type (in.), MSLP (hPa) **ECMWF 0.1' Ing 18z 14 May 2025 • 1-h QPF by type (in.), MSLP (hPa) **ECMWF 0.1' Ing 18z 14 May 2025 • 1-h QPF by type (in.), MSLP (hPa) **ECMWF 0.1' Ing 18z 14 May 2025 • 1-h QPF by type (in.), MSLP (hPa) **ECMWF 0.1' Ing 18z 14 May 2025 • 1-h QPF by type (in.), MSLP (hPa) **ECMWF 0.1' Ing 18z 14 May 2025 • 1-h QPF by type (in.), MSLP (hPa) **ECMWF 0.1' Ing 18z 14 May 2025 • 1-h QPF by type (in.), MSLP (hPa) **ECMWF 0.1' Ing 18z 14 May 2025 • 1-h QPF by type (in.), MSLP (hPa) **ECMWF 0.1' Ing 18z 14 May 2025 • 1-h QPF by type (in.), MSLP (hPa) **ECMWF 0.1' Ing 18z 14 May 2025 • 1-h QPF by type (in.), MSLP (hPa) **ECMWF 0.1' Ing 18z 14 May 2025 • 1-h QPF by type (in.), MSLP (hPa) **ECMWF 0.1' Ing 18z 14 May 2025 • 1-h QPF by type (in.), MSLP (hPa) **ECMWF 0.1' Ing 18z 14 May 2025 • 1-h QPF by typ

Wind Speed: 7 PM CT



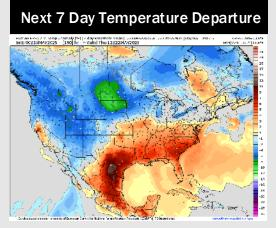


High Temps Saturday

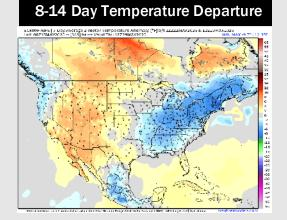
Houston Pilots: 5/15/25

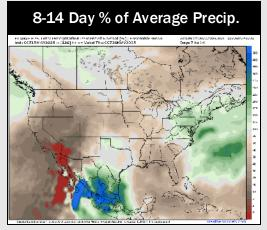




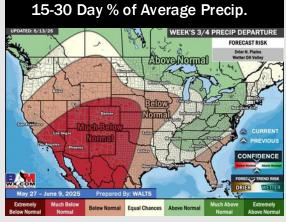












- > Temps are expected to be much above normal the next 7 days. Isolated rain chances possible early next week.
- ➤ Near normal temps and below normal rainfall is favored for days 8 14.
- Above normal temperatures and below normal precipitation chances are favored for the end of May/begin June.