Houston Pilots Forecast Package

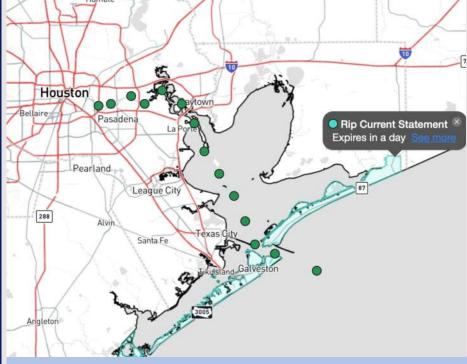
Updated: 6:00 PM CT Saturday, March 29, 2025

Forecaster: Tyler Riggles



Weather Headlines

- Light showers and pockets of drizzle will be possible throughout the day Sunday.
- Sea fog risks expected to begin at the Boarding Station tonight after 8 PM. See visibility slide for more info into Sunday afternoon!
- Monitoring for sea fog risks to return on Monday, however confidence is low in this risk.



Current Radar 6:00 PM CT



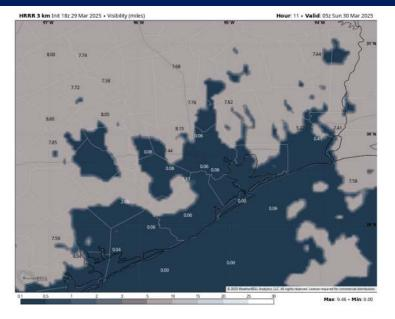
As always, please do not hesitate to reach out to us with any forecast questions at (317)-560-8122. Press 1 for forecast questions.

You can also access real-time forecast updates and 24/7 meteorological chat assistance on your <u>Clarity</u> app. Click <u>here</u> for login assistance.

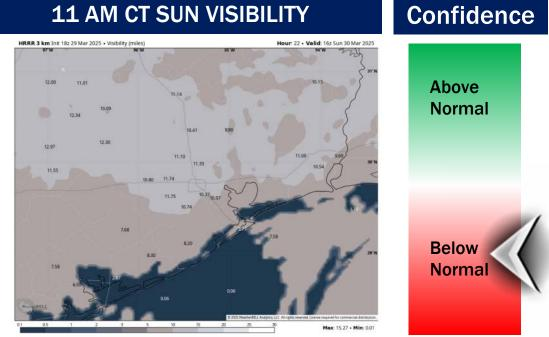
Houston Pilots Visibility Report



12 AM CT SUN VISIBILITY



11 AM CT SUN VISIBILITY



Watching for sea fog to form starting at the **Boarding Station** after 8 PM, gradually spreading North to include all Stations by midnight. Visibilities of less than 1 mile will be in play.

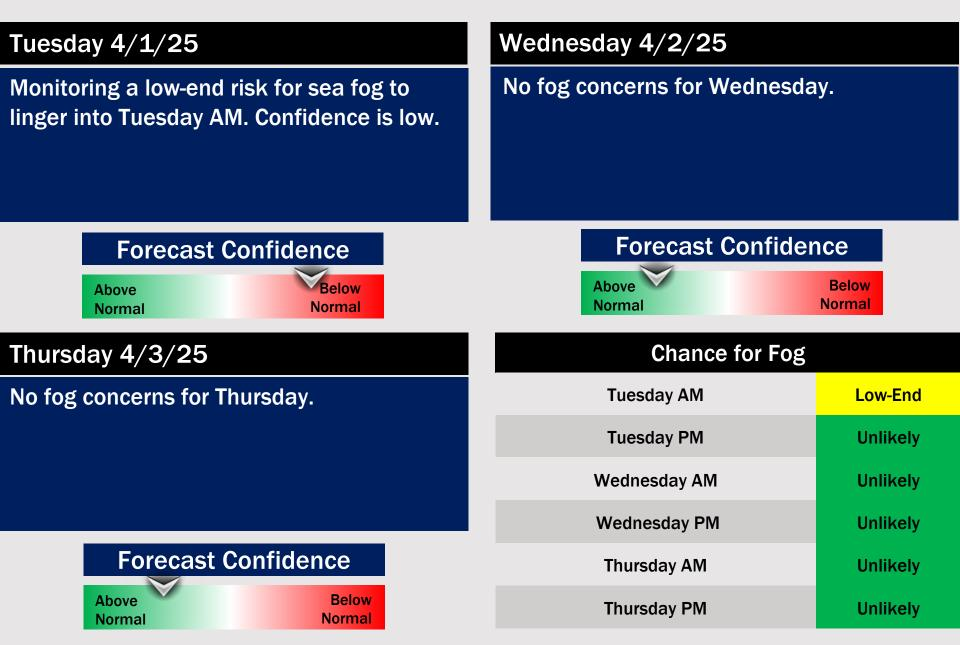
TIMEFRAME DISCUSSED	THREAT
8 PM SAT – 3 PM SUN	Low-Med

After 4 AM, sea fog risks will quickly clear out for Stations North of Station 51/52.

Patchy sea fog will remain in play for Station 51/52 through the Boarding Station until 3 PM, after which time sea fog is expected to clear out for all Stations until Monday.

Houston Pilots Extended Range Visibility Report





Houston Pilots Visibility Chart (miles)



						Forecast Confidence																		
							bove orma			Below Normal														
Visibility	Sat 7 pm	Sat 8 pm	Sat 9 pm	Sat 10 pm	Sat 11 pm	Sun 12 am	Sun 1 am	Sun 2 am	Sun 3 am	Sun 4 am	Sun 5 am	Sun 6 am	Sun 7 am	Sun 8 am	Sun 9 am	Sun 10 am	Sun 11 am	Sun 12 pm	Sun 1 pm	Sun 2 pm	Sun 3 pm	Sun 4 pm	Sun 5 pm	Sun 6 pm
Houston Pilots N - 610 Bridge	10	10	10	10	6.9	1.1	3.9	4.9	4.9	2	3.9	1.1	3.9	3.9	2.9	3.9	4.9	6.9	9	10	10	10	9	9
Houston Pilots M - Kinder 1	10	10	10	10	6.9	1.1	3.9	4.9	5.9	2	3.9	1.1	3.9	3.9	2.9	3.9	5.9	6.9	10	10	10	10	9	10
Houston Pilots L - Greens Bayou	10	10	10	6.9	1.6	1.1	2.9	3.9	5.9	2	3.9	0.5	3.9	3.9	2.9	3.9	5.9	8	10	10	10	10	10	10
Houston Pilots K - Shell Crude	10	10	10	6.9	1.6	1.1	3.9	3.9	5.9	2	3.9	0.5	3.9	3.9	2.9	3.9	5.9	8	10	10	10	10	10	10
Houston Pilots J - Lynchburg Ferries	10	10	10	6.9	1.6	1.1	0.8	3.9	4.9	0.8	0.8	1.1	3.9	3.9	2.9	3.9	5.9	8	10	10	10	10	10	10
Houston Pilots I - Exxon 3	10	10	10	1.6	1.6	1.1	0.8	1.1	0.5	0.5	0.8	0.5	3.9	3.9	2.9	3.9	5.9	8	10	10	10	10	10	10
Houston Pilots H - Morgans Point	10	10	10	1.1	1.6	1.1	0.5	0.5	0.5	0.3	0.3	0.5	3.9	3.9	2.9	3.9	5.9	8	10	10	10	10	10	10
Houston Pilots G - 75/76	10	10	10	1.1	1.6	1.1	0.5	0.5	0.5	0.3	0.3	0.5	0.8	4.9	2.9	3.9	4.9	6.9	9	10	9	7.9	6.9	8
Houston Pilots F - 63/64	10	10	10	1.1	1.6	1.1	0.5	0.5	0.5	0.3	0.5	1.1	3.9	4.9	2.9	3.9	4.9	6.9	9	10	9	6.9	6.9	8
Houston Pilots E - 51/52	10	10	4.9	1.1	1.6	1.1	0.5	0.3	0.5	0.3	0.5	0.8	3.9	4.9	2.9	3.9	4.9	6.9	6.9	9	6.9	6.9	6.9	5
Houston Pilots D - 37/38	10	10	4.9	1.1	1.6	4.9	0.5	0.3	0.3	0.5	0.5	0.8	3.9	4.9	2.9	3.9	4.9	6.9	6.9	9	6.9	6.9	6.9	4
Houston Pilots C - 25/26	10	10	4.9	1.1	1.6	4.9	0.5	0.3	0.3	0.5	0.5	0.8	3.9	3.9	2.9	3.9	4.9	5.9	6.9	7.9	6.9	6.9	5.9	1.6
Houston Pilots B - 11/12	10	9	2.9	1.1	4.9	4.9	0.3	0.3	0.5	0.5	0.5	0.5	0.8	2	1.6	2	3.9	4.9	6.9	7.9	6.9	5.9	5.9	0.1
Houston Pilots A - 1 & 2 Bravo	6.9	5.9	2.9	2.9	3.9	2.9	0.3	0.3	1.6	2.9	2	0.5	0.5	2.5	1.1	1.6	2	2.9	2.9	3.9	4.9	3.9	3.9	0.1

Earoact Confidance

NOTE: This is automated data that may/may not agree with the official BAM thinking that's found on the daily slides or special visibility report slides. This data should be used as a guide only

Houston Pilots Wind Chart



	Forecast Confidence													Sus	taine	d wir	nd 10	ts	Example						
		Above Normal							elow						Gusts 15 Knots							10 15			
								INOI	rmal					Wind from the SE							- K				
Wind	Sat 7 pm	Sat 8 pm	Sat 9 pm	Sat 10 pm	Sat 11 pm	Sun 12 am	Sun 1 am	Sun 2 am	Sun 3 am	Sun 4 am	Sun 5 am	Sun 6 am	Sun 7 am	Sun 8 am	Sun 9 am	Sun 10 am	Sun 11 am	Sun 12 pm	Sun 1 pm	Sun 2 pm	Sun 3 pm	Sun 4 pm	Sun 5 pm	Sun 6 pm	
Houston Pilots N - 610 Bridge	10 18 4	10 20	9 18 5	8 17 5	8 17 4	8 16 4	7 15 4	7 15 4	6 14 T	6 13 个	6 13 个	6 12 1	5 10 个	5 9 7	5 10 个	6 13 ↑	6 14 T	8 15 个	9 17 T	10 20 个	10 21 个	10 22 个	12 22 个	12 23 个	
Houston Pilots M - Kinder 1	10 18 7	10 20 4	9 18	8 17 5	8 17 5	8 16 17	7 15 4	7 15 4	6 14 个	6 13 个	6 13 个	6 12 个	5 10 个	5 9 7	5 10 个	6 12 ↑	6 14 T	8 15 个	9 17 T	10 20 个	10 21 个	10 22 个	12 22 个	12 23 个	
Houston Pilots L - Greens Bayou	10 18 4	9 18 A	9 17 4	8 17 4	8 17 4	8 16 47	7 15 4	7 15 4	6 14 4	6 13 个	6 13 个	6 12 个	5 10 个	5 9 1	5 10 个	6 12 个	6 14 个	8 15 个	9 17 个	10 20 个	10 21 个	10 22 个	12 22 ↑	12 23 个	
Houston Pilots K - Shell Crude	10 18 4	9 18 7	9 17 5	8 17 4	8 16 7	8 16 47	7 15 4	7 15 4	6 14 4	6 13 个	6 13 1	6 12 个	5 10 个	5 9 7	5 10 个	6 12 个	6 13 个	8 15 个	9 17 4	10 20 7	10 21 4	10 22 个	12 22 个	12 23 个	
Houston Pilots J - Lynchburg Ferries	10 18 4	9 18	8 17 5	8 17 5	8 16 75	8 16 75	7 15 4	6 14 4	6 13 T	6 13 个	6 12 个	5 12 个	5 10 个	3 9 ↑	5 10 个	6 12 T	6 13 个	8 15 1	9 17 4	10 18 7	10 21 7	10 21 4	12 22 个	12 22 个	
Houston Pilots I - Exxon 3	13 20	13 20	12 18	12 17 5	10 17 K	10 17 4	10 16 4	9 15 4	9 15 个	8 14 T	8 13 个	7 13 个	7 12 1	6 10 个	6 12 ↑	7 13 个	8 13 个	8 15 4	10 17 4	12 18 7	12 21 7	13 22 1	13 22 1	13 22 4	
Houston Pilots H - Morgans Point	13 20	13 20 4	12 18	10 17 4	10 17 4	10 16 4	10 16 7	9 15 4	8 14 4	8 14 个	8 13 个	7 13 个	7 12 个	6 10 个	6 12 个	7 13 个	8 13 个	8 15 4	10 17 4	10 18 7	12 21 7	13 22 4	13 22 个	13 22 个	
Houston Pilots G - 75/76	13 21 5	13 20	13 18 4	13 18 7	12 18 4	12 17 4	10 17 4	10 17 4	10 16 个	10 15 个	9 15 1	8 14 个	8 13 ↑	8 13 ↑	8 13 ↑	8 13 个	8 14 7	9 16 5	10 18 5	13 20 5	13 21 1	13 22 个	13 22 个	14 23 个	
Houston Pilots F - 63/64	13 20 4	13 20 K	13 18 K	13 18 4	12 17 4	12 17 4	10 17 4	10 17 4	10 16 T	10 15 个	9 15 T	8 14 T	8 13 个	8 13 个	8 13 ↑	8 13 7	8 14 7	10 16 4	10 17 K	12 20 4	12 21 1	13 22 1	13 22 个	13 22 4	
Houston Pilots E - 51/52	13 18 4	13 18 17	13 17 K	12 17 K	12 17 4	12 17 4	10 17 4	10 17 T	10 16 T	10 15 个	10 15 个	9 14 个	8 14 个	8 13 个	8 13 个	8 13 个	8 14 7	9 15 7	10 17 4	12 18 4	12 20 1	12 21 7	13 20 1	13 20 1	
Houston Pilots D - 37/38	12 18 1	13 18 4	12 17	12 17 4	12 17 4	10 17 4	10 17 4	10 17 个	10 16 个	10 15 个	9 15 1	9 14 T	8 14 个	8 13 个	8 13 1	8 13 个	8 14 7	9 15 1	10 16 7	10 18 7	12 18 1	12 20 17	12 20 17	12 20 7	
Houston Pilots C - 25/26	12 17 4	12 17 4	12 17 4	10 16 7	10 16 4	10 16 4	10 16 4	10 16 个	10 16 个	10 15 个	9 15 1	8 14 T	8 14 个	8 13 ↑	8 13 ↑	8 13 个	8 14 7	9 15 7	10 16 4	10 17 4	12 18 17	10 18 4	12 20 个	12 18 4	
Houston Pilots B - 11/12	10 16 4	10 16 4	10 16 r	10 16 ペ	10 16 4	10 16 4	10 16 4	10 16 4	9 15 1	9 15 个	9 15 1	8 14 个	8 13 个	8 13 ↑	8 13 ↑	8 13 个	8 13 4	8 14 7	9 15 T	10 16 4	10 16 1	10 16 4	10 17 4	10 16 ~	
Houston Pilots A - 1 & 2 Bravo	10 16 4	12 17 4	12 17 K	12 17 47	12 17 4	12 17 4	12 17 4	12 17 个	10 17 4	10 17 个	10 17 个	10 16 个	9 15 个	9 15 个	8 14 个	8 13 个	8 14 4	9 14 7	9 15 4	10 16 5	9 15 ~	9 15 5	10 16 5	10 16 47	

NOTE: This is automated data that may/may not agree with the official BAM thinking that's found on the daily slides. This data should be used as a guide only.

Houston Pilots: SAT. 3/29/2025



Forecast Discussion

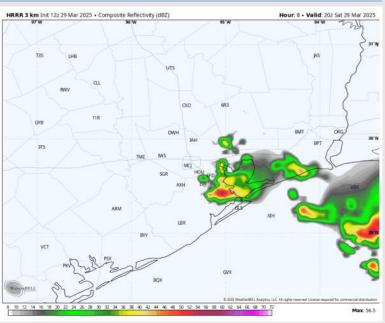
Precip: A few scattered showers will be possible (40%) for all stations through 5 PM.

Wind: Winds will be out of the SE through the rest of the day. N of Morgan's Point: Winds will be at 3 – 8 kts through the rest of the day. S of Morgan's Point: Winds will be at 8 – 13 kts through the rest of the day.

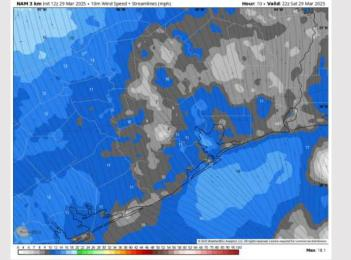
Low Temps: N of Morgan's Point: Lower 70s F. S of Morgan's Point: Upper 60s F.

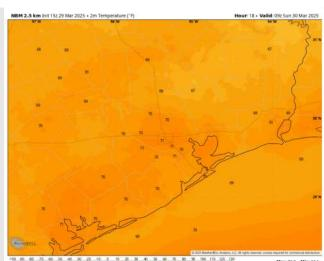
Visibility: No fog concerns for today.

Precip Image: 3 PM CT



Wind Speed: 5 PM CT





Low Temps SUN AM

Houston Pilots: SUN. 3/30/2025



Forecast Discussion

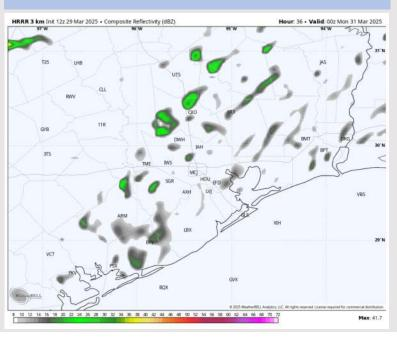
Precip: Scattered light showers and drizzle will be in play for all Stations after 3 PM and will linger through the rest of the day on Sunday.

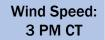
Wind: Winds will be out of the SE for all of Sunday. N of Morgan's Point: Winds will be at 5 - 10 kts throughout the day Sunday. S of Morgan's Point: Winds will be at 8-14kts for the entire day.

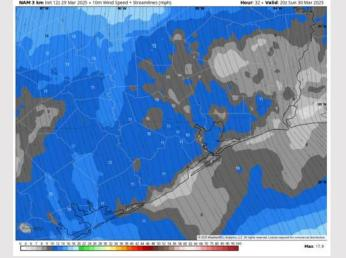
High Temps: N of Morgan's Point: Low 80s F. S of Morgan's Point: Mid to upper 70s F.

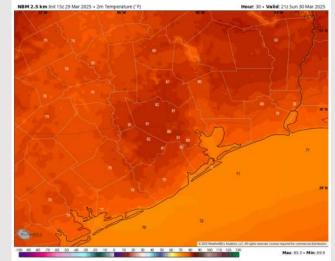
Visibility: Monitoring risk for sea fog check the visibility slide for details.

Precip Image: 7 PM CT









High Temps Sunday

Houston Pilots: MON. 3/31/2025



Forecast Discussion

Precip: Favoring dry conditions for Monday.

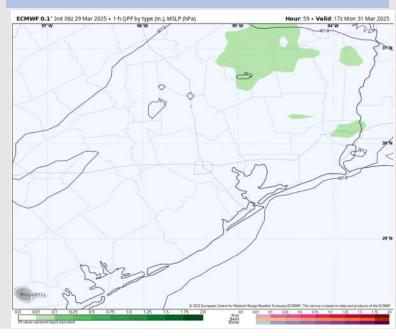
Wind: Winds will be out of the SSW through 7 AM, briefly becoming variable through 12 PM. After that time, a boundary is expected to stall along the shoreline, keeping winds N of 25/26 out of the NNW and winds S of 25/26 out of the SSE. N of Morgan's Point: Winds will be at 4 - 10 kts throughout the day. S of Morgan's Point: Winds will be at 2-8 kts throughout the day Sunday.

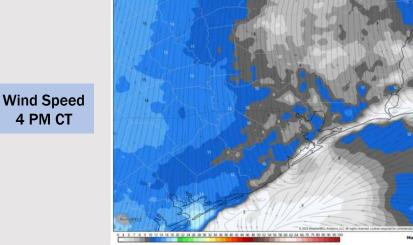
High Temps: N of Morgan's Point: Mid to low 80s F. S of Morgan's Point: Upper 70s F.

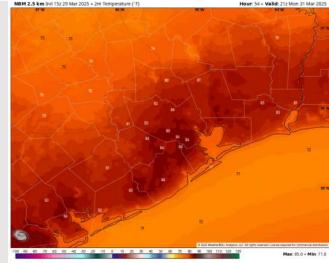
Visibility: Monitoring a low-end sea fog risk for Stations S of Morgan's Point after 12 PM.

AM 3 km Init 12z 29 Mar 2025 • 10m Wind Speed

Precip Image: 12 PM CT



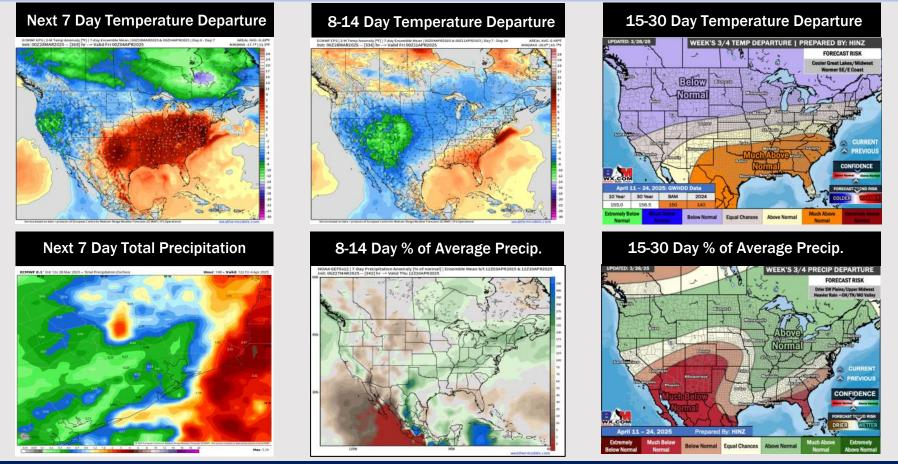




High Temps Monday

Houston Pilots: 3/29/25





- Temps are expected to be much above normal for the next 7 days. Rain chances continue into the weekend, with several inches of rainfall possible.
- > Slightly above normal temps and near normal rainfall are expected for week 2.
- Much above normal temperatures and below normal precipitation chances are expected for the weeks ³/₄ timeframe.