# **Houston Pilots Forecast Package**

Updated: 11:00 PM CT

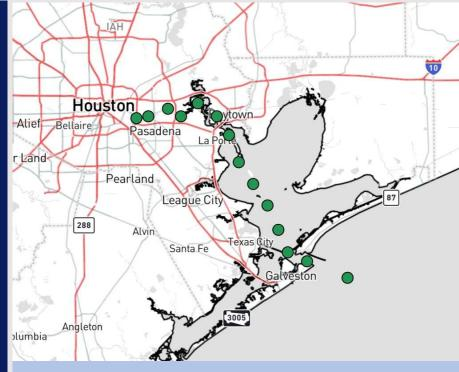
Saturday, March 15, 2025



# ggles

# **Weather Headlines**

- Wind gusts of at least 20 kts will be in play at times over the next 72 hours.
- Favoring dry conditions over the next72 hours.
- No fog threats favored over the next72 hours.



Current Radar: 10:52 PM CT



As always, please do not hesitate to reach out to us with any forecast questions at (317)-560-8122. Press 1 for forecast questions.

You can also access real-time forecast updates and 24/7 meteorological chat assistance on your <u>Clarity</u> app. Click <u>here</u> for login assistance.

# **Houston Pilots Extended Range Visibility Report**





Unlikely

Unlikely

# **Wednesday 3/19/25**

No fog concerns for Wednesday.

**Thursday 3/20/25** 

No fog concerns for Thursday.

### Forecast Confidence

Above Below Normal Normal

Forecast Confidence

Above Below Normal Normal

### Friday 3/21/25

No fog concerns for Friday.

Chance for Fog

Wednesday AM

Wednesday PM Unlikely

Thursday AM Unlikely

Thursday PM Unlikely

Friday AM

Friday PM Unlikely

# **Forecast Confidence**

Above Below Normal Normal

# Houston Pilots Visibility Chart (miles)





### **Forecast Confidence**

Above Normal

Below Normal

Visibility	Sun 12 am	Sun 1 am	Sun 2 am	Sun 3 am	Sun 4 am	Sun 5 am	Sun 6 am	Sun 7 am	Sun 8 am	Sun 9 am	Sun 10 am	Sun 11 am	Sun 12 pm	Sun 1 pm	Sun 2 pm	Sun 3 pm	Sun 4 pm	Sun 5 pm	Sun 6 pm	Sun 7 pm	Sun 8 pm	Sun 9 pm	Sun 10 pm	Sun 11 pm
Houston Pilots N - 610 Bridge	10	10	10	10	10	10	10	10	10	10	10	10	10	10	10	10	10	10	10	10	10	10	10	10
Houston Pilots M - Kinder 1	10	10	10	10	10	10	10	10	10	10	10	10	10	10	10	10	10	10	10	10	10	10	10	10
Houston Pilots L - Greens Bayou	10	10	10	10	10	10	10	10	10	10	10	10	10	10	10	10	10	10	10	10	10	10	10	10
Houston Pilots K - Shell Crude	10	10	10	10	10	10	10	10	10	10	10	10	10	10	10	10	10	10	10	10	10	10	10	10
Houston Pilots J - Lynchburg Ferries	10	10	10	10	10	10	10	10	10	10	10	10	10	10	10	10	10	10	10	10	10	10	10	10
Houston Pilots I - Exxon 3	10	10	10	10	10	10	10	10	10	10	10	10	10	10	10	10	10	10	10	10	10	10	10	10
Houston Pilots H - Morgans Point	10	10	10	10	10	10	10	10	10	10	10	10	10	10	10	10	10	10	10	10	10	10	10	10
Houston Pilots G - 75/76	10	10	10	10	10	10	10	10	10	10	10	10	10	10	10	10	10	10	10	10	10	10	10	10
Houston Pilots F - 63/64	10	10	10	10	10	10	10	10	10	10	10	10	10	10	10	10	10	10	10	10	10	10	10	10
Houston Pilots E - 51/52	10	10	10	10	10	10	10	10	10	10	10	10	10	10	10	10	10	10	10	10	10	10	10	10
Houston Pilots D - 37/38	10	10	10	10	10	10	10	10	10	10	10	10	10	10	10	10	10	10	10	10	10	10	10	10
Houston Pilots C - 25/26	10	10	10	10	10	10	10	10	10	10	10	10	10	10	10	10	10	10	10	10	10	10	10	10
Houston Pilots B - 11/12	10	10	10	10	10	10	10	10	10	10	10	10	10	10	10	10	10	10	10	10	10	10	10	10
Houston Pilots A - 1 & 2 Bravo	10	10	10	10	10	10	10	10	10	10	10	10	10	10	10	10	10	10	10	10	10	10	10	10

NOTE: This is automated data that may/may not agree with the official BAM thinking that's found on the daily slides or special visibility report slides. This data should be used as a guide only

# **Houston Pilots Wind Chart**





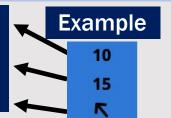
### **Forecast Confidence**



**Sustained wind 10 Knots** 

**Gusts 15 Knots** 

Wind from the SE



Wind	Sun 12 am	Sun 1 am	Sun 2 am	Sun 3 am	Sun 4 am	Sun 5 am	Sun 6 am	Sun 7 am	Sun 8 am	Sun 9 am	Sun 10 am	Sun 11 am	Sun 12 pm	Sun 1 pm	Sun 2 pm	Sun 3 pm	Sun 4 pm	Sun 5 pm	Sun 6 pm	Sun 7 pm	Sun 8 pm	Sun 9 pm	Sun 10 pm	Sun 11 pm
Houston Pilots N - 610 Bridge	8 17	8 17 3	8 16 <u>1</u>	8 15 12	7 14 31	6 13 'Y	6 13 *\d	6 10	5 10	5 9 7	5 10 21	6 12 •	6 12 1	6 13 2	7 14 V	7 14 3/	7 14 3/	7 14 31	7 14 31	6 12 31	6 10 1	5 8 K	3 8 K	3 8 <b>K</b>
Houston Pilots M - Kinder 1	8 17 3	8 16 <u>\</u>	8 16 V	7 15 Vi	7 14 N	6 13 k	6 13 13	6 10	5 10 3	5 9 7	5 10 12	6 12 <b>Y</b>	6 12 J	6 14 	7 14 	7 14 3	7 14 3/	7 14 	7 14 31	6 12 Va	6 10 1	5 8 K	3 8 K	3 8 <i>K</i>
Houston Pilots L - Greens Bayou	8 16	16 8	16 12	7 15 V	6 13 12	6 13 ¥	6 13 **	6 10	5 10	5 9 7	5 10 21	6 12 <b>Y</b>	6 12 1	6 14 V	7 14 V	7 14 3/	7 14 V	7 14 3/	7 14 	6 12 3/	6 9 <b>↓</b>	5 8 K	3 8 K	3 8 <b>K</b>
Houston Pilots K - Shell Crude	8 16	8 15 كا	8 15 2u	7 15 Su	6 13 2	6 13 'Y	6 12 3	6 10 ->	5 10	5 9 **	5 10 12	6 12 3/	6 12 -}-	6 13 2	7 13 V	7 14 3/	7 14 3/	7 14 	7 14 3r	6 12 -\sqrt{y}	5 9 <b>↓</b>	5 8 K	3 8 K	3 8 <b>K</b>
Houston Pilots J - Lynchburg Ferries	8 15	7 15 VI	7 15 31	7 14 3	6 13 2	6 13 'Y	6 12 3	5 10 3	5 10	5 9 1	5 10 21	6 12 3	6 12 J	7 14 \(\frac{1}{2}\)	7 14 V	7 14 3/	7 14 3/	7 14 3/	7 13 V	6 12 •	5 9 1	3 8 <i>K</i>	3 7 <del>(</del>	3 7 <b>K</b>
Houston Pilots I - Exxon 3	10 16	10 15 24	10 16 2	9 15 V	9 14 2	8 13 'Y	8 13 14	8 12 14	7 12 3	7 10 31	7 12 3	7 12 ¥	7 12 1	7 13 ¥	7 13 V	7 14 ¥	7 14 4	8 14 2/	8 14 	7 13 ¥	7 12 ↓	6 9 ←	6 9 <b>K</b>	6 8 <b>7</b>
Houston Pilots H - Morgans Point	10 15	9 15 V	9 15 Va	9 15 V	8 14 \(\frac{1}{2}\)	8 13 14	8 13 14	8 12 12	7 12 14	7 10 31	7 12 Yu	7 12 14	6 12 •	7 13 1	7 13 14	7 14 	7 13 •	7 14 \$	8 14 	7 13 Jy	7 12 K	6 9 K	6 9 <b>K</b>	6 9 <b>^</b>
Houston Pilots G - 75/76	10 16	10 16 12	10 17 31	10 16 34	10 15	10 15 Vi	9 14 \(\frac{1}{2}\)	9 14 ¥	8 13 14	8 13 14	8 13 14	8 13 1	7 13 4	7 13 ~	7 13	7 14 •	7 13 1	7 14 ↓	8 14 	8 13 •	8 13 K	7 10 1	6 9 <b>↑</b>	6 9 ↑
Houston Pilots F - 63/64	10 16	10 16 12	10 17 31	10 16 2	10 15	10 15 V	10 15 Vi	9 14 ¥	9 14 14	8 13 13	8 13 2	8 13 ~	8 13 2	7 13 1	7 13 3	7 13 1	7 13 ↓	7 13 ↓	7 13 1	7 13 1	8 13 7	7 10 1	7 9 ↑	6 9 ↑
Houston Pilots E - 51/52	10 16	10 16	10 16 31	10 16	10 16 V	10 16 31	10 15 Vi	10 15	10 14 3	9 14 34	8 13 14	8 13 ~	8 13 2	7 13 1	7 12 3	7 13	7 12 ↓	7 12 ↓	7 12 1	7 12 ↑	8 12 7	7 10 ↑	7 9 ↑	6 9 ↑
Houston Pilots D - 37/38	10 16	10 16	10 16 31	10 16 3	10 16 1	10 16 	10 15 N	10 15 V	10 15 'Y	9 14 14	8 13 14	8 13 ~	8 14 	7 13 1	7 12 V	7 12 •	7 12 ↓	7 12 ✓	7 12 4	7 12 1	8 12 7	7 10 ↑	6 9 ↑	6 9 ↑
Houston Pilots C - 25/26	10 16	10 16	10 17 Sr	10 16 3/	10 16 1	10 16 3/	10 16 3/	10 16 24	10 15 31	9 15 N	9 14 \(\frac{1}{2}\)	8 13 2	8 14 2	8 13 2	7 12 \$	7 12 1	6 12 1	7 10 ↓	7 10 →	7 10 7	7 12 7	7 10 プ	6 9 <b>↑</b>	6 9 7
Houston Pilots B - 11/12	10 16	10 16	10 16 31	10 16 3	10 16	10 16 V	10 16 Vi	10 16 31	10 15 V	9 15 V	9 14 \(\frac{1}{2}\)	8 14 Y	8 13 2	8 13 1	7 12 1	7 12 1	6 10 1	6 10 1	7 10 →	7 10 7	7 10 7	6 9 7	6 9 1	6 9 7
Houston Pilots A - 1 & 2 Bravo	12 18	13 18	13 18 34	13 18 3	13 20 3/	13 20 \(\frac{1}{2}\)	13 20 1	13 20 3	13 18 1/	12 17	10 16	10 16 1	10 15 2	8 14 	8 13 13	7 12 3	6 10 31	6 10 12	7 10 -7	7 10 2	7 12 7	7 10 7	6 9 7	6 9 7

NOTE: This is automated data that may/may not agree with the official BAM thinking that's found on the daily slides.

This data should be used as a guide only.

# Houston Pilots: SUN. 3/16/2025





## **Forecast Discussion**

**Precip:** Favoring dry conditions for today.

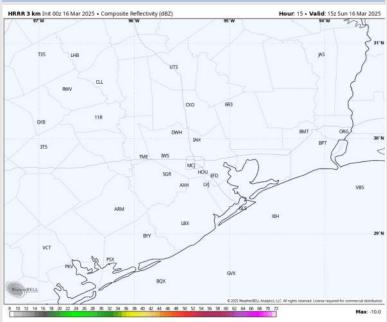
Wind: Winds will start out of the W/WNW through 7AM before becoming out of the NW/N by 10AM. Winds will then gradually shift clockwise after 1 PM, settling out of the S/SE by 7PM. N of Morgan's Point: Winds will be at 3 – 8 kts for today. S of Morgan's Point: Winds will be at 8 – 12 kts throughout the entire day. Wind gusts can reach up to 20 kts at the Boarding Station through 8 AM.

High Temps: N of Morgan's Point: Mid 70s F. S of Morgan's Point: Upper 60s F.

Visibility: No fog concerns favored for today.

Wind Speed 8 AM CT

### Precip Image: 10 AM CT





High Temps Today

# Houston Pilots: Mon. 3/17/2025





# **Forecast Discussion**

**Precip:** Favoring dry conditions for Monday.

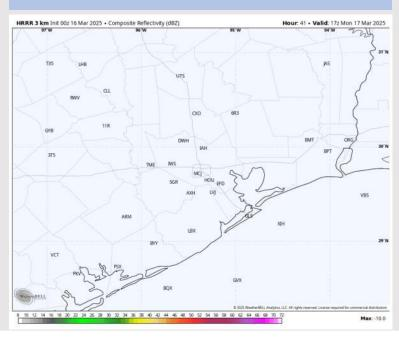
Wind: Winds will be out of the SE through Monday. N of Morgan's Point: Winds at 4 – 9 kts throughout the day. S of Morgan's Point: Winds will be at 5 - 10 kts through 6 PM, increasing to 8 – 13 kts after that time. Wind gusts up to 20 kts will be possible for all Stations after 11 AM.

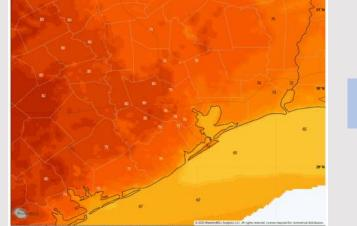
High Temps: N of Morgan's Point: Upper 70s F. S of Morgan's Point: Low 70s F.

Visibility: No fog concerns favored for Monday.

# ECMWF 0.1\* Int 18g 15 Mar 2025 • 10m Wind Speed • Streamlines (mph) Hour 46 • Valid: 18g Mon 17 Mar 2025

Precip Image: 12 PM CT





High Temps Monday

Wind Speed: 11 AM CT

# Houston Pilots: TUE. 3/18/2025





# **Forecast Discussion**

**Precip:** Favoring dry conditions for Tuesday.

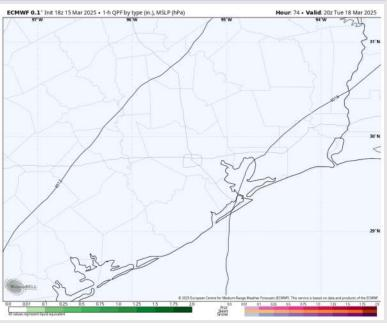
Wind: Winds will be out of the S throughout Tuesday. N of Morgan's Point: Winds will be at 3 – 8 kts through 9 AM before increasing to 10 – 15 kts for the rest of the day. S of Morgan's Point: Winds will be at 15 – 20 kts throughout the day. Gusts up to 25 – 30 kts will be possible at for Stations S of Morgan's Point throughout the day and for Stations N of Morgan's Point after 9 AM.

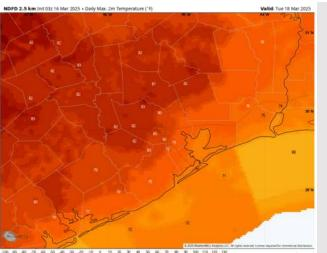
High Temps: N of Morgan's Point: Upper 70s / Near 80 F. S of Morgan's Point: Low to Mid 70s F.

Visibility: No visibility concerns for Tuesday.

Wind Speed: 7 PM CT

### Precip Image: 3 PM CT





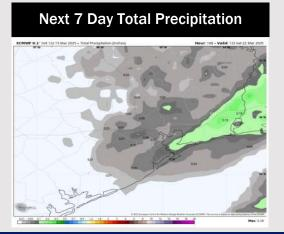
High Temps Tuesday

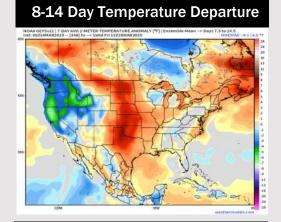
# **Houston Pilots: 3/16/25**

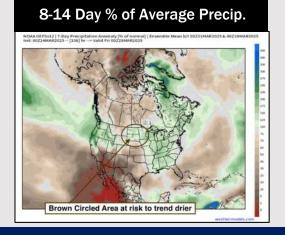




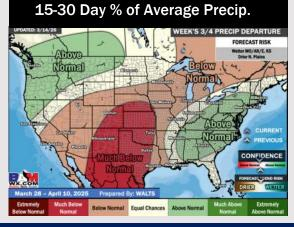












- Temps are expected to be above normal for the next 7 days. Favoring dry conditions with isolated chances arriving mid-week.
- > Above normal temps and near normal rainfall are expected for week 2.
- > Much above normal temperatures and below normal precipitation chances are expected for the weeks 3/4 timeframe.