Houston Pilots Forecast Package

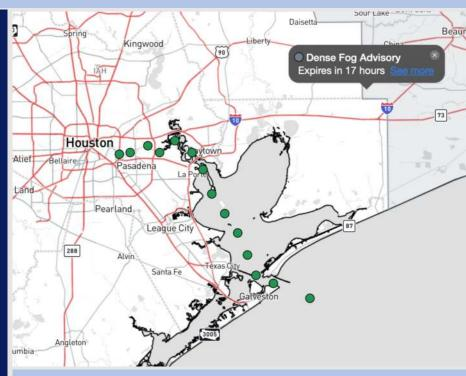
Updated: 5:30 PM CT

Tuesday, February 25, 2025



Weather Headlines

- Favoring sea fog risks to return this evening and into WED AM. See visibility slide for more information!
- Favoring dry conditions over the next 72 hours and throughout much of the week.
- Winds are anticipated to be light over the next 48 hours.



Current Radar: 5:29 PM CT



As always, please do not hesitate to reach out to us with any forecast questions at (317)-560-8122. Press 1 for forecast questions.

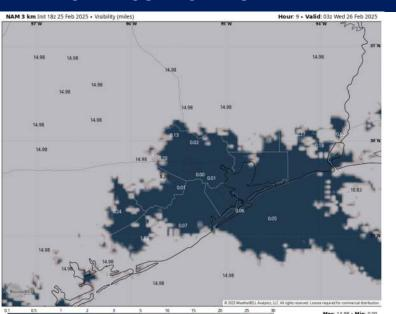
You can also access real-time forecast updates and 24/7 meteorological chat assistance on your <u>Clarity</u> app. Click <u>here</u> for login assistance.

Houston Pilots Visibility Report

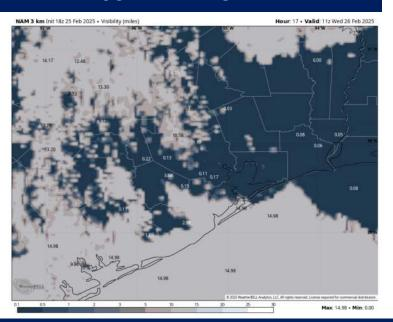





9 PM CST TUE VISIBILITY



5 AM CST WED VISIBILITY



Confidence



Patchy sea-fog risks are expected to return to Stations S. of Morgan's Point post ~6PM TUE. Visibilities are expected to be reduced to 1 – 2 miles, with patches of <0.5-mile visibility.

Fog will gradually work N/NW to include Stations N. of Morgan's Point after ~9PM.

We are currently favoring fog to wane by 9AM WED for Stations N. of Morgan's Point. For Stations S. of Morgan's Point, fog is expected to become less dense and patchier in nature post ~9AM and clearing by 11AM.

Confidence remains lower on when exactly fog can clear out for Stations S. of Morgan's Point.

TIMEFRAME DISCUSSED

DISCUSSED

6 PM TUE - 11 AM WED

Medium

THREAT

Houston Pilots Extended Range Visibility Report





Unlikely

Unlikely

Unlikely

Unlikely

Friday 2/28/25

Not favoring fog risks for Friday at this time.

Saturday 3/1/25

Watching for patchy sea fog risks SAT AM for Stations S of Morgan's Point.

Forecast Confidence

Above Normal

Below Normal

Forecast Confidence Below Above Normal Normal

Sunday 3/2/25

Watching for patchy sea fog risks SUN AM for Stations S. of Morgan's Point.

Chance for Fog

Friday AM

Sunday PM

Friday PM

Saturday AM Low-End

Saturday PM

Low-End

Forecast Confidence Below Above Normal Normal

Sunday AM

Houston Pilots Visibility Chart (miles)





Forecast Confidence

Above Normal



Visibility	Tue 7 pm	Tue 8 pm	Tue 9 pm	Tue 10 pm	Tue 11 pm	Wed 12 am	Wed 1 am	Wed 2 am	Wed 3 am	Wed 4 am	Wed 5 am	Wed 6 am	Wed 7 am	Wed 8 am	Wed 9 am	Wed 10 am	Wed 11 am	Wed 12 pm	Wed 1 pm	Wed 2 pm	Wed 3 pm	Wed 4 pm	Wed 5 pm	Wed 6 pm
Houston Pilots N - 610 Bridge	10	10	10	10	9	6.9	4.9	3.9	2.9	2	1.6	1.6	2	2.9	4.9	10	10	10	10	10	10	10	10	10
Houston Pilots M - Kinder 1	10	10	10	10	9	6.9	4.9	3.9	2.5	1.1	1.1	1.1	2	2.9	4.9	10	10	10	10	10	10	10	10	10
Houston Pilots L - Greens Bayou	10	10	10	10	9	5.9	4.9	3.9	1.1	0.7	0.5	1.1	2	2.5	4.9	10	10	10	10	10	10	10	10	10
Houston Pilots K - Shell Crude	10	10	10	10	9	5.9	4.9	3.9	1.1	0.7	0.5	1.1	2	2.5	4.9	10	10	10	10	10	10	10	10	10
Houston Pilots J - Lynchburg Ferries	10	10	10	10	6.9	4.9	4.9	3.9	1.1	0.7	0.5	1.1	2	2.5	4.9	10	10	10	10	10	10	10	10	10
Houston Pilots I - Exxon 3	10	10	10	10	6.9	5.9	4.9	3.9	1.1	0.7	0.5	1.1	2	2.5	4.9	10	10	10	10	10	10	10	10	10
Houston Pilots H - Morgans Point	10	10	10	10	9	6.9	5.9	3.9	1.1	0.7	0.5	1.1	2	2.9	4.9	10	10	10	10	10	10	10	10	10
Houston Pilots G - 75/76	10	10	10	10	10	10	10	10	10	8	8	8	8	6.9	6.9	10	10	10	10	10	10	10	10	9
Houston Pilots F - 63/64	10	10	10	10	10	10	10	10	10	8	8	8	8	6.9	6.9	10	10	10	10	10	10	10	10	9
Houston Pilots E - 51/52	10	10	10	10	10	10	10	10	10	8	9	9	8	6.9	6.9	10	10	10	10	10	10	10	9	9
Houston Pilots D - 37/38	10	10	10	10	10	10	10	10	10	8	9	9	8	6.9	6.9	10	10	10	10	10	10	10	9	9
Houston Pilots C - 25/26	10	10	10	10	10	10	10	10	10	8	9	10	9	6.9	6.9	10	10	10	10	10	10	10	9	9
Houston Pilots B - 11/12	10	10	10	10	10	10	10	10	10	8	10	10	9	6.9	6.9	10	10	10	10	10	10	10	8	8
Houston Pilots A - 1 & 2 Bravo	10	10	10	10	10	10	10	10	9	10	10	10	10	9	9	10	10	10	10	10	10	10	8	8

NOTE: This is automated data that may/may not agree with the official BAM thinking that's found on the daily slides or special visibility report slides. This data should be used as a guide only

Houston Pilots Wind Chart





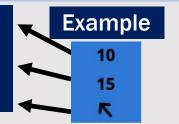
Forecast Confidence



Sustained wind 10 Knots

Gusts 15 Knots

Wind from the SE



	Tue	Tue	Tue	Tue	Tue	Tue	Tue	Tue	Tue	Wed	Wed	Wed	Wed	Wed	Wed	Wed	Wed	Wed	Wed	Wed	Wed	Wed	Wed	Wed
Wind	3 pm	4 pm	5 pm	6 pm	7 pm	8 pm	9 pm	10 pm	11 pm	12 am	1 am	2 am	3 am	4 am	5 am	6 am	7 am	8 am	9 am	10 am	11 am	12 pm	1 pm	2 pm
Houston Pilots N - 610 Bridge	5	6	6	7	7.	6	6	6	6	5	5	5	5	5	3	3	3	5	6	6	7	8	9	9
	9	10	13	13	13	13	12	12	10	10	10	9	9	9	9	9	8	9	10	13	15	17	18	18
	~	K	K	K	K	~	~	~	~	~	~	K	~	~	K		K	~	K	7	1	1	1	1
Houston Pilots M - Kinder 1	5	6	6	7	7	6	6	6	6	5	5	5	5	5	3	3	3	5	6	6	7	8	9	9
	9	10	13	13	13	12	12	10	10	10	9	9	9	9	9	9	8	9	10	13	15	17	18	18
	~		K	K	K	~	~	~	~	~	~	~	K	~		K	K	~	~	7	1	1	1	1
Houston Pilots L - Greens Bayou	5	6	6	7	7	6	6	6	6	5	5	5	5	5	5	3	3	5	6	6	7	8	9	10
	9	12	13	13	13	12	12	10	10	10	9	9	9	9	9	9	8	9	10	13	15	17	18	18
	~	~	K	K	K	~	~	~	~	7	~	~		~	K		K		~	1	*	1	1	1
	6	6	7	7	7	6	6	6	6	5	5	5	5	5	5	3	5	5	6	6	7	8	9	10
Houston Pilots K - Shell Crude	9	12	13	13	13	12	10	10	10	9	9	9	9	9	9	9	9	9	10	13	15	17	18	18
	_		K	K	K	~	~	~	7	~	~	~		~	K		K		~	1	*	1	1	1
	6	6	6	6	6	6	6	6	5	5	5	3	3	3	3	3	3	5	6	6	8	8	9	10
Houston Pilots J - Lynchburg Ferries	9	10	13	13	13	12	10	10	9	9	9	9	9	9	9	8	8	9	10	13	15	17	18	18
	^			Γ,	7	~	~	7	1	7	~	~	~	~			K	~	~	~	*	1	1	~
Houston Pilots I - Exxon 3	6	7	8	8	9	8	8	8	7	7	7	7	6	6	6	6	6	7	7	8	8	10	10	10
	9	12	13	13	14	13	12	12	12	10	10	10	10	10	10	9	9	10	12	13	15	17	18	18
Houston Pilots H - Morgans Point	7	~	7	~	~	7	7	7	7	7	~	7	7	7	~	7	K	7	~	~	*	*	7	~
	6	7	8	8	8	8	8	8	7	7	7	6	6	6	6	6	6	6	7	8	8	9	10	10
	9	12	13	13	13	12	12	10	10	10	10	10	10	10	10	9	9	10	12	13	15	17	18	18
-	6			Γ.	, K	~	~	~	~	~	~	~	~	~	K	~	1000		~	~	~		~	K
Houston Pilots G - 75/76	0.550	7	8	8		9	8	8	8	8	8	8	8	8	8	8	8	8	8	8	9	10	10	10
Houston Pilots G - 75/76	10 K	13 K	13	13	14	13	13	12	12	12	12	12	12	12	12	12	12 K	12	13	14	16	17	18	18
	6	7	8	8	7	8	8	8	8	7 8	8	8	8	8	8	Κ.	8		8	8	9	10	10	10
Houston Pilots F - 63/64		- 25								-30.0						8	0.000					100	100	100
Houston Filots F - 03/04	9 K	12 K	13 K	13	14	13 /\	12	12	12	12	12	12	12	12	12	12 K	12 K	13	13	14 K	15	17	18	18
-	6	7	7	8	8	8	8	-,	8	8	8	8	8	8	8	8	8		8	8	9	9	10	10
Houston Pilots E - 51/52	9	12	13	13	13	12	12	12	12	12	12	12	12	12	12	12	12	12	13	14	15	16	17	17
11003101111013 E - 31132	ĸ	K	K	7	7	7	7	7	7	7	7	7	~	7	~	K	K	7	7	~	~	~	~	K
	6	6	7	8	8	8	8	8	8	8	8	8	8	8	8	8	8	8	8	8	9	9	9	9
Houston Pilots D - 37/38	9	12	12	12	12	12	12	12	12	12	12	12	12	12	12	12	12	12	13	14	15	15	16	16
	4	K	K	~	~	K	~	K	~	K	~	~	~	~	K	K	K	K	~	~	4	4	4	K
	6	6	7	7	8	8	8	8	8	8	8	8	8	8	8	8	8	8	8	8	8	8	9	9
Houston Pilots C - 25/26	9	10	12	12	12	10	12	12	12	12	12	12	12	12	12	12	12	12	12	13	14	15	15	15
	+	K	K	ĸ	K	~	~	~	~	~	~	K	~	~	~	ĸ	K	ĸ	~	~	7	4	4	~
	6	6	6	7	7	7	7	7	7	7	7	7	7	7	7	7	7	8	8	8	8	8	8	8
Houston Pilots B - 11/12	9	9	10	10	10	10	10	10	10	12	12	12	12	12	12	12	12	12	12	13	13	14	14	15
	K	ĸ	K	K	K	K	K	~	~	~	~	~	~	~	K	K	K	,	~	~	1	~	~	K
	3	5	6	7	8	8	8	8	8	8	8	8	8	8	8	8	8	8	8	8	8	8	8	8
Houston Pilots A - 1 & 2 Bravo	7	8	9	10	10	12	12	12	12	12	13	13	13	13	13	13	13	13	13	14	14	13	13	13
	4	K	ĸ	K	K	-	K	K	~	~	~	K	K	R	K	F.	K	~	K	K	K	~	K	K

NOTE: This is automated data that may/may not agree with the official BAM thinking that's found on the daily slides.

This data should be used as a guide only.

Houston Pilots: TUE. 2/25/2025





Forecast Discussion

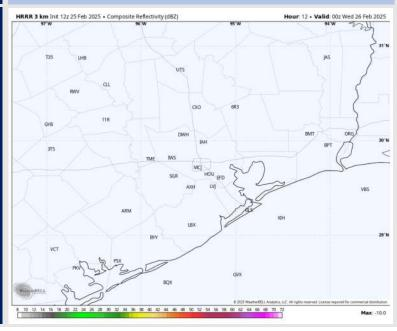
Precip: Favoring dry conditions for the rest of today.

Wind: Winds will be out of the SE through the rest of the day. N of Morgan's Point: Winds will be at 2 – 7 kts throughout the remainder of the day. S of Morgan's Point: Winds will be at 3 - 8 kts for the rest of the PM.

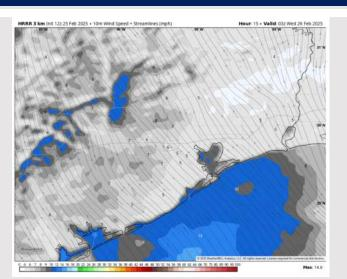
Low Temps: N of Morgan's Point: Mid 50s F. S of Morgan's Point: Mid to upper 50s F.

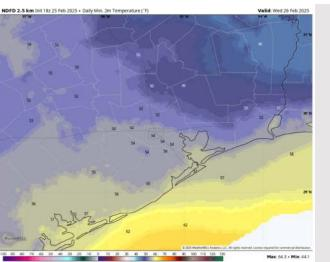
Visibility: Watching for fog risks to return ~6PM. See visibility slide for more details!

Precip Image: 6 PM CT



Wind Speed: 9 PM CT





Low Temps WED AM

Houston Pilots: WED. 2/26/2025





Forecast Discussion

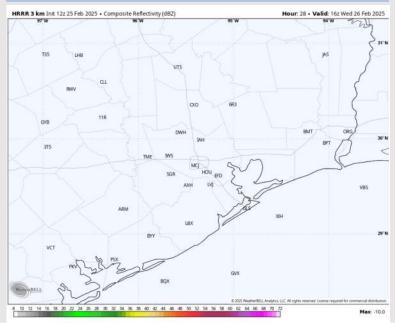
Precip: Favoring dry conditions for Wednesday.

Wind: Winds will be out of the SE throughout the day. N of Morgan's Point: Winds will be at 4 – 9 kts throughout Wednesday. S of Morgan's Point: Winds will be at 5 – 10 kts for the Wednesday. Wind gusts up to 20 kts will be possible for Stations N. of Morgan's Point from 10AM to 5PM.

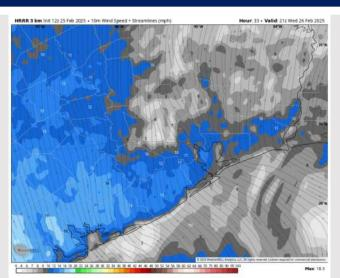
High Temps: N of Morgan's Point: Mid 70s F. S of Morgan's Point: Mid to upper 60s F.

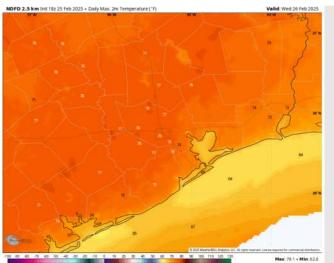
Visibility: Watching for patchy sea fog risks to linger into WED AM. Confidence is low at this time on how dense fog will be and when it will lift.

Precip Image: 10 AM CT



Wind Speed 3 PM CT





High Temps Wednesday

Houston Pilots: THU. 2/27/2025





Forecast Discussion

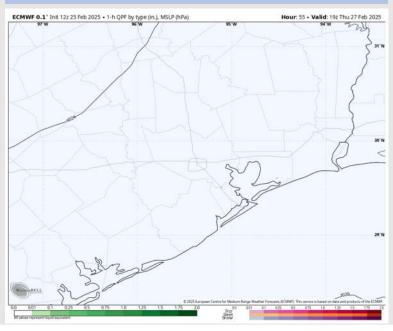
Precip: Favoring dry conditions for Thursday.

Wind: Winds start the day out of the SE, quickly shifting counterclockwise to be out of the NE by 5AM. N of Morgan's Point: Winds will be at 3 - 8 kts throughout the entire day. S of Morgan's Point: Winds will be 5 - 10 kts through the day.

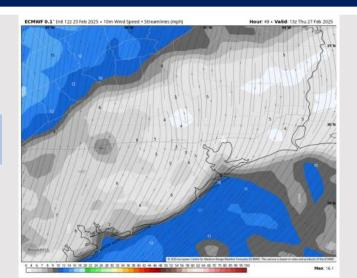
High Temps: N of Morgan's Point: Upper 60s F to near 70 F. S of Morgan's Point: Mid to upper 60s F.

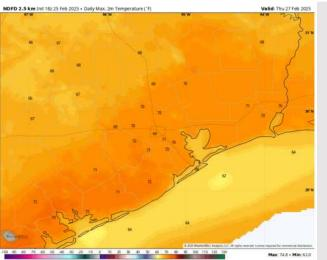
Visibility: Watching for fog risks to impact all Stations in the AM. Confidence overall is low on this threat.

Precip Image: 1 PM CT



Wind Speed: 7 AM CT



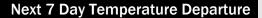


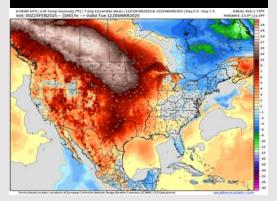
High Temps Thursday

Houston Pilots: 2/25/25



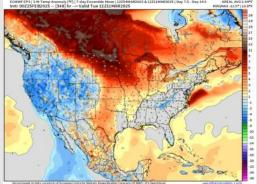






8-14 Day Temperature Departure

CHARG CP41 2-14 Temp Adminos/PP11 Cdg Charactelle Man (1278-MAN (2023) 8-132731/MAN (2023) 8-1



15-30 Day Temperature Departure

UPDATED: 2/25/25

WEEK'S 3/4 TEMP DEPARTURE | PREPARED BY: WALTS
FORECAST RISK
Colder Training General Lines
Wommer SW US

COMPTIONS

OURRENT
PREVIOUS

CONFIDENCE

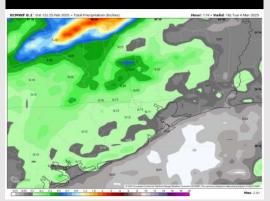
CONFIDENCE

CONFIDENCE

CONFIDENCE

CONFIDENCE

Next 7 Day Total Precipitation



8-14 Day % of Average Precip.







- > Temps are expected to be above normal for the week ahead. Favoring a drier week overall with scattered rain chances returning over the weekend and early next week.
- > Near normal temps and below normal rainfall are expected for week 2.
- > Much above normal temperatures and below normal precipitation chances are expected for the weeks 3/4 timeframe.