Houston Pilots Forecast Package

Updated: 12:30 AM CT Monday, January 6, 2025

Forecaster: Tyler Riggles

Weather Headlines

- Wind gusts of 30-35 kts will linger into the morning, steadily decreasing through 12 PM.
- Wave heights of 4-5 ft expected through 9 AM, after which time heights will fall to 3-4 ft for the rest of the day.
- No visibility concerns from sea fog are favored over the next 72 hours.
- Favoring dry conditions over the next 72 hours.

Houston Image: Constrained in the constr

Houston Pilots

Current Radar: 12:20 AM CT

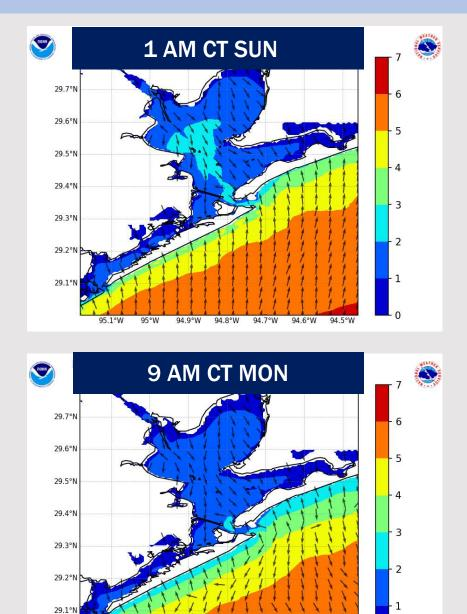


As always, please do not hesitate to reach out to us with any forecast questions at (317)-560-8122. Press 1 for forecast questions.

You can also access real-time forecast updates and 24/7 meteorological chat assistance on your <u>Clarity</u> app. Click <u>here</u> for login assistance.

Wave Height Forecast Update





95°W

95.1°W

94.9°W

94.8°W

94.7°W

94.6°W

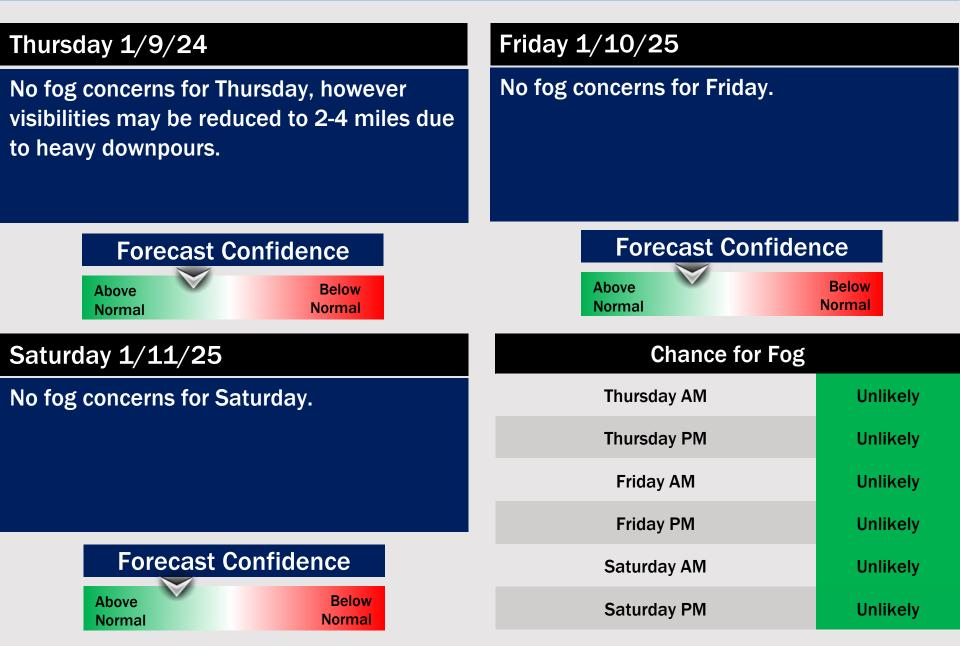
94.5°W

Wave heights expected to linger at 4-5 ft at the Boarding Station through much of the morning.

Wave heights will reach 4 ft or less by 9 AM and hold steady at 3-4 ft throughout the rest of the day.

Houston Pilots Extended Range Visibility Report





Houston Pilots Visibility Chart (miles)



Forecast Confidence																								
							Abov Norm						_	Below ormal										
Visibility	Mon 2 am	Mon 3 am	Mon 4 am	Mon 5 am	Mon 6 am	Mon 7 am	Mon 8 am	Mon 9 am	Mon 10 am	Mon 11 am	Mon 12 pm	Mon 1 pm	Mon 2 pm	Mon 3 pm	Mon 4 pm	Mon 5 pm	Mon 6 pm	Mon 7 pm	Mon 8 pm	Mon 9 pm	Mon 10 pm	Mon 11 pm	Tue 12 am	Tue 1 am
Houston Pilots N - 610 Bridge	10	10	10	10	10	10	10	10	10	10	10	10	10	10	10	10	10	10	10	10	10	10	10	10
Houston Pilots M - Kinder 1	10	10	10	10	10	10	10	10	10	10	10	10	10	10	10	10	10	10	10	10	10	10	10	10
Houston Pilots L - Greens Bayou	10	10	10	10	10	10	10	10	10	10	10	10	10	10	10	10	10	10	10	10	10	10	10	10
Houston Pilots K - Shell Crude	10	10	10	10	10	10	10	10	10	10	10	10	10	10	10	10	10	10	10	10	10	10	10	10
Houston Pilots J - Lynchburg Ferries	10	10	10	10	10	10	10	10	10	10	10	10	10	10	10	10	10	10	10	10	10	10	10	10
Houston Pilots I - Exxon 3	10	10	10	10	10	10	10	10	10	10	10	10	10	10	10	10	10	10	10	10	10	10	10	10
Houston Pilots H - Morgans Point	10	10	10	10	10	10	10	10	10	10	10	10	10	10	10	10	10	10	10	10	10	10	10	10
Houston Pilots G - 75/76	10	10	10	10	10	10	10	10	10	10	10	10	10	10	10	10	10	10	10	10	10	10	10	10
Houston Pilots F - 63/64	10	10	10	10	10	10	10	10	10	10	10	10	10	10	10	10	10	10	10	10	10	10	10	10
Houston Pilots E - 51/52	10	10	10	10	10	10	10	10	10	10	10	10	10	10	10	10	10	10	10	10	10	10	10	10
Houston Pilots D - 37/38	10	10	10	10	10	10	10	10	10	10	10	10	10	10	10	10	10	10	10	10	10	10	10	10
Houston Pilots C - 25/26	10	10	10	10	10	10	10	10	10	10	10	10	10	10	10	10	10	10	10	10	10	10	10	10
Houston Pilots B - 11/12	10	10	10	10	10	10	10	10	10	10	10	10	10	10	10	10	10	10	10	10	10	10	10	10
Houston Pilots A - 1 & 2 Bravo	10	10	10	10	10	10	10	10	10	10	10	10	10	10	10	10	10	10	10	10	10	10	10	10

NOTE: This is automated data that may/may not agree with the official BAM thinking that's found on the daily slides or special visibility report slides. This data should be used as a guide only

Houston Pilots Wind Chart

Houst

Houst

Houston

Housto

Houston F

Hou

Hou

Hou

Hou

Hou

Hou

Hou

Houston Pilots A - 1 & 2 Bravo

41

Houston



	Forecast Confidence													Sustained wind 10 Knots									ple	1	
	Above Normal			1	1	Below Normal								Gusts 15 Knots Wind from the SE											
Wind	Mon 2 am	Mon 3 am	Mon 4 am	Mon 5 am	Mon 6 am	Mon 7 am	Mon 8 am	Mon 9 am	Mon 10 am	Mon 11 am	Mon 12 pm	Mon 1 pm	Mon 2 pm	Mon 3 pm	Mon 4 pm	Mon 5 pm	Mon 6 pm	Mon 7 pm	Mon 8 pm	Mon 9 pm	Mon 10 pm	Mon 11 pm	Tue 12 am	Tue 1 am	
ton Pilots N - 610 Bridge	17 32 ↓	17 31 ↓	16 30 ↓	16 30 ↓∕	16 29 4	15 28 ↓	15 29 ↓	15 28 ↓	15 28 ↓	15 28 ↓	15 28 ↓	13 26 1	13 26 ↓	13 25 ↓	12 24 1	12 22 ↓	10 20 ↓	8 17 4	8 16 4	8 16 4	8 16 ↓	8 16 4	7 15 4	7 14 4	
ston Pilots M - Kinder 1	17 32	17 32	16 30 1⁄2	16 31 2	16 30 1⁄2	15 28 1	15 29 ↓	15 28 ↓	15 28 J	15 28 4	15 28 Jy	13 26 4	13 26 Jy	13 25 Jr	12 24 1	12 22 1	10 20 1	8 17 J	8 16 J	8 16 1	8 16 4	8 16 4	8 15 4	7 14 ¥	
on Pilots L - Greens Bayou	17 32	17 31 4	16 30 4	16 31 ↓	15 30 ↓∕	15 29 1	15 29 ↓	15 28 1	15 28 ↓	15 26 ↓√	15 28 4	14 26 1	13 26 Jy	13 25 1	12 23	12 22 1	10 20 ↓	8 17 4	8 16 4	8 16 4	8 16 ↓	8 16 4	8 15 4	7 14 ¥	
ton Pilots K - Shell Crude	17 32	17 31 1/2	16 30 4	16 31 ↓	15 30 ↓√	15 29 ↓	15 29 ↓	15 28 Jy	15 28 ↓	15 28 4	15 28 4	14 25 J	13 26 4	13 25 4	13 23 1	12 22 1	10 20 ↓	8 17 4	8 16 4	8 16 1	8 16 ↓	8 16 4	8 15 4	7 15 4	
Pilots J - Lynchburg Ferries	4	16 31 1/2	15 30 4	15 30 ↓	15 29 4	15 28 4	15 29 ↓	15 28	15 28 1	15 28 ↓	15 28 4	14 26 1	14 26 1	13 25	13 23 ↓	12 22	10 20 1	8 17 4	8 16 4	8 16 4	8 16 ↓	8 15 4	7 15 4	7 14 4	
uston Pilots I - Exxon 3	24 32 1	24 31 ↓	23 31 1	23 31 4	22 30	21 29 1	20 29 1	18 28 1	17 26 1	17 26 1/2	16 26 1	15 25	15 25 1/2	15 24 1	14 23	14 22 1	13 20 1	12 18	12 17 1	13 17	13 17 ↓	13 17 4	13 17 4	12 17 4	
n Pilots H - Morgans Point	24 32 ↓	23 32	22 31	22 31 4	22 30 1/2	20 28 3/	20 28 1	18 28 1	17 26 1/	17 26 1/2	16 26 ↓	15 25 ↓	15 25 1/2	15 24 1	14 23 1	14 22 1/2	13 20 1	13 18 4	13 18 4	13 18	13 18 ↓	13 18 4	13 18 ↓	12 17 ¥	
ouston Pilots G - 75/76	26 37 ↓	26 37	26 36 1/2	26 36 4	25 35	24 33 1	23 32 1	22 31	20 29 1	20 29 1	17 29 1/2	16 26 4	16 26 1	15 25	15 25	15 24 1/2	15 22 ↓	14 20 1	15 21 ↓	15 22 ↓	15 22 ↓	15 22 ↓	15 21 ↓	15 20 ✔	
ouston Pilots F - 63/64	28 37 1/2	28 37	26 37	26 36 1/	26 35 2/	24 35 1/2	24 33 1	22 31 32	20 30 32	20 29 1/2	17 29 1/	17 26 1	17 28 1/2	16 26 1	15 25 1/2	15 24 17	15 23 ↓	15 21 4	15 22 ↓	15 22 ↓	16 23 ↓	16 22 4	16 22 ↓	15 21 1/2	
ouston Pilots E - 51/52	29 38 1/2	29 38 2	26 37	28 37 2	26 36 2/	25 35 ↓∕	24 35 1	22 32 2	21 30 3/	20 29 1	18 29 4	17 26 1	17 26 1/	17 26 1/	16 25 1/2	17 24 17	16 23 ↓	15 22 ↓	16 22 ↓	17 23 ↓	17 24 4	17 23 4	17 23 ↓	16 22 4	
ouston Pilots D - 37/38	29 38 1/2 28	29 38 2	28 37 1/2 26	28 37	26 36 1/2 26	24 35 1/	24 35 1	23 32 1	21 31 4	20 29 1	20 29 1	17 28 1	17 26 1/	17 26 1	16 25 1/2	17 25 1/	17 24 17	16 22 4	16 23 ↓	17 23 ↓	17 24 4	17 24 4	17 23 ↓ 17	17 23 1/	
ouston Pilots C - 25/26	28 39 1/2 26	28 39 1/2 26	26 38 ↓ 25	26 38 1/2 24	26 37 1/2 24	24 35 ↓ 23	24 35 ↓√ 22	23 32 ↓ 22	21 31 ↓ 20	20 29 ↓ 20	20 29 ↓ 18	18 28 17	17 28 Jy 17	17 26 ↓√ 17	17 25 ↓√ 16	17 25 √ 16	17 24 ↓ 16	16 23 ↓ 15	17 23 ↓ 16	17 24 ↓ 16	17 24 ↓ 17	17 25 17	17 24 ↓ 16	17 23 ↓ 15	
ouston Pilots B - 11/12	26 38 ↓∕ 30	38 ↓ 29	23 37 29	24 37 ↓ 29	36 1/2 26	25 35 ↓ 25	22 33 ↓ 25	32 ↓ 24	20 30 ↓ 22	20 29 ↓ 22	29 ↓ 21	26 ↓ 20	26 1/ 20	25 1	24 17 18	24 Jy 18	24 ↓ 18	23 ↓ 18	23 ↓ 20	24 ↓ 20	24 ↓ 20	25 ¥ 20	24 ↓ 20	13 23 ↓ 18	
	50	25	29	25	20	25	25	24	~~		21	20		-20		10	-10	10		20	20	49	20	10	

NOTE: This is automated data that may/may not agree with the official BAM thinking that's found on the daily slides. This data should be used as a guide only.

31 1

Houston Pilots: MON. 1/6/2025



Forecast Discussion

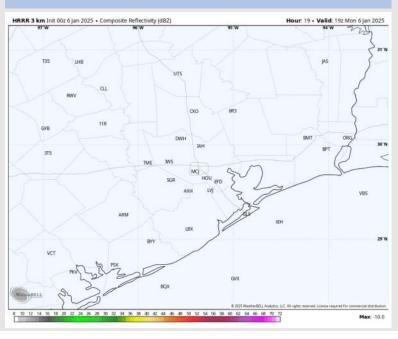
Precip: Favoring dry conditions for all stations today.

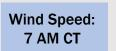
Wind: Winds will be out of the N/NW throughout the day. N of Morgan's Point: Winds will be at 9 – 14 kts throughout the day. S of Morgan's Point: Winds will be at 20 - 25 kts through 12 PM before decreasing to 15 – 20 kts for the rest of the day. Wind gusts of 30-35 kts linger into this morning for all Stations, decreasing gradually through 12 PM. Wind gusts of 20-25 kts in play for all Stations after 12 PM and through the rest of the day.

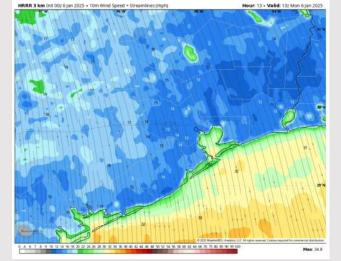
High Temps: N of Morgan's Point: Mid 40s F. S of Morgan's Point: Mid 40s F

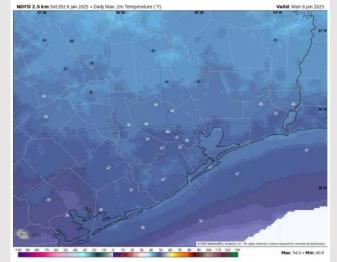
Visibility: Not anticipating any visibility concerns for today.

Precip Image: 1 PM CT









High Temps Today

Houston Pilots: TUE. 1/7/2025



Forecast Discussion

Precip: Favoring dry conditions for Tuesday.

Wind: Winds will be out of the N/NE throughout the day Tuesday. N of Morgan's Point: Winds will be 3 – 8 kts throughout the day. S of Morgan's Point: Winds will be at 13 – 18 kts through the day. Gusts of 20 – 25 kts will be possible for Stations S. of Morgan's Point.

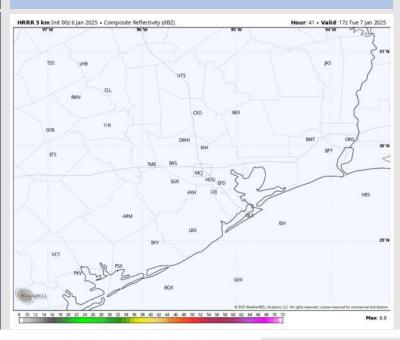
High Temps: N of Morgan's Point: Upper 40s F. S of Morgan's Point: Mid to upper 40s F.

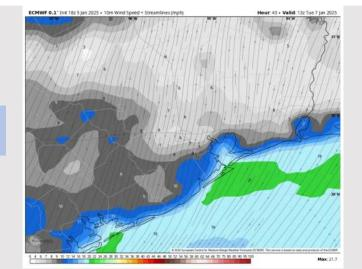
Visibility: No visibility concerns for Tuesday.

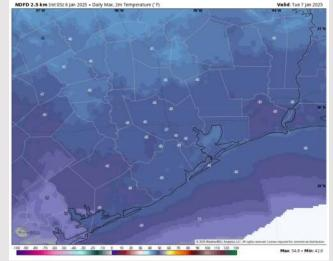
Wind Speed:

7 AM CT

Precip Image: 11 AM CT







High Temps Tuesday

Houston Pilots: WED. 1/8/2025



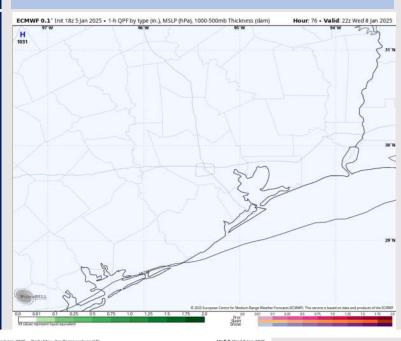
Forecast Discussion

Precip: Favoring dry conditions for Wednesday.

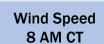
Wind: Winds will be out of the N/NE throughout the day Wednesday. N of Morgan's Point: Winds will be at 4 - 9 kts throughout the day. S of Morgan's Point: Winds will be at 13 – 18 kts throughout the day. Wind gusts of 20 – 25 kts possible for stations S of Morgan's Point throughout Wednesday.

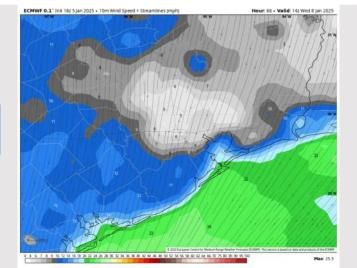
High Temps: N of Morgan's Point: Lower 40s F. S of Morgan's Point: Mid 40s.

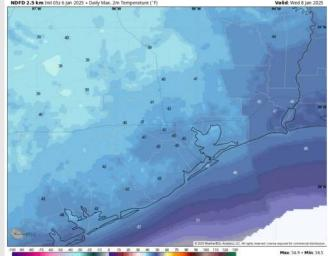
Precip Image: 4 PM CT



Visibility: No visibility concerns Wednesday.



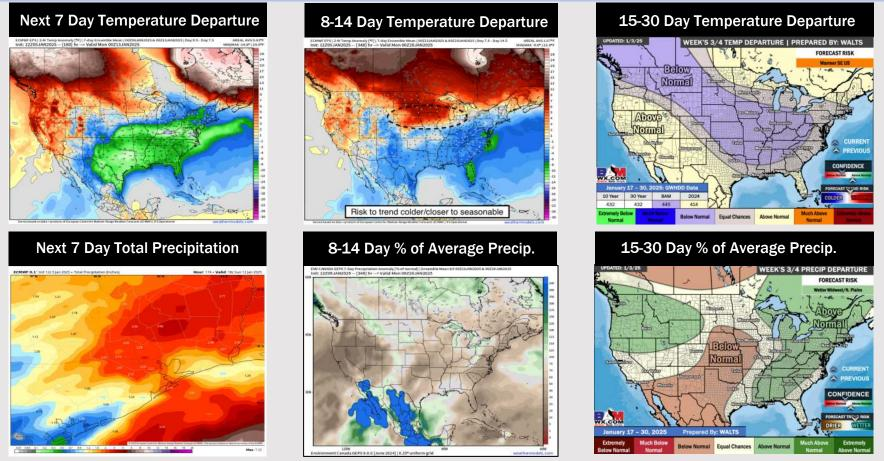




High Temps Wednesday

Houston Pilots: 1/6/25





- Temps are expected to be much below normal for the week 1 timeframe. Rain favored over the weekend and then drier conditions in play for the start of next week.
- > Below normal temperatures and below normal rainfall are expected for week 2.
- > Above normal temperatures and near normal precipitation chances are expected for the weeks ³/₄ timeframe.