# **Houston Pilots Forecast Package**

Updated: 11:10 PM CT

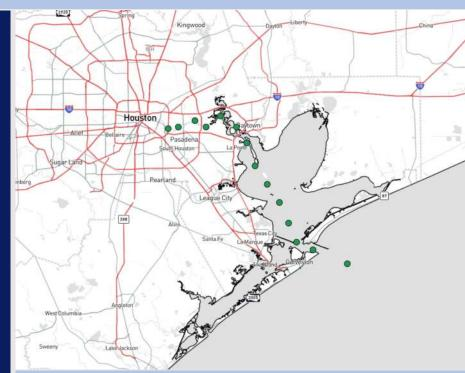
Thursday, November 21, 2024



# wrv

### **Weather Headlines**

- Dry conditions are favored over the next 72 hours.
- Winds are favored to pick up Sunday, with the potential for extended timeframes of 10-15 kts.
- Not favoring any fog concerns over the next 72 hours.



**Current Radar: 11:00 PM CT** 



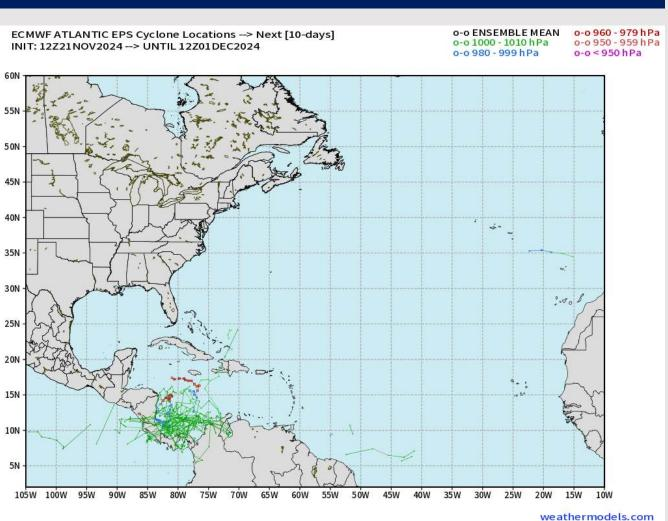
As always, please do not hesitate to reach out to us with any forecast questions via the chat option on Clarity or our on-call number, (317)-560-8122 press 1 for forecast questions.

# **Houston Pilots Tropical Update**





#### **European Ensemble Cyclone Tracks**



Not favoring any tropical impacts for Houston / Galveston Bay over the next 10 days.

Tropical Updates
will end on / by
November 30<sup>th</sup> due
to end of Season /
Lack of Activity.

### **Houston Pilots Extended Range Visibility Report**





### Monday 11/25/24

Fog not favored for MON.

Tuesday 11/26/24

Fog not favored for TUE.

#### Forecast Confidence

Above Normal

Below Normal Above Below Normal Normal

### **Wednesday 11/27/24**

Fog not favored for WED.

Chance for Fog

Monday AM

Monday PM

Tuesday AM Unlikely

Tuesday PM

Tuesday PM Unlikely

Wednesday PM

Wednesday AM

Unlikely

Unlikely

Unlikely

Unlikely

Forecast Confidence

Above Normal

Below Normal

## Houston Pilots Visibility Chart (miles)





#### **Forecast Confidence**

Above Normal

Below Normal

	Norman										J													
Visibility	Fri 12 am	Fri 1 am	Fri 2 am	Fri 3 am	Fri 4 am	Fri 5 am	Fri 6 am	Fri 7 am	Fri 8 am	Fri 9 am	Fri 10 am	Fri 11 am	Fri 12 pm	Fri 1 pm	Fri 2 pm	Fri 3 pm	Fri 4 pm	Fri 5 pm	Fri 6 pm	Fri 7 pm	Fri 8 pm	Fri 9 pm	Fri 10 pm	Fri 11 pm
Houston Pilots N - 610 Bridge	10	10	10	10	10	10	10	10	10	10	10	10	10	10	10	10	10	10	10	10	10	10	10	10
Houston Pilots M - Kinder 1	10	10	10	10	10	10	10	10	10	10	10	10	10	10	10	10	10	10	10	10	10	10	10	10
Houston Pilots L - Greens Bayou	10	10	10	10	10	10	10	10	10	10	10	10	10	10	10	10	10	10	10	10	10	10	10	10
Houston Pilots K - Shell Crude	10	10	10	10	10	10	10	10	10	10	10	10	10	10	10	10	10	10	10	10	10	10	10	10
Houston Pilots J - Lynchburg Ferries	10	10	10	10	10	10	10	10	10	10	10	10	10	10	10	10	10	10	10	10	10	10	10	10
Houston Pilots I - Exxon 3	10	10	10	10	10	10	10	10	10	10	10	10	10	10	10	10	10	10	10	10	10	10	10	10
Houston Pilots H - Morgans Point	10	10	10	10	10	10	10	10	10	10	10	10	10	10	10	10	10	10	10	10	10	10	10	10
Houston Pilots G - 75/76	10	10	10	10	10	10	10	10	10	10	10	10	10	10	10	10	10	10	10	10	10	10	10	10
Houston Pilots F - 63/64	10	10	10	10	10	10	10	10	10	10	10	10	10	10	10	10	10	10	10	10	10	10	10	10
Houston Pilots E - 51/52	10	10	10	10	10	10	10	10	10	10	10	10	10	10	10	10	10	10	10	10	10	10	10	10
Houston Pilots D - 37/38	10	10	10	10	10	10	10	10	10	10	10	10	10	10	10	10	10	10	10	10	10	10	10	10
Houston Pilots C - 25/26	10	10	10	10	10	10	10	10	10	10	10	10	10	10	10	10	10	10	10	10	10	10	10	10
Houston Pilots B - 11/12	10	10	10	10	10	10	10	10	10	10	10	10	10	10	10	10	10	10	10	10	10	10	10	10
Houston Pilots A - 1 & 2 Bravo	10	10	10	10	10	10	10	10	10	10	10	10	10	10	10	10	10	10	10	10	10	10	10	10

NOTE: This is automated data that may/may not agree with the official BAM thinking that's found on the daily slides or special visibility report slides. This data should be used as a guide only

### **Houston Pilots Wind Chart**





#### **Forecast Confidence**



Below Normal

**Sustained wind 10 Knots** 

**Gusts 15 Knots** 

Wind from the SE

Example

10

15

K

Wind	Fri 12 am	Fri 1 am	Fri 2 am	Fri 3 am	Fri 4 am	Fri 5 am	Fri 6 am	Fri 7 am	Fri 8 am	Fri 9 am	Fri 10 am	Fri 11 am	Fri 12 pm	Fri 1 pm	Fri 2 pm	Fri 3 pm	Fri 4 pm	Fri 5 pm	Fri 6 pm	Fri 7 pm	Fri 8 pm	Fri 9 pm	Fri 10 pm	Fri 11 pm
Houston Pilots N - 610 Bridge	1	1	1	2	2	2	3	3	3	3	3	5	5	5	5	5	5	5	3	3	2	2	1	1
	3	3	5 'Y	5 'Y	6	6	7 V	7	8	7	7 8	8 - <u>/</u>	9 4	A .	ъ Э	10	10	٦٠ 6	7	7	6	5 V	5 K	5 K
Houston Pilots M - Kinder 1	1	1	1	2	2	2	3	3	3	3	3	5	5	5	5	5	5	5	3	3	2	2	1	1
	3	3	5	5	6	6	7	7	8	8	8	9	9	9	9	10	10	9	8	7	6	5	5	5
	1	1	K	2	, K	2	3	3	3	3	3	¥	5	5	5	6	5	5	7	3	2	2	1	ا ا
Houston Pilots L - Greens Bayou	3	3	5	5	6	6	7	8	8	8	9	9	9	9	10	10	10	9	8	7	7	6	5	5
	×	7	K	K	K	K	7	7	7	1	1	4	4	1	1	1	1	1	4	K	K	K	K	K
	1	1	1	2	2	3	3	3	3	3	3	5	5	6	6	6	5	5	3	3	2	2	2	1
Houston Pilots K - Shell Crude	5	5	5	5 Y	6	6	7	8	8	8	9	9	9	9	10	10	10 J	9	7	7	7	6	5 K	5 K
-	1	1	1	2	2	2	3	3	3	3	3	3	5	5	5	5	5	5	3	3	2	2	1	1
Houston Pilots J - Lynchburg Ferries	3	3	5	5	6	6	7	8	8	8	9	9	9	9	10	10	10	9	8	7	7	6	5	5
	7	7	×	ĸ	K	74	7	٧	7	+	4	1	1	4	7	7	7	4	4	¥	K	K	K	¥
Houston Pilots I - Exxon 3	3	3	3	5	6	6	6	6	6	6	6	6	6	7	7	7	7	7	6	6	6	5	5	3
	6	9	7	7 V	8	8	9	9 \	9	9 J.	10	10	10 J.	12 1	12 J.	13	12 	10	9	9	7	7 V	7 K	6 K
Houston Pilots H - Morgans Point	3	3	3	5	6	6	6	6	6	6	6	6	6	7	6	7	7	6	6	6	5	5	5	3
	6	6	7	7	8	8	9	9	9	10	10	10	10	12	12	12	12	10	9	8	7	7	7	6
	¥	×	K	71	71	7	7	7	7	4	1	1	1	1	7	1	7	4	4	¥	K	ĸ	K	ĸ
Houston Pilots G - 75/76	6	6	6	6	6	7	10	8	8	8	8	7	6	7	6	6	7	6	6	6	6	6	6 7	6 7
Houston Filots G - 73776	ů	ů	يْد	7	2	9	77	10 J	10	12	13 	12	12	12	12	12 J	12 J	10 J	4	9	ů	7	k	ĸ
	6	6	6	6	7	7	8	8	8	8	8	7	6	6	6	6	6	6	6	6	6	6	6	6
Houston Pilots F - 63/64	8	8	8	9	9	9	10	12	12	13	13	12	12	12	12	12	10	9	9	9	7	7	7	7
	7	K	ĸ	71	7	71	7	7	1	4	T	4	4	1	4	4	4	1	4	V.	¥	V.	K	K
Houston Pilots E - 51/52	6	6	9	6	7	7	8 10	8 12	12	13	8 13	13	7	12	6 12	6 12	5 10	6	6	6	7	7	6 7	6 7
	,	ĸ	, k	, K	ú	Ž.	7	7	1	1	¥	1	ī	ī	ī	Ţ	ĭ	Í	ź	ž	×	Ĺ	K	ĸ
	6	6	6	6	7	7	8	8	8	8	8	8	8	7	6	6	6	6	6	6	6	6	6	6
Houston Pilots D - 37/38	9	9	9	9	9	10	12	12	13	13	13	13	13	13	12	12	10	9	9	9	8	7	7	7
	6	<i>y</i>	<i>y</i>	6	7	3u 7	کد 8	7	*	<b>↓</b>	4	*	*	¥ 8	7	6	4	6	4	6	4	£	6	6
Houston Pilots C - 25/26	9	9	9	9	10	10	12	13	13	13	13	14	13	13	13	12	10	9	9	9	8	7	7	7
	7	K	K	ĸ	7	7	7	7	1	+	+	+	4	1	1	4	4	1	1	4	K	¥	K	K
Houston Pilots B - 11/12	6	6	6	6	6	7	8	8	8	8	9	8	8	8	8	7	7	6	6	5	5	5	5	5
	9	9	9	9	10 V	12	12	13	14	14	14	14	13 _L	13	13	12	10 J	10	9	9	8	7	8	8 Ľ
	8	8	77	71	9	9	10	10	10	10	10	10	9	8	8	7	7	6	6	6	6	6	6	6
Houston Pilots A - 1 & 2 Bravo	12	12	12	13	13	14	15	15	16	16	16	15	15	14	14	13	12	12	10	9	9	9	9	9
A Section Community of the Section Community o	×	K	7	7	K	7	4	4	4	+	1	4	4	4	4	1	7	1	4	1	4	4	¥	¥

NOTE: This is automated data that may/may not agree with the official BAM thinking that's found on the daily slides.

This data should be used as a guide only.

# Houston Pilots: FRI. 11/22/2024





### **Forecast Discussion**

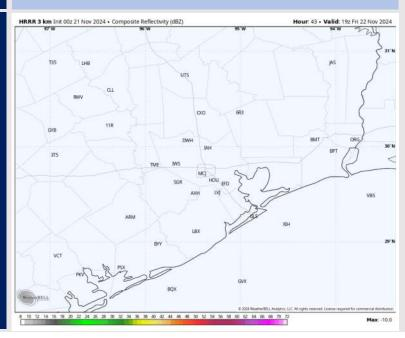
**Precip:** Favoring dry conditions for today.

Wind: Winds will be out of the N / NW through 7 PM before shifting to be out of the NE. N of Morgan's Point: Winds will be at 2 - 7 kts throughout the day. S of Morgan's Point: Winds will start at 7 - 12 kts through 12 PM before weakening to 4 -9 kts for the remainder of the day.

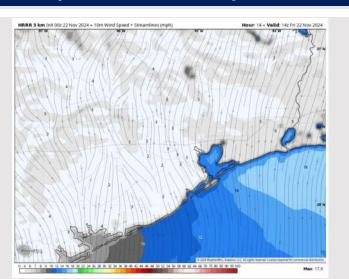
High Temps: N of Morgan's Point: Lower 70s F. S of Morgan's Point: Near 70 F.

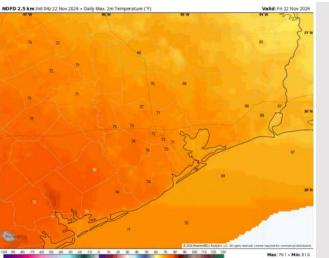
Visibility: No visibility concerns for today.

#### Precip Image: 1 PM CT



Wind Speed: 8 AM CT





High Temps Today

## Houston Pilots: SAT. 11/23/2024





### **Forecast Discussion**

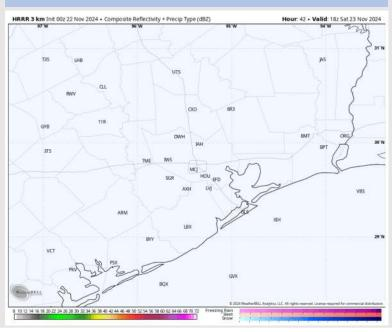
**Precip:** Favoring dry conditions for all of Saturday.

Wind: Winds will be out of the E/NE through 12PM before shifting to be out of the SE throughout the rest of the day. N of Morgan's Point: Winds will be at 3 - 8 kts for all of Saturday. S of Morgan's Point: Winds will start at 3 - 8 kts through 1PM, before increasing to 5 - 10 kts for the remainder of Saturday.

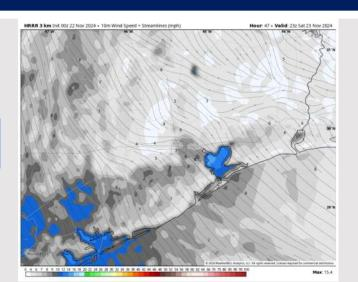
High Temps: N of Morgan's Point: Mid 70s F. S of Morgan's Point: Low 70s F.

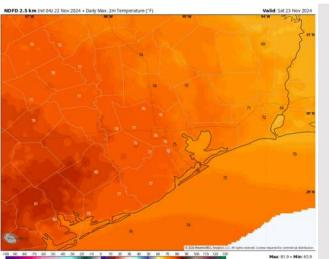
Visibility: No visibility concerns for Saturday.

#### Precip Image: 12 PM CT



Wind Speed: 5 PM CT





High Temps Saturday

# Houston Pilots: SUN. 11/24/2024





### **Forecast Discussion**

**Precip:** Favoring dry conditions for Sunday.

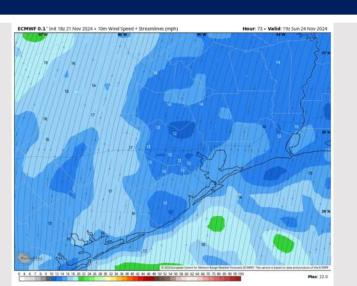
Wind: Winds will be out of the S throughout the day Sunday. N of Morgan's Point: Winds will be at 4 – 9 kts through 12PM, before winds will increase to 8 – 13 kts for the rest of the day. S of Morgan's Point: Winds will be at 11 – 16 kts throughout the day Sunday.

High Temps: N of Morgan's Point: Low 80s F. S of Morgan's Point: Mid 70s F.

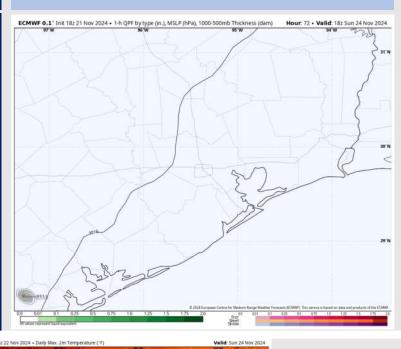
**Visibility:** No visibility concerns for Sunday.

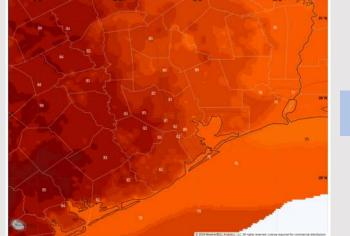
Wind Speed

1 PM CT



#### Precip Image: 12 PM CT





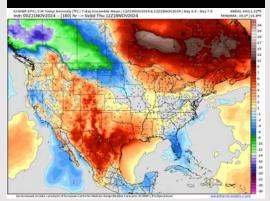
High Temps Sunday

# Houston Pilots: 11/22/24





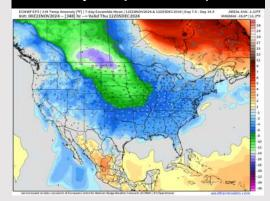




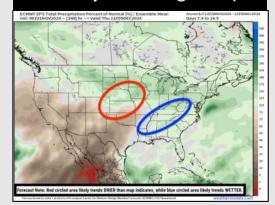
**Next 7 Day Total Precipitation** 

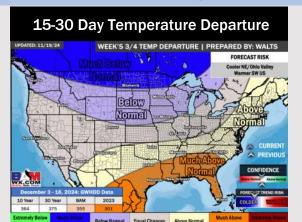


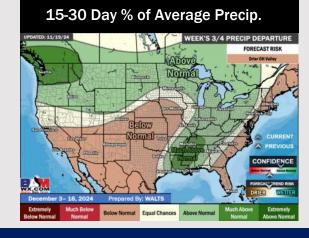
**8-14** Day Temperature Departure



8-14 Day % of Average Precip.







- > Temps are expected to be above normal for the week 1 timeframe. Dry conditions favored for much of the week 1 timeframe with rain chances not arriving until the middle of next week.
- > Slightly below normal temperatures are favored for week 2. Favoring precipitation to be slightly above normal.
- Much above normal temperatures and slightly above normal precipitation chances are expected for the weeks 3/4 timeframe.