# **Houston Pilots Forecast Package**

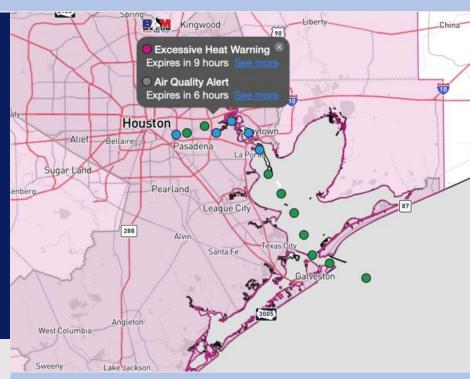
Updated: 12:40 PM CT

Wednesday, August 21, 2024

Forecaster: Hope Kleitsch

### **Weather Headlines**

- Isolated rain chances for tomorrow and Friday.
- Not favoring any fog risks over the next few days.
- High temperatures expected to reach into the 100s today and tomorrow.



Current Radar: 12:35 PM CT



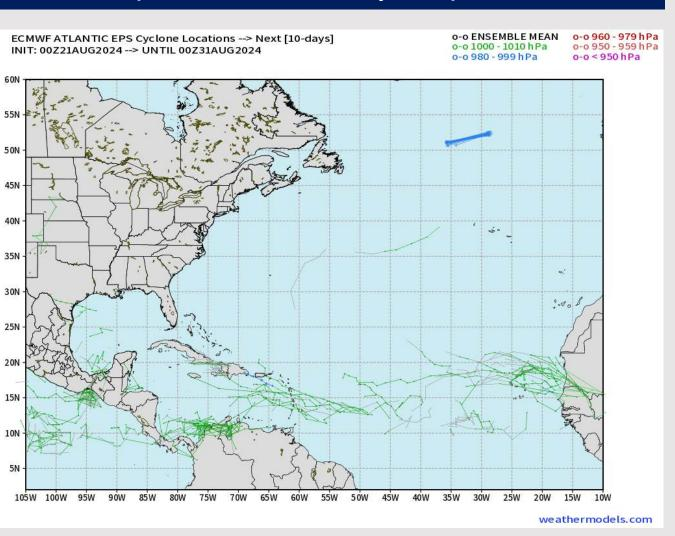
As always, please do not hesitate to reach out to us with any forecast questions via the chat option on Clarity or our on-call number, (317)-560-8122 press 1 for forecast questions.

# **Houston Pilots Tropical Update**





#### **European Model Next 10 Days - Tropical Tracks**



Not favoring any threats in the Gulf of Mexico through at least the next 7 days.

Continuing to favor increase in tropical development potential towards end of August. Main area of focus just E of Lesser Antilles.

### Houston Pilots Visibility Chart (miles)





#### **Forecast Confidence**

Above Normal

Below Normal

					Homai						Home													
Visibility	Wed 2 pm	Wed 3 pm	Wed 4 pm	Wed 5 pm	Wed 6 pm	Wed 7 pm	Wed 8 pm	Wed 9 pm	Wed 10 pm	Wed 11 pm	Thu 12 am	Thu 1 am	Thu 2 am	Thu 3 am	Thu 4 am	Thu 5 am	Thu 6 am	Thu 7 am	Thu 8 am	Thu 9 am	Thu 10 am	Thu 11 am	Thu 12 pm	Thu 1 pm
Houston Pilots N - 610 Bridge	10.1	10.1	10.1	10.1	10.1	10.1	10.1	10.1	10.1	10.1	10.1	10.1	10.1	10.1	10.1	10.1	10.1	10.1	10.1	10.1	10.1	10.1	10.1	10.1
Houston Pilots M - Kinder 1	10.1	10.1	10.1	10.1	10.1	10.1	10.1	10.1	10.1	10.1	10.1	10.1	10.1	10.1	10.1	10.1	10.1	10.1	10.1	10.1	10.1	10.1	10.1	10.1
Houston Pilots L - Greens Bayou	10.1	10.1	10.1	10.1	10.1	10.1	10.1	10.1	10.1	10.1	10.1	10.1	10.1	10.1	10.1	10.1	10.1	10.1	10.1	10.1	10.1	10.1	10.1	10.1
Houston Pilots K - Shell Crude	10.1	10.1	10.1	10.1	10.1	10.1	10.1	10.1	10.1	10.1	10.1	10.1	10.1	10.1	10.1	10.1	10.1	10.1	10.1	10.1	10.1	10.1	10.1	10.1
Houston Pilots J - Lynchburg Ferries	10.1	10.1	10.1	10.1	10.1	10.1	10.1	10.1	10.1	10.1	10.1	10.1	10.1	10.1	10.1	10.1	10.1	10.1	10.1	10.1	10.1	10.1	10.1	10.1
Houston Pilots I - Exxon 3	10.1	10.1	10.1	10.1	10.1	10.1	10.1	10.1	10.1	10.1	10.1	10.1	10.1	10.1	10.1	10.1	10.1	10.1	10.1	10.1	10.1	10.1	10.1	10.1
Houston Pilots H - Morgans Point	10.1	10.1	10.1	10.1	10.1	10.1	10.1	10.1	10.1	10.1	10.1	10.1	10.1	10.1	10.1	10.1	10.1	10.1	10.1	10.1	10.1	10.1	10.1	10.1
Houston Pilots G - 75/76	10.1	10.1	10.1	10.1	10.1	10.1	10.1	10.1	10.1	10.1	10.1	10.1	10.1	10.1	10.1	10.1	10.1	10.1	10.1	10.1	10.1	10.1	12	12
Houston Pilots F - 63/64	10.1	10.1	10.1	10.1	10.1	10.1	10.1	10.1	10.1	10.1	10.1	10.1	10.1	10.1	10.1	10.1	10.1	10.1	10.1	10.1	10.1	10.1	12	12
Houston Pilots E - 51/52	10.1	10.1	10.1	10.1	10.1	10.1	10.1	10.1	10.1	10.1	10.1	10.1	10.1	10.1	10.1	10.1	10.1	10.1	10.1	10.1	10.1	10.1	12	12
Houston Pilots D - 37/38	10.1	10.1	10.1	10.1	10.1	10.1	10.1	10.1	10.1	10.1	10.1	10.1	10.1	10.1	10.1	10.1	10.1	10.1	10.1	10.1	10.1	10.1	12	12
Houston Pilots C - 25/26	10.1	10.1	10.1	10.1	10.1	10.1	10.1	10.1	10.1	10.1	10.1	10.1	10.1	10.1	10.1	10.1	10.1	10.1	10.1	10.1	10.1	10.1	12	12
Houston Pilots B - 11/12	10.1	10.1	10.1	10.1	10.1	10.1	10.1	10.1	10.1	10.1	10.1	10.1	10.1	10.1	10.1	10.1	10.1	10.1	10.1	10.1	10.1	10.1	12	12
Houston Pilots A - 1 & 2 Bravo	10.1	10.1	10.1	10.1	10.1	10.1	10.1	10.1	10.1	10.1	10.1	10.1	10.1	10.1	10.1	10.1	10.1	10.1	10.1	10.1	10.1	10.1	12	12

NOTE: This is automated data that may/may not agree with the official BAM thinking that's found on the daily slides or special visibility report slides. This data should be used as a guide only

### **Houston Pilots Wind Chart**







\_

**Sustained wind 10 Knots** 

**Gusts 15 Knots** 

Wind from the SE

Example

10

15

7

Wind	Wed 2 pm	Wed 3 pm	Wed 4 pm	Wed 5 pm	Wed 6 pm	Wed 7 pm	Wed 8 pm	Wed 9 pm	Wed 10 pm	Wed 11 pm	Thu 12 am	Thu 1 am	Thu 2 am	Thu 3 am	Thu 4 am	Thu 5 am	Thu 6 am	Thu 7 am	Thu 8 am	Thu 9 am	Thu 10 am	Thu 11 am	Thu 12 pm	Thu 1 pm
Houston Pilots N - 610 Bridge	6	6	6	7	8	8	8	8	7	6	6	5	3	3	3	3	2	2	3	3	3	3	3	5
	12	12	13	14	14	15	15	15	13	12	10	9	9	8	7	6	6	6	6	6	7	7	8	9
	K	K	K	K	K	ĸ	K	~	~	1	7	1	1	1	1	1	K	*	+	+	+	K	K	K
Houston Pilots M - Kinder 1	6	6	6	7	8	8	8	8	7	6	6	5	3	3	3	3	2	2	3	3	3	3	3	5
	12	12	13	14	14	15	15	15	13	12	10	9	8	7	7	6	6	6	6	6	7	7	8	9
	K	K	K	K	K	K	K	- 5	~	7	1	1	1	1	1	7	K	K	+	+	4	K	*	K
Houston Pilots L - Greens Bayou	6	6	7	7	8	8	8	7	6	6	5	3	3	3	3	2	2	2	2	2	3	3	3	5
	12 K	12	13 K	14	14	15 K	15 K	14	13	12	9	8	8	7	6 1	6	6 K	6	6	6	7 ←	8	8	9
-	6	6	7	7	8	8	8	7	6	6	7 5	3	1	3	2	7	2	2	2	2	3	3	3	5
Houston Pilots K - Shell Crude	12	12	13	14	14	15	15	14	13	12				7		-	6		-	6	7	7		9
Houston Filots R - Shell Crude	K	K	K	K	K	K	K	K	7	7	4	Ŷ	Ŷ	<b>1</b>	Ť	~	K	÷	4	+	<b>+</b>	+	ŕ	ĸ
	6	6	7	7	8	8	8	6	6	5	3	3	3	2	2	2	2	2	2	2	3	3	3	3
Houston Pilots J - Lynchburg Ferries	12	12	13	14	14	15	15	14	12	10	9	8	7	6	6	6	5	5	6	6	7	8	8	9
Houston Filots J - Lynchburg Ferries	K	κ.	K	K	K	K	K	~	K	7	1	1	1	1	7	K	ĸ	K	+	+	<u>+</u>	+	4	K
Houston Pilots I - Exxon 3	8	9	10	10	10	12	12	10	10	9	8	8	7	6	6	6	5	5	6	5	5	6	6	6
	13	15	15	16	16	17	16	15	14	14	12	10	10	9	8	8	7	7	8	8	8	8	9	10
	K	-	K	K	K	R	K	K	~	K	~	1	1	1	1	1	K	+	+	K	+	+	K	K
Houston Pilots H - Morgans Point	8	9	10	10	10	10	10	10	10	9	8	8	7	6	6	6	5	5	5	5	5	6	6	6
	13	14	15	16	16	16	16	15	14	13	12	10	10	9	8	8	7	7	7	8	8	9	9	10
	K	K	K	K	K	R.	K	K	~	7	7	7	1	1	1	1	K	K	+	K	+	+	K	K
	8	9	10	10	10	10	12	10	10	10	9	8	8	8	7	6	6	6	6	6	6	6	6	6
Houston Pilots G - 75/76	13	15	15	16	16	17	16	15	15	14	13	12	12	10	9	9	8	8	8	8	9	10	10	10
	K	K	K	K	K	R	K	~	K	7	7	4	1	1	1	1	~	K	+	+	+	+	+	*
	8	8	9	10	10	10	10	10	10	10	9	8	8	8	7	6	6	6	6	6	6	6	6	6
Houston Pilots F - 63/64	13	14	15	15	16	16	16	15	14	14	13	12	12	10	9	9	8	8	8	8	9	10	9	10
	K	Κ.	K	K	•	K	K	~	~	7	7	7	7	7	1	1	7	K	*	+	+	+	+	*
	8	8	8	9	10	10	10	10	9	9	8	8	8	7	6	6	6	6	6	6	6	6	6	6
Houston Pilots E - 51/52	13	14	14	15	15	16	15	15	14	14	13	12	12	10	9	9	8	8	8	8	8	9	9	9
-	K	K	K	K	- 5	K	K	~	~	~	7	1	1	7	1	1	1	K	K	+	+	+	+	*
AND STREET, ST	8	8	8	9	9	9	10	9	9	9	8	8	8	7	7	6	6	6	6	5	6	6	6	6
Houston Pilots D - 37/38	13	13	13	14	14	15	15	14	13	13	13	12	12	10	9	9	8	8	8	8	8	9	9	9
	K	K	K	K	K	Ε.	Κ.	~	~	~	~	7	1	7	1	1	1	Γ.	K	-	+	+	+	K
11-11-1-1-1-1-1-1-1-1-1-1-1-1-1-1-1-1-1-	8	8	8	8		9	9	8	8	8	8	8		7	6	6	6	6	2	5	6	6	6	6
Houston Pilots C - 25/26	13	13	13	13	14	14	14	14	13	13	12	12	12	10	9	•	8	8	7	7	8 ←	8	9	9
	8	K	8	8	8	8	K .		7	7	7	7	7	<u>۸</u>	<u>۸</u>	1	7 5	5	5	5	-	-	-	6
Houston Pilots B - 11/12	13	13	13	13	13	13	8 13	13	12	12	12	12	10	10	9		2	7	7	7	3		0	9
	13 K	7	7	7	7	7	7	4	Ť	*	κ	Ŕ	+	ě	ے	4	*							
	7	7	8	8	8	8	8	8	8	8	8	8	8	7	7	6	6	6	6	6	6	6	6	6
Houston Pilots A - 1 & 2 Bravo	12	12	13	13	13	13	13	13	12	13	12	12	12	10	10	9	9	8	8	8	8	8	8	8
Trouston Filots A - 1 at 2 51avo	<u>-</u>	Ę.	Ę	K	K	K	K .	ĸ	K	~	~	~	K	~	~	~	*	*	,	K	4	-	4	4
	109/	1000	- 0.5		30.5	7,542	1550	9.00	5597	1000	6.00	3500	1000		773.00	0.000	150	999.90	10.00	10,5	30.00	1000	20,977.50	0.00

NOTE: This is automated data that may/may not agree with the official BAM thinking that's found on the daily slides.

This data should be used as a guide only.

### Houston Pilots: wed. 8/21/2024





#### **Forecast Discussion**

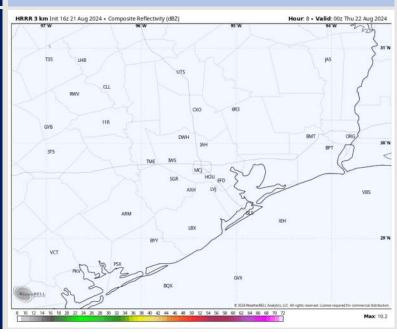
**Precip:** Dry conditions are favored throughout the rest of the night.

Wind: Winds will be out of the SE through rest of the day. N of Morgan's Point: Winds will be at 5 – 9 kts through the rest of the night. S of Morgan's Point: Winds will be at 7 – 12 kts through the remainder of the day.

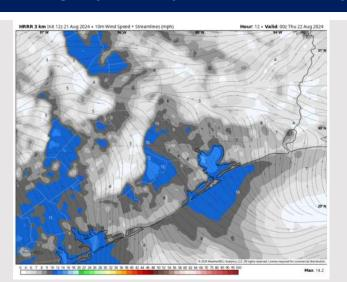
Low Temps: N of Morgan's Point: Near 80 F. S of Morgan's Point: Lower to mid 80s F.

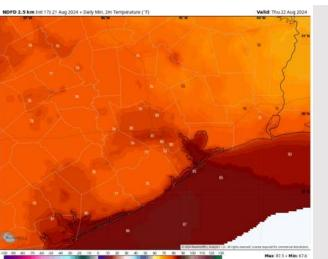
Visibility: Not favoring any visibility concerns for today.

#### Precip Image: 7 PM CT



Wind Speed: 7 PM CT





Low Temps THU AM

## Houston Pilots: THU. 8/22/2024





### **Forecast Discussion**

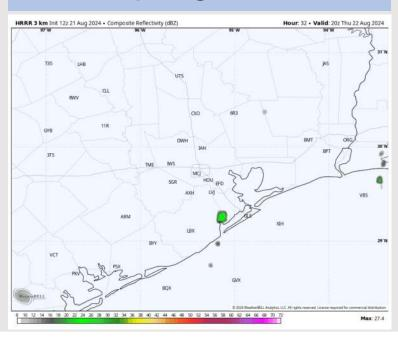
Precip: Isolated pop-up showers / storms (20%) will be possible for all stations from 12 PM – 6 PM. Dry conditions are favored for the rest of the night.

Wind: Winds will be generally out of the E/SE throughout the day, becoming variable at times. N of Morgan's Point: Winds at 3 – 8 kts through the day. S of Morgan's Point: Winds at 4 – 8 kts through 7 PM, slowly increasing to 8 – 13 kts through the rest of the PM.

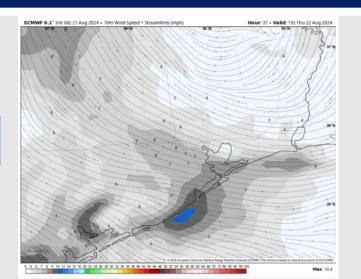
High Temps: N of Morgan's Point: Near 100 F. S of Morgan's Point: Lower to mid 90s F.

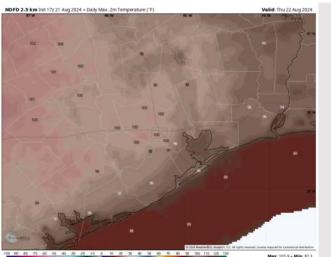
**Visibility:** Not anticipating any visibility concerns for Thursday.

#### Precip Image: 3 PM CT



Wind Speed: 2 PM CT





High Temps Thursday

## Houston Pilots: FRI. 8/23/2024





#### **Forecast Discussion**

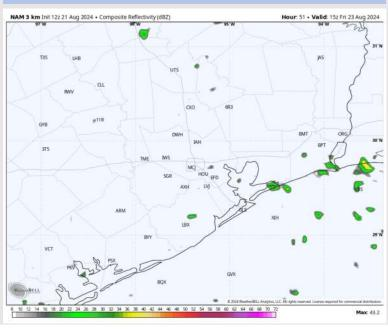
**Precip:** 10% chance for a brief shower from 7 AM – 12 PM. Dry conditions are favored for the rest of Friday.

Wind: Variable winds will be present until 11 AM where they will settle out of the E/SE for the rest of Friday. N of Morgan's Point: Winds at 2 – 8 kts through the entire day. S of Morgan's Point: Winds at 3 – 8 kts through 3 PM before increasing to 5 – 10kts for the rest of the night.

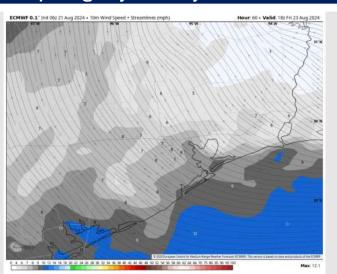
High Temps: N of Morgan's Point: Mid to upper 90s F. S of Morgan's Point: Near 90 F.

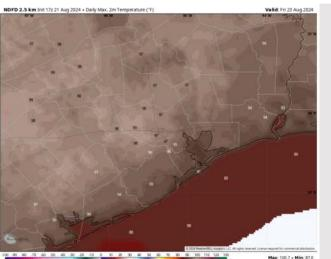
**Visibility:** Not anticipating any visibility concerns for Friday.

#### Precip Image: 10 AM CT



Wind Speed 1 PM CT





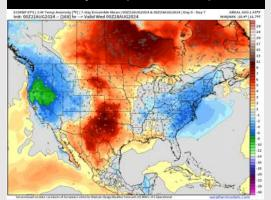
High Temps Friday

## Houston Pilots: 8/21/24

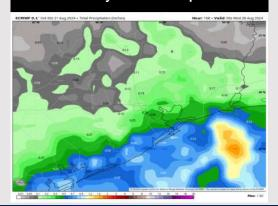




#### **Next 7 Day Temperature Departure**



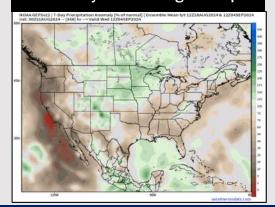
**Next 7 Day Total Precipitation** 



8-14 Day Temperature Departure



8-14 Day % of Average Precip.



#### **15-30 Day Temperature Departure**







- ➤ Temps are expected to be above normal for the week 1 timeframe. Although more dry time than not, we are expecting a few hit/miss rain chances are expected daily.
- ➤ Above average temperatures and slightly below / near normal precipitation chances are favored for the week 2 timeframe.
- ➤ Above normal temperatures and below average precipitation chances are expected for the weeks ¾ timeframe. As we approach late August & going into September, Atlantic tropical activity looks to ramp up. We will be monitoring closely and providing updates as needed.