Houston Pilots Forecast Package

Updated: 12:00 AM CT Monday, May 6, 2024

Forecaster: Jonathan Kipper

Weather Headlines

- Outside of light precip chances later in the PM hours, a drier week is anticipated ahead.
- Not anticipating any fog concerns over the coming days
- Expecting some gustier winds to continue over the next couple of days, especially S of Morgan's Point.



Houston Pilots



As always, please do not hesitate to reach out to us with any forecast questions via the chat option on Clarity or our on-call number, (317)-560-8122 press 1 for forecast questions.

Houston Pilots Visibility Chart (miles)



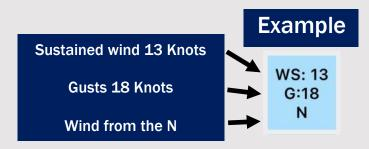


Time	Sun 1pm	Sun 2pm	Sun 3pm	Sun 4pm	Sun 5pm	Sun 6pm	Sun 7pm	Sun 8pm	Sun 9pm	Sun 10pm	Sun 11pm	Mon 12am	Mon 1am	Mon 2am	Mon 3am	Mon 4am	Mon 5am	Mon 6am	Mon 7am	Mon 8am	Mon 9am	Mon 10am	Mon 11am	Mon 12pm
610 Bridge	6	6	6	6	6	10	10	10	10	10	10	10	9	6	5	4	4	4	3	3	5	7	7	10
Kinder 1	6	7	6	6	6	10	10	10	10	10	10	10	9	6	6	5	4	4	3	3	5	7	9	10
Greens Bayou	6	7	5	6	6	10	10	10	10	10	10	10	9	6	6	5	4	4	3	3	5	7	7	10
Shell Crude	7	9	5	6	6	10	10	10	10	10	10	10	10	7	6	6	5	5	4	4	6	7	9	10
Lynchburg Ferries	6	7	5	6	6	10	10	10	10	10	10	10	9	6	6	5	5	4	3	3	5	6	7	9
Exxon 3	7	9	5	6	6	10	10	10	10	10	10	10	10	7	6	6	5	5	4	4	6	7	9	10
Morgans Point	9	7	5	6	6	10	10	10	10	10	10	10	10	6	6	6	5	5	4	4	6	7	9	9
75/76	7	7	6	4	6	10	10	10	9	7	8	9	7	6	8	8	5	4	8	8	8	8	9	10
63/64	6	7	6	4	6	9	10	10	9	7	8	9	7	6	8	8	5	4	8	8	8	9	9	10
51/52	4	6	6	5	6	7	10	10	9	7	8	7	7	6	8	8	4	7	8	8	8	9	9	10
37/38	4	6	6	5	6	7	10	10	9	7	8	7	7	6	8	8	5	8	8	8	8	9	9	9
25/26	6	6	6	5	6	7	10	10	9	7	8	9	7	6	8	8	6	8	8	8	9	9	9	9
11/12	5	6	6	5	6	6	10	10	9	6	6	6	6	6	8	8	7	8	8	9	9	9	9	9
1 & 2 Bravo	4	6	4	4	5	5	6	6	6	6	5	5	5	4	8	8	8	8	8	9	9	9	9	9

NOTE: This is automated data that may/may not agree with the official BAM thinking that's found on the daily slides or special visibility report slides. This data should be used as a guide only

Houston Pilots Wind Chart







Imme Knots Sum Sum Sum Sum Sum Sum Sum Sum Sum Mon	Mon Mon Mon 9am 10am 11am 7 9 10 14 16 18 SSE SSE SSE 9 9 9 14 16 18 SSE SSE SSE 7 9 9 14 16 18 SSE SSE SSE 7 9 9
610 Bridge 13 13 12 11 10 10 8 7 7 6 6 6 5 5 5 5 6 6 610 Bridge 22 26 27 23 23 21 20 21 17 15 14 12 12 11	7 9 10 14 16 18 SSE SSE SSE 8 9 9 14 16 18 SSE SSE SSE SSE SSE
610 Bridge 22 26 27 25 23 21 20 21 17 15 14 12 12 11	14 16 18 SSE SSE SSE 8 9 9 14 16 18 SSE SSE SSE
FE SE SE<	SSE SSE SSE 8 9 9 14 16 18 SSE SSE SSE
Kinder 1 22 26 27 23 23 22 19 21 16 15 14 13 12 12 11 11 12 11 12 11 12 13 13 step <	8 9 9 14 16 18 SSE SSE SSE
SE SE SE SSE	SSE SSE SSE
Greens Bayou 23 25 26 25 26 25 23 21 19 20 17 13 14 13 12 12 11 11 10 11 11 11 12 13 Ste <	SSE SSE SSE
Greens Bayou 23 25 26 25 23 21 19 20 17 13 14 13 12 12 11 11 10 11 11 11 12 13 See SSE	
SE SSE SSE SSE SSE SE Lynchburg Ferries	
Shell Crude 11 12 13 13 11 11 9 9 9 7 7 6 6 6 5 5 5 5 6 6 7 Shell Crude 22 24 26 25 23 21 19 20 17 14 13 13 12 12 11	13 15 17
Shell Crude 22 24 26 25 23 21 19 20 17 14 13 13 12 11	SSE SSE SSE
SE SSE SSE SSE SE SSE	14 16 17
12 13 13 12 11 11 9 9 9 7 7 6 5 5 5 5 6 5 6 5 6 5 5 5 5 5 5 6 5 6 5 </td <td>SSE SSE SSE</td>	SSE SSE SSE
55E 55E <td>8 9 10</td>	8 9 10
14 13 14 14 12 12 12 11 11 11 9 10 9 9 9 10 14 14 13 13 13 13 14 14 14 15 15 15 15 13 12 13 11 11 11 10 9 9 9 9 9 9 10 10 9 11 11 11 11 11 11 11 11 11 11 11 11 11 11 11 11 11	14 16 17
Exxon 3 24 25 27 26 23 21 20 20 19 16 16 14 14 13 13 13 13 14 14 14 15 SEE SSE SSE <th< td=""><td>SSE SSE SSE 11 12 12</td></th<>	SSE SSE SSE 11 12 12
SE SSE SSE SSE SE SE SE SE SE SSE	11 12 12 16 17 17
Morgans Point 24 27 27 26 24 21 20 20 19 17 16 14 13 <th13< th=""> 13 13</th13<>	
Morgans Point 24 27 27 26 24 21 20 20 19 17 16 14 13 <th13< th=""> 13 13</th13<>	SSE SSE SSE 11 12 12
17 19 19 17 17 16 17 15 15 14 13 13 13 13 13 13 13 15 14 15 15 75/76 26 28 27 28 26 25 22 21 21 20 18 18 19 18 21 21 21 21	16 17 17
75/76 26 28 28 27 28 26 25 22 21 21 21 20 18 18 18 19 18 21 21 21 21 21 21	SSE SSE SSE
	15 15 15
	21 21 22
<u>SE SE S</u>	SSE SSE SSE 15 15 15
63/64 24 27 28 27 28 26 25 23 22 21 19 19 18 18 17 18 18 20 21 21 21 21	21 21 21
	SSE SSE SSE
SE SSE SE	14 13 14
51/52 23 26 27 25 24 24 22 21 2 0 18 18 18 16 17 17 16 19 19 20 21 21	21 19 21
<mark>SE SE S</mark>	55E 55E 55E 14 13 14
37/38 22 25 23 25 23 25 23 21 19 18 17 18 18 17 17 16 16 18 19 19 20 21 SE SE S	21 20 21
<mark>SE SE S</mark>	55E 55E 55E 13 13 14
25/26 22 23 23 23 25 22 20 18 17 16 16 16 15 16 15 16 15 16 18 17 18 19	19 19 21
SE SE S	SSE SSE SSE 12 13
<u>11/12</u> 21 21 21 22 23 22 19 19 17 16 16 15 14 13 13 13 13 14 14 15 16	18 17 19
ESE SE	SSE SSE SSE 13 13 13
14 14 15 15 16 13 14 12 13 13 12 12 11 11 11 12 12 13	
1 & 2 Bravo 20 20 21 22 24 26 21 20 19 19 20 20 18 17 16 16 16 18 18 18 18 18 18 ESE ESE ESE ESE ESE ESE SE SE SE SE SE	19 18 19
ESE ESE <mark>se ese se se s</mark> e se se se sse sse sse ss	SSE SSE SSE

NOTE: This is automated data that may/may not agree with the official BAM thinking that's found on the daily slides. This data should be used as a guide only

Houston Pilots: Mon. 5/6/2024



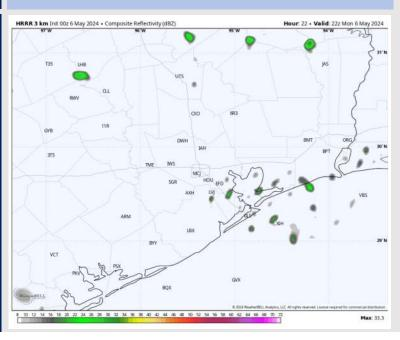
Forecast Discussion

Precip: Isolated showers be possible after 5 PM with dry conditions favored before.

Wind: Winds will be out of the SE / SSE throughout the day. N of Morgan's Point: Winds at 3 – 8 kts through 10 AM, before increasing to 8-13 kts the rest of the day. S of Morgan's Point: Winds at 9-14 kts throughout the majority of the day before increasing to 15-20 kts after 6 PM Wind gusts of 22-28 kts S of Morgan's Point after 4 PM.

High Temps: N of Morgan's Point: Mid 80s F. S of Morgan's Point: Upper 70s F.

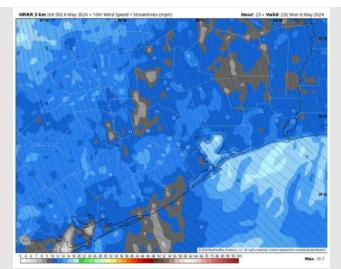
Precip Image: 5 PM CT



Visibility: Not anticipating fog risks for today.

Wind Speed:

6 PM CT



High Temps Today

Houston Pilots: Tue. 5/7/2024



Forecast Discussion

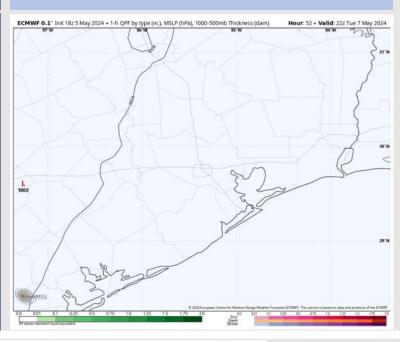
Precip: Favoring dry conditions throughout the day on Tuesday.

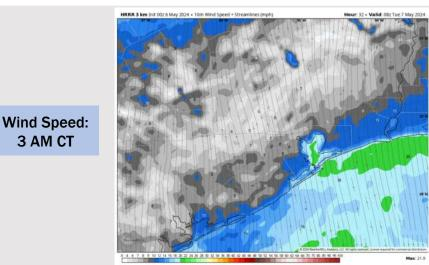
Wind: Winds out of S/SE throughout TUE. N of Morgan's Point: Winds at 6-11 kts throughout the entire day. S of Morgan's Point: Winds at 14-19 kts through 10 AM before decreasing to 9-14 kts the rest of the day. Wind gusts of 22-27 kts S of Morgan's Point will be possible through 10 AM.

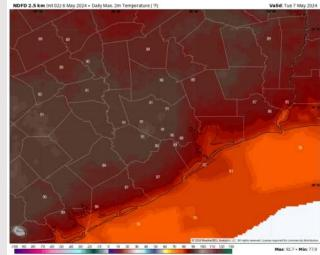
High Temps: N of Morgan's Point: Upper 80s F S of Morgan's Point: Low 80's F.

Visibility: Not anticipating any fog concerns for TUE.

Precip Image: 5 PM CT







High Temps Tuesday

Houston Pilots: Wed. 5/8/2024



Forecast Discussion

Precip: Dry conditions are favored for Wednesday.

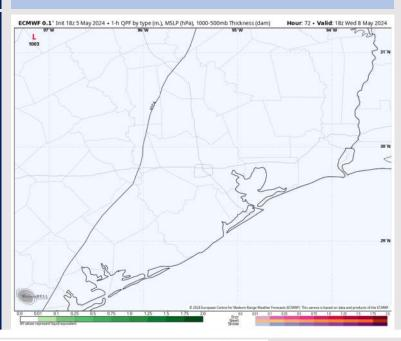
Wind: Favoring winds to be out od the S/SE for WED. N of Morgan's Point: Winds at 9-14 kts throughout the day WED. S of Morgan's Point: Winds at 11-17 kts throughout the day.

High Temps: N of Morgan's Point: Upper 80s F. S of Morgan's Point: Low 80s F.

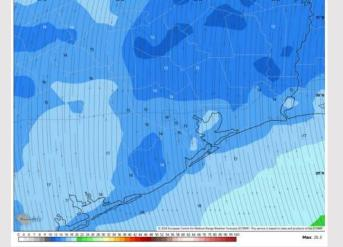
Visibility: Not anticipating any fog risks for Wednesday

CMWF 0.1' Init 182 5 May 2024 + 10m Wind 5p

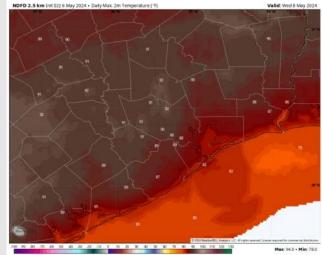
Precip Image: 1 PM CT



Wind Speed 1 PM CT



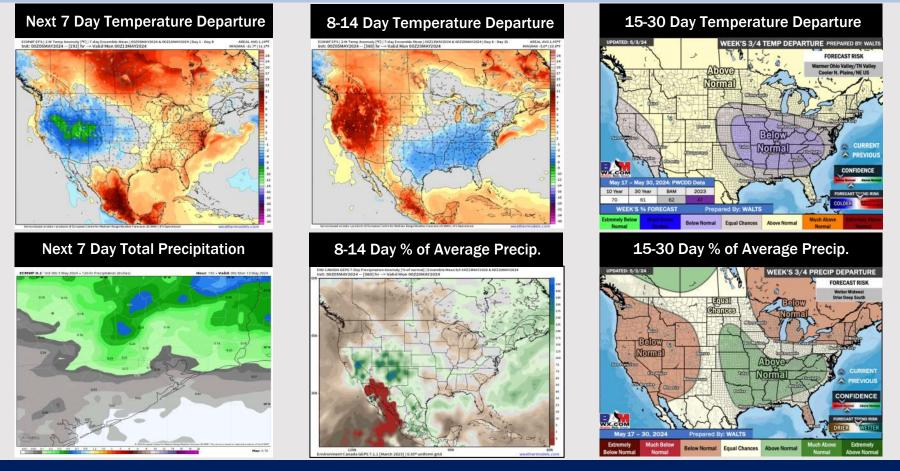
our: 72 + Valid: 182 Wed 8 May 2



High Temps Wednesday

Houston Pilots: 5/6/24





- Outside of minor rain chances this evening, a drier week ahead with next rain chances working in this weekend. Temps are expected to be above normal for the week 1 timeframe.
- Near normal precipitation chances are at play during the week 2 timeframe. Temps are expected to be below normal.
- Above normal chances for precipitation are favored in the weeks ³/₄ timeframe. Temperatures expected to be near normal for the weeks 3 and 4 timeframe.