Houston Pilots Forecast Package

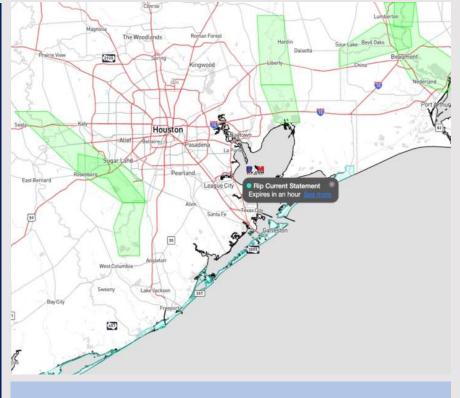
Updated: 11:05 PM CT Thursday, May 23, 2024

Forecaster: Xander Lowry



Weather Headlines

- Favoring dry conditions into the weekend.
- No additional fog concerns over the next few days
- Winds will be elevated over the next 24 hours out of the SE, with gusts able to reach 25-30 kts at times resulting in increased wave heights.



Current Radar: 11:05 PM CT



As always, please do not hesitate to reach out to us with any forecast questions via the chat option on Clarity or our on-call number, (317)-560-8122 press 1 for forecast questions.

Houston Pilots Wave Height Update



Elevated winds out of

the SE for an extended

resulting in an increase

in wave heights at the

Boarding Station. By 5

PM THU, wave heights

are forecasted to be

Boarding Station.

around 3 – 4 ft at the

By 7 AM Friday, winds at

the Boarding Station will

have reached the 3.5 –

4.5 ft range. Waves will

4 ft by noon on Friday.

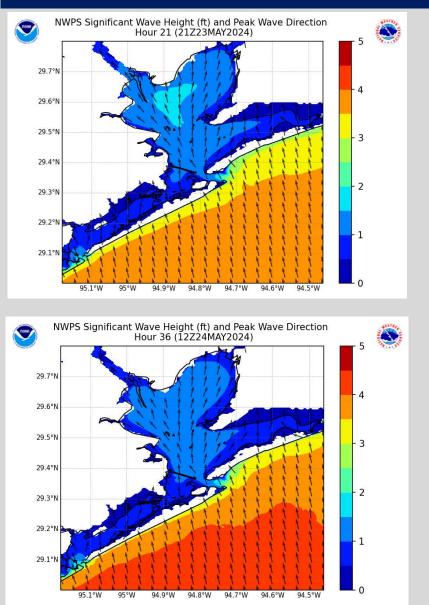
drop back down to under

period of time is

Significant Wave Height Image

5 PM CT THU

7 AM CT FRI



Houston Pilots Visibility Chart (miles)



Above Normal Below Normal

Time	Wed 11pm	Thu 12am	Thu 1am	Thu 2am	Thu 3am	Thu 4am	Thu 5am	Thu 6am	Thu 7am	Thu 8am	Thu 9am	Thu 10am	Thu 11am	Thu 12pm	Thu 1pm	Thu 2pm	Thu 3pm	Thu 4pm	Thu 5pm	Thu 6pm	Thu 7pm	Thu 8pm	Thu 9pm	Thu 10pm
610 Bridge	10	10	10	10	9	7	7	9	6	6	10	10	10	10	10	10	10	10	10	10	10	10	10	10
Kinder 1	10	10	10	10	9	7	7	9	6	6	10	10	10	10	10	10	10	10	10	10	10	9	10	10
Greens Bayou	10	10	10	10	9	7	7	9	6	6	10	10	10	10	10	10	10	10	10	10	10	9	10	10
Shell Crude	10	10	10	10	9	7	7	9	6	6	10	10	10	10	10	10	10	10	10	10	10	9	10	10
Lynchburg Ferries	10	10	10	10	9	7	7	9	6	6	10	10	10	10	10	10	10	10	10	10	10	9	10	10
Exxon 3	10	10	10	10	9	7	7	9	6	6	9	10	10	10	10	10	10	10	10	10	10	9	10	10
Morgans Point	10	10	10	10	9	7	7	7	6	6	9	10	10	10	10	10	10	10	10	10	10	9	10	10
75/76	10	9	6	6	6	5	6	6	4	6	7	10	10	10	10	10	9	7	9	10	9	6	9	9
63/64	10	9	6	6	6	5	6	6	4	6	7	10	10	10	10	10	9	7	9	10	9	6	9	9
51/52	10	9	6	6	6	5	6	6	4	5	6	9	10	10	10	10	7	6	7	7	6	6	7	9
37/38	10	9	6	6	6	5	6	6	4	5	6	9	10	10	10	10	7	6	7	7	6	6	7	9
25/26	10	9	6	6	6	6	6	6	4	5	6	9	10	10	10	10	6	6	7	6	6	6	6	9
11/12	10	6	6	6	5	5	5	5	4	5	6	9	10	10	10	10	6	6	6	6	6	6	6	9
1 & 2 Bravo	6	6	5	4	4	4	4	4	4	4	5	6	6	7	9	6	5	4	5	5	5	4	6	9

NOTE: This is automated data that may/may not agree with the official BAM thinking that's found on the daily slides or special visibility report slides. This data should be used as a guide only

Houston Pilots Wind Chart



| Forecast Confidence | |

 |

 | | | | |
 | | | | | | Example |
 | |
 | | | | | | |
|---------------------|--
--
--
--
--
--
---|---|--|---
---|---|---|---|--|---
---|---|--|---
--|---
--|--|---|--|---|
| | | Above
Normal

 |

 | | | Below
Normal | |
 | | | | | | 51 | Sustained wind 13 Knots
Gusts 18 Knots
Wind from the N
 | |
 | | | | WS: 13
G:18
N | | |
| Wed | Thu | Thu

 | Thu

 | Thu | Thu | Thu | Thu | Thu
 | Thu | Thu | Thu | Thu | Thu | Thu | Thu
 | Thu | Thu
 | Thu | Thu | Thu | Thu | Thu | Thu |
| 11pm | 12am | 1am

 | 2am

 | 3am | 4am | 5am | 6am | 7am
 | 8am | 9am | 10am | 11am | 12pm | 1pm | 2pm
 | 3pm | 4pm
 | 5pm | 6pm | 7pm | 8pm | 9pm | 10pm |
| 9 | 9 | 9

 | 9

 | 8 | 8 | 8 | 7 | 7
 | 8 | 8 | 9 | 9 | 10 | 11 | 11
 | 12 | 12
 | 12 | 11 | 11 | 10 | 10 | 9 |
| 19 | 20 | 20

 | 19

 | 18 | 17 | 16 | 15 | 15
 | 16 | 16 | 18 | 19 | 20 | 21 | 23
 | 23 | 24
 | 23 | 22 | 21 | 21 | 20 | 19 |
| SE | SE | SE

 | SE

 | SE | SE | SE | SE | SE
 | SSE | SSE | SSE | S | S | S | S
 | S | S
 | S | S | 5 | SSE | SSE | SSE |
| 9 | 9 | 9

 | 9

 | 8 | 8 | 8 | 7 | 7
 | 8 | 8 | 9 | 9 | 10 | 11 | 11
 | 12 | 12
 | 12 | 11 | 11 | 10 | 9 | 9 |
| 19 | 20 | 20

 | 19

 | 18 | 17 | 16 | 15 | 15
 | 16 | 16 | 18 | 19 | 20 | 21 | 22
 | 23 | 23
 | 23 | 22 | 21 | 21 | 20 | 19 |
| SE | SE | SE

 | SE

 | SE | SE | SE | SE | SE
 | SSE | SSE | SSE | S | S | S | S
 | 5 | S
 | \$ | S | 5 | SSE | SSE | SSE |
| 9 | 9 | 9

 | 9

 | 8 | 8 | 8 | 7 | 7
 | 8 | 8 | 9 | 9 | 10 | 11 | 11
 | 12 | 12
 | 12 | 11 | 11 | 10 | 9 | 9 |
| 19 | 19 | 20

 | 19

 | 18 | 17 | 16 | 16 | 15
 | 16 | 16 | 18 | 19 | 20 | 21 | 21
 | 22 | 22
 | 22 | 21 | 20 | 20 | 19 | 18 |
| SE | SE | SE

 | SE

 | SE | SE | SE | SE | SE
 | SSE | SSE | SSE | S | S | S | S
 | S | S
 | SSE | SSE | SSE | SSE | SSE | SSE |
| 9 | 9 | 9

 | 9

 | 9 | 8 | 8 | 7 | 7
 | 8 | 9 | 9 | 10 | 10 | 11 | 11
 | 12 | 12
 | 12 | 11 | 11 | 10 | 9 | 9 |
| 19 | 19 | 20

 | 19

 | 18 | 17 | 16 | 16 | 16
 | 16 | 16 | 18 | 19 | 20 | 21 | 21
 | 22 | 22
 | 22 | 21 | 20 | 20 | 19 | 18 |
| SE | SE | SE

 | SE

 | SE | SE | SE | SE | SE
 | SSE | SSE | SSE | S | S | S | S
 | S | S
 | SSE | SSE | SSE | SSE | SSE | SSE |
| 9 | 9 | 9

 | 9

 | 8 | 8 | 8 | 7 | 7
 | 8 | 9 | 9 | 10 | 11 | 11 | 11
 | 12 | 12
 | 12 | 11 | 11 | 10 | 9 | 9 |
| 19 | 19 | 20

 | 19

 | 18 | 17 | 16 | 16 | 16
 | 16 | 16 | 18 | 19 | 20 | 21 | 21
 | 22 | 22
 | 22 | 21 | 20 | 20 | 19 | 18 |
| SE | SE | SE

 | SE

 | SE | SE | SE | SE | SSE
 | SSE | SSE | SSE | S | S | S | SSE
 | SSE | SSE
 | SSE | SSE | SSE | SSE | SSE | SSE |
| 13 | 14 | 14

 | 14

 | 13 | 13 | 13 | 12 | 11
 | 11 | 11 | 11 | 12 | 12 | 13 | 13
 | 14 | 14
 | 14 | 14 | 14 | 13 | 13 | 13 |
| 20 | 21 | 21

 | 20

 | 19 | 18 | 18 | 17 | 17
 | 18 | 17 | 18 | 19 | 20 | 21 | 21
 | 22 | 22
 | 22 | 21 | 21 | 21 | 20 | 19 |
| SE | SE | SE

 | SE

 | SE | SE | SE | SE | SE
 | SSE | SSE | SSE | SSE | SSE | SSE | SSE
 | SSE | SSE
 | SSE | SSE | SSE | SSE | SSE | SSE |
| 13 | 14 | 14

 | 14

 | 13 | 13 | 13 | 12 | 11
 | 12 | 11 | 11 | 12 | 12 | 13 | 13
 | 14 | 14
 | 14 | 13 | 13 | 13 | 13 | 13 |
| 20 | 21 | 21

 | 20

 | 19 | 19 | 19 | 18 | 17
 | 18 | 17 | 18 | 19 | 20 | 21 | 21
 | 22 | 22
 | 22 | 21 | 21 | 21 | 20 | 19 |
| SE | SE | SE

 | SE

 | SE | SE | SE | SE | SE
 | SSE | SSE | SSE | SSE | SSE | SSE | SSE
 | SSE | SSE
 | SSE | SSE | SSE | SSE | SSE | SSE |
| 15 | 15 | 16

 | 16

 | 15 | 15 | 14 | 14 | 13
 | 13 | 13 | 13 | 13 | 13 | 13 | 14
 | 14 | 14
 | 14 | 14 | 14 | 14 | 14 | 14 |
| 22 | 22 | 23

 | 22

 | 22 | 21 | 21 | 20 | 19
 | 20 | 19 | 19 | 20 | 21 | 21 | 22
 | 22 | 22
 | 22 | 22 | 21 | 21 | 21 | 20 |
| SE | SE | SE

 | SE

 | SE | SE | SE | SE | SSE
 | SSE | SSE | SSE | SSE | S | SSE | SSE
 | SSE | SSE
 | SSE | SSE | SSE | SSE | SSE | SSE |
| 15 | 15 | 16

 | 16

 | 15 | 15 | 15 | 14 | 13
 | 13 | 13 | 13 | 13 | 13 | 13 | 13
 | 14 | 14
 | 14 | 14 | 14 | 14 | 14 | 14 |
| 22 | 22 | 23

 | 22

 | 22 | 21 | 21 | 20 | 20
 | 20 | 20 | 19 | 20 | 21 | 21 | 22
 | 22 | 22
 | 22 | 22 | 21 | 21 | 20 | 20 |
| SE | SE | SE

 | SE

 | SE | SE | SE | SE | SSE
 | SSE | SSE | SSE | SSE | S | SSE | SSE
 | SSE | SSE
 | SSE | SSE | SSE | SSE | SSE | SSE |
| 15 | 16 | 17

 | 17

 | 16 | 16 | 15 | 15 | 14
 | 14 | 14 | 13 | 13 | 13 | 13 | 13
 | 14 | 14
 | 14 | 14 | 14 | 14 | 14 | 14 |
| 21 | 22 | 23

 | 23

 | 22 | 22 | 22 | 21 | 20
 | 20 | 20 | 20 | 21 | 20 | 21 | 21
 | 21 | 21
 | 21 | 21 | 20 | 20 | 20 | 20 |
| SE | SE | SE

 | SE

 | SE | SE | SE | SE | SSE
 | SSE | SSE | SSE | SSE | S | S | 5
 | S | S
 | S | SSE | SSE | SSE | SSE | SSE |
| 15 | 15 | 16

 | 16

 | 16 | 15 | 15 | 15 | 14
 | 14 | 13 | 13 | 13 | 13 | 13 | 13
 | 14 | 14
 | 14 | 13 | 13 | 13 | 14 | 14 |
| 21 | 22 | 22

 | 23

 | 22 | 22 | 22 | 21 | 20
 | 20 | 20 | 19 | 20 | 20 | 21 | 20
 | 21 | 21
 | 21 | 20 | 19 | 20 | 20 | 20 |
| SE | SE | SE

 | SE

 | SE | SE | SE | SE | SSE
 | SSE | SSE | SSE | SSE | S | S | S
 | S | S
 | S | S | SSE | SSE | SSE | SSE |
| 14 | 15 | 15

 | 15

 | 15 | 15 | 15 | 14 | 13
 | 13 | 13 | 13 | 13 | 13 | 13 | 13
 | 13 | 14
 | 14 | 13 | 13 | 13 | 13 | 13 |
| 21 | 21 | 22

 | 22

 | 22 | 22 | 21 | 21 | 20
 | 20 | 19 | 19 | 20 | 20 | 20 | 20
 | 20 | 21
 | 20 | 20 | 19 | 20 | 20 | 20 |
| SE | SE | SE

 | SE

 | SE | SE | SE | SE | SSE
 | SSE | SSE | SSE | SSE | S | S | S
 | S | S
 | S | SSE | SSE | SSE | SSE | SSE |
| 13 | 13 | 14

 | 14

 | 14 | 14 | 13 | 13 | 13
 | 13 | 13 | 13 | 13 | 13 | 13 | 13
 | 13 | 13
 | 12 | 12 | 12 | 12 | 12 | 12 |
| 20 | 21 | 21

 | 21

 | 21 | 21 | 21 | 20 | 19
 | 19 | 19 | 19 | 19 | 19 | 19 | 19
 | 19 | 19
 | 19 | 19 | 19 | 19 | 19 | 19 |
| SE | SE | SE

 | SE

 | SE | SE | SE | SE | SSE
 | SSE | SSE | SSE | SSE | S | S | S
 | S | S
 | S | S | SSE | SSE | SSE | SSE |
| 15 | 15 | 17

 | 17

 | 17 | 17 | 16 | 15 | 15
 | 15 | 14 | 14 | 13 | 13 | 13 | 13
 | 13 | 13
 | 14 | 13 | 13 | 14 | 14 | 14 |
| 21 | 21 | 22

 | 23

 | 23 | 23 | 23 | 22 | 21
 | 21 | 21 | 19 | 20 | 19 | 20 | 19
 | 19 | 19
 | 20 | 19 | 19 | 20 | 20 | 20 |
| SE | SE | SE

 | SE

 | SE | SE | SE | SE | SE
 | SSE | SSE | SSE | SSE | S | S | S
 | S | S
 | SSE | SSE | SSE | SSE | SSE | SSE |
| | 11pm 9 19 SE 9 19 SE 9 19 SE 9 19 SE 19 SE 13 20 SE 13 20 SE 13 20 SE 15 21 SE 15 21 SE 13 20 SE 15 21 SE 13 20 SE 15 21 SE 14 21 SE 13 20 SE 14 21 SE 15 21 SE | 11pm 12am 9 9 19 20 SE SE 9 9 19 20 SE SE 9 9 19 20 SE SE 9 9 19 19 SE SE 9 9 9 9 9 9 9 9 9 9 9 9 9 9 9 9 120 21 SE SE 15 15 15 16 21 22 SE SE 15 15 21 22 SE SE 14 15 21 22 SE SE 13 13 20 21 <td>Wed
11pm Thu
12am Thu
1am 9 9 9 19 20 20 SE SE SE 9 9 9 9 9 9 9 9 9 9 9 9 9 9 9 9 9 9 9 9 9 9 9 9 9 9 9 9 9 9 9 9 9 9 9 9 9 9 9 9 9 9 9 9 9 9 9 9 9 9 10 20 21 21 21 22 23 5E SE SE 15 15 16 21 22 22 SE<td>Wed
11pmThu
12amThu
1amThu
2am9920195ESESESE51516162021212025SESESE15151616222223235ESESESE1515151621222223313141420212121212222235ESESESE1515151521222223313</td><td>Wed
11pm Thu
12am Thu
1am Thu
2am Thu
3am 9 9 9 9 8 9 9 9 9 8 9 9 9 9 8 9 9 9 9 8 9 9 9 9 8 9 9 9 9 8 9 9 9 9 8 9 9 9 9 8 9 9 9 9 8 9 9 9 9 8 9 9 9 9 9 9 9 9 9 9 19 10 20 19 18 SE SE SE SE SE 13 14 14 14 13 20 21 21 20 19 SE SE</td><td>Wed
11pm Thu
12am Thu
1am Thu
2am Thu
3am Thu
4am 9 9 9 9 8 8 9 9 9 9 8 8 9 9 9 9 8 8 9 9 9 9 8 8 9 9 9 9 8 8 9 9 9 9 8 8 9 9 9 9 8 8 19 20 20 19 18 17 SE SE SE SE SE SE 9 9 9 9 8 8 19 19 20 19 18 17 SE SE SE SE SE SE SE 9 9 9 9 9 8 8 17 SE SE</td><td>Wed
Ipm Thu
12am Thu
1am Thu
2am Thu
3am Thu
4am Thu
5am Thu
4am Thu
5am Thu
4am Thu
5am <</td><td>Wed
11pm Thu
12am Thu
1am Thu
2am Thu
3am Thu
4am Thu
5am Thu
6am 9 9 9 9 8 8 8 7 SE SE</td><td>Wed
Normal Thu
Sam Thu
Sam</td><td>Above
Normal Thu
3am Thu
4am Thu
5am Thu
5am</td><td>Wed
tipm Thu
20 Thu
2</td><td>Above
Normal Subsection Below
Normal Wed
tipm Thu
12am Thu
1am Thu
2am Thu
3am Thu
4am Thu
5am Thu
6am Thu
7am Thu
8am Thu
8am Thu
7am Thu
7am</td><td>Above
Normal Thu
3am Thu
4am Thu
5am Thu
5am</td><td>Weight Thu Thu<</td><td>Wed
P Thu
Tam Thu
Tam</td><td>Above
Normal The
Tam The
Sam The
Am The
Tam Below
Normal Sustain
Sam Wed
Tipm The
Tam The
Tam</td><td>Above
Normal Thu <t< td=""><td>Above
Normal Thu Thu Below
Normal Sustained wind 13
Gusts 18 km Werd Thu Thu</td></t<><td>Above
Normal Below
Normal Below
Normal Below
Normal Sustained wind 13 know
Gusts 18 knots Wind Formal The State The State</td><td>View Normal Below
Normal Sustained wind 13 Knots
Bussel Sustained wind 13 Knots
Bussel View Normal Below
Normal Normal Sustained wind 13 Knots
Bussel Sustained wind 13 Knots
Bussel View Normal Normal Normal Normal Sustained wind 13 Knots
Bussel Sustained wind 13 Knots
Bussel View Num <</td><td>View Normal The The</td><td>View Normal Below Normal Sustained wind 13 Knots Sustained wind 13 Knots View Normal Normal Sustained wind 13 Knots Sustained wind 13 Knots Sustained wind 13 Knots Sustained wind 13 Knots View Tha Tha</td><td>Normal Sustained wind 13 Knots Sustained wind 13 Knots Sustained wind 13 Knots Normal Normal Sustained wind 13 Knots Sustained wind 13 Knots Wind from the N Vind from the N Vind from the N Vind from the N Vind from the N Normal Normal Normal Normal Normal Normal Normal Vind from the N Normal Normal<!--</td--></td></td></td> | Wed
11pm Thu
12am Thu
1am 9 9 9 19 20 20 SE SE SE 9 9 9 9 9 9 9 9 9 9 9 9 9 9 9 9 9 9 9 9 9 9 9 9 9 9 9 9 9 9 9 9 9 9 9 9 9 9 9 9 9 9 9 9 9 9 9 9 9 9 10 20 21 21 21 22 23 5E SE SE 15 15 16 21 22 22 SE <td>Wed
11pmThu
12amThu
1amThu
2am9920195ESESESE51516162021212025SESESE15151616222223235ESESESE1515151621222223313141420212121212222235ESESESE1515151521222223313</td> <td>Wed
11pm Thu
12am Thu
1am Thu
2am Thu
3am 9 9 9 9 8 9 9 9 9 8 9 9 9 9 8 9 9 9 9 8 9 9 9 9 8 9 9 9 9 8 9 9 9 9 8 9 9 9 9 8 9 9 9 9 8 9 9 9 9 8 9 9 9 9 9 9 9 9 9 9 19 10 20 19 18 SE SE SE SE SE 13 14 14 14 13 20 21 21 20 19 SE SE</td> <td>Wed
11pm Thu
12am Thu
1am Thu
2am Thu
3am Thu
4am 9 9 9 9 8 8 9 9 9 9 8 8 9 9 9 9 8 8 9 9 9 9 8 8 9 9 9 9 8 8 9 9 9 9 8 8 9 9 9 9 8 8 19 20 20 19 18 17 SE SE SE SE SE SE 9 9 9 9 8 8 19 19 20 19 18 17 SE SE SE SE SE SE SE 9 9 9 9 9 8 8 17 SE SE</td> <td>Wed
Ipm Thu
12am Thu
1am Thu
2am Thu
3am Thu
4am Thu
5am Thu
4am Thu
5am Thu
4am Thu
5am <</td> <td>Wed
11pm Thu
12am Thu
1am Thu
2am Thu
3am Thu
4am Thu
5am Thu
6am 9 9 9 9 8 8 8 7 SE SE</td> <td>Wed
Normal Thu
Sam Thu
Sam</td> <td>Above
Normal Thu
3am Thu
4am Thu
5am Thu
5am</td> <td>Wed
tipm Thu
20 Thu
2</td> <td>Above
Normal Subsection Below
Normal Wed
tipm Thu
12am Thu
1am Thu
2am Thu
3am Thu
4am Thu
5am Thu
6am Thu
7am Thu
8am Thu
8am Thu
7am Thu
7am</td> <td>Above
Normal Thu
3am Thu
4am Thu
5am Thu
5am</td> <td>Weight Thu Thu<</td> <td>Wed
P Thu
Tam Thu
Tam</td> <td>Above
Normal The
Tam The
Sam The
Am The
Tam Below
Normal Sustain
Sam Wed
Tipm The
Tam The
Tam</td> <td>Above
Normal Thu <t< td=""><td>Above
Normal Thu Thu Below
Normal Sustained wind 13
Gusts 18 km Werd Thu Thu</td></t<><td>Above
Normal Below
Normal Below
Normal Below
Normal Sustained wind 13 know
Gusts 18 knots Wind Formal The State The State</td><td>View Normal Below
Normal Sustained wind 13 Knots
Bussel Sustained wind 13 Knots
Bussel View Normal Below
Normal Normal Sustained wind 13 Knots
Bussel Sustained wind 13 Knots
Bussel View Normal Normal Normal Normal Sustained wind 13 Knots
Bussel Sustained wind 13 Knots
Bussel View Num <</td><td>View Normal The The</td><td>View Normal Below Normal Sustained wind 13 Knots Sustained wind 13 Knots View Normal Normal Sustained wind 13 Knots Sustained wind 13 Knots Sustained wind 13 Knots Sustained wind 13 Knots View Tha Tha</td><td>Normal Sustained wind 13 Knots Sustained wind 13 Knots Sustained wind 13 Knots Normal Normal Sustained wind 13 Knots Sustained wind 13 Knots Wind from the N Vind from the N Vind from the N Vind from the N Vind from the N Normal Normal Normal Normal Normal Normal Normal Vind from the N Normal Normal<!--</td--></td></td> | Wed
11pmThu
12amThu
1amThu
2am9920195ESESESE51516162021212025SESESE15151616222223235ESESESE1515151621222223313141420212121212222235ESESESE1515151521222223313 | Wed
11pm Thu
12am Thu
1am Thu
2am Thu
3am 9 9 9 9 8 9 9 9 9 8 9 9 9 9 8 9 9 9 9 8 9 9 9 9 8 9 9 9 9 8 9 9 9 9 8 9 9 9 9 8 9 9 9 9 8 9 9 9 9 8 9 9 9 9 9 9 9 9 9 9 19 10 20 19 18 SE SE SE SE SE 13 14 14 14 13 20 21 21 20 19 SE SE | Wed
11pm Thu
12am Thu
1am Thu
2am Thu
3am Thu
4am 9 9 9 9 8 8 9 9 9 9 8 8 9 9 9 9 8 8 9 9 9 9 8 8 9 9 9 9 8 8 9 9 9 9 8 8 9 9 9 9 8 8 19 20 20 19 18 17 SE SE SE SE SE SE 9 9 9 9 8 8 19 19 20 19 18 17 SE SE SE SE SE SE SE 9 9 9 9 9 8 8 17 SE SE | Wed
Ipm Thu
12am Thu
1am Thu
2am Thu
3am Thu
4am Thu
5am Thu
4am Thu
5am Thu
4am Thu
5am < | Wed
11pm Thu
12am Thu
1am Thu
2am Thu
3am Thu
4am Thu
5am Thu
6am 9 9 9 9 8 8 8 7 SE SE | Wed
Normal Thu
Sam Thu
Sam | Above
Normal Thu
3am Thu
4am Thu
5am Thu
5am | Wed
tipm Thu
20 Thu
2 | Above
Normal Subsection Below
Normal Wed
tipm Thu
12am Thu
1am Thu
2am Thu
3am Thu
4am Thu
5am Thu
6am Thu
7am Thu
8am Thu
8am Thu
7am Thu
7am | Above
Normal Thu
3am Thu
4am Thu
5am Thu
5am | Weight Thu Thu< | Wed
P Thu
Tam Thu
Tam | Above
Normal The
Tam The
Sam The
Am The
Tam Below
Normal Sustain
Sam Wed
Tipm The
Tam The
Tam | Above
Normal Thu Thu <t< td=""><td>Above
Normal Thu Thu Below
Normal Sustained wind 13
Gusts 18 km Werd Thu Thu</td></t<> <td>Above
Normal Below
Normal Below
Normal Below
Normal Sustained wind 13 know
Gusts 18 knots Wind Formal The State The State</td> <td>View Normal Below
Normal Sustained wind 13 Knots
Bussel Sustained wind 13 Knots
Bussel View Normal Below
Normal Normal Sustained wind 13 Knots
Bussel Sustained wind 13 Knots
Bussel View Normal Normal Normal Normal Sustained wind 13 Knots
Bussel Sustained wind 13 Knots
Bussel View Num <</td> <td>View Normal The The</td> <td>View Normal Below Normal Sustained wind 13 Knots Sustained wind 13 Knots View Normal Normal Sustained wind 13 Knots Sustained wind 13 Knots Sustained wind 13 Knots Sustained wind 13 Knots View Tha Tha</td> <td>Normal Sustained wind 13 Knots Sustained wind 13 Knots Sustained wind 13 Knots Normal Normal Sustained wind 13 Knots Sustained wind 13 Knots Wind from the N Vind from the N Vind from the N Vind from the N Vind from the N Normal Normal Normal Normal Normal Normal Normal Vind from the N Normal Normal<!--</td--></td> | Above
Normal Thu Thu Below
Normal Sustained wind 13
Gusts 18 km Werd Thu Thu | Above
Normal Below
Normal Below
Normal Below
Normal Sustained wind 13 know
Gusts 18 knots Wind Formal The State The State | View Normal Below
Normal Sustained wind 13 Knots
Bussel Sustained wind 13 Knots
Bussel View Normal Below
Normal Normal Sustained wind 13 Knots
Bussel Sustained wind 13 Knots
Bussel View Normal Normal Normal Normal Sustained wind 13 Knots
Bussel Sustained wind 13 Knots
Bussel View Num < | View Normal The The | View Normal Below Normal Sustained wind 13 Knots Sustained wind 13 Knots View Normal Normal Sustained wind 13 Knots Sustained wind 13 Knots Sustained wind 13 Knots Sustained wind 13 Knots View Tha Tha | Normal Sustained wind 13 Knots Sustained wind 13 Knots Sustained wind 13 Knots Normal Normal Sustained wind 13 Knots Sustained wind 13 Knots Wind from the N Vind from the N Vind from the N Vind from the N Vind from the N Normal Normal Normal Normal Normal Normal Normal Vind from the N Normal Normal </td |

NOTE: This is automated data that may/may not agree with the official BAM thinking that's found on the daily slides. This data should be used as a guide only

Houston Pilots: Thu. 5/23/2024



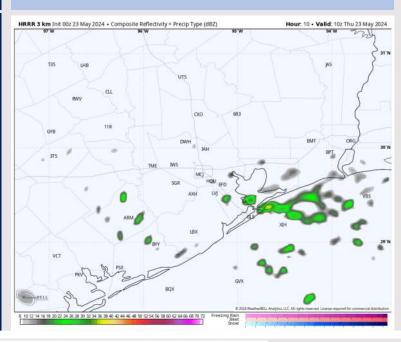
Forecast Discussion

Precip: Favoring dry conditions outside of scattered pockets of light rain/drizzle through 8AM tomorrow morning.

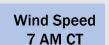
Wind: Winds out of the SE throughout the day today. N of Morgan's Point: Winds at 5-10 kts through 9 AM before increasing to 12-17 kts throughout the rest of the day. S of Morgan's Point: Winds at 19-24 kts throughout the AM hours today before decreasing to 13-18 kts during the PM. Wind gusts of 25-30 kts possible through 2 PM CT.

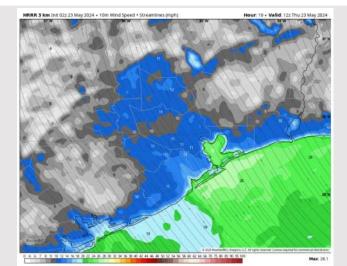
High Temps: N of Morgan's Point: Low 90s F. S of Morgan's Point: Low/Mid 80s F.

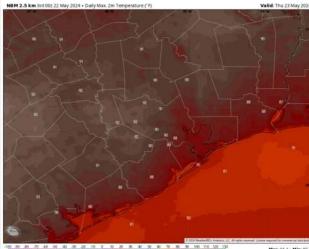
Precip Image: 5 AM CT



Visibility: Not anticipating fog for today.







High Temps Today

Houston Pilots: Fri. 5/24/2024



Forecast Discussion

Wind Speed:

5 AM CT

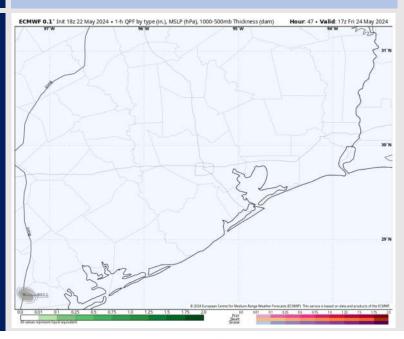
Precip: Favoring dry conditions for FRI.

Wind: Winds will remain out of the SE for Friday. N of Morgan's Point: Winds at 9 - 14 kts throughout the day. S of Morgan's Point: Winds at 15 - 20 kts through aside for a brief break in winds from 3 – 7 PM with winds of 10 – 15 kts. Wind gusts of 20-25 kts possible through 6 PM at all stations.

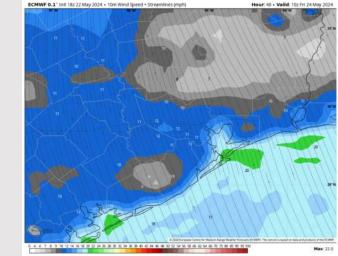
High Temps: N of Morgan's Point: Low 90s F. S of Morgan's Point: Low/Mid 80s F.

Visibility: Not anticipating any visibility concerns for FRI.

Precip Image: 12 PM CT



Valid: En 24 May 202



High Temps Friday

Houston Pilots: Sat. 5/25/2024



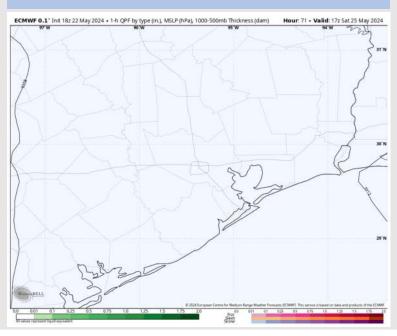
Forecast Discussion

Precip: Favoring dry conditions throughout the day on Saturday.

Wind: Winds will be out of S/SE through the day on Saturday. N of Morgan's Point: Winds will be 2 – 7 kts through 10AM when then winds will pick up to 9-14 kts throughout the rest of the Saturday. S of Morgan's Point: Winds will be at 14 – 19 kts throughout the day, aside from a window of 7 -12 kts winds from 8AM – 3 PM. Wind gusts of 20-25 kts possible for all stations throughout the day.

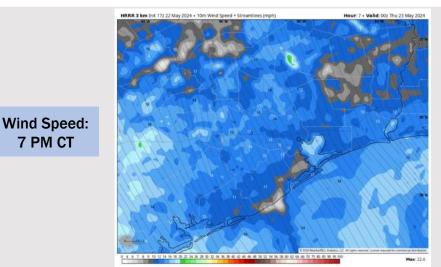
High Temps: N of Morgan's Point: Mid 90s F S of Morgan's Point: Low/Mid 80s F.

Precip Image: 12 PM CT



Visibility: No visibility concerns for Saturday

7 PM CT

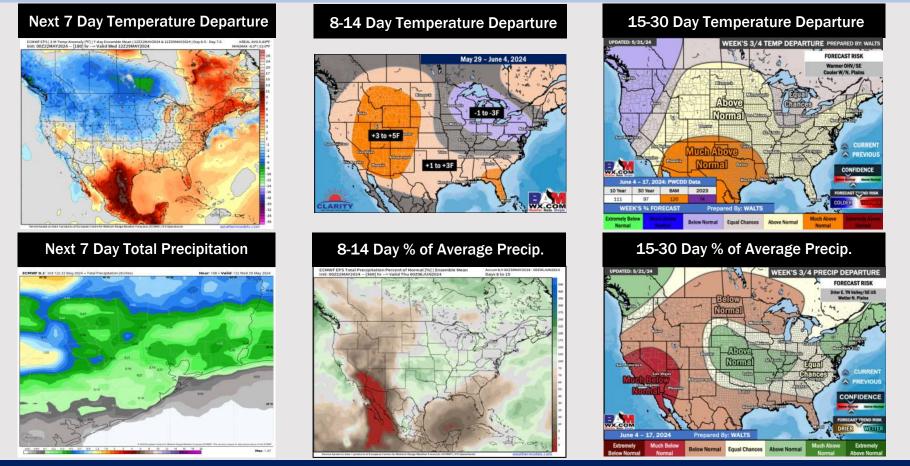


2.5 km Init 03z 23 May 2024 + Daily M Mallet: Sat 35 May 20

High Temps Saturday

Houston Pilots: 5/23/24





- Favoring a dry weekend with the next best rain chances to return Monday. Temps are expected to be above normal for the week 1 timeframe.
- Near normal precipitation chances are at play during the week 2 timeframe. Temps are expected to be slightly above normal.
- Below normal chances for precipitation are favored in the weeks ³/₄ timeframe. Temperatures expected to be much above normal for the weeks 3 and 4 timeframe.