Houston Pilots Forecast Package

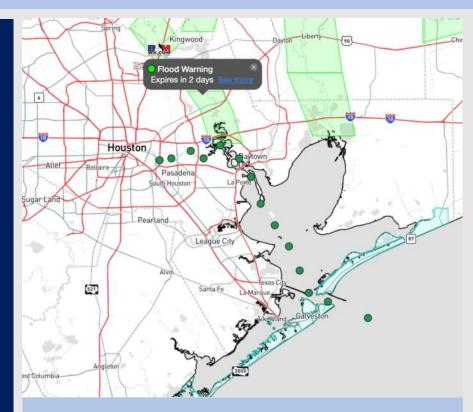
Updated: 1:00 PM CT Monday, May 6, 2024

Forecaster: Alyssa Elliott



Weather Headlines

- Outside of light precip chances this PM and TUE AM, a drier week is anticipated ahead.
- Not anticipating any fog concerns over the coming days.
- Expecting some gustier winds to continue over the next couple of days, especially S of Morgan's Point.



Current Radar: 12:40 PM CT



As always, please do not hesitate to reach out to us with any forecast questions via the chat option on Clarity or our on-call number, (317)-560-8122 press 1 for forecast questions.

Houston Pilots Visibility Chart (miles)





Mon

11pm

Above
Norma

Mon

9pm

Mon

10pm

Mon

8pm

Mon

1pm

Time

610 Bridge

Kinder 1

Greens Bayou

Shell Crude

Lynchburg Ferries

Exxon 3

Morgans Point

75/76

63/64

51/52

37/38

25/26

11/12

Mon

2pm

Mon

3pm

Mon

4pm

Mon

5pm

Mon

6pm

Mon

7pm

Forecast Co	nridence
Above	Below
Normal	Normal

Tue

12am

Tue

1am

Tue

2am

Tue

3am

Tue

4am

Tue

5am

Tue

6am

Tue

7am

Tue

8am

Tue

9am

Tue

10am

Tue

11am

Tue

12pm

1 & 2 Bravo	4	4	4	4	4	3	3	3	4	4	5	4	4	4	8	8	8	8	8	8	8	8	8	8
NOTE: This is automated data that may/may not agree with the official BAM thinking that's found on the daily slides or special visibility report slides. This data should be used as a guide only																								

Houston Pilots Wind Chart







Sustained wind 13 Knots

Gusts 18 Knots

WS: 13

G:18

N

Time Knots	Mon 1pm	Mon 2pm	Mon 3pm	Mon 4pm	Mon 5pm	Mon 6pm	Mon 7pm	Mon 8pm	Mon 9pm	Mon 10pm	Mon 11pm	Tue 12am	Tue 1am	Tue 2am	Tue 3am	Tue 4am	Tue 5am	Tue 6am	Tue 7am	Tue 8am	Tue 9am	Tue 10am	Tue 11am	Tue 12pm
610 Bridge	12 24	12 24	12 23	12 24	12 23	11 22	11 21	10 21	9 19	9 17	8 16	8 16	8 16	7 14	7 13	7 13	7 13	6 13	6 12	6 12	6 11	7 13	7 13	7 13
0.00 2.1.1.00	SSE	SSE	SSE	SSE	SSE	SSE	SSE	SSE	SSE	SSE	SSE	S	S	S	S	s	S	S	s	S	SSW	SSW	S	S
	12	12	12	12	11	11	11	10	9	9	8	8	8	7	7	7	7	6	6	5	6	7	7	7
Kinder 1	23	24	23	23	23	22	21	20	19	18	17	16	16	14	13	13	13	12	12	11	12	13	13	13
	SSE	SSE	SSE	SSE	SSE	SSE	SSE	SSE	SSE	SSE	SSE	S	S	S	S	S	S	S	S	S	ssw	SSW	S	S
Cusana Bassass	12	11	12	11	11	11	10	10	9	9	9	8	8	7	7	7	7	6	6	5	6	7	7	7
Greens Bayou	23 SSE	22 SSE	22 SSE	23 SSE	23 SSE	21 SSE	21 SSE	20 SSE	19 SSE	18 SSE	17 SSE	16 SSE	16	14	14	14	13	13	12	12	12 SSW	13 SSW	12	13
	12	11	11	11	11	11	10	10	9	9	9	8	8	7	7	7	7	7	6	6	6 6	7	7	7
Shell Crude	22	23	22	22	23	21	21	21	18	18	17	16	16	14	14	14	14	13	13	12	12	12	12	13
	SSE	SSE	SSE	SSE	SSE	SSE	SSE	SSE	SSE	SSE	SSE	SSE	S	S	S	S	S	S	S	S	SSW	S	S	SSW
	13	13	13	13	12	11	10	10	9	9	9	8	8	7	7	7	7	7	6	5	6	7	7	7
Lynchburg Ferries	22	23	22	23	23	21	21	20	19	19	17	17	16	14	13	13	13	13	13	11	12	13	13	13
	SSE	SSE	SSE	SSE	SSE	SSE	SSE	SSE	SSE	SSE	SSE	S	S	S	S	S	S	S	S	S	ssw	S	S	S
o	15	14	15	14	15	14	14	15	14	14	13	13	11	11	10	11	11	9	9	9	9	8	8	9
Exxon 3	22 SSE	23 SSE	22 SSE	24 SSE	23 SSE	22 SSE	21 SSE	21 SSE	21 SSE	21 SSE	20 SSE	19 S	17 S	16	15	16 S	15	14	14	14	13	13	13	13
	15	14	14	14	15	14	14	15	15	14	14	13	12	11	11	10	10	9	9	9	9	8	8	9
Morgans Point	22	23	22	23	23	21	21	21	21	21	21	19	17	15	15	15	15	15	14	13	13	13	13	13
	SSE	SSE	SSE	SSE	SSE	SSE	SSE	SSE	SSE	SSE	SSE	S	S	S	S	S	S	S	S	S	S	S	S	S
	17	17	17	17	17	17	18	19	18	17	17	17	16	15	15	15	15	13	14	13	13	11	11	11
75/76	25	25	25	25	25	26	26	27	26	26	25	25	23	21	22	21	21	20	20	19	18	16	15	16
	SE	SSE	SSE	SSE	SSE	SSE	SSE	SSE	SSE	SSE	SSE	S	S	S	S	S	S	S	S	S	S	S	S	S
	15	16	16	16	16	17	17	17	17	17	17	16	15	14	14	14	14	13	13	13	12	11	11	10
63/64	23 SE	24 SSE	24 SSE	23 SSE	23 SSE	25 SSE	25 SSE	25 SSE	24 SSE	25 SSE	25 SSE	23 S	21 S	21 S	21 S	21	21	19 S	19 S	19 S	17 S	16 S	15 S	16 S
	15	15	15	15	15	15	16	16	16	15	16	15	15	14	13	13	14	13	13	13	12	11	10	11
51/52	22	22	21	21	21	22	23	23	23	22	23	22	21	21	20	19	21	19	18	18	17	16	15	17
0.,02	SE	SSE	SSE	SSE	SSE	SSE	SSE	SSE	SSE	SSE	SSE	S	S	S	S	S	S	S	S	S	S	S	S	S
	15	15	14	14	14	15	15	15	15	14	15	15	15	14	13	13	13	13	13	13	12	11	11	11
37/38	21	21	21	20	20	21	21	22	22	21	21	22	21	21	20	19	20	19	18	18	18	16	15	16
	SE	SSE	SSE	SSE	SSE	SSE	SSE	SSE	SSE	SSE	SSE	S	S	S	S	S	S	S	S	S	S	S	S	S
	14	14	14	14	13	14	14	14	14	13	14	14	13	13	12	12	12	12	12	11	11	11	11	11
25/26	21	20	21 SSE	20	20	20	21	21 SSE	21	19	20	21 S	19	19	18	18	18	18	17	17	17	15	15	16
	SE 14	SE 14	13	SE 13	SE 13	SE 13	SE 13	13	SSE 12	SSE 11	SSE 12	12	S 11	S 11	S 10	S 	10	9	9	9	9	9	S	S 11
11/12	20	20	20	19	18	19	18	19	17	17	17	17	16	15	15	15	14	14	13	13	13	13	14	15
.,,	SE	SE	SE	SE	SE	SE	SE	SSE	SSE	SSE	SSE	s'	S	S	S	S	S	S	S	S	S	S	S	S
	14	13	13	13	13	14	13	14	14	14	14	15	14	14	13	13	13	12	11	11	11	11	11	10
1 & 2 Bravo	20	19	19	19	19	21	20	21	21	21	21	21	21	20	19	18	18	18	16	16	17	15	15	15
	SE	SE	SE	SE	SE	SE	SE	SE	SSE	SSE	SSE	SSE	S	S	S	S	S	S	S	S	S	S	S	S

NOTE: This is automated data that may/may not agree with the official BAM thinking that's found on the daily slides.

This data should be used as a guide only

Houston Pilots: Mon. 5/6/2024





Forecast Discussion

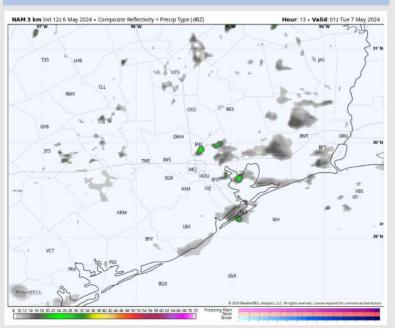
Precip: A few isolated pockets of sprinkles / drizzle may develop after 4 PM and will continue for the remainder of the PM. Between 7 – 9 PM, an isolated light shower or two may develop with the greatest potential being for stations N of Morgan's Point.

Wind: Winds will be out of the SE / SSE throughout the day. N of Morgan's Point: Winds at 8-13 kts through 7 PM. After 7 PM winds will drop to 5 – 10 kts for the PM. S of Morgan's Point: Winds at 15-20 kts are favored throughout the rest of the evening. Wind gusts of 23-28 kts S of Morgan's Point for the PM. Gusts near 20 kts favored for stations N of Morgan's Point.

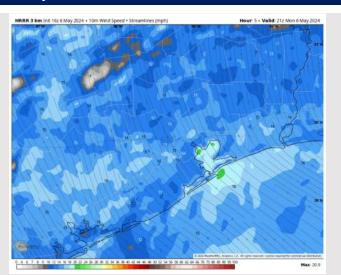
Low Temps: N of Morgan's Point: Mid to upper 70s F. S of Morgan's Point: Mid to upper 70s F.

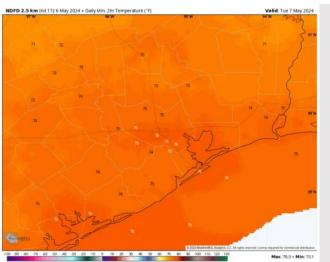
Visibility: Not anticipating fog risks for the rest of today. Pockets of drizzle may cause some hazy visibility at times.

Precip Image: 8 PM CT



Wind Speed: 4 PM CT





Low Temps TUE AM

Houston Pilots: Tue. 5/7/2024





Forecast Discussion

Precip: Outside of a couple isolated pockets of sprinkles possible through noon Tuesday, dry conditions are favored.

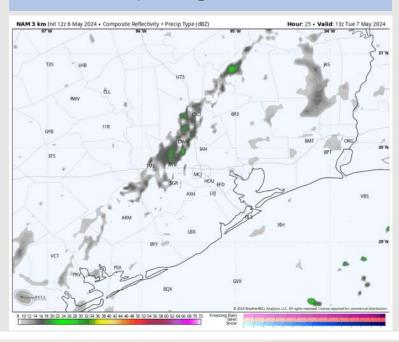
Wind: Winds out of S/SE throughout TUE. N of Morgan's Point: Winds at 6-11 kts throughout the entire day. S of Morgan's **Point:** Winds at 14-19 kts through 10 AM before decreasing to 9-14 kts the rest of the day. Wind gusts of 22-27 kts S of Morgan's Point will be possible through 10 AM.

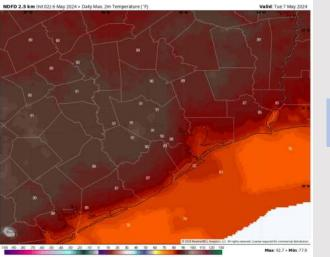
High Temps: N of Morgan's Point: Upper 80s F S of Morgan's Point: Low 80's F.

Visibility: Not anticipating any fog concerns for TUE.

Wind Speed: **3 AM CT**

Precip Image: 8 AM CT





High Temps Tuesday

Houston Pilots: Wed. 5/8/2024





Forecast Discussion

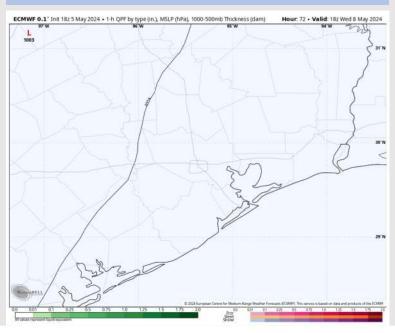
Precip: Dry conditions are favored for Wednesday.

Wind: Favoring winds to be out od the S/SE for WED. N of Morgan's Point: Winds at 9-14 kts throughout the day WED. S of Morgan's Point: Winds at 11-17 kts throughout the day.

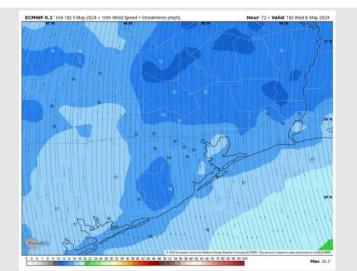
High Temps: N of Morgan's Point: Upper 80s F. S of Morgan's Point: Low 80s F.

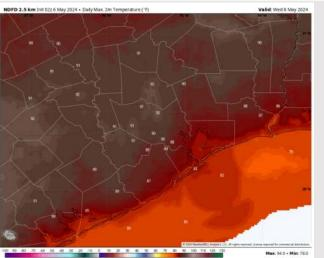
Visibility: Not anticipating any fog risks for Wednesday

Precip Image: 1 PM CT



Wind Speed 1 PM CT






High Temps Wednesday

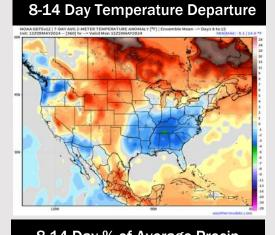
Houston Pilots: 5/6/24

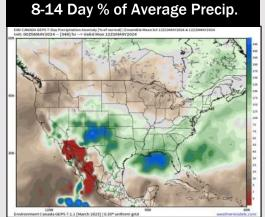


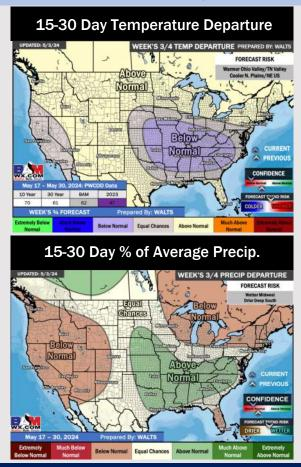


Next 7 Day Temperature Departure **COMPT EP1 2-th Temp Announity 1**(1) 1 day formedial Mare 11.270MAY/2014 is 1.02.13MAY/2014 is 10.43.1-Day 7.5 implies 11.01.1-15 implies 11.01.1-15









- Outside of minor rain chances this evening, a drier week ahead with next rain chances working in SUN PM. Temps are expected to be slightly above normal for the week 1 timeframe.
- > Slightly above normal precipitation chances are at play during the week 2 timeframe. Temps are expected to be below normal.
- ➤ Above normal chances for precipitation are favored in the weeks ¾ timeframe. Temperatures expected to be near normal for the weeks 3 and 4 timeframe.