Houston Pilots Forecast Package

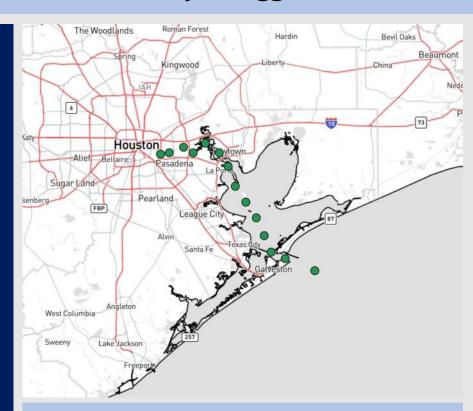
Updated: 12:45 AM CT

Saturday, February 24, 2024

Forecaster: Tyler Riggles

Weather Headlines

- Favoring dry conditions through the weekend and into the start of next week.
- Winds remain relatively calm today before elevated winds return SUN.
- Not anticipating any visibility risks over the next few days.



Radar/NWS Alerts: 12:43 AM CT



As always, please do not hesitate to reach out to us with any forecast questions via the chat option on Clarity or our on-call number, (317)-560-8122 press 1 for forecast questions.

Houston Pilots Extended Range Visibility Report





Tuesday 2/27/24

As a front approaches from the northwest, will need to monitor for low end potential for patchy fog late Tuesday PM. Confidence remains below normal.

Wednesday 2/28/24

As a front approaches from the northwest, will need to monitor for low end potential for patchy fog Wednesday AM. Confidence remains below normal.

Forecast Confidence

Above Normal Below Normal

Forecast Confidence

Above Normal Below Normal

Thursday 2/29/24

Not anticipating visibility concerns for Thursday

Chance for Fog

Tuesday AM

Possible

Tuesday PM

Possible

Wednesday AM

Possible

Wednesday PM

Possible

Forecast Confidence

Above Normal Below Normal Thursday AM

Unlikely

Thursday PM

Unlikely

Houston Pilots Visibility Chart (miles)





Forecast Confidence

										Above Normal					Below Normal									
Time	Sat 12am	Sat 1am	Sat 2am	Sat 3am	Sat 4am	Sat 5am	Sat 6am	Sat 7am	Sat 8am	Sat 9am	Sat 10am	Sat 11am	Sat 12pm	Sat 1pm	Sat 2pm	Sat 3pm	Sat 4pm	Sat 5pm	Sat 6pm	Sat 7pm	Sat 8pm	Sat 9pm	Sat 10pm	Sat 11pm
610 Bridge	10	10	10	10	10	10	10	10	10	10	10	10	10	10	10	10	10	10	10	10	10	10	10	10
Kinder 1	10	10	10	10	10	10	10	10	10	10	10	10	10	10	10	10	10	10	10	10	10	10	10	10
Greens Bayou	10	10	10	10	10	10	10	10	10	10	10	10	10	10	10	10	10	10	10	10	10	10	10	10
Shell Crude	10	10	10	10	10	10	10	10	10	10	10	10	10	10	10	10	10	10	10	10	10	10	10	10
Lynchburg Ferries	10	10	10	10	10	10	10	10	10	10	10	10	10	10	10	10	10	10	10	10	10	10	10	10
Exxon 3	10	10	10	10	10	10	10	10	10	10	10	10	10	10	10	10	10	10	10	10	10	10	10	10
Morgans Point	10	10	10	10	10	10	10	10	10	10	10	10	10	10	10	10	10	10	10	10	10	10	10	10
75/76	10	10	10	10	10	10	10	10	10	10	10	10	10	10	10	10	10	10	10	10	10	10	10	10
63/64	10	10	10	10	10	10	10	10	10	10	10	10	10	10	10	10	10	10	10	10	10	10	10	10
51/52	10	10	10	10	10	10	10	10	10	10	10	10	10	10	10	10	10	10	10	10	10	10	10	10
37/38	10	10	10	10	10	10	10	10	10	10	10	10	10	10	10	10	10	10	10	10	10	10	10	10
25/26	10	10	10	10	10	10	10	10	10	10	10	10	10	10	10	10	10	10	10	10	10	10	10	10
11/12	10	10	10	10	10	10	10	10	10	10	10	10	10	10	10	10	10	10	10	10	10	10	10	10
1 & 2 Bravo	10	10	10	10	10	10	10	10	10	10	10	10	10	10	10	10	10	10	10	10	10	10	10	10

NOTE: This is automated data that may/may not agree with the official BAM thinking that's found on the daily slides or special visibility report slides. This data should be used as a guide only

Houston Pilots Wind Chart







Sustained wind 13 Knots

Gusts 18 Knots

WS: 13

G:18

N

Time	Sat	Sat	Sat	Sat	Sat	Sat	Sat	Sat	Sat	Sat	Sat	Sat	Sat	Sat	Sat	Sat	Sat	Sat	Sat	Sat	Sat	Sat	Sat	Sat
Knots	12am	1am	2am	3am	4am	5am	6am	7am	8am	9am	10am	11am	12pm	1pm	2pm	3pm	4pm	5pm	6pm	7pm	8pm	9pm	10pm	11pm
610 Bridge	4	3	3	2	2	2	2	2	2	3	3	4	4	5	5	5	4	4	4	5	5	6	5	5
	9	7	6	4	4	3	4	3	3	4	5	8	8	9	11	10	9	8	6	8	11	13	11	9
	N	NNW	NNW	NNW	NNW	NW	NW	W	W	W	W	WNW	NW	NW	NW	WNW	WNW	W	SSW	S	SSW	SSW	SSW	SSW
Kinder 1	5	3	3	2	2	2	2	2	2	3	3	4	4	4	5	5	4	4	3	5	5	6	5	5
	9	7	6	4	4	3	4	3	4	5	5	8	8	9	11	10	8	7	6	8	11	13	11	9
	N	N	NNW	NNW	NNW	NW	NW	W	W	W	W	WNW	NW	NW	NW	WNW	WNW	W	S	S	S	SSW	SSW	SSW
Greens Bayou	5	3	3	3	2	2	2	2	2	3	3	4	4	4	5	5	4	4	4	5	5	6	5	5
	9	7	6	5	4	3	4	4	4	5	6	8	8	8	11	9	9	7	6	9	10	12	11	9
	N	N	NNW	NNW	NNW	NW	NW	W	W	W	W	WNW	NW	NW	NW	WNW	WNW	W	S	S	SSW	SSW	SSW	SW
Shell Crude	5	3	3	3	2	2	2	2	2	3	3	4	4	4	5	5	4	4	4	5	5	6	5	5
	9	7	6	5	4	4	4	4	4	5	6	7	8	8	10	10	9	7	7	9	11	12	11	9
	N	N	NNW	NNW	NNW	NW	WNW	W	W	W	W	WNW	NW	NNW	NW	WNW	WNW	WSW	S	S	SSW	SSW	SSW	SW
Lynchburg Ferries	4	3	3	3	2	2	2	1	2	3	3	4	4	5	5	5	5	4	4	5	5	5	5	5
	9	7	6	5	4	4	4	3	4	4	6	7	8	9	10	10	9	8	7	9	10	12	10	9
	N	NNW	NNW	NNW	NNW	NW	NW	W	W	WNW	W	WNW	NW	NW	NW	NW	WNW	W	S	S	SSW	SSW	SSW	SW
Exxon 3	5	4	3	3	3	3	2	2	3	3	3	4	5	5	5	5	5	5	6	7	7	7	7	5
	9	7	7	6	4	4	4	4	4	5	7	8	9	9	11	11	10	10	10	10	11	13	11	10
	NNW	N	N	N	N	NNW	NNW	WNW	WNW	WNW	WNW	WNW	NW	NW	NW	WNW	WNW	SSW	S	S	SSW	SSW	SSW	SW
Morgans Point	5	4	3	3	3	2	2	2	3	3	3	4	4	5	5	5	5	5	7	7	7	7	7	5
	9	7	6	5	4	4	4	4	4	4	6	8	8	9	9	9	9	10	10	11	11	12	11	10
	NNW	NNW	N	NNW	NNW	NNW	NW	WNW	W	WNW	WNW	WNW	WNW	NW	WNW	WNW	SW	S	S	S	SSW	SSW	SW	SW
75/76	7	6	5	4	5	3	3	3	4	4	4	4	4	5	5	6	8	9	12	11	11	10	9	9
	10	9	8	6	6	5	4	4	6	6	7	8	8	10	11	12	13	14	17	17	15	14	13	13
	NNW	N	N	N	N	N	NNW	WNW	W	WNW	W	SW	S	S	S	S	S	S	S	SSW	SSW	SW	SW	SW
63/64	7	6	5	4	4	3	2	3	4	4	4	4	4	5	5	7	8	10	11	11	10	9	9	8
	10	9	8	6	5	4	4	4	5	5	7	8	9	10	11	11	12	14	15	16	14	13	13	12
	NNW	N	N	N	N	N	NNW	WNW	WNW	WNW	W	WSW	S	SSE	S	S	S	S	S	SSW	SSW	SW	SW	SW
51/52	7	5	5	5	3	2	1	2	3	3	3	3	4	5	5	7	8	9	10	9	9	8	8	7
	9	8	7	6	4	3	3	3	4	5	6	7	9	9	10	11	13	14	14	14	13	12	12	10
	N	N	N	N	N	N	NNW	WNW	WNW	WNW	W	W	S	SSE	S	S	S	S	SSW	SSW	SSW	SW	SW	SW
37/38	7	6	5	4	3	1	1	1	3	3	3	3	5	5	5	7	9	9	10	9	9	8	8	7
	10	8	7	7	4	3	2	3	4	5	5	7	9	9	10	11	13	13	14	13	13	12	12	10
	N	N	N	N	N	N	NNW	NW	WNW	WNW	W	W	S	S	S	S	S	S	SSW	SSW	SSW	SW	SW	SW
25/26	7	6	5	5	2	1	1	1	3	3	3	3	5	5	5	7	8	9	9	9	9	7	7	7
	10	9	7	7	4	3	2	3	4	5	5	7	9	9	10	11	12	13	13	13	13	11	11	10
	N	N	N	N	N	N	N	NW	WNW	WNW	W	WSW	SSW	S	S	S	SSW	SSW	SSW	SSW	SSW	SW	SW	SW
11/12	6	5	5	4	3	2	1	1	2	2	3	4	5	5	5	7	7	7	7	7	7	6	6	5
	10	9	7	7	5	4	2	3	4	4	5	7	8	8	9	10	11	11	11	10	10	10	11	9
	N	N	N	N	N	N	NNW	WNW	W	WNW	W	W	WSW	SW	SSW	SW	SW	SW						
1 & 2 Bravo	9	8	7	7	5	3	3	3	3	3	5	5	5	5	7	7	8	9	9	9	9	9	9	9
	13	12	11	11	8	6	4	4	4	6	8	8	9	9	10	10	12	13	13	13	13	13	13	13
	N	N	N	N	N	N	N	NNW	NW	WNW	W	W	WSW	SW	SW	SSW	SSW	SSW	SSW	SSW	SW	SW	SW	SW

NOTE: This is automated data that may/may not agree with the official BAM thinking that's found on the daily slides or special visibility report slides. This data should be used as a guide only

Houston Pilots: Sat. 2/24/2024





Forecast Discussion

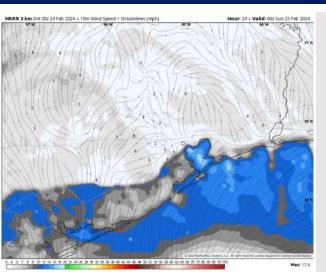
Precip: Favoring dry conditions for today.

Wind: Winds out of the N/NW through 7AM before becoming variable as a weak front works through. N Morgan's Point: Winds at 3 – 6 kts for the entire day. S of Morgan's Point: Winds at 3 – 6 kts through 6PM before becoming 4 - 8 kts.

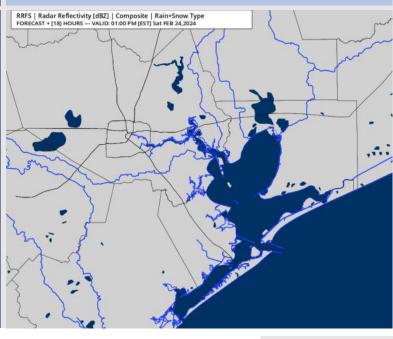
High Temps: N of Morgan's Point: Mid 70s F. S of Morgan's Point: Low 60s F.

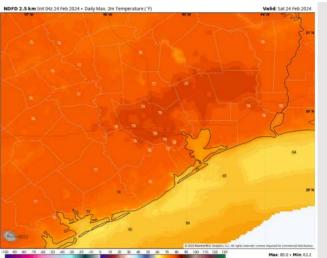
Visibility: No fog risks favored for today.

Wind Speed: 6 PM CT



Precip Image: 12 PM CT





High Temps Today

Houston Pilots: Sun. 2/25/2024





Forecast Discussion

Precip: Favoring dry conditions for Sunday.

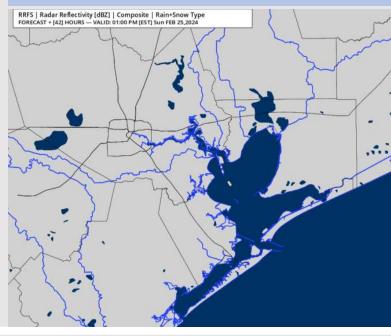
Wind: Winds out of the SW during much of the AM shift out of the S by 10 AM. N of Morgan's Point: Winds will be at 3-8 kts through 11 AM, increasing to 7-12 kts after that time. S of Morgan's Point: Winds at 5-10 kts through 11 AM, increasing to 8-13 kts after that time. Wind gusts of 20-25 kts possible N of Morgan's Point after 11 AM.

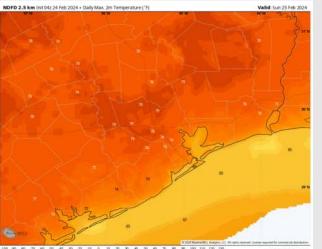
High Temps: N of Morgan's Point: Upper 70s F. S of Morgan's Point: Mid-Upper 60s F.

Visibility: Not anticipating visibility concerns at this time.

Wind Speed:
12 PM CT

Precip Image: 12 PM CT





High Temps Sunday

Houston Pilots: Mon. 2/26/2024





Forecast Discussion

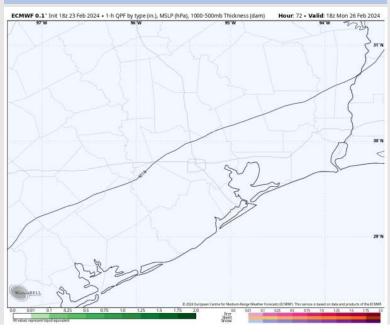
Precip: Favoring dry conditions for Monday.

Wind: Winds will remain out of the S/SSW throughout the day Monday. N Morgan's Point: 7 – 12 kts throughout the day. S of Morgan's Point: Winds at 13 – 18 kts throughout the day. Wind gusts of 20-25 kts possible for all Stations throughout the day Monday.

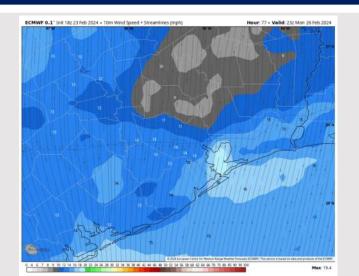
High Temps: N of Morgan's Point: Low 80s F. S of Morgan's Point: Mid-Low 70s F.

Visibility: Not anticipating any fog concerns for Monday.

Precip Image: 12 PM CT



Wind Speed: 5 PM CT





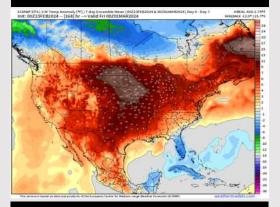
High Temps Monday

Houston Pilots: 2/24/24





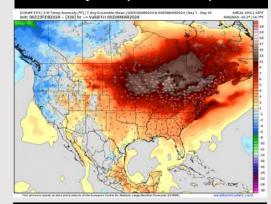
Next 7 Day Temperature Departure



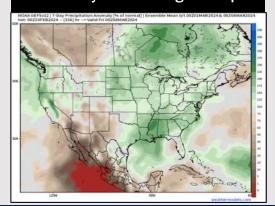
Next 7 Day Total Precipitation



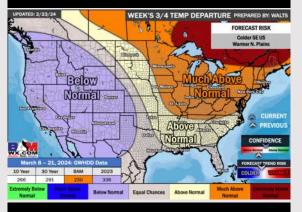
8-14 Day Temperature Departure



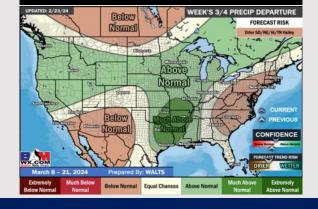
8-14 Day % of Average Precip.



15-30 Day Temperature Departure



15-30 Day % of Average Precip.



- The next best chance of rain is favored to move in towards the middle / end of next week. Above normal temperatures favored for the week ahead.
- Slightly above normal precipitation chances are at play during the week 2 timeframe. Temps expected to be slightly above normal.
- > Seasonable temperatures and above normal chances for precipitation are favored in the weeks 3/4 timeframe.