Houston Pilots Forecast Package

Updated: 12:25 AM CT

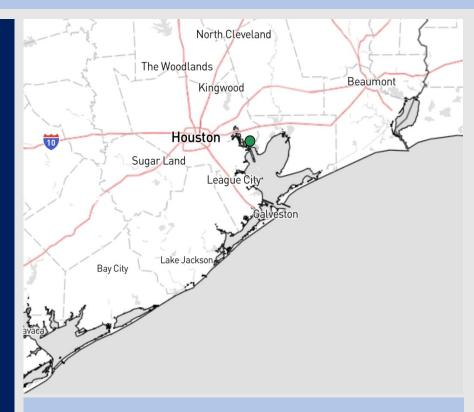
Saturday, December 30, 2023

Forecaster: Tyler Riggles



Weather Headlines

- A quiet weekend is in store with the next rain chance entering on New Year's Day (MON) and with additional chances coming Tuesday night into Wednesday.
- Not anticipating fog concerns over the coming days.
- Winds remain generally calm over the coming days, rarely exceeding 12 kts.



Radar/NWS Alerts: 12:16 AM CT



As always, please do not hesitate to reach out to us with any forecast questions via the chat option on the Weather Porthole or our on-call number, (317)-560-8122 press 1 for forecast questions.

Houston Pilots Extended Range Visibility Report







No visibility concerns for Tuesday.

Wednesday 1/3/24

No visibility concerns for Wednesday.

Forecast Confidence

Above Below Normal

Forecast Confidence

Above Below Normal Normal

Thursday 1/4/24

No visibility concerns for Thursday.

Chance for Fog

Tuesday AM Unlikely

Tuesday PM Unlikely

Wednesday AM Unlikely

Thursday AM

Forecast Confidence

Above Below Normal Normal

Wednesday AM Unlikely

Wednesday PM Unlikely

Unlikely

Thursday PM Unlikely

Houston Pilots Visibility Chart (miles)





Forecast Confidence

Above Normal



												N	orm	al							N	orm	nal													
Time	Sat 12am	Sat 1am	Sat 2am	Sat 3am	Sat 4am	Sat 5am	Sat 6am	Sat 7am	Sat 8am	Sat 9am	Sat 10am	Sat 11am	Sat 12pm	Sat 1pm	Sat 2pm	Sat 3pm	Sat 4pm	Sat 5pm	Sat 6pm	Sat 7pm	Sat 8pm	Sat 9pm	Sat 10pm	Sat 11pm	Sun 12am	Sun 1am	Sun 2am	Sun 3am	Sun 4am	Sun 5am	Sun 6am	Sun 7am	Sun 8am	Sun 9am	Sun 10am	
610 Bridge	10	10	10	10	10	10	10	10	10	10	10	10	10	10	10	10	10	10	10	10	10	10	10	10	10	10	10	10	10	10	10	10	10	10	10	10
Kinder 1	10	10	10	10	10	10	10	10	10	10	10	10	10	10	10	10	10	10	10	10	10	10	10	10	10	10	10	10	10	10	10	10	10	10	10	10
Greens Bayou	10	10	10	10	10	10	10	10	10	10	10	10	10	10	10	10	10	10	10	10	10	10	10	10	10	10	10	10	10	10	10	10	10	10	10	10
Shell Crude	10	10	10	10	10	10	10	10	10	10	10	10	10	10	10	10	10	10	10	10	10	10	10	10	10	10	10	10	10	10	10	10	10	10	10	10
Lynchburg Ferries	10	10	10	10	10	10	10	10	10	10	10	10	10	10	10	10	10	10	10	10	10	10	10	10	10	10	10	10	10	10	10	10	10	10	10	10
Exxon 3	10	10	10	10	10	10	10	10	10	10	10	10	10	10	10	10	10	10	10	10	10	10	10	10	10	10	10	10	10	10	10	10	10	10	10	10
Morgans Point	10	10	10	10	10	10	10	10	10	10	10	10	10	10	10	10	10	10	10	10	10	10	10	10	10	10	10	10	10	10	10	10	10	10	10	10
75/76	10	10	10	10	10	10	10	10	10	10	10	10	10	10	10	10	10	10	10	10	10	10	10	10	10	10	10	10	10	10	10	10	10	10	10	10
63/64	10	10	10	10	10	10	10	10	10	10	10	10	10	10	10	10	10	10	10	10	10	10	10	10	10	10	10	10	10	10	10	10	10	10	10	10
51/52	10	10	10	10	10	10	10	10	10	10	10	10	10	10	10	10	10	10	10	10	10	10	10	10	10	10	10	10	10	10	10	10	10	10	10	10
37/38	10	10	10	10	10	10	10	10	10	10	10	10	10	10	10	10	10	10	10	10	10	10	10	10	10	10	10	10	10	10	10	10	10	10	10	10
25/26	10	10	10	10	10	10	10	10	10	10	10	10	10	10	10	10	10	10	10	10	10	10	10	10	10	10	10	10	10	10	10	10	10	10	10	10
11/12	10	10	10	10	10	10	10	10	10	10	10	10	10	10	10	10	10	10	10	10	10	10	10	10	10	10	10	10	10	10	10	10	10	10	10	10
1 & 2 Bravo	10	10	10	10	10	10	10	10	10	10	10	10	10	10	10	10	10	10	10	10	10	10	10	10	10	10	10	10	10	10	10	10	10	10	10	10
										,																										

NOTE: This is automated data that may/may not agree with the official BAM thinking that's found on the daily slides or special visibility report slides. This data should be used as a guide only

Houston Pilots Wind Chart







Sustained wind 13 Knots

Gusts 18 Knots

WS: 13

G:18

N

Time Knots	Sat 12am	Sat 1am	Sat 2am	Sat 3am	Sat 4am	Sat 5am	Sat 6am	Sat 7am	Sat 8am	Sat 9am	Sat 10am	Sat 11am	Sat 12pm	Sat 1pm	Sat 2pm	Sat 3pm	Sat 4pm	Sat 5pm	Sat 6pm	Sat 7pm	Sat 8pm	Sat 9pm	Sat 10pm	Sat 11pm	Sun 12am	Sun 1am	Sun 2am	Sun 3am	Sun 4am	Sun 5am	Sun 6am	Sun 7am	Sun 8am	Sun 9am		Sun 11am
610 Bridge	3 8 WSW	2 8 W	3 7 NW	3 8 WNW	3 9 WNW	3 8 NW	3 8 WNW	2 7 NW	2 6 NW	1 3 NNW	1 2 ESE	1 4 NW	3 5 WNW	4 6 W	5 7 WNW	5 7 W	4 6 WSW	3 4 WSW	2 3 SSW	2 2 S	3 4 S	3 4 S	3 5 S	3 4 S	4 6 S	4 6 SSW	4 6 SSW	4 6 SSW	3 5 SSW	2 4 SSW	2 3 SSW	2 3 SSW	2 3 SW	3 4 SW	4 6 SW	5 8 SW
Kinder 1	3 8 WSW	2 8 W	3 7 NW	3 8 WNW	3 9 WNW	3 8 NW	3 7 WNW	2 7 NW	1 6 NW	1 3 NNW	1 2 SE	1 4 NW	3 5 WNW	4 5 W	4 7 WNW	4 7 wsw	4 6 WSW	3 4 wsw	3	3	3 4 9	3 4 8	3 5 8	3 4	4 6 8	4 6 SSW	4 6 SSW	4 6 SSW	3 5 SSW	2 4 SSW	2 4 SSW	2 3 SSW	2 3 SW	3 4 SW	4 6 SW	5 8 SW
Greens Bayou	3 8 WSW	3 7 W	3 7 WNW	3 7 WNW	3 8 WNW	3 8 NW	2 7 WNW	2 7 NW	2 6 NW	1 4 NNW	1 2 WNW	1 3 NW	2 5 W	4 5 W	5 7 W	4 7 wsw	4 6 wsw	3 4 sw	3	2 3 SSE	3 4	3 4	3 5	3 5	4 6	4 6	4 6 SSW	4 6 SSW	3 5 SSW	3 4 SSW	2 4 SSW	2 3 SSW	2 3 SW	3 4 SW	4 6 sw	5 8 SW
Shell Crude	3 8 WSW	3 8 W	3 7 WNW	3 7 WNW	3 8 WNW	3 8	2 7 WNW	3 7	2 6 NW	1 4	1 3 NW	1 3 NNW	2 5 WNW	3 5 W	4 6 W	4 7 wsw	4 6 wsw	3 5	2 3 SSE	2 3 SSE	3 4	3 4	3 5	3 5	4 6	4 6	4 6	4 6	3 5	3 4 SSW	2 4 SSW	2 4 SW	2 3 SW	3 4 SW	4 5 sw	5 8 SW
Lynchburg Ferries	3 8 WSW	3 7 W	3 6 WNW	3 7 NW	3 8	3 8	3 7	3 6	2 6	1 4	1 3	1 3 NNW	2 4 W	3 5 W	4 7 W	5 7 wew	4 6 wew	3 5	3 4 SSE	3 4	3 4	3 5	4 5	4 5	4 6	4 6	4 6 SSW	4 6 SSW	3 5 SSW	3 4 SSW	3 4 SSW	3 4 SW	2 3 SW	3 4 SW	4 6	5 7 SW
Exxon 3	3 9	3 8	3 6	3 6	3 8	3 8	3 7	3	2 6	2 5	2 3	1 2 NNW	2 4 WNW	2 5	3 6 wew	5 7	4 6	4 5	4 5	3 4	3 5	4 5	4	4 5	4 6	4 6	4 6	4 6	4 6	3 5	3 5	3 4	3 4 SW	3 4 SW	4 5	5 8 SW
Morgans Point	5 9	5 9 W	4 7 WNW	4 6 NW	4 7 NW	4 8 NW	4 7	4 7	3 6	3 5	2 3	1 2	1 4 WSW	2 5	3 6	5 7	5 7	5 6	5	4 6	5	5	5	5 6 SSW	5 6	5 6	5 6 SSW	5 6 SSW	5 6	4 5	4 5	4 5	3 4	3 4 SW	4 6	5 8 SW
75/76	9 11 W	8 10 W	7 9	6 8	7 9	7 9	6 9	6 8	5	4 5	3 4	2 3	1 5	2 6	4 7	5 8	6 8	6 7	6 7	6 7	6 7	6 7	6 7	6 7	6 7	6 7	6 7	6 6	5 6	5 6	5 6	5 5	5 5	4 5 SW	4 6	5 8 SSW
63/64	9 11 W	9	8 9	7 9	NW 8 9	8 10	8 9	7 8	6 7	5 5	4	3 3	SSE 1 4	2 7	4 7	5 7	6 8	6 7	7 7	6 7	6 7	5	5	6 6	6 7	6 6	6 6	5 6	5 6	5 5	5 5	4 5	5 5	4 5	4 6	5 7
51/52	9	9 10	8 9	7 9	8 9	8 10	8 9	8 8	7 7	5 5	4 5	4 4	WSW 3 5	2 6	3 6	4 7	5 7	6 6	6 7	6	5	5	5 6	SSW 5 6	SSW 6 7	5 6	5 6	5 6	4 5	4 5	4 5	4 4	4 5	SW 4 5	4 6	SSW 4 7
37/38	9 11 W	9 11 W	8 10 W	7 9	8 10	8 10	8 9	8 9	7 8	6 6	5 5	5 5	4 5	2 6	2 6	4 7	5 7	5 6	5 6	5 6	5 4 5	4 5	4 5	4 5	5 6	5 6	5 5	5 5	4 4	4 4	3 4	3 4	5 SW	4 4	5W 4 5 SW	SSW 4 7
25/26	9	9 11 W	8	7 10	7 9	8 10	7 9	7 9	7 8	6 7	6 6	6 6	4 6	7	1 6 SSF	4 6	6 6	6 6	6 6	5 4 5	5 4 5	5 5	5 4 5	5 4 5	SSW 5 6	5 6	5 5	5 V 5	4 5	3 4	3 4	SW 3 4	4 4	\$W 4 4	5 V 5	SSW 5 7
11/12	8 13 W	8 12 W	7 11	7 10 WNW	WNW 7 9 WNW	7 10	7 10	NNW 7 9	6 8	6 8	5 6	5 6	4 5	3 8	1 6 SW	4 6	6	6	6	6	5 5	4 5 SSW	5 6 SSW	5 6 SSW	6 7 SSW	6 6	5 6	5 6	4 5	5 SW	5 5	5 5	5 SW	SW 4 5 SW	4 6	SW 5 7 SW
1 & 2 Bravo	11 16	11 17 WNW	10 14 WNW	9 12 WNW	8 11 NW	8 11 NW	NW 8 10 NW	8 10 NNW	8 8 NNW	8 8 NNW	6 7 NNW	6 6 N	4 5 NNW	3 8 NW	2 6 WSW	4 6 SW	4 6 SW	4 6 SSW	5 6 SSW	5 6 SSW	5 6 SSW	5 6 SSW	6 7 SSW	7 7 SSW	7 8 SSW	8 8 8 SW	8 8 8 SW	7 8 SW	6 7 SW	6 7 SW	6 6 8	5 6 SW	6 6 8	5 6 SW	5 7 SW	5 7 SW

NOTE: This is automated data that may/may not agree with the official BAM thinking that's found on the daily slides or special visibility report slides. This data should be used as a guide only

Houston Pilots: Sat. 12/30/2023





Forecast Discussion

Precip: Favoring dry conditions for today.

Wind: Winds will gradually veer from the WNW to the SSW after 4 PM. N of Morgan's Point: Winds at 3 - 8 kts are favored for the entire day. S of Morgan's Point: Winds of 7 - 12 kts will be favored through 11 AM, before weakening to 3 - 8 kts for the remainder of the day.

High Temps: N of Morgan's Point: Mid-Low 60s F S of Morgan's Point: Upper 50s-Low 60s F

Visibility: No fog concerns favored for today.

HRRR | 10-meter Wind Speed (mph) & Direction FOREAST + [10] HOURS — VALID 05:00 AM [EST] Sat DEC 30,2023

Liberty 3

Analyse

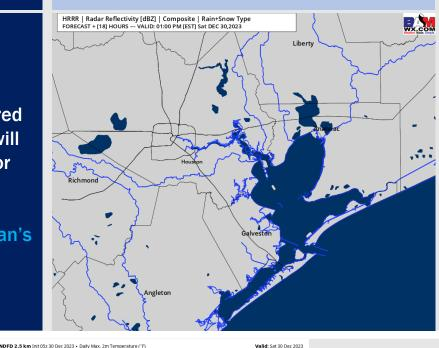
Galvestoin 13

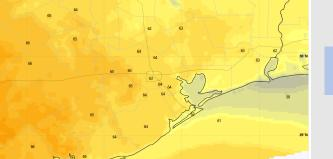
Angleton 6

Angleton 7

Angleton

Precip Image: 12 PM CT





High Temps Today

Wind Speed: 4 AM CT

Houston Pilots: Sun. 12/31/2023





Forecast Discussion

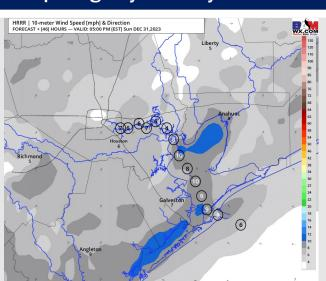
Precip: Favoring dry conditions for Sunday.

Wind: SSW winds to continue for much of Sunday, veering out of the S/SE by 6 PM. N Morgan's Point: 3-8 kts throughout the day. S of Morgan's Point: Sustained winds 4-9 kts with gusts occasionally reaching 12 kts. Winds will calm briefly to 1-5 kts between 10 AM – 2 PM.

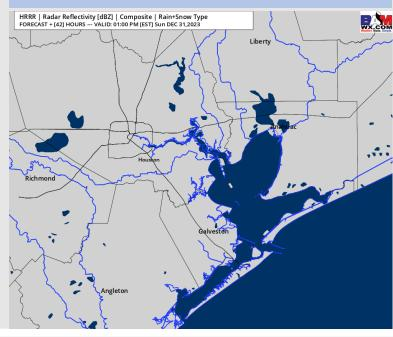
High Temps: N of Morgan's Point: Low 70s F. S of Morgan's Point: Mid-Upper 60s F

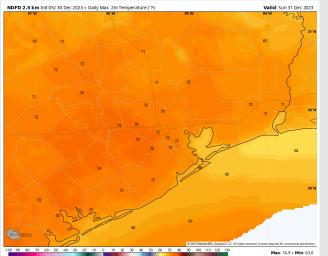
Visibility: Not anticipating any visibility concerns.

Wind Speed: 4 PM CT



Precip Image: 12 PM CT





High Temps Sunday

Houston Pilots: Mon. 01/01/2024





Forecast Discussion

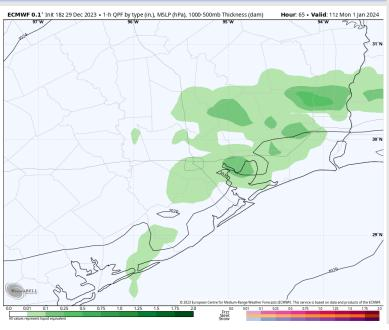
Precip: Scattered showers will build in along a front just after midnight, lingering through 10 AM. Dry conditions favored thereafter.

Wind: S/SE winds will veer counterclockwise with the arrival of the front, settling out of the N/NE by 10 AM. N Morgan's Point: 2-7 kts through 7 AM, at which time winds will increase to 5-10 kts and will remain at that clip for the rest of the day. S of Morgan's Point: 3-8 kts through 7 AM, increasing to 7-12 kts at that time. Winds near the Boarding Station will be 8-14 kts after 3 PM.

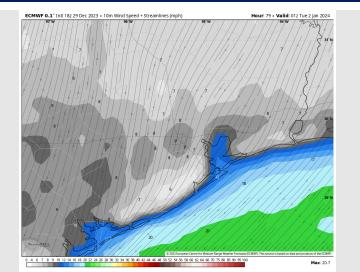
High Temps: N of Morgan's Point: Mid 60s F. S of Morgan's Point: Low 60s F.

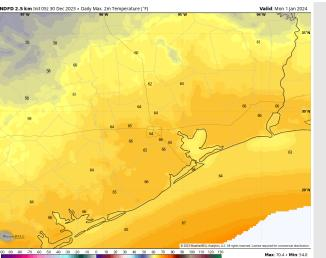
Visibility: No fog concerns favored for Monday.

Precip Image: 5 AM CT



Wind Speed: 7 PM CT



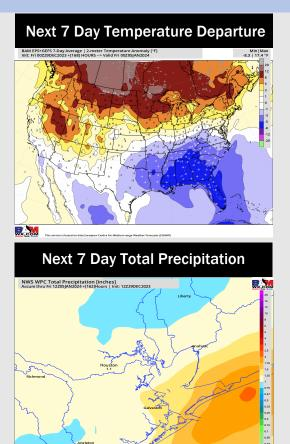


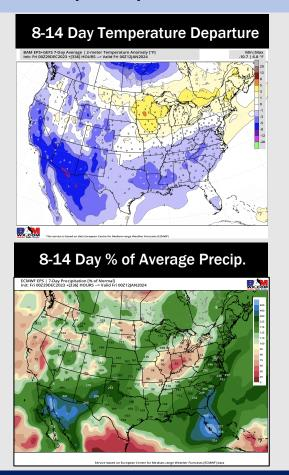
High Temps Monday

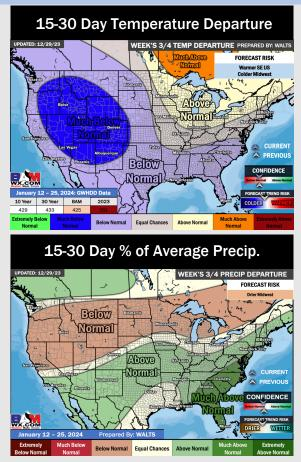
Houston Pilots: 12/30/23











- > Expecting the next rain chance moving in Monday and another round on Wednesday. Below normal temperatures are favored over the next week.
- Cooler temperatures and above normal rainfall is favored for the week 2 timeframe
- Below normal temperatures and seasonal chances for precipitation are favored in the weeks ³/₄ timeframe.