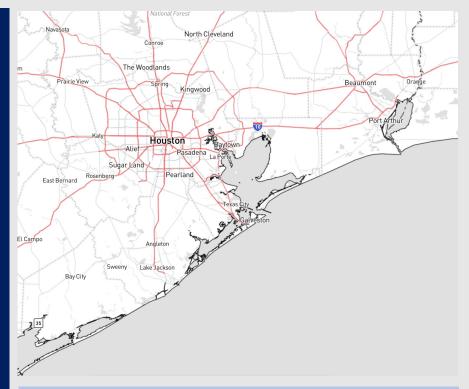
Houston Pilots Forecast Package

Updated: 3:10 PM CT Wednesday, December 27, 2023

Forecaster: Alyssa Elliott

Weather Headlines

- A quiet second half of the week is in store with the next rain chance entering towards Monday the 1st.
- Not anticipating fog concerns through the end of the year at this time.
- NW winds will be on the gustier side over the next 48 hrs, at times reaching 25+ kts, especially south of Morgan's Point.



Houston Pilots

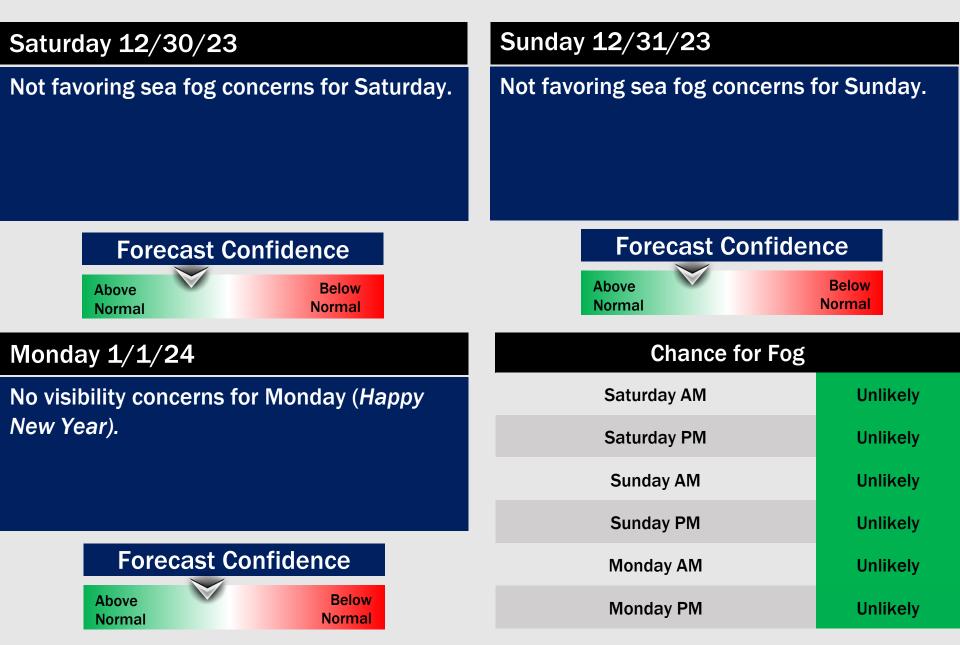
Radar/NWS Alerts: 3:05 PM CT



As always, please do not hesitate to reach out to us with any forecast questions via the chat option on the Weather Porthole or our on-call number, (317)-560-8122 press 1 for forecast questions.

Houston Pilots Extended Range Visibility Report





Houston Pilots Visibility Chart (miles)



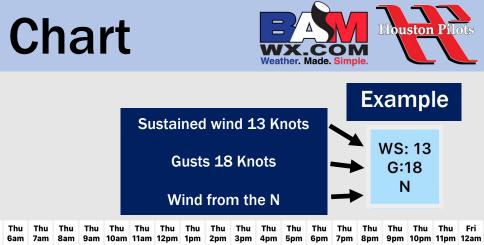
Forecast Confidence



Time			Wed 3pm					Wed 8pm	Wed 9pm									Thu 6am				Thu 10am		Thu 12pm	Thu 1pm	Thu 2pm	Thu 3pm	Thu 4pm	Thu 5pm	Thu 6pm	Thu 7pm	Thu 8pm		Thu 10pm		Fri 12am
610 Bridge	10	10	10	10	10	10	10	10	10	10	10	10	10	10	10	10	10	10	10	10	10	10	10	10	10	10	10	10	10	10	10	10	10	10	10	10
Kinder 1	10	10	10	10	10	10	10	10	10	10	10	10	10	10	10	10	10	10	10	10	10	10	10	10	10	10	10	10	10	10	10	10	10	10	10	10
Greens Bayou	10	10	10	10	10	10	10	10	10	10	10	10	10	10	10	10	10	10	10	10	10	10	10	10	10	10	10	10	10	10	10	10	10	10	10	10
Shell Crude	10	10	10	10	10	10	10	10	10	10	10	10	10	10	10	10	10	10	10	10	10	10	10	10	10	10	10	10	10	10	10	10	10	10	10	10
Lynchburg Ferries	10	10	10	10	10	10	10	10	10	10	10	10	10	10	10	10	10	10	10	10	10	10	10	10	10	10	10	10	10	10	10	10	10	10	10	10
Exxon 3	10	10	10	10	10	10	10	10	10	10	10	10	10	10	10	10	10	10	10	10	10	10	10	10	10	10	10	10	10	10	10	10	10	10	10	10
Morgans Point	10	10	10	10	10	10	10	10	10	10	10	10	10	10	10	10	10	10	10	10	10	10	10	10	10	10	10	10	10	10	10	10	10	10	10	10
75/76	10	10	10	10	10	10	10	10	10	10	10	10	10	10	10	10	10	10	10	10	10	10	10	10	10	10	10	10	10	10	10	10	10	10	10	10
63/64	10	10	10	10	10	10	10	10	10	10	10	10	10	10	10	10	10	10	10	10	10	10	10	10	10	10	10	10	10	10	10	10	10	10	10	10
51/52	10	10	10	10	10	10	10	10	10	10	10	10	10	10	10	10	10	10	10	10	10	10	10	10	10	10	10	10	10	10	10	10	10	10	10	10
37/38	10	10	10	10	10	10	10	10	10	10	10	10	10	10	10	10	10	10	10	10	10	10	10	10	10	10	10	10	10	10	10	10	10	10	10	10
25/26	10	10	10	10	10	10	10	10	10	10	10	10	10	10	10	10	10	10	10	10	10	10	10	10	10	10	10	10	10	10	10	10	10	10	10	10
11/12	10	10	10	10	10	10	10	10	10	10	10	10	10	10	10	10	10	10	10	10	10	10	10	10	10	10	10	10	10	10	10	10	10	10	10	10
1 & 2 Bravo	10	10	10	10	10	10	10	10	10	10	10	10	10	10	10	10	10	10	10	10	10	10	10	10	10	10	10	10	10	10	10	10	10	10	10	10

NOTE: This is automated data that may/may not agree with the official BAM thinking that's found on the daily slides or special visibility report slides. This data should be used as a guide only

Houston Pilots Wind Chart



Forec	cast Confi	Idence
Above Normal	\triangleleft	Below Normal

Time Knots	Wed 1pm	Wed 2pm	Wed 3pm	Wed 4pm	Wed 5pm	Wed 6pm	Wed 7pm	Wed 8pm	Wed 9pm	Wed 10pm	Wed 11pm	Thu 12am	Thu 1am	Thu 2am	Thu 3am	Thu 4am	Thu 5am	Thu 6am	Thu 7am	Thu 8am	Thu 9am	Thu 10am	Thu 11am	Thu 12pm	Thu 1pm	Thu 2pm	Thu 3pm	Thu 4pm	Thu 5pm	Thu 6pm	Thu 7pm	Thu 8pm	Thu 9pm	Thu 10pm	Thu 11pm	Fri 12am
							_											,																		
	8	8	8	8	6	4	4	3	4	4	4	3	2	2	2	3	3	3	3	4	5	6	7	8	8	9	9	9	8	8	7	6	6	6	5	6
610 Bridge	12	12	13	14	13	10	10	10	11	10	12	8	7	5	5	5	4	5	5	6	8	9	10	12	12	13	13	14	12	12	11	9	9	9	8	9
	NW	NW	NW	NNW	NNW	NNW	NNW	NNW	NNW	NNE	SSW	NE	NNW	NW	NW	NNW	NNW	NW	NW	NW	NNW	NNW	NNW	NW	NW	NW	NW	NW	NW	NNW	NNW	NNW	NNW	NNW	NNW	N
	8	8	8	8	6	4	4	4	4	4	4	3	2	2	2	3	3	3	4	4	5	6	7	8	8	9	9	9	8	8	7	6	6	6	5	6
Kinder 1	12	12	13	13	13	9	10	10	11	10	11	8	7	5	5	5	4	5	5	6	8	9	10	12	12	13	13	13	12	12	11	9	9	9	8	9
	NW	NW	NW	NNW	NNW	NNW	NNW	NNW	NNW	NNE	SW	ENE	NNW	NW	NW	NNW	NNW	NW	NW	NW	NNW	NNW	NNW	NW	NW	NW	NW	NW	NW	NNW	NNW	NNW	NNW	NNW	NNW	NNW
	7	8	8	8	6	4	5	4	4	4	4	3	2	2	2	3	3	3	4	4	5	6	7	8	8	9	9	9	8	7	7	6	5	5	5	6
Greens	11	11	13	13	13	10	11	10	11	10	12	9	7	5	5	Ē	Ă	Ē	-	ē	õ	9	10	12	12	13	13	13	12	11	10	9	9	8 8	8	9
Bayou	NW		13			NINIM		NIN IN				°,		5 NIM	NIM/	NINIM			NIM/	NUM/	NIN4/	J.	NINIM		12			13						•	-	-
		NW		NNW	NNW		NNW			SSE		5	NNW		NW						NW			NW	NW	NW	NW		NW		NNW	NNW	•	NNW		NNW
	7	8	8	8	6	4	5	4	4	4	4	3	2	2	2	3	3	3	4	4	5	6		8	8	9	9	9	8			6	6	5	5	0
Shell Crude	11	11	12	13	13	10	11	10	11	11	12	9	7	5	5	5	5	5	6	6	8	9	10	12	12	13	13	14	12	11	10	9	9	8	8	9
	NNW	NW	NW	NNW	NNW	NNW	NNW	NNW	NNW	SSE	NNW	SW	NNW	NW	NNW	NNW	NNW	NW	NW	NW	NW	NNW	NNW	NW	NW	NW	NW	NW	NW	NNW	NNW	NNW	NNW	NNW	-	NNW
Lynchburg	7	7	8	8	6	4	5	4	4	5	4	3	2	2	3	4	4	4	4	5	6	6	7	8	8	9	9	9	8	7	7	6	6	6	6	6
Ferries	11	11	12	13	13	11	12	10	11	12	12	9	7	5	5	5	5	5	6	7	8	9	10	12	13	13	14	14	12	11	10	9	9	8	8	9
reines	NNW	NW	NW	NNW	NNW	NNW	NNW	NNW	NNW	NW	N	N	NNW	NW	NNW	NNW	NW	NW	NW	NW	NW	NNW	NNW	NW	NW	NW	NW	NW	NW	NNW	NNW	NNW	NNW	NNW	NNW	NNW
	6	7	8	8	5	4	5	4	5	5	4	3	3	3	3	4	4	4	5	5	6	7	7	8	9	9	10	10	9	8	7	7	6	6	6	7
Exxon 3	10	11	12	14	13	10	12	11	12	14	13	10	8	7	7	6	6	6	7	7	9	10	11	12	13	14	14	14	13	11	10	10	9	9	9	9
	NNW	NW	NNW	N	N	N	NNW	NW	NNW	NNW	NNW	NW	NW	NW	NW	NNW	NNW	NW	NW	NW	NW	NW	NW	NNW	NNW	NNW	NNW	NNW	NNW	NNW						
	6	7	7	7	5	5	6	6	6	7	6	5	4	4	4	6	6	6	6	6	7	7	8	8	9	10	11	11	10	9	8	8	8	8	8	8
Morgans	10	11	12	14	13	10	13	13	13	17	15	13	11	10	9	7	7	7	ě	8 8	9	10	12	12	14	14	15	15	14	12	11	11	10	10	10	10
Point	NNW	NNW		NNW		NNW	NNW	NNW	NNW	N	N	NNW	sw	10 WNW	NINIW	NNW		NIM	NIW/	NIW/	NW	NINIM		NW		NW	NW	NW	NW		NNW	NNW				NNW
		-	-			7				12				WINW O				0							10		12									
	5	6	6	8	<i>'</i>	· · ·	9	10	10	12	11	10	9	8	8	8	8	8	8	9	9	9	9	9	10	11	12	13	13	11	11	11	10	10	11	11
75/76	10	11	12	14	13	10	14	15	16	18	16	15	14	12	11	9	9	9	9	10	10	11	13	13	15	15	16	16	15	13	13	12	12	12	12	13
	SW	wsw	wsw	NNW	NNW	NNW	NNW	NNW	N	N	SW	SW	NE	SE	WNW	NNW	NNW	NNW	NW	NW	NW	NW	NW	NNW	NNW	NNW				NNW						
	5	4	5	8	8	7	9	13	13	14	13	13	11	10	10	10	9	9	9	10	10	9	9	9	10	11	12	13	13	13	12	12	12	12	13	13
63/64	11	11	11	14	14	11	14	17	17	18	16	16	14	12	11	11	10	10	10	11	11	12	13	14	15	15	16	16	15	14	14	13	13	13	14	14
	SW	ESE	ENE	w	NNW	NNW	NNW	NNW	N	N	NNE	ESE	N	Ν	ESE	N	NNW	NNW	NNW	NNW	NNW	NNW	NNW	NNW	NW	NW	NW	NW	NW	NNW	NNW	NNW	NNW	NNW	NNW	N
	6	4	5	8	9	8	8	12	13	14	14	14	12	11	10	10	10	10	9	10	10	10	10	10	10	11	12	13	13	13	13	12	12	12	13	13
51/52	12	11	12	15	14	12	15	17	17	17	16	16	14	12	11	11	11	11	10	11	11	12	13	14	14	15	15	15	15	14	14	14	13	13	14	15
	NW	E	NE	E	Ν	NNW	NNW	NNW	N	NNW	N	ESE	N	N	Ν	N	NNW	NNW	NNW	NNW	NNW	NNW	NNW	NNW	NW	NW	NW	NW	NW	NNW	NNW	NNW			NNW	Ν
	7	6	6	8	9	9	9	11	13	14	14	14	12	11	10	10	10	10	9	10	10	10	10	10	11	11	12	12	13	13	12	12	12	12	13	13
37/38	13	11	12	15	15	14	15	16	17	16	15	16	14	12	11	11	11	11	10	11	11	12	13	14	14	14	15	15	14	14	14	13	13	14	15	15
0,,00	NNW	SE	NNE	N	N	NNW	NNW	NNW	N	w	NNE	NNE	N	N	NE	N	N	NNW	NNW	NNW	NNW	NNW	NNW	NNW	NNW	NW	NW	NW	NW	NNW	NNW	NNW	NNW	NNW	N	N
	7	7	7	8	9	9	9	10	12	13	12	13	11		9		9	9	9	9	9	10	10	10	10	10	11	11	11	11			11	11	12	12
25/26		10			-	-	9							10	-	10	3	11	10	-	9	10	13	10 13	10						11	11	11	11		
25/20	13	12	13	15	15	15	15	16	17	16	15	15	13	12	11	11					11	12		13	14	14	14	14	14	13	13	13	13	13	14	14
	NNW	WSW	NNE	N	N	NNW	NNW	NNW	N	WNW	NNE	N	N	N	NNE	N	N	NNW	NNW	NNW	NNW	NNW	NNW	NNW	NNW	NW	NW	NW	NW	NNW	NNW	NNW		NNW	N	N
	7	8	8	9	9	10	9	9	11	11	11	11	10	10	9	10	10	10	9	9	10	10	10	10	10	10	11	11	11	11	12	11	11	12	12	13
11/12	13	13	14	15	16	16	15	15	16	16	15	15	13	12	11	11	11	11	11	11	12	12	13	13	14	14	14	14	14	13	13	13	13	13	14	14
	NNW	NNW	E	ENE	N	NNW	NNW	NNW	Ν	NW	N	E	N	Ν	Ν	N	N	N	NNW	NNW	NNW	NNW	NNW	NNW	NW	NW	NW	NW	NW	NNW	NNW	NNW	NNW	NNW	N	Ν
	7	10	10	12	13	13	12	12	13	15	15	15	14	13	11	14	13	12	12	12	12	12	12	11	12	12	13	14	14	14	15	15	15	15	16	16
1 & 2 Bravo	12	14	14	16	17	17	15	14	16	16	16	16	14	13	12	15	14	14	13	13	13	13	13	14	14	14	14	16	16	16	16	16	16	16	17	17
			NNW	w	N	NNW	NNW	NNW	NNW	Ν	w	NNW	N	NE	NNE	N	Ν	Ν	NNW	NNW	NNW	NNW	NNW	NNW	NW	NW	NW	NW	NW	NNW	NNW		NNW	NNW	N	Ν

NOTE: This is automated data that may/may not agree with the official BAM thinking that's found on the daily slides or special visibility report slides. This data should be used as a guide only

Houston Pilots: Wed. 12/27/2023



Forecast Discussion

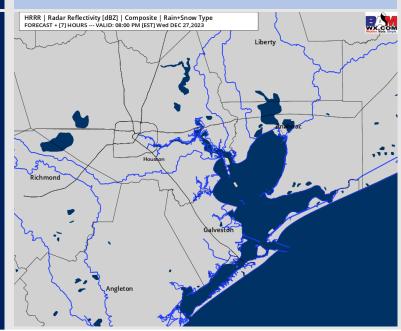
Precip: Favoring dry conditions for the remainder of the day.

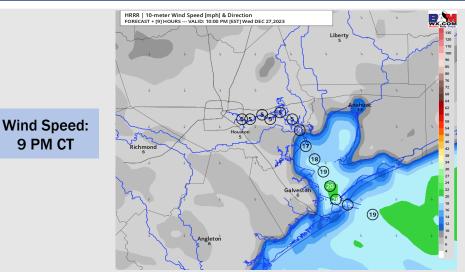
Wind: Winds will remain out of the NW throughout the rest of the afternoon. N of Morgan's Point: Winds at 8 - 13 kts through 6 PM. After 6 PM, winds will decrease to 5 - 10 kts through midnight. S of Morgan's Point: Winds this evening will range from 15 - 20 kts with sustained winds reaching 23 kts between stations 51/52 and the Boarding Station after 7 PM. Gusts to 26 - 29 kts will be possible south of Morgan's Point after 5 PM.

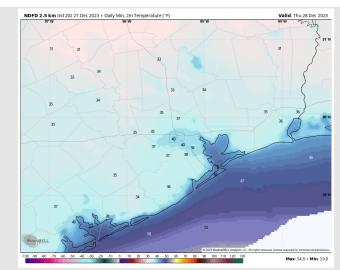
Low Temps: N of Morgan's Point: Upper 30s F / Near 40 F S of Morgan's Point: Mid to Upper 40s F

Visibility: No fog concerns favored for this evening.

Precip Image: 7 PM CT







Low Temps Thu AM

Houston Pilots: Thu. 12/28/2023



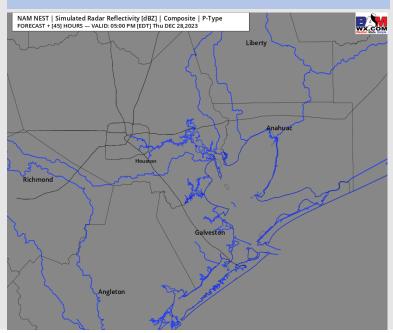
Forecast Discussion

Precip: Favoring dry conditions for Thursday.

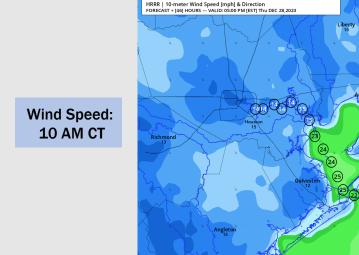
Wind: NW winds continue into Thursday. N Morgan's Point: 4 - 7 kts favored through 9 AM. After 9 AM, 5 – 10 kts will be in play for the remainder of the day. S of Morgan's Point: Winds will be at 11- 16 kts through 12PM. From 12PM and onward, winds will increase to 14 – 19 kts. Gusty winds of 20 – 24 kts can't be ruled after 3PM for all stations, with gusts reaching 26 kts south of 51/52 after 12 PM.

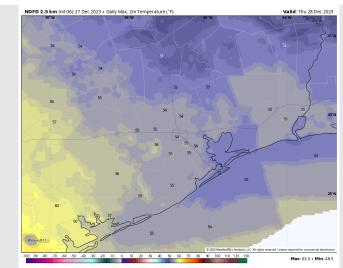
High Temps: N of Morgan's Point: Mid 50s F. S of Morgan's Point: Lower to Mid 50s F

Precip Image: 4 PM CT



Visibility: Not anticipating any visibility concerns,





High Temps Thursday

Houston Pilots: Fri. 12/29/2023



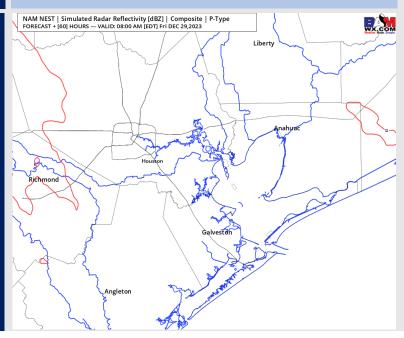
Forecast Discussion

Precip: Favoring dry conditions for Friday.

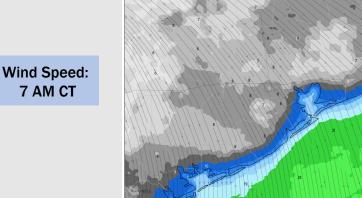
Wind: NW winds continue into Thursday. N Morgan's Point:
3 – 6 kts favored through 2PM, before increasing to 8 – 10 kts for the remainder of the day. S of Morgan's Point:
Winds will be at 11- 15 kts through 11AM, before weakening to 9 – 14 kts for the remainder of the day.

High temps: N of Morgan's Point: Mid 50s F S of Morgan's Point: Low to mid 50s F.

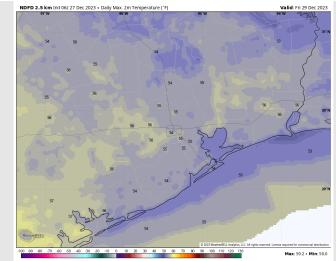
Precip Image: 7 AM CT



Visibility: No fog concerns favored for Friday.



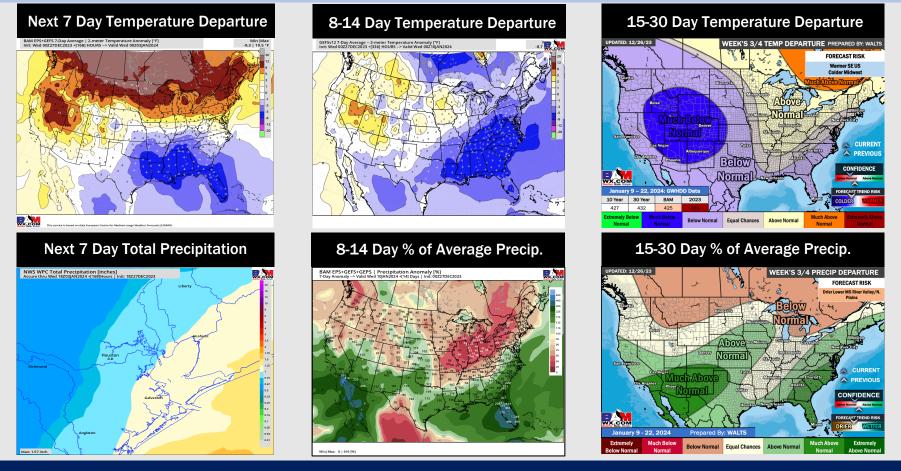
2 24 26 28 30 32 34 36 38 40 42 44 46 48 50 52 54 56 58 60 62 64 66 70 75 80



High Temps Friday

Houston Pilots: 12/27/23





- A quiet second half of the week lies ahead with the next rain chance moving in Monday. Below normal temperatures are favored over the next week.
- Cooler temperatures and above normal rainfall is favored for the week 2 timeframe
- Below normal temperatures and above normal chances for precipitation are favored in the weeks ³/₄ timeframe.