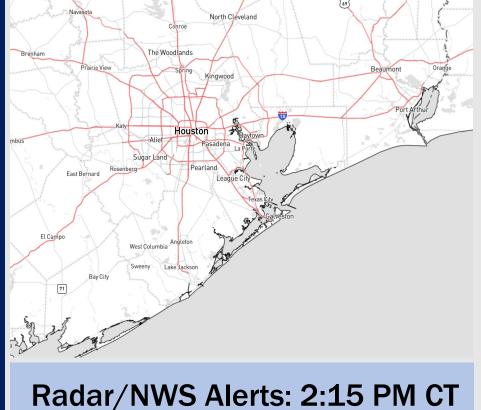
Houston Pilots Forecast Package

Updated: 2:30 PM CT Thursday, November 2, 2023

Forecaster: John Kemper

Weather Headlines

- A drier pattern is favored over the next few days.
- Winds expected to remain fairly calm the next couple of days with gusts increasing to around 20 kts moving into the weekend.
- > No visibility concerns the next few days.
- No tropical concerns on the horizon.



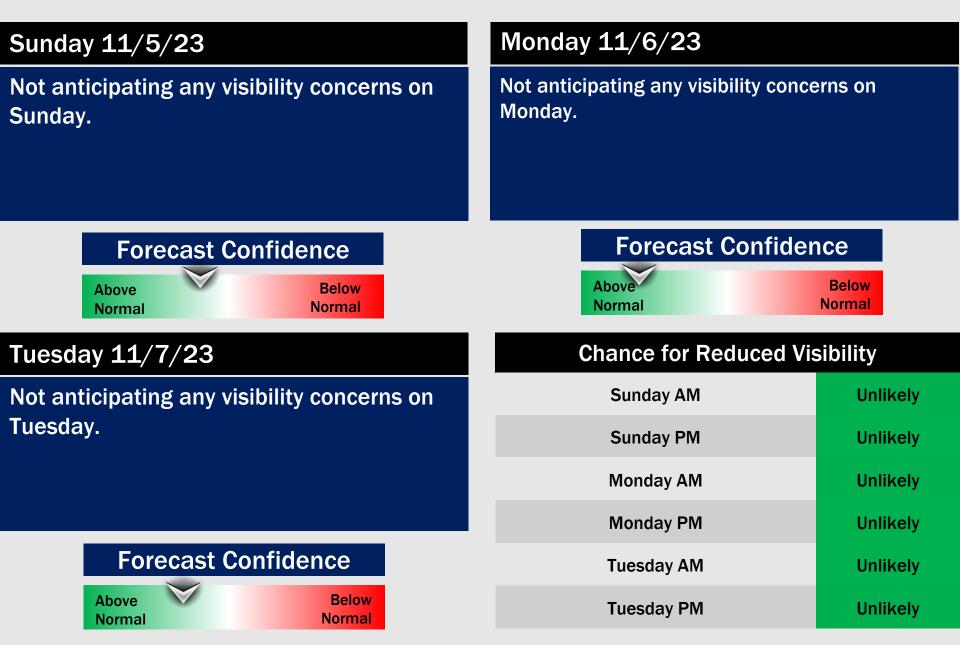
Houston Pilots



As always, please do not hesitate to reach out to us with any forecast questions via the chat option on the Weather Porthole or our on-call number, (317)-560-8122 press 1 for forecast questions.

Houston Pilots Extended Range Visibility Report





Houston Pilots Visibility Chart (miles)



Forecast Confidence



Time	Thu 1pm	Thu 2pm	Thu 3pm	Thu 4pm	Thu 5pm	Thu 6pm	Thu 7pm	Thu 8pm	Thu 9pm	Thu 10pm	Thu 11pm	Fri 12am	Fri 1am	Fri 2am	Fri 3am	Fri 4am	Fri 5am	Fri 6am	Fri 7am	Fri 8am	Fri 9am	Fri 10am	Fri 11am	Fri 12pm	Fri 1pm	Fri 2pm	Fri 3pm	Fri 4pm	Fri 5pm	Fri 6pm	Fri 7pm	Fri 8pm	Fri 9pm	Fri 10pm	Fri 11pm	Sat 12am
610 Bridge	10	10	10	10	10	10	10	10	10	10	10	10	10	10	10	10	10	10	10	10	10	10	10	10	10	10	10	10	10	10	10	10	10	10	10	10
Kinder 1	10	10	10	10	10	10	10	10	10	10	10	10	10	10	10	10	10	10	10	10	10	10	10	10	10	10	10	10	10	10	10	10	10	10	10	10
Greens Bayou	10	10	10	10	10	10	10	10	10	10	10	10	10	10	10	10	10	10	10	10	10	10	10	10	10	10	10	10	10	10	10	10	10	10	10	10
Shell Crude	10	10	10	10	10	10	10	10	10	10	10	10	10	10	10	10	10	10	10	10	10	10	10	10	10	10	10	10	10	10	10	10	10	10	10	10
Lynchburg Ferries	10	10	10	10	10	10	10	10	10	10	10	10	10	10	10	10	10	10	10	10	10	10	10	10	10	10	10	10	10	10	10	10	10	10	10	10
Exxon 3	10	10	10	10	10	10	10	10	10	10	10	10	10	10	10	10	10	10	10	10	10	10	10	10	10	10	10	10	10	10	10	10	10	10	10	10
Morgans Point	10	10	10	10	10	10	10	10	10	10	10	10	10	10	10	10	10	10	10	10	10	10	10	10	10	10	10	10	10	10	10	10	10	10	10	10
75/76	10	10	10	10	10	10	10	10	10	10	10	10	10	10	10	10	10	10	10	10	10	10	10	10	10	10	10	10	10	10	10	10	10	10	10	10
63/64	10	10	10	10	10	10	10	10	10	10	10	10	10	10	10	10	10	10	10	10	10	10	10	10	10	10	10	10	10	10	10	10	10	10	10	10
51/52	10	10	10	10	10	10	10	10	10	10	10	10	10	10	10	10	10	10	10	10	10	10	10	10	10	10	10	10	10	10	10	10	10	10	10	10
37/38	10	10	10	10	10	10	10	10	10	10	10	10	10	10	10	10	10	10	10	10	10	10	10	10	10	10	10	10	10	10	10	10	10	10	10	10
25/26	10	10	10	10	10	10	10	10	10	10	10	10	10	10	10	10	10	10	10	10	10	10	10	10	10	10	10	10	10	10	10	10	10	10	10	10
11/12	10	10	10	10	10	10	10	10	10	10	10	10	10	10	10	10	10	10	10	10	10	10	10	10	10	10	10	10	10	10	10	10	10	10	10	10
1 & 2 Bravo	10	10	10	10	10	10	10	10	10	10	10	10	10	10	10	10	10	10	10	10	10	10	10	10	10	10	10	10	10	10	10	10	10	10	10	10

NOTE: This is automated data that may/may not agree with the official BAM thinking that's found on the daily slides or special visibility report slides. This data should be used as a guide only

Houston Pilots Wind Chart

Above

Normal



Example

WS: 13

G:18 Ν



Time	Thu	Thu	Thu	Thu	Thu	Thu	Thu	Thu	Thu	Thu	Thu	Fri	Fri	Fri	Fri	Fri	Fri	Fri	Fri	Fri	Fri	Fri	Fri	Fri	Fri	Fri	Fri	Fri	Fri	Fri	Fri	Fri	Fri	Fri	Fri	Sat
Knots	1pm	2pm	3pm	4pm	5pm	6pm	7pm	8pm	9pm	10pm	11pm	12am	1am	2am	3am	4am	5am	6am	7am	8am	9am	10am	11am	12pm	1pm	2pm	3pm	4pm	5pm	6pm	7pm	8pm	9pm	10pm	11pm	12am
	3	3	3	3	4	4	3	3	3	2	2	2	2	3	3	3	3	3	3	3	4	5	5	5	5	4	5	5	6	6	6	5	4	4	4	3
610 Bridge	4	3	3	3	5	6	6	5	4	3	3	4	5	7	8	4	4	4	5	5	6	7	7	7	6	6	8	7	8	8	8	7	7	6	5	4
	E 3	ENE 3	E	E	ESE	SE	SE	SSE	SSE	SE	ENE 2	NE	SE	ENE 3	ENE	ENE 3	NE	ENE	ENE	ENE	ENE	E	E	E	E	ESE	ESE	ESE	ESE	SE	SE	SE	ESE	ESE	E	E
Kinder 1	3	3	2	3	5	6	6	л Л	1	2	2	5	5	6	8	4	1	л л	5	5	6	9	7	7	6	6	7	7	8	8	8	7	6	6	5	3
Rinder I	ENE	ENE	F	F	ESE	SE	SSE	SSE	SSE	SE	NE	NE	SE	ENE	ENE	NE	NE	ENE	ENE	ENE	ENE	F	ŕ	É	F	ESE	ESE	ESE	ESE	SE	SE	SE	ESE	ESE	Ē	Ē
	3	2	2	2	3	4	3	3	3	2	2	2	2	3	3	3	3	3	3	3	4	5	5	5	5	4	5	5	6	6	5	5	4	4	4	3
Greens Bayou	3	3	3	3	4	5	6	5	4	3	4	7	6	7	9	4	4	4	5	5	6	8	7	7	6	6	7	7	7	8	8	7	6	6	5	5
	ENE	ENE	E	E	ESE	SE	SSE	S	S	ESE	NE	ENE	SSE	ENE	ENE	NE	NE	ENE	ENE	ENE	ENE	ENE	E	E	ESE	ESE	ESE	ESE	SE	SE	SE	SE	ESE	ESE	E	E
	3	2	2	3	4	4	3	3	2	2	2	2	2	3	3	3	3	3	3	4	4	5	5	5	5	5	5	6	6	6	6	5	5	4	4	3
Shell Crude	4	3	3	3	4	5	5	4	4	3	5	7	6	6	9	4	4	4	5	6	7	8	7	7	6	6	7	8	8	8	8	7	6	6	6	5
	ENE 3	ENE 2	E 2	ESE 2	SE 3	SE 3	SSE	S	SSE 2	2	NE 2	ENE 3	ESE	NE 3	ENE	NE	NE	NE	NE	ENE	ENE	ENE	E 5	5	ESE	ESE	ESE	ESE	SE	SE 7	SE	SE	ESE	ESE	E	E
Lynchburg Ferries	3	2	2	3	4	5	5	4	4	5	7	8	7	7	10	5	4	5	6	6	7	8	7	7	6	6	7	8	8	8	8	7	7	6	Å.	5
Ferries	ENE	ENE	Ē	ESE	SE	SE	š	ssw	SE	ENE	ENE	ENE	ENE	ŃE	ENE	ENE	ENE	ENE	ENE	ENE	ENE	ENE	É	É	ESE	ESE	ESE	SE	SE	SE	SE	SE	ESE	ESE	Ĕ	Ĕ
	3	2	2	3	4	3	4	3	3	3	4	3	4	4	4	4	4	4	5	5	5	6	6	6	5	5	6	7	7	7	6	6	5	5	5	5
Exxon 3	3	2	3	3	4	5	5	5	7	7	9	8	7	7	9	5	5	5	6	6	7	8	7	7	6	7	8	8	8	8	8	7	7	7	7	6
	E	E	ESE	ESE	SE	SE	S	S	ESE	E	E	E	E	ENE	ENE	ENE	ENE	ENE	NE	ENE	ENE	ENE	E	E	ESE	ESE	ESE	SE	SE	SE	SE	SE	ESE	ESE	E	E
	4	3	3	4	3	2	4	4	5	5	5	5	5	5	5	5	5	6	6	6	7	7	7	7	6	6	7	7	8	8	8	7	7	7	6	6
Morgans Point	4	3	3	4	5	5	5	6	8	8	8	7	8	8	8	6	6	7	7	8	8	9	8	7	7	8	8	9	9	10	10	9	8	8	8	7
	E	E	ESE	ESE	ESE	SE	SSE	SE	ESE	E	E	ESE	E	E	ENE	ENE	ENE	ENE	NE	ENE	ENE	ENE	ENE	E	E	ESE	ESE	SE	SE	SE 10	SE 10	ESE 10	ESE	ESE	ESE	E 8
75/76	6	4	4	5	6	2 5	5	4	8	2	8	4	8	4	2	8	8	å	å	9	9	9	å	á	á	á	á	å	10	10	10	10	9 10	9 10	9 10	8 9
/3//0	ENE	ENE	ENE	F	ESE	ESE	SE	ŚE	ESE	ESE	ESE	ESE	ESE	ESE	F	ENE	ENE	ENE	ENE	ENE	ENE	ENE	ENE	F	F	F	ESE	ESE	SE	SE	SE	ESE	ESE	ESE	ESE	ESE
	6	5	3	2	2	3	7	7	8	8	7	7	7	7	8	7	8	8	9	10	10	9	8	8	7	7	7	8	9	10	11	10	9	9	9	9
63/64	6	6	5	5	6	5	7	8	8	8	7	7	8	7	8	7	8	9	10	10	11	10	9	9	9	9	9	9	10	11	12	11	10	10	10	10
	NE	NE	NE	ENE	ESE	ESE	ESE	ESE	ESE	ESE	ESE	ESE	ESE	ESE	E	ENE	ENE	ENE	ENE	ENE	ENE	ENE	ENE	ENE	ENE	E	E	ESE	SE	ESE	ESE	ESE	ESE	ESE	ESE	ESE
	5	4	3	3	4	6	8	8	8	7	7	7	7	7	6	6	7	7	8	9	9	9	8	8	7	7	7	8	9	10	10	9	9	9	9	9
51/52	6	6	6	6	6	7	8	8	8	8	7	7	8	7	7	7	7	8	9	10	10	10	9	9	10	9	9	9	10	11	11	10	10	10	9	9
	NE	NE	NE	ENE	E	ESE	ESE	ESE	ESE	ESE	ESE	ESE	ESE	ESE	E	ENE	ENE	ENE	ENE	ENE	ENE	ENE	ENE	ENE	E	E	E	ESE	ESE	ESE 10	ESE	ESE	ESE	ESE	ESE	ESE 8
37/38	7	6	6	6	4	8	8	8	8	4	7	2	8	7	6	6	6	7	8	å	10	10	10	10	10	å	å	å	10	11	10	10	å	å	9	9
37,00	ŃE	NE	ENE	Ĕ	ESE	ESE	ESE	ESE	ESE	ESE	ESE	ESE	ESE	SE	ESE	Ĕ	ENE	ENE	ENE	ENE	ENE	ENE	ENE	ENE	E	Ĕ	Ĕ	ESE	ESE	ESE	ESE	ESE	ESE	ESE	ESE	ESE
	6	6	6	7	8	7	7	7	7	6	6	6	6	6	5	4	4	5	6	7	8	9	9	9	9	8	8	8	9	9	8	8	8	8	8	8
25/26	8	7	7	7	8	8	8	8	8	7	7	7	7	7	6	5	5	6	7	8	9	10	10	10	10	9	9	9	9	10	9	9	8	9	9	9
	NE	ENE	ENE	E	E	E	ESE	E	ESE	ESE	ESE	ESE	ESE	ESE	ESE	E	ENE	ENE	ENE	ENE	ENE	ENE	ENE	ENE	ENE	E	E	E	ESE	ESE	E	E	ESE	ESE	ESE	ESE
	7	7	7	7	8	8	7	7	7	7	6	6	6	6	5	5	4	6	6	7	8	9	9	9	9	8	8	8	9	9	8	8	8	8	8	8
11/12	8	8	7	8	8	9	8	8	8	7	7	7	7	7	6	5	5	6	7	8	9	10	10	10	10	9	9	9	10	10	9	9	9	9	9	9
	ENE 9	ENE	ENE	E 7	E	E	ESE	E	ESE	ESE 7	ESE	ESE	SE 7	SE 7	ESE	E	ENE	ENE	ENE 7	NE	ENE 9	ENE 10	ENE 10	ENE	ENE	E	E	E	E	10	10	E 10	ESE 10	ESE 10	ESE 10	ESE 10
1 & 2 Bravo	9	8	8	7	8	9	9	8	8	7	7	7	7	7	6	6	5	7	8	q	11	10	10	11	9 10	9	9	9	9 10	10 11	10 11	10	10 11	10	10	10
T & 2 Diavo	NE	ENE	ENE	É	E	Ĕ	Ē	E	Ē	ESE	ESE	ŚE	SE	SE	SE	Ē	ENE	ENE	ENE	ENE	ENE	ENE	ENE	ENE	ENE	ENE	Ē	Ē	E	E	E	Ë	E	Ë	ESE	ESE
																-															-					

NOTE: This is automated data that may/may not agree with the official BAM thinking that's found on the daily slides. This data should be used as a guide only

Houston Pilots: Thu. 11/2/2023



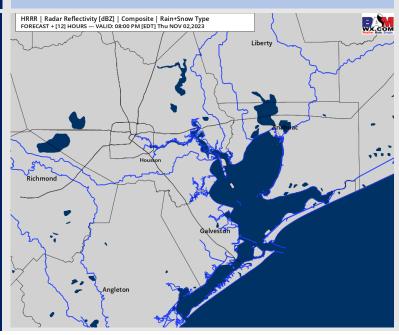
Forecast Discussion

Precip: Favoring dry conditions today.

Wind: Winds will be out of the E through 4 PM before shifting out of the E/SE the rest of the day. Winds N of Morgan's Point will be at 3 – 8 kts the entire day. S of Morgan's Point will be 7 - 12 kts for the remainder of the evening.

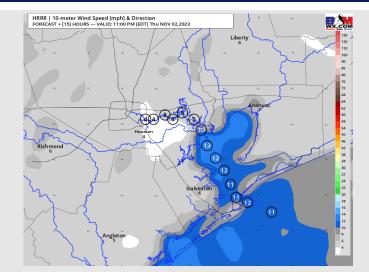
Low Temps: N of Morgan's Point: Low 50s F. S of Morgan's Point: Low 60s F.

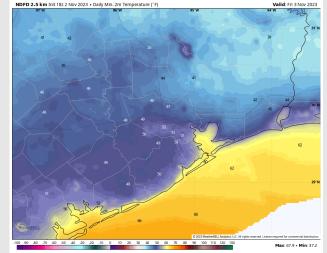
Precip Image: 7 PM CT



Visibility: No visibility concerns for today.







Low Temps Thursday

Houston Pilots: Fri. 11/3/2023



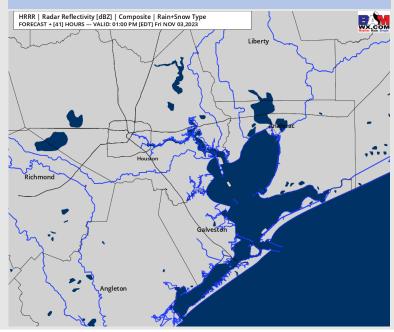
Forecast Discussion

Precip: Favoring dry conditions for Friday at this time.

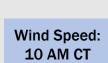
Wind: Winds will be out of the E / ESE through 2 PM before shifting out of the SE the rest of the day Friday. Winds N of Morgan's Point will be at 3 - 8 kts the entire day. S of Morgan's Point will be at 3 - 8 kts for the entire day, except for 7AM- 2PM when winds will reach 7- 11 kts.

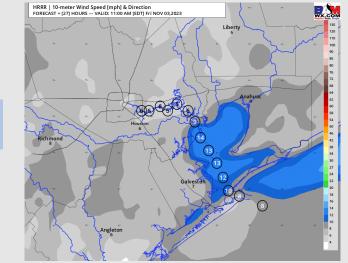
High Temps: N of Morgan's Point: Mid 70's F. S of Morgan's Point: Low 70s F.

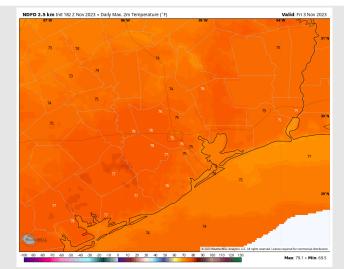
Precip Image: 12 PM CT



Visibility: Not anticipating any visibility issues currently.







High Temps Friday

Houston Pilots: Sat. 11/4/2023



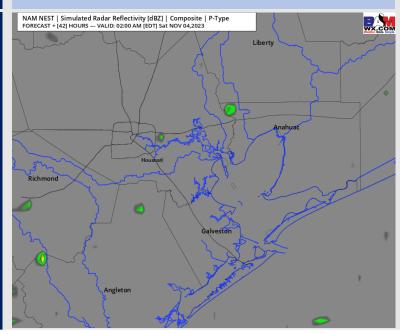
Forecast Discussion

Precip: A few isolated showers will be possible on Saturday morning from 12AM through 4AM.

Wind: Winds out of the E for Saturday. For Stations N of Morgan's Point winds at 4-9 kts through all of Saturday. For stations S of Morgan's Point winds will be 10-15 kts for the remainder of the day. Wind gusts to near 15-20 kts possible after 7 PM and through the evening.

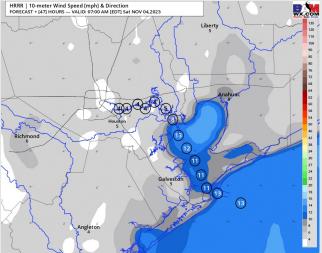
High Temps: N of Morgan's Point: Mid to High 70's F. S of Morgan's Point: Mid 70s F.

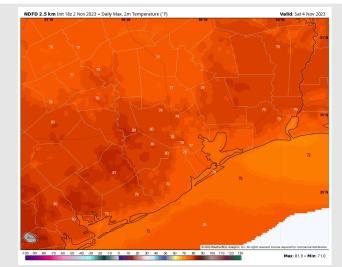
Precip Image: 1 AM CT



Visibility: Not anticipating any visibility issues at this time.



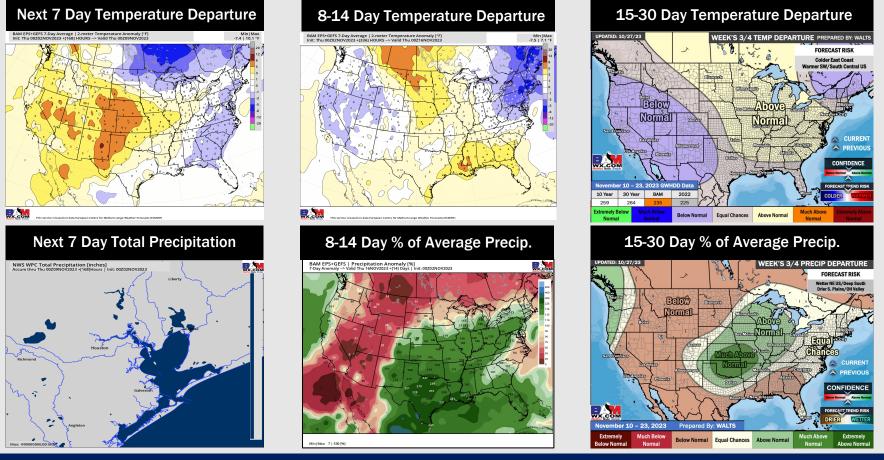




High Temps Saturday

Houston Pilots: 11/2/23





- High pressure settles in the HOU area keeping drier conditions with minor chances into the weekend. Temperatures will remain below normal with warmer temperatures returning into the weekend.
- Below normal rainfall and seasonal to slightly above normal temperatures are expected into the week 2 timeframe.
- Seasonal temperatures and below normal chances for precipitation are favored in the weeks ³/₄ timeframe.