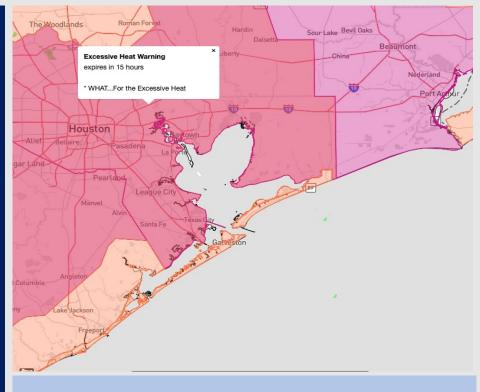
Houston Pilots Forecast Package

Updated: 4:30 AM CT Wednesday, July 12, 2023

Forecaster: Xander Lowry

Weather Headlines

- Dry conditions are favored over the next few days.
- Excessive heat concerns (90+ F) to continue throughout at least next week.
- No active tropical threats to SE TX at this time.
- No signals for fog impacting stations moving forward.



Houston Pilots

Radar/NWS Alerts: 4:30 AM CT

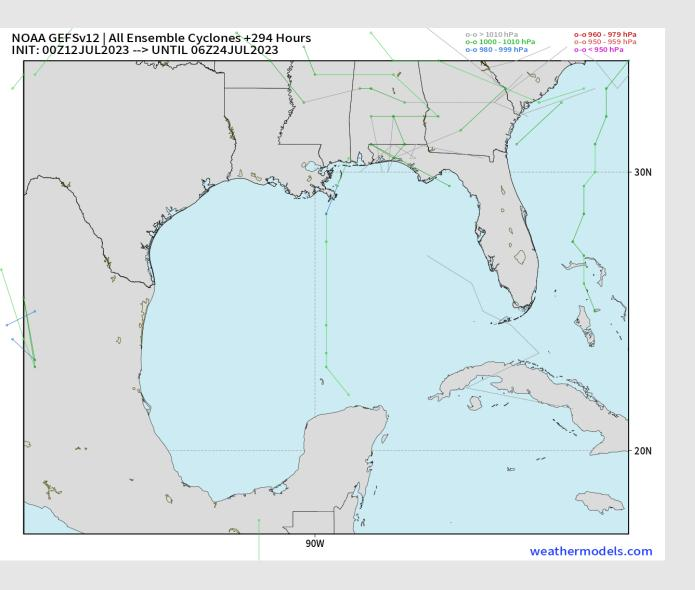


As always, please do not hesitate to reach out to us with any forecast questions via the chat option on the Weather Porthole or our on-call number, (317)-560-8122 press 1 for forecast questions.

Houston Pilots Tropical Update



American Model Low Pressure Tracks Next 10-Days




No tropical activity anticipated over the next 10 days for SE TX.

No other areas of interest being noted across the Atlantic/Gulf.

Houston Pilots Visibility Chart (miles)



Forecast Confidence

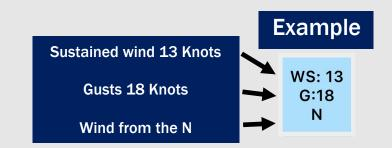


		Wed 4am												Wed 4pm						Wed 10pm								Thu 6am							Thu 1pm	
610 Bridge	10	10	10	10	10	10	10	10	10	10	10	10	10	10	10	10	10	10	10	10	10	10	10	10	10	10	10	10	6	8	10	10	10	10	10	10
Kinder 1	10	10	10	10	10	10	10	10	10	10	10	10	10	10	10	10	10	10	10	10	10	10	10	10	10	10	10	10	8	9	10	10	10	10	10	10
Greens Bayou	10	10	10	10	10	10	10	10	10	10	10	10	10	10	10	10	10	10	10	10	10	10	10	10	10	10	10	10	9	10	10	10	10	10	10	10
Shell Crude	10	10	10	10	10	10	10	10	10	10	10	10	10	10	10	10	10	10	10	10	10	10	10	10	10	10	10	10	10	10	10	10	10	10	10	10
Lynchburg Ferries	10	10	10	10	10	10	10	10	10	10	10	10	10	10	10	10	10	10	10	10	10	10	10	10	10	10	10	10	10	10	10	10	10	10	10	10
Exxon 3	10	10	10	10	10	10	10	10	10	10	10	10	10	10	10	10	10	10	10	10	10	10	10	10	10	10	10	10	10	10	10	10	10	10	10	10
Morgans Point	10	10	10	10	10	10	10	10	10	10	10	10	10	10	10	10	10	10	10	10	10	10	10	10	10	10	10	10	10	10	10	10	10	10	10	10
75/76	10	10	10	10	10	10	10	10	10	10	10	10	10	10	10	10	10	10	10	10	10	10	10	10	10	10	10	10	10	10	10	10	10	10	10	10
63/64	10	10	10	10	10	10	10	10	10	10	10	10	10	10	10	10	10	10	10	10	10	10	10	10	10	10	10	10	10	10	10	10	10	10	10	10
51/52	10	10	10	10	10	10	10	10	10	10	10	10	10	10	10	10	10	10	10	10	10	10	10	10	10	10	10	10	10	10	10	10	10	10	10	10
37/38	10	10	10	10	10	10	10	10	10	10	10	10	10	10	10	10	10	10	10	10	10	10	10	10	10	10	10	10	10	10	10	10	10	10	10	10
25/26	10	10	10	10	10	10	10	10	10	10	10	10	10	10	10	10	10	10	10	10	10	10	10	10	10	10	10	10	10	10	10	10	10	10	10	10
11/12	10	10	10	10	10	10	10	10	10	10	10	10	10	10	10	10	10	10	10	10	10	10	10	10	10	10	10	10	10	10	10	10	10	10	10	10
1 & 2 Bravo	10	10	10	10	10	10	10	10	10	10	10	10	10	10	10	10	10	10	10	10	10	10	10	10	10	10	10	10	10	10	10	10	10	10	10	10

NOTE: This is automated data that may/may not agree with the official BAM thinking that's found on the daily slides or special visibility report slides. This data should be used as a guide only

Houston Pilots Wind Chart







						_		_	_		_				_	_			_		_															
Time Knots			Wed 5am	Wed 6am				Wed 10am												Wed 10pm						Thu 4am	Thu 5am		Thu 7am			Thu 10am		Thu 12pm		Thu 2pm
610 Bridge	4 16 S	3 13 S	3 9 5	2 7 SSE	3 9 5	6 16 SSW	7 15 SSW	8 12 SW	7 11 SW	7 10 SSW	7 10 SSW	7 10 SSW	7 10 SSW	8 11 SSW	10 13 SSW	12 16 S	12 16 S	11 17	11 16 s	11 16 s	11 16 S	11 16 S	10 16 S	10 16 S	9 14 SSW	9 14 SSW	8 12 SSW	8 12 SSW	7 11 SSW	7 11 SSW	7 10 SSW	8 11 SSW	8 11 SSW	8 11 SSW	8 11 SSW	8 11 SSW
Kinder 1	4 16 S	3 13 5	3 9 5	2 7 SSE	3 9	6 16 SSW	7 15 SSW	8 12 SW	7 11 SW	7 10 SSW	7 10 SSW	7 10 SSW	7 10 SSW	8 11 SSW	10 13 SSW	12 16	12 16 S	11 17 5	11 16	11 16	11 16 5	11 16 S	10 16 S	10 16 S	9 14	9 13 SSW	8 12 SSW	8 12 SSW	7 10 SSW	7 11 SSW	7 10 SSW	8 11 SSW	8 11	8 11 66W	8 11	8 11 SSW
Greens Bayou	4 16 S	3 13 5	3 11 S	2 8 5	39	6 16	7 15	8 12	7 11	6 10 SSW	7 10	7 9	7 9	9 12 5	11 15	12 16	12 17 5	11 17	5 11 16 S	5 11 16 S	10 16 S	10 16 S	10 15 S	10 15 S	9 14 SSW	9 13	8 12	7 11	7 10 SSW	7 11	7 10	7 11	8 11	8 10	8 11	8 11
Shell Crude	4 16	3 13	3 12	2 8	3 10	SSW 6 16	SW 7 14	SW 8 12	SW 7 11	6 10	7 9	7 9	8 8 10	10 13	S 12 16	13 16	12 17	11 17	11 16	11 16	10 16	10 15	10 15	10 15	9 14	9 13	8 8 12	SSW 7 11	6 10	5SW 7 11	8 8 10	8 11	8 11	8 10	8 8 11	9 11
Lynchburg Ferries	S 4 16	S 4 13	5SW 4 14	S 2 9	S 3 11	SSW 6 16	SW 7 14	SW 8 12	SW 7 11	SSW 6 10	SSW 7 9	SSW 7 10	9 11	S 11 15	S 12 18	S 14 17	S 13 17	S 12 17	S 12 17	S 12 17	S 11 16	S 11 15	S 10 15	S 10 15	SSW 9 14	SSW 9 13	8 8 12	8 8 11	7 10	SSW 7 11	8 8 10	8 8 11	8 8 11	8 8 10	8 8 11	9 11
Exxon 3	S 5 16	S 4 14	SSW 4 15	S 3 12	S 4 14	SSW 6 16	SSW 7 14	SW 7 11	SW 7 11	5SW 7 10	SSW 7 10	9 12	S 11 15	S 13 18	S 13 19	S 14 17	S 14 18	S 13 17	S 12 16	S 12 17	S 11 15	S 11 15	S 11 15	S 11 15	SSW 10 13	9 13	SSW 9 12	8 8 12	SSW 7 10	8 8 11	SSW 8 10	8 8 11	8 8 11	8 8 11	S 9 11	S 10 12
Morgans	S 7 16	SSW 6 16	SSW 6 16	SSW 6 15	SSW 7 16	SSW 8 16	SSW 8 14	SSW 8 12	SSW 7 11	SSW 6 10	S 8 11	S 11 15	SSE 13 17	SSE 14 19	S 14 19	S 15 18	S 15 18	S 15 18	S 14 17	S 14 17	S 13 16	S 13 16	S 13 16	SSW 12 15	SSW 12 14	SSW 11 14	SSW 11 13	SSW 10 13	SSW 9 12	SSW 9 11	SSW 9 11	SSW 9 11	SSW 8 11	9 11	S 10 12	S 11 13
Point 75/76			SSW 10 17	SSW 10 16	SSW 10 17	SSW 11 17	SSW 10 15	SSW 8 12	SSW 7 11	S 6	SSE 10 12	SSE 13 16	SSE 14 18	S 15 19	S 16 20	S 17 19	S 18 20	S 17 19	S 17 19	S 16 18	S 16 18	S 16 18	SSW 16 18	SSW 15 17	SSW 15 17	SSW 14 16	SSW 13 15	SSW 12 14	SSW 11 13	SSW 11 13	SSW 11 12		SSW 9 11	S 10 12		SSE 13 15
	SSW 11	SSW 12	SSW 12	SSW 10	SSW 11	SSW 11	SW 10	SSW 8	SSW 7	\$ 8	SSE 11	SSE 14	SSE 14	S 16	S 16	S 18	S 18	S 18	S 18	S 17	S 17	S 17	SSW 17	SSW 17	SSW 16	SSW 15	SSW 14	SSW 13	SSW 12	SSW 12	SSW 11	SSW 10	SSW 10	S 11	SSE 12	s 14
63/64	17 SSW 12	18 SSW 12	18 SSW 13	17 SSW 11	17 SSW 12	17 SSW 12	14 SW 11	12 SW 10	10 SSW 10	10 S 11	13 S 13	16 S 14	17 S 15	19 S 15	20 S 17	19 S 17	20 S 18	19 S 17	19 S 17	19 S 17	19 S 17	19 S 17	19 SSW 17	18 SSW 16	18 SSW 16	16 SSW 15	16 SSW 14	15 SSW 13	14 SSW 12	13 SSW 12	13 SSW 11	11 SSW 10	11 SSW 11	12 S 12	13 S 12	16 S 14
51/52	18 SSW 13	18 SSW 13	19 SSW 13	17 SSW 11	17 SSW 12	17 SSW 13	14 SW 12	12 SSW 11	12 SSW 11	12 S 12	15 S 13	16 S 14	17 S 15	18 S 15	20 S 16	19 S 16	19 S 16	19 S 16	19 S 15	18 S 15	18 S 16	19 S 17	19 S 16	18 SSW 16	17 <u> \$\$\$</u> 15	16 SSW 14	15 SSW 13	15 SSW 13	14 SSW 12	13 SSW 12	13 SSW 12	12 SSW 11	12 SSW 11	13 S 12	14 S 12	16 S 13
37/38	18 SSW 12	18 SSW 11	19 SSW 12	17 SSW 10	17 SSW 11	17 SSW 12	15 SSW 11	14 SSW 11	13 SSW 11	13 SSW 11	14 S 12	15 S 13	17 S 14	17 S 14	19 S 15	18 S	18 S	18 S 14	17 5 13	17 S 14	17 S 14	19 S 15	18 S 15	18 SSW 15	17 SSW 14	16 SSW 13	15 SSW 12	14 SSW 11	14 SSW 11	13 SSW 11	13 SSW 11	12 SSW 10	13 SSW 11	13 SSW 11	14 S 11	15 S 12
25/26	18 SSW 13	18 SSW 12	18 SSW 12	16 SSW 11	16 SSW 11	17 SSW 12	15 SSW 12	14 SW 11	13 SSW 11	13 SSW 11	14 SSW 12	15 S 13	16 S 13	17 S	18 S	16 S 13	16 S 13	16 S 13	15 S 13	15 S 13	16 S 14	17 S 15	16 S 14	16 SSW 14	16 SSW 14	15 SSW 13	14 SSW 12	13 SSW 12	13 SSW 11	12 SSW 11	12 SSW 11	12 SSW 10	12	12 SSW 10	13 S	13 S 11
11/12	19 SSW	18 SSW	18 SSW	17 SSW	16 SSW	17 SSW	15 SSW	14 SW	13 SSW	13 SSW	14 SSW	16 SSW	15 S	16 S	17 S	15 S	15 S	15 S	14 S	15 S	15 S	16	16 SSW	16	16 SSW	15 SSW	14 SSW	13 SSW	13 SSW	13 SSW	12 SSW	11 SSW	11 SSW	12 SSW	12 SSW	13 S
1 & 2 Bravo	16 19 SSW	15 18 SSW	15 18 SSW	14 17 SSW	14 16 SSW	14 16 SSW	13 16 SSW	12 14 SW	11 13 SW	10 12 SSW	11 13 SSW	12 14 SSW	13 15 SSW	14 15 SSW	14 16 SSW	14 15 S	14 16 S	15 16 S	15 16 S	16 17 S	16 17 S	17 18 S	17 18 S	17 18 SSW	16 17 SSW	15 17 SSW	15 16 SSW	14 16 SSW	14 15 SSW	13 14 SSW	12 13 SSW	11 12 SSW	11 12 SSW	10 11 SSW	10 11 SSW	11 12 S

NOTE: This is automated data that may/may not agree with the official BAM thinking that's found on the daily slides. This data should be used as a guide only

Houston Pilots: Wed. 7/12/2023



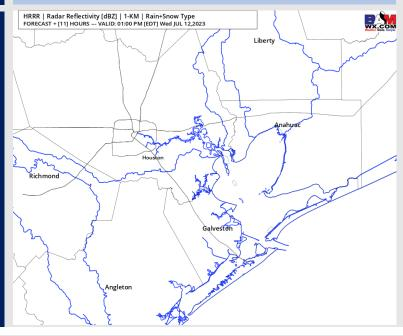
Forecast Discussion

Precip Image: 12 PM CT

Precip: Favoring dry conditions throughout the day today.

Wind: Winds will be out of the S/SW all day today. Winds N of Morgan's point will be 5 - 10 kts until 4 PM when then winds will increase to 10 – 15 kts for the rest of the day. Winds S of Morgan's point will be 13 – 18 kts until 1 PM. After 1 PM winds will increase to 17-22 kts for the rest of the day. Wind gusts of 20-25 kts are possible for stations S of Morgan's Point until 9 AM and then after 2 PM today.

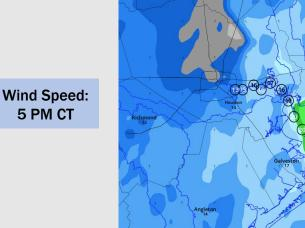
Temps: High temperatures today will be in the mid/upper 80s F for the Boarding Station, low/mid 90s F for all other Stations S of Morgan's Point and upper 90s N of Morgan's Point.

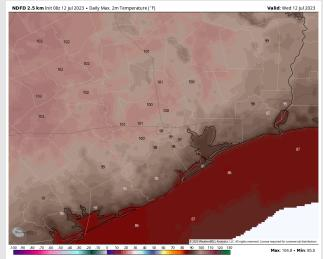


Visibility: Not anticipating any visibility concerns at this time.

HRRR | 10-meter Wind Speed [mph] & Direction

ORECAST + [16] HOURS --- VALID: 06:00 PM [EDT] Wed JUL 12 2023





High Temps Today

Houston Pilots: Thu. 7/13/2023



Forecast Discussion

4 PM CT

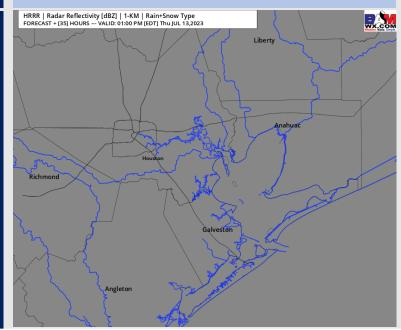
Precip: Favoring dry conditions throughout the day Thursday.

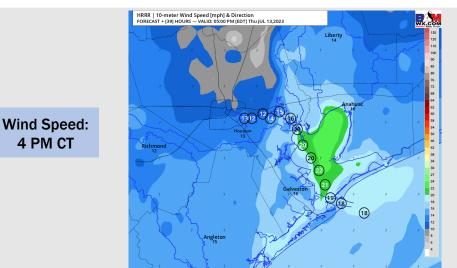
Wind: Winds will be out of the S/SW throughout the day Thursday. Stations N of Morgan's Point will see winds of 5-10 kts until 4 PM, at which point winds will increase to 9-14 kts for the rest of the evening. Winds S of Morgan's Point will be 14-19 kts through 8 AM. After 8 AM, winds S of Morgan's Point will decrease to 9-14 kts until 1 PM. After 1 PM winds will increase back to 14 -19 kts for the rest of the day. Wind gusts of 18-23 kts are possible for all stations until 9 AM and then again after 2 PM Thursday.

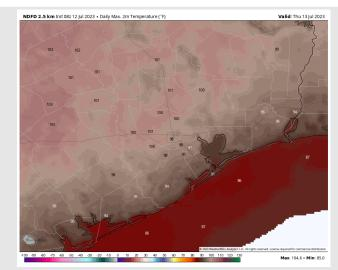
Temps: High temperatures Thursday will be in the upper 80s F near the Boarding Station, in the low/mid 90s F for all other stations S of Morgan's Point, and in the upper 90s F for stations N of Morgan's Point.

Visibility: Not anticipating any visibility concerns at this time.









High Temps Thursday

Houston Pilots: Fri. 7/14/2023



Forecast Discussion

Wind Speed:

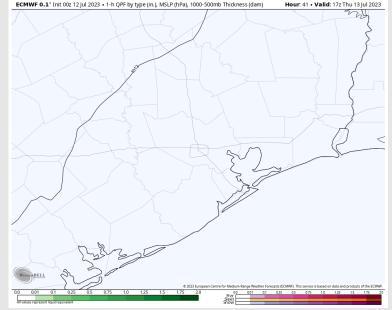
7 PM CT

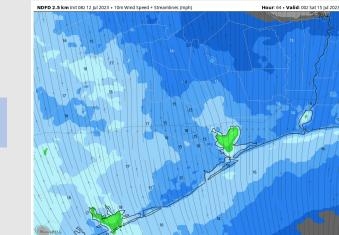
Precip Image: 12 PM CT

Precip: Favoring dry conditions throughout the day Friday.
Wind: Winds will be out of the S/SW throughout the day Friday. Winds N of Morgan's Point will be 4-9 kts through 2 PM. After 2 PM, winds N of Morgan's Point will increase to 8-13 kts for the rest of the day. Winds S of Morgan's Point will be 11-16 kts until 1 PM then winds will increase to 15 – 20 kts for the rest of the day. Wind gusts of 25 – 30 MPH are possible for stations S of Morgan's point after 4 PM Friday.

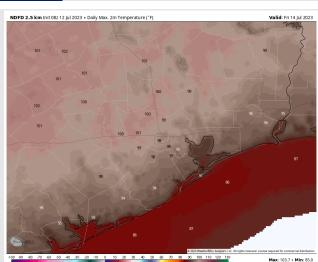
Temps: High temperatures Friday will be in the mid/upper 80s F near the Boarding Station, in the low/mid 90s F for all other stations S of Morgan's Point, and in the upper 90s F N of Morgan's Point.

Visibility: Not anticipating any visibility concerns at this time.





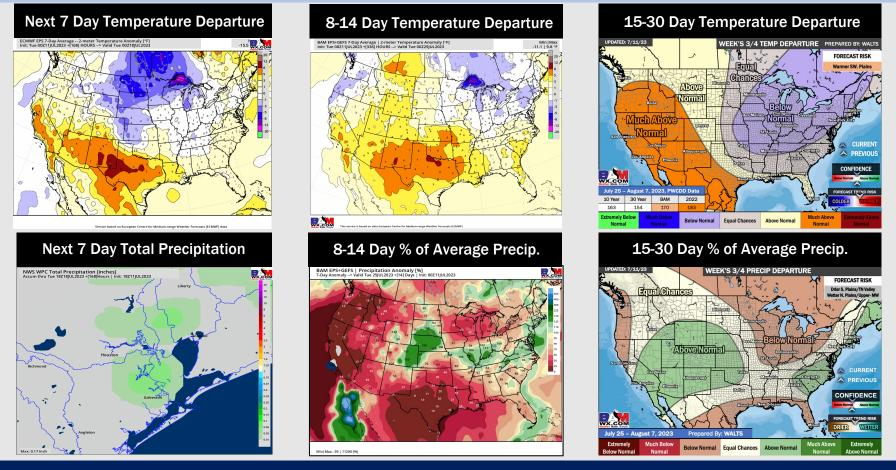
4 6 7 8 9 10 12 14 16 18 20 22 24 26 28 30 32 34 36 38 40 42 44 46 48 50 52 54 56 58 60 62 64 66 70 75 80 85 90



High Temps Friday

Houston Pilots: 7/12/23





- Above normal temperatures are favored over the next week. Below normal precipitation chances are favored for this week.
- Expecting below normal precipitation chances and above normal temperatures for the week 2 timeframe.
- Above normal temperatures and below normal chances for precipitation are favored in the weeks ³/₄ timeframe.