## **Houston Pilots Forecast Package**

Updated: 5:00 AM CT Monday, June 12, 2023

**Forecaster: Xander Lowry** 

### Weather Headlines

- Favoring dry conditions over the next few days.
- Winds are anticipated to be slightly elevated over the next few days, especially S of Morgan's Point. More details in slides below.
- Not anticipating any visibility concerns at this time.
- No tropical threats to monitor.



Houston Pilots

### Radar/NWS Alerts: 4:30 AM CT

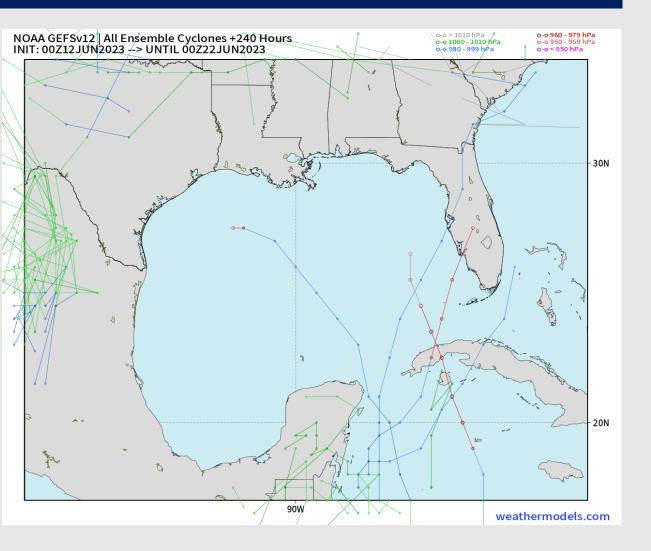


As always, please do not hesitate to reach out to us with any forecast questions via the chat option on the Weather Porthole or our on-call number, (317)-560-8122 press 1 for forecast questions.

## **Houston Pilots Tropical Update**



#### American Model Low Pressure Tracks Next 10-Day Tracks



No tropical activity anticipated over the next 7-10 days.

### Houston Pilots Visibility Chart (miles)



#### **Forecast Confidence**



																						Tue 12am														
610 Bridge	10	10	10	6	6	9	10	10	10	10	10	10	10	10	10	10	10	10	10	10	10	10	10	10	10	10	10	10	6	7	10	10	10	10	10	10
Kinder 1	10	10	10	6	6	9	10	10	10	10	10	10	10	10	10	10	10	10	10	10	10	10	10	10	10	10	10	10	7	9	10	10	10	10	10	10
Greens Bayou	10	10	10	7	6	9	10	10	10	10	10	10	10	10	10	10	10	10	10	10	10	10	10	10	10	10	10	10	8	10	10	10	10	10	10	10
Shell Crude	10	10	10	7	6	10	10	10	10	10	10	10	10	10	10	10	10	10	10	10	10	10	10	10	10	10	10	10	8	10	10	10	10	10	10	10
Lynchburg Ferries	10	10	10	7	5	10	10	10	10	10	10	10	10	10	10	10	10	10	10	10	10	10	10	10	10	10	10	10	9	10	10	10	10	10	10	10
Exxon 3	10	10	10	9	6	10	10	10	10	10	10	10	10	10	10	10	10	10	10	10	10	10	10	10	10	10	10	10	10	10	10	10	10	10	10	10
Morgans Point	10	10	10	10	6	10	10	10	10	10	10	10	10	10	10	10	10	10	10	10	10	10	10	10	10	10	10	10	10	10	10	10	10	10	10	10
75/76	10	10	10	10	6	10	10	10	10	10	10	10	10	10	10	10	10	10	10	10	10	10	10	10	10	10	10	10	10	10	10	10	10	10	10	10
63/64	10	10	10	10	6	10	10	10	10	10	10	10	10	10	10	10	10	10	10	10	10	10	10	10	10	10	10	10	10	10	10	10	10	10	10	10
51/52	10	10	10	10	7	10	10	10	10	10	10	10	10	10	10	10	10	10	10	10	10	10	10	10	10	10	10	10	10	10	10	10	10	10	10	10
37/38	10	10	10	10	7	10	10	10	10	10	10	10	10	10	10	10	10	10	10	10	10	10	10	10	10	10	10	10	10	10	10	10	10	10	10	10
25/26	10	10	10	10	8	10	10	10	10	10	10	10	10	10	10	10	10	10	10	10	10	10	10	10	10	10	10	10	10	10	10	10	10	10	10	10
11/12	10	10	10	10	9	10	10	10	10	10	10	10	10	10	10	10	10	10	10	10	10	10	10	10	10	10	10	10	10	10	10	10	10	10	10	10
1 & 2 Bravo	10	10	10	10	9	10	10	10	10	10	10	10	10	10	10	10	10	10	10	10	10	10	10	10	10	10	10	10	10	10	10	10	10	10	10	10

NOTE: This is automated data that may/may not agree with the official BAM thinking that's found on the daily slides or special visibility report slides. This data should be used as a guide only

# **Houston Pilots Wind Chart**

Time Knots

610

Bridge

Kinder '

3am

5

SSW

5



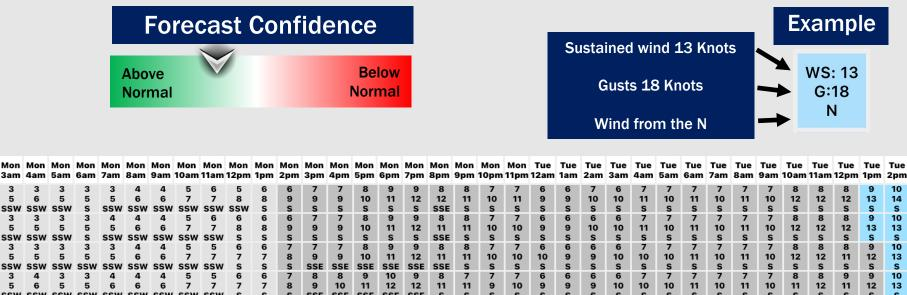
10

14 S

10

13 S

10



Greens Bayou	5	5	5	5	5	6	6	7	7	7	7	8	9	9	10	11	12	11	11	10	10	10	9	9	10	10	10	11	10	11	10	12	12	11	12	13
		SSW	SSW	SSW	SSW	SSW	SSW	SSW	SSW	S	S	5	SSE	SSE	SSE	SSE	SSE	SSE	S	S	5	S	S	S	S	5	5	S	5	5	S	S	S	S	S	S
Shell	3	4	3	3	4	4	4	5	5	6	6	~	8	8	9	10	9	8		~	10	6	6	6	6	10	10		10		10	8	8	9	9	10
Crude	5	6	5	5	6	6	6				/	8	9	10	11	12	12	11	11	9	10	9	9	9	10	10	10	11	10	11	10	11	12	11	12	13
		ssw	ssw	ssw	ssw	ssw	ssw	ssw	ssw	S	S	S	SSE	SSE	SSE	SSE	SSE	S	S	S	S	S	S	S	S	S	S	S	S	S	S	S	S	S	S	S
Lynchburg	4	4	4	4	4	4	4	5	6	6	6	7	8	8	10	10	10	9	8	7	7	7	6	6	7	7	7	7	7	7	7	8	9	9	10	11
Ferries		6	5	5	6	6	6	7	7	7	7	8	10	10	11	12	12	12	11	10	10	10	9	10	10	10	10	11	10	11	10	11	12	11	12	13
rennes	SSW	SSW	SSW	SSW	SSW	SSW	SSW	SSW	SSW	S	S	SSE	SSE	SSE	SSE	SSE	SSE	S	S	S	S	S	S	S	S	S	S	S	S	S	S	S	S	S	S	S
	4	4	4	4	4	5	5	5	6	6	6	8	9	9	10	11	11	9	8	8	8	7	7	7	7	8	8	8	8	8	8	8	9	9	10	11
Exxon 3	6	6	6	6	6	7	7	7	7	7	8	9	10	11	12	13	13	12	11	10	11	10	10	10	10	11	11	11	11	11	11	11	12	12	12	13
	SSW	SSW	SSW	SSW	SSW	SSW	SSW	SSW	SSW	s	SSE	SSE	SSE	SSE	SSE	SSE	SSE	S	S	S	S	S	S	S	S	S	S	S	S	S	S	S	S	S	S	S
Morgane	5	5	5	5	5	5	5	6	6	7	7	9	10	10	11	12	12	11	10	9	9	9	9	9	9	9	9	9	9	9	9	10	10	10	11	12
Morgans Point	7	7	7	7	7	7	7	7	8	8	8	10	11	12	13	14	14	13	12	11	12	11	11	11	11	12	12	12	12	12	12	12	12	12	13	14
Point	SSW	SSW	SSW	SSW	SSW	SSW	SSW	SSW	SSW	s	SSE	SSE	SSE	SSE	SSE	SSE	S	S	S	S	S	S	S	S	S	S	S	S	S	S	S	S	S	S	S	S
	7	7	7	7	7	7	7	7	7	7	8	10	11	12	13	14	14	14	13	11	12	11	11	11	12	12	12	12	12	12	12	12	12	12	12	13
75/76	7	8	8	7	8	8	8	8	8	8	9	11	12	13	14	15	15	15	14	13	13	12	12	13	13	13	14	13	13	13	13	13	13	13	14	15
	SSW	SSW	SSW	SSW	SSW	SSW	SSW	SSW	SSW	S	SSE	SSE	SSE	SSE	SSE	S	S	S	S	S	S	S	S	S	S	S	S	S	S	S	S	S	S	S	S	S
	7	7	7	7	7	7	7	7	8	8	8	10	11	11	12	14	14	14	13	12	12	11	12	12	13	13	13	13	13	13	13	13	13	13	13	14
63/64	8	8	8	8	8	8	8	8	9	9	10	11	12	13	13	15	15	15	14	13	14	13	13	13	14	14	14	14	14	14	14	14	14	14	14	16
	SSW	SSW	SSW	SSW	SSW	SSW	SSW	SSW	SSW	S	S	S	SSE	S	S	S	S	S	S	S	S	S	S	S	S	S	S	S	S	S	S	S	S	S	S	S
	7	7	7	6	7	7	7	7	8	8	8	10	11	11	11	13	13	12	12	11	12	11	12	12	12	13	13	13	13	13	13	13	13	13	13	14
51/52	8	8	8	7	8	8	8	8	9	9	10	11	12	12	12	14	14	14	13	12	13	12	13	13	13	14	14	14	15	14	14	14	14	14	14	16
	ssw	ssw	ssw	SSW	SSW	SSW	SSW	SSW	SSW	ŝ	S	S	S	S	S	S	S	S	S	S	S	S	S	S	S	S	S	S	S	S	S	S	S	S	S	S
	7	7	7	6	6	7	8	8	8	8	9	10	10	10	10	11	12	11	11	10	11	11	11	12	12	12	13	13	13	13	13	13	13	13	12	13
37/38	8	7	8	7	7	8	8	8	9	10	10	11	11	11	11	13	13	12	12	11	12	12	12	13	13	13	14	14	15	14	14	14	14	14	14	15
0//00	ssw	sśw	waa	waa	sśw	ssw	ssw	ssw	ssw	s	s	s	s	s	s	s	s	s	s	s	s	s	5	s	s	s	s	s	s	s	s	s	s	5	5	s
	7	6	6	6	6	7	7	8	8	8	8	9	ğ	ğ	ğ	10	10	9	9	9	10	10	10	11	11	11	12	11	12	12	12	12	12	12	12	12
25/26	8	ž	ě	ž	ž	é	é	ă	ă	9	10	10	10	10	10	11	11	11	11	10	11	11	11	12	12	12	13	13	14	13	14	14	14	14	13	14
23/20	ssw	, ,	6 G W	eew	66W	C C W	eew	CCW	ssw	eew.	6	e	6	6	6	6	6	6	s	s	6	6	6	6	S	S	S	S	S	S	6	S	S	S	6	s
	3311	3300	3311	331	331	3311	2311	2		8	8	9	9	0	3	3	9	9	9	9	10	10	10	11	11	11	12	12	12	12	12	12	12	11	11	12
11/12	8	6	6	6	6	<i>'</i>	å	8	â	0	8	10	10	10	10	10	10	-				11	11	12												
	-	6	6	6	6	8	601	9	6011	6011	6011	10	10	10	10	10	10	10	10 S	10	11			12	12 S	12 S	13	13	14	13	14	14	13	13	13	13
		SSW	55W	SSW	55W	ssw	SSW	ssw	ssw	ssw	SSW	5	5	5	5	5	5	5	•	5	5	5	5	5	•	-	S	S	S	S	5	S	S	5	5	S 12
1&2	8	8	9	6	8	9	8	9	9	9	8	8	9	6	9	9	10	11	11	11	11	10	12	13	13	13	14	14	14	14	14	14	13	12	12	12
Bravo	9	9	9	9	9	10	9	9	10	10	9	9	9	9	10	10	11	12	11	11	12	12	13	14	14	14	15	15	15	15	15	15	14	13	13	13
	SSW	SSW	SSW	SSW	SSW	SSW	SSW	SSW	SSW	SSW	SSW	SSW	SSW	S	S	S	S	S	S	S	S	S	S	S	S	S	S	S	S	S	S	S	S	S	S	S

NOTE: This is automated data that may/may not agree with the official BAM thinking that's found on the daily slides or special visibility report slides. This data should be used as a guide only

## Houston Pilots: Mon. 6/12/2023



### **Forecast Discussion**

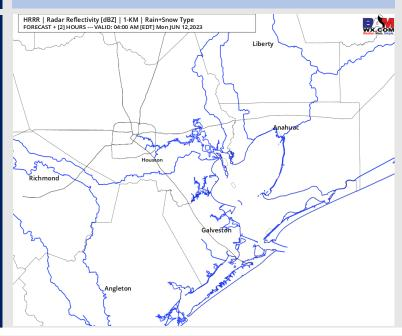
**Precip:** Dry conditions anticipated throughout the day today.

Wind: Winds will be out of the SSW throughout the day. N of Morgan's Point, wind speeds will be 3 - 8 kts before increasing to 8 - 13 kts by 6 PM. Speeds S of Morgan's Point will be 10 - 15 kts through 5 PM, before increasing to 13 - 18 kts and remaining that way for the rest of the day. Throughout the day today 20kt gusts are possible for all stations.

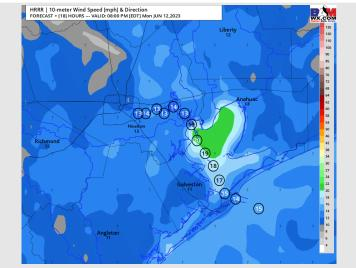
**Temps:** High temperatures today will be in the mid 80s F for the Boarding Station, upper 80s to low 90s F for Stations S of Morgan's Point and mid to upper 90s F N of Morgan's Point.

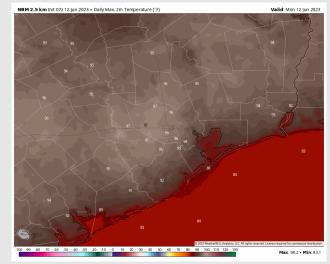
Visibility: Not anticipating any visibility concerns at this time.

#### Precip Image: 3 PM CT



Wind Speed: 7 PM CT





High Temps Today

## Houston Pilots: Tue. 6/13/2023



### **Forecast Discussion**

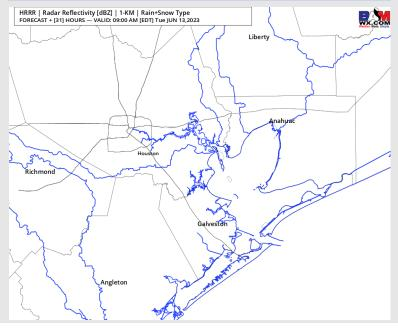
#### Precip Image: 8 AM CT

**Precip:** Dry conditions anticipated throughout the day today.

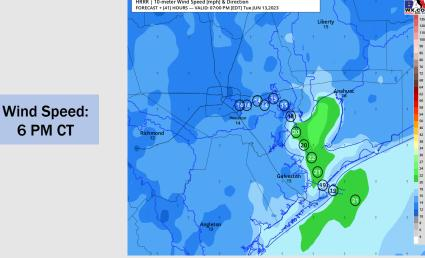
Wind: Favoring winds to be out of the S/SW all day on Tuesday. Winds N of Morgan's Point will be 3 – 8 kts through 12 PM, then increasing to 8-13 kts for the rest of the day. Winds S of Morgan's Point will start off at 15-20 kts through 8 AM, before calming down to 10 – 15 kts through 2 PM. Winds will then return to 15 - 20 kts for the rest of the day. Gusts of 20 - 25 kts will be possible through 6 AM TUE.

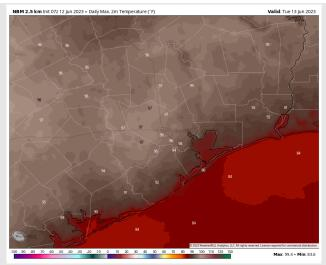
Temps: High temperatures on Tuesday will be in the mid 80s F for the Boarding Station, upper 80s to low 90s F for Stations S of Morgan's Point and mid to upper 90s F N of Morgan's Point.

HRRR | 10-meter Wind Speed [mph] & Direction



Visibility: Not anticipating any visibility concerns at this time.





**High Temps** Tuesday

## Houston Pilots: Wed. 6/14/2023



### **Forecast Discussion**

Wind Speed:

6 AM CT

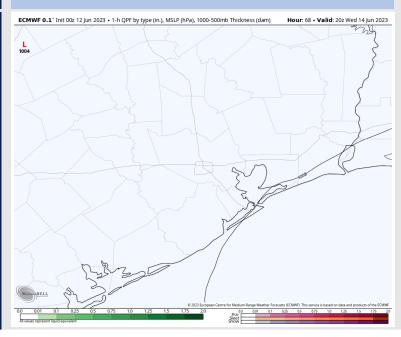
**Precip:** Favoring dry conditions throughout the day Wednesday.

Wind: Winds will be out of the S/SW for the entire day Wednesday. Wind speeds N of Morgan's Point will be 3 – 8 kts through 8 AM before increasing to 8-13 kts for the rest of the day. Winds S of Morgan's Point will start out at 16 – 22 kts through 10 AM, before decreasing to 13 – 18 kts the remainder of the day. Wind gusts of 20 – 25 kts will be possible S of Morgan's Point until 12 PM.

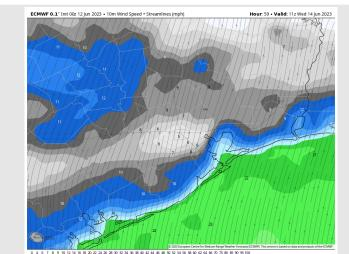
**Temps:** High temperatures on Wednesday will be in the mid 80s F near the boarding station, mid to upper 80s F for stations S of Morgan's Point, and upper 90s F for stations N of Morgan's Point.

#### Visibility: Not anticipating any visibility concerns at this time.

#### Precip Image: 3 PM CT



Valid: Wed 14 Jun 202

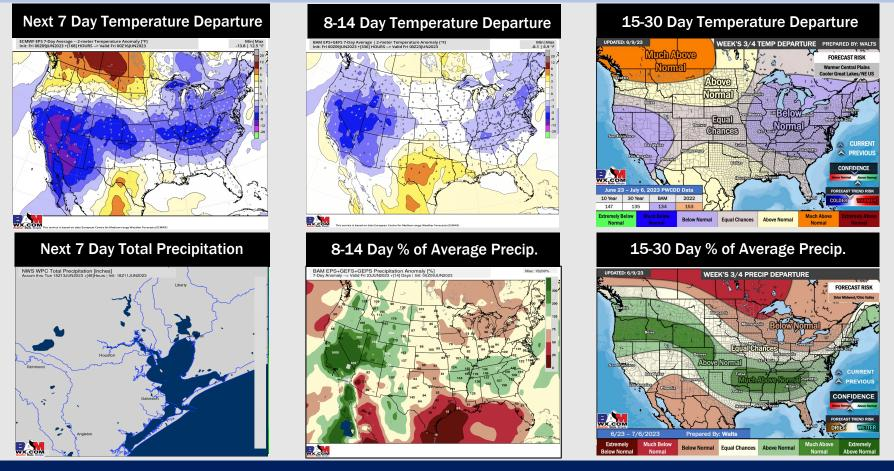


NBM 2.5 km Init 07z 12 jun 2023 • Daily Max. 2m Temperature (

High Temps Wednesday

## Houston Pilots: 6/12/23





- Favoring drier conditions to move in over the next few days. Favoring seasonable temperatures over the next week.
- Expecting below normal precipitation chances and slightly above normal temperatures for the week 2 timeframe.
- Above normal temperatures and normal chances for precipitation are favored in the weeks <sup>3</sup>/<sub>4</sub> timeframe.