Houston Pilots Forecast Package

Updated: 2:55 PM CT

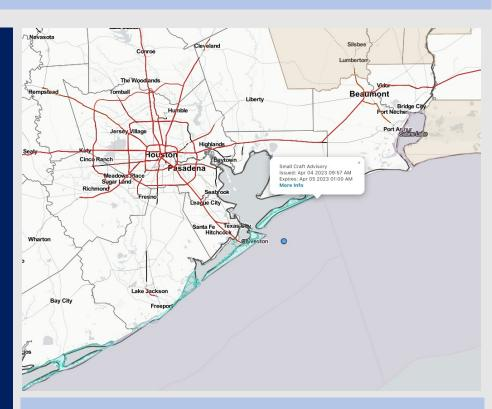
Tuesday, April 4, 2023





Weather Headlines

- Misty conditions will likely persist across 11/12 and the Boarding Station this PM and through Wednesday AM– please check the visibility slide below.
- This week will be windier than average with the only "calmer" period looking to come tomorrow. Otherwise, there will be multiple days with sustained winds 13-18+ kts possible, as well as gusts of ~25 kts.
- Tomorrow through Saturday holds daily rain chances with higher-than-average confidence. Several inches of rain (3-5") will be possible by the end of the weekend, with 1-2 inches possible on Thursday.



Radar/NWS Alerts: 2:54 PM CT



As always, please do not hesitate to reach out to us with any forecast questions via the chat option on the Weather Porthole or our on-call number, (317)-560-8122 press 1 for forecast questions.

Houston Pilots Visibility Report

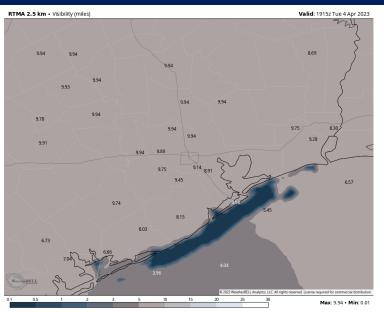


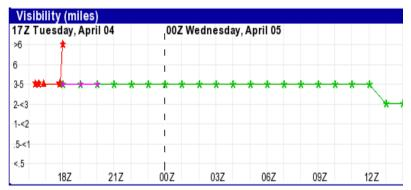


CURRENT VISIBILITY

Boarding Station Visibility Forecast







Valid: 2 PM TUE – 7 AM WED



TIMEFRAME DISCUSSED

CURRENT - 11 AM WED

Low - Medium

THREAT

- ➤ Model data is currently struggling with seeing areas of reduced visibility across stations south of 25/26 and as such, lower confidence exists as to when visibilities could improve.
- ➤ Current Visibility Map on the left is overdone, but it depicts a likely setup where reduced visibility of 2 4 miles will be.
- ➤ Part of the issue is stagnant low-level moisture hanging about the area (coming from the SW) ahead of a slowly progressing cold front entering the region around 9 AM Tuesday. As such, it is likely more of a misty setup will continue to keep visibility in the 2- 4-mile range across 11/12 and the Boarding station at least until 11 AM tomorrow where the winds will attempt to shift from the North across 11/12 and the Boarding Station.

Houston Pilots Extended Range Visibility Report





Friday 4/7/23

Fog is not expected Friday.

Saturday 4/8/23

No fog anticipated for Saturday with northerly winds.

Confidence

Above Below Normal Normal

Above Below Normal Normal

Sunday 4/9/23

Reduced visibility does not look to be a concern Saturday.

Chance for Reduced Visibility

Friday AM Friday PM Saturday AM

Unlikely

Unlikely

Saturday PM

Sunday AM

Unlikely

Unlikely

Unlikely

Confidence

Above Below Normal Normal

Saturday Fivi

Sunday PM Unlikely

Houston Pilots Visibility Report





Confidence

More info regarding fog threats in visibility slide.

Above Normal Below Normal

Time		Tue 3pm			Tue 6pm	Tue 7pm	Tue 8pm	Tue 9pm	Tue 10pm					Wed 3am				Wed 7am					Wed 12pm			Wed 3pm	Wed 4pm		Wed 6pm	Wed 7pm	Wed 8pm	Wed 9pm	Wed 10pm		Thu 12am	
610 Bridge	8	8	8	7	7	6	6	6	6	6	6	6	6	6	6	6	5	5	3	4	5	5	5	6	5	5	4	5	6	6	7	9	9	9	8	9
Kinder 1	8	8	8	8	7	6	6	6	6	6	6	6	6	6	6	6	6	5	3	4	5	5	5	6	6	5	4	5	6	6	8	9	9	9	9	9
Greens Bayou	9	9	9	9	8	6	6	6	6	6	7	6	7	7	6	6	6	6	3	4	5	5	5	6	6	5	4	5	6	6	8	9	9	9	9	9
Shell Crude	9	9	9	9	8	7	6	6	6	6	7	7	7	7	7	6	6	6	4	4	5	5	5	6	6	5	4	5	6	6	8	9	9	9	9	9
Lynchburg Ferries	9	9	9	9	8	7	6	6	6	6	7	7	7	7	7	6	6	6	4	5	5	6	6	6	6	6	5	5	6	6	8	9	9	9	9	9
Exxon 3	9	9	9	9	8	6	6	6	6	6	6	6	6	7	6	6	7	7	4	5	5	6	6	6	6	6	4	5	6	6	8	9	9	9	9	9
Morgans Point	9	9	9	8	7	6	6	6	6	6	6	6	6	6	6	6	7	7	5	6	6	6	6	7	7	6	5	5	6	6	7	8	8	8	8	8
75/76	8	8	7	7	6	5	5	5	5	5	6	6	6	6	6	6	7	7	6	6	7	7	7	7	7	6	5	6	6	5	7	7	7	7	7	7
63/64	6	6	6	5	5	4	4	5	5	5	5	5	5	5	5	5	7	7	6	7	7	7	7	7	7	7	5	6	6	5	6	6	5	5	5	6
51/52	5	5	5	4	4	4	4	5	5	5	5	5	4	4	5	5	7	7	6	7	7	7	7	7	7	6	6	6	6	5	6	5	5	5	4	5
37/38	5	5	4	4	4	3	3	4	4	4	4	4	4	4	4	4	6	6	6	6	6	6	6	6	6	6	6	6	6	6	6	5	4	5	5	4
25/26	4	4	4	4	4	3	3	4	4	4	4	4	4	4	4	4	7	6	6	6	6	6	6	6	6	6	6	6	6	6	6	6	5	5	5	4
11/12	4	4	4	3	3	3	3	4	4	4	4	4	4	4	4	4	7	7	6	7	7	7	7	7	7	7	7	7	7	7	7	6	6	6	6	4
1 & 2 Bravo	4	4	3	3	3	3	3	4	4	4	4	4	4	3	3	3	7	7	7	7	7	7	7	7	7	7	7	7	7	7	7	7	7	7	7	5

Houston Pilots Wind Report







Sustained wind 13 Knots

Gusts 18 Knots

Wind from the N

Example

WS: 13

G:18

N

Time Knots	Tue 2pm	Tue 3pm	Tue 4pm		Tue 6pm						Wed 12am											Wed 11am						Wed 5pm	Wed 6pm		Wed 8pm				Thu 12am	
610 Bridge	14 23 S	15 25 S	16 26 S	15 27 S	14 25 S	13 26 SSE	11 25 SSE	11 26 SSE	10 26 SSE	11 26 SSE	11 27 SSE	10 26 S	11 27 SSE	11 27 S	11 28 S	18 27 S	18 27 S	17 25 S	15 23 S	11 17 SSW	8 13 SW	8 12 SW	8 12 SW	8 12 WNW	8 13 WNW	9 14 NNW	9 14 NNW	10 15 ESE	11 16 N	10 16 NNE	10 16 N	10 16 NNE	11 17 NNE	11 16 NNE	11 17 NNE	11 17 NNE
Kinder 1	14 24 S	15 25 S	16 26 S	15 26 S	14 25 S	12 26 SSE	11 25 SSE	11 26 SSE	10 26 SSE	11 26 SSE	11 27 SSE	10 26 S	11 27 SSE	12 27 S	11 28 S	18 27 S	18 27 S	17 25 S	15 23 S	11 17 SSW	9 13 SW	8 12 SW	8 12 SW	8 12 WNW	8 13 wsw	9 14 NNW	9 13 NNW	10 15 ENE	11 16 N	10 16 N	10 16 N	10 16 NNE	11 16 NNE	10 16 NNE	11 16 NNE	11 17 NNE
Greens Bayou	14 24 S	14 25 S	15 25 S	15 26 S	14 26 S	12 25 SSE	11 25 SSE	11 26	10 26	11 27	11 27	10 26 S	11 27 S	12 28 SSE	11 28 S	18 27	18 27 S	16 25 S	15 22 S	11 16	8 13 SW	8 12	8 12	7 12	8	9	9	10 15	10 16	10 16	10 16	10 15	11 16 NNE	10 16	10 16	11 17
Shell Crude	14 25 S	14 26 S	15 25 S	15 25 S	14 26 S	12 25 SSE	11 25	11 26	10 27	11 27	11 27	11 26 S	11 27 S	12 28 SSE	12 28 S	17 26	17 26 S	16 24 S	14 22 S	11 16	8 13	8 12	8 11	7 11	8 12	9 14	9 14	9 14	10 15	10 16	11 16	10 15	11 16	10 16	10 15	11 16
Lynchburg Ferries	13 24	14 26	15 24	15 25 S	14 26 S	12 24	11 25	11 26	10 27	11 27	11 27	10 26	11 27	12 28	11 28	17 26	17 26	16 24	14 21	11 16 SSW	8 13	8 12	8 11	8 11	8 13	9 14	9 14	9 14	10 15	10 15	N 11 16	10 15	11 16	11 15	10 15	11 16
Exxon 3	S 11 23	13 25	5 15 25	15 26	13 25	12 24	11 25	11 26	11 27	11 27	11 27	11 26	11 27	12 29	11 28	17 25	17 25	5 16 23	14 20	11 16	9 13	8 12	8 11	7 11	8 12	9 14	9 14	9 14	N 10 14	SE 10 14	10 15	11 15	11 15	11 15	10 14	10 15
Morgans Point	11 22	12 24	14 25	14 26	13 24	12 25	SSE 11 25	10 25	11 26	10 26	11 27	11 27	12 28	12 28	11 27	17 24	17 24	5 16 22	14 20	11 16	9 12	8 12	7 11	8 11	8 12	10 14	10 15	10 15	N 10 14	10 14	N 11 15	12 15	11 15	11 15	11 15	11 14
75/76	10 21	12 23	S 13 25	14 25	13 24	13 25	12 24	10 24	11 25	10 25	11 27	11 26	12 27	13 28	12 27	18 23	18 24	S 17 22	15 19	12 15	9 12	8 11	8 11	8 11	9 13	10 14	11 16	11 16	11 15	12 14	13 15	14 16	14 16	14 16	14 16	13 15
63/64	11 22	13 23	13 24	14 24	13 24	13 25	12 24	11 23	11 24	11 25	12 28	12 27	11 25	14 28	14 27	18 23	18 24	17 22	5 15 18	S 12 15	10 11	9 11	SE 8 11	7 11	9 13	SE 10 14	NE 10 15	NE 11 15	12 15	12 14	13 14	14 16	15 16	15 17	16 17	14 16
51/52	10 21	12 23	13 24	14 24	13 25	13 26	12 23	12 22	11 23	12 26	14 29	14 28	11 24	13 27	14 27	18 23	18 23	S 17 21	14 18	S 12 16	10 12	9 11	8 10	SE 7 11	8 12	9 13	10 14	NE 11 14	NE 11 14	12 14	11 13	13 14	13 15	14 16	15 16	14 15
37/38	10 21	12 23	\$ 14 24	14 25	14 26	13 25	13 24	12 22	12 23	13 25	14 29	S 14 28	10 22	12 25	13 25	17 22	S 17 23	16 21	13 18	S 12 16	10 13	8 11	8 10	SE 7 10	SE 8 11	9 12	10 13	NE 10 14	NE 11 13	NE 11 14	N 10 13	11 13	12 13	13 14	14 15	12 14
25/26	11 21	12 23	\$ 13 23	14 25	14 26	14 25	14 24	13 23	13 23	13 24	15 29	14 26	11 21	13 24	13 23	16 22	16 22	15 21	12 17	12 17	5 10 14	8 11	8 10	SE 7 9	8 10	9 11	9 11	9 12	9 12	9 13	9 13	10 12	10 12	11 13	11 13	11 12
11/12	9 18	9 21	12 22	14 24	15 24	15 24	16 24	15 24	15 24	15 23	16 26	14 23	12 21	13 22	14 23	16 22	15 22	15 21	12 17	12 17	10 14	8 10	SSE 7 9	SE 7 9	8 10	8 11	8 11	9 12	9 12	9 12	9 13	9 13	9 12	10 12	10 12	NE 10 11
1 & 2 Bravo	SSE 6 14	5 17	10 19	13 21	15 22	16 23	17 24	16 23	16 23	16 22	15 22	15 22	13 20	11 17	S 16 22	19 23	18 24	17 22	S 15 19	13 17	S 11 14	9 11	SSE 8 9	SE 7 8	SE 7 9	8 10	9 10	9 12	9 12	10 12	NE 10 13	10 13	10 14	10 13	10 12	NE 10 11
	SSE	SSE	SSE	SSE	SSE	SSE	SSE	SSE	SSE	SSE	SSE	SSE	SSE	S	SSE	SSE	SSE	SSE	SSE	SSE	S	S	SSE	SE	SE	SE	ESE	ESE	E	ENE	ENE	ENE	NE	NE	NE	NE

Houston Pilots: Tue. 4/4/2023





Forecast Discussion

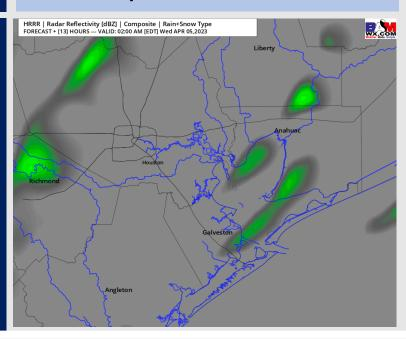
Precip: Misty conditions will likely persist across the Boarding station and 11/12 for this afternoon while stations north will likely remain dry. Scattered showers and drizzle will work in across all stations around 12 AM with a 30% chance of seeing precipitation.

Wind: Sustained winds will continue from the SSE with winds of 13 – 18 kts across all stations. Gusts in the range of 24 – 28 kts will be possible for the evening hours for all stations as well.

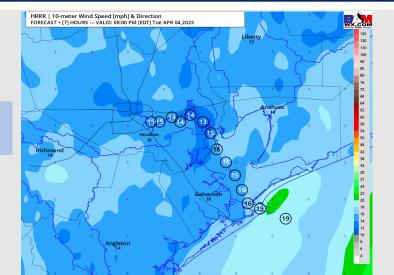
Temps: Low temps Wednesday morning will be in the mid to lower 70s F across all stations.

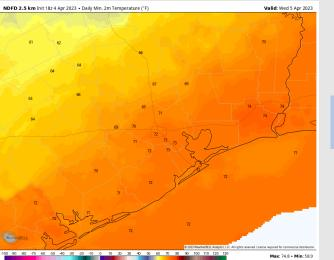
Visibility: Ranges of 2-5 miles will be possible this evening due to mist rather than fog mainly across 11/12 and the Boarding Station. More details on the visibility slide above.

Precip Forecast: 1 AM CT



Wind Speed 7 PM CT





Low Temps WED AM

Houston Pilots: Wed. 4/5/2023





Forecast Discussion

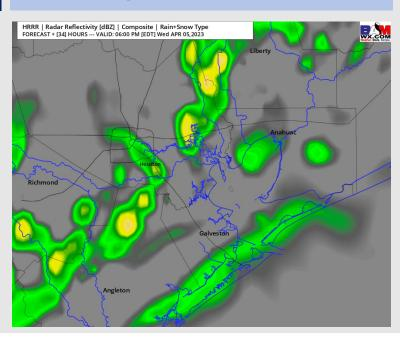
Precip: A line of showers/thunderstorms moves into the area after 10 AM associated with a cold front and stalls over the area for the rest of the PM hours. The best chance to see more substantial precipitation will come after 2 PM with continuous precipitation thereafter.

Wind: Southerly winds shift out of the NE as front moves through the channel by 10 AM. Before noon, winds north of Morgan's Point will be 11 – 16 kts and winds south of Morgan's Point will be at 16 – 21 kts. From 9 AM – 9 PM, winds at all stations will drop to 6 – 11 kts. From 9 to midnight, winds will slightly increase to 9 – 14 kts at all stations.

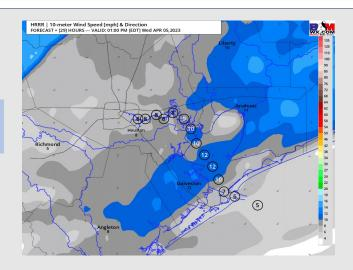
Temps: High temperatures will be in the mid to upper 70s F. Stations north of Morgan's Point may reach 80 F.

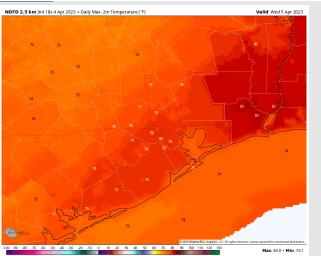
Visibility: Patchy fog is not currently favored, but also cannot be fully taken off the table out ahead of the front Wednesday AM. Winds will be a limiting factor.

Precip Forecast: 5 PM CT



Wind Speed 1 PM CT





High Temps Wednesday

Houston Pilots: Thu. 4/6/2023





Forecast Discussion

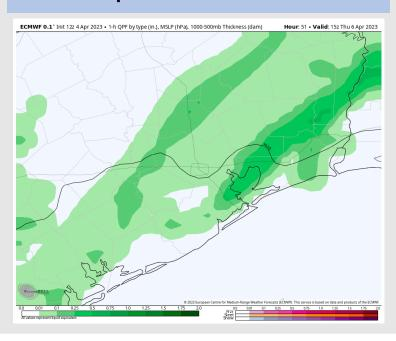
Precip: A stalled out front will continue to bring moderate to heavy rain throughout the day. Towards 4 – 5 PM rainfall could lighten up a bit as the front will drift to the north, but it is likely rain will not come to a complete stop. 1 – 2 inches of rain will be likely on Thursday and locally higher amounts of up to 3 inches cannot be ruled out.

Wind: Northerly winds during the early AM hours will slowly veer from the NE towards 7 AM. Winds north of Morgan's Point will stay within 10 -15 kts and south of Moran's Point will be 15 – 19 kts. Towards 8 PM winds will increase more south of 51/52 to 16 – 22 kts. Wind gusts of 23 – 28 kts will be possible south of Moran's Point after 4 PM.

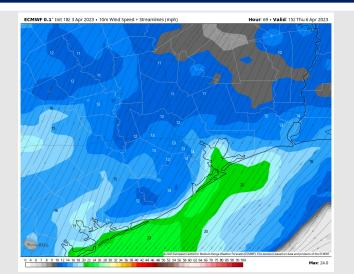
Temps: Much cooler for Thursday with temps in the upper 60s F to lower 70s F across all Stations.

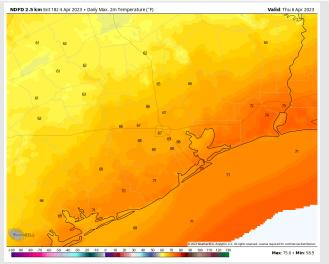
Visibility: Reduced visibilities will be possible via heavy rain to as low as 2 miles, but fog concerns will not be an issue.

Precip Forecast: 10 AM CT



Wind Speed 10 AM CT



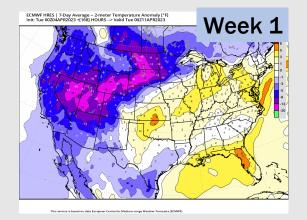


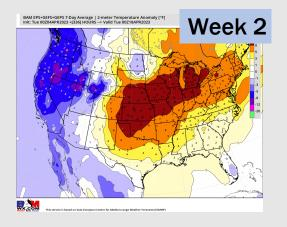
High Temps Thursday

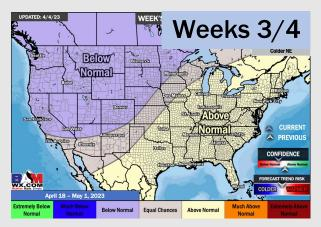
Houston Pilots: 4/4/23

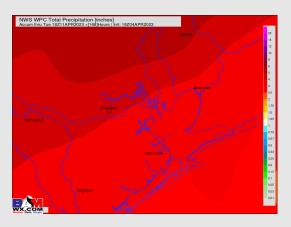


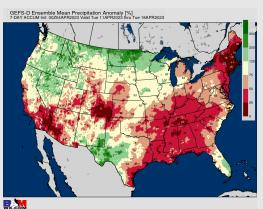


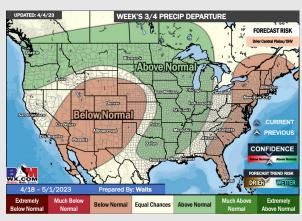












- Expecting the next few days to be rather active in terms of precip as 3-5" of rain will be possible. A stalledout front over the coast of Texas will be the culprit to heavy rain. The front looks to leave the area towards Saturday afternoon. Temperatures are expected to be near normal over the next seven days.
- Expecting below normal precipitation chances and slightly above normal temperatures extending into the week 2 timeframe.
- Anticipating above normal temperatures and slightly above normal chances for precipitation favored in the week ³/₄ timeframe.