Houston Pilots Forecast Package

Updated: 5:00 AM CT

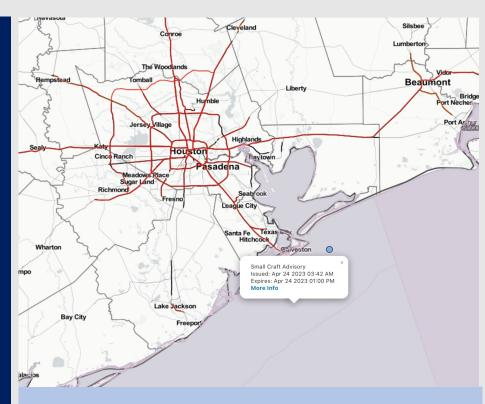
Monday, April 24, 2023





Weather Headlines

- Continued elevated winds at the boarding station will be possible the next few days (more on the daily slides below).
- While not an overly active period, there are a few precip shots to watch over the next few days.
- Threats for sea fog formation look very low with no strong signals over the next several days.



Radar/NWS Alerts: 5:00 AM CT



As always, please do not hesitate to reach out to us with any forecast questions via the chat option on the Weather Porthole or our on-call number, (317)-560-8122 press 1 for forecast questions.

Houston Pilots Extended Range Visibility Report





Thursday 4/27/23

Reduced visibility does not look to be a concern for Thursday.

Friday 4/28/23

Reduced visibility does not look to be a concern for Friday.

Forecast Confidence

Above Below Normal

Forecast Confidence

Above Below Normal Normal

Saturday 4/29/23

Reduced visibility does not look to be a concern for Saturday.

Chance for Reduced Visibility

Thursday AM Unlikely
Thursday PM Unlikely
Friday AM Unlikely

Saturday PM

Friday PM Unlikely

Saturday AM Unlikely

Unlikely

Above Below Normal Normal

Forecast Confidence

Houston Pilots Visibility Chart (miles)





Forecast Confidence



Below Normal

Time		Mon 4am										Mon 2pm	Mon 3pm		Mon 5pm	Mon 6pm					Mon 11pm	Tue 12am		Tue 2am	Tue 3am	Tue 4am	Tue 5am		Tue 7am	Tue 8am	Tue 9am	Tue 10am	Tue 11am	Tue 12pm	Tue 1pm	Tue 2pm
610 Bridge	10	10	10	10	10	10	10	10	10	10	10	10	10	10	10	10	10	10	10	10	10	10	10	10	10	10	10	10	10	10	10	10	10	10	10	10
Kinder 1	10	10	10	10	10	10	10	10	10	10	10	10	10	10	10	10	10	10	10	10	10	10	10	10	10	10	10	10	10	10	10	10	10	10	10	10
Greens Bayou	10	10	10	10	10	10	10	10	10	10	10	10	10	10	10	10	10	10	10	10	10	10	10	10	10	10	10	10	10	10	10	10	10	10	10	10
Shell Crude	10	10	10	10	10	10	10	10	10	10	10	10	10	10	10	10	10	10	10	10	10	10	10	10	10	10	10	10	10	10	10	10	10	10	10	10
Lynchburg Ferries	10	10	10	10	10	10	10	10	10	10	10	10	10	10	10	10	10	10	10	10	10	10	10	10	10	10	10	10	10	10	10	10	10	10	10	10
Exxon 3	10	10	10	10	10	10	10	10	10	10	10	10	10	10	10	10	10	10	10	10	10	10	10	10	10	10	10	10	10	10	10	10	10	10	10	10
Morgans Point	10	10	10	10	10	10	10	10	10	10	10	10	10	10	10	10	10	10	10	10	10	10	10	10	10	10	10	10	10	10	10	10	10	10	10	10
75/76	10	10	10	10	10	10	10	10	10	10	10	10	10	10	10	10	10	10	10	10	10	10	10	10	10	10	10	10	10	10	10	10	10	10	10	10
63/64	10	10	10	10	10	10	10	10	10	10	10	10	10	10	10	10	10	10	10	10	10	10	10	10	10	10	10	10	10	10	10	10	10	10	10	10
51/52	10	10	10	10	10	10	10	10	10	10	10	10	10	10	10	10	10	10	10	10	10	10	10	10	10	10	10	10	10	10	10	10	10	10	10	10
37/38	10	10	10	10	10	10	10	10	10	10	10	10	10	10	10	10	10	10	10	10	10	10	10	10	10	10	10	10	10	10	10	10	10	10	10	10
25/26	10	10	10	10	10	10	10	10	10	10	10	10	10	10	10	10	10	10	10	10	10	10	10	10	10	10	10	10	10	10	10	10	10	10	10	10
11/12	10	10	10	10	10	10	10	10	10	10	10	10	10	10	10	10	10	10	10	10	10	10	10	10	10	10	10	10	10	10	10	10	10	10	10	10
1 & 2 Bravo	10	10	10	10	10	10	10	10	10	10	10	10	10	10	10	10	10	10	10	10	10	10	10	10	10	10	10	10	10	10	10	10	10	10	10	10

NOTE: This is automated data that may/may not agree with the official BAM thinking that's found on the daily slides or special visibility report slides. This data should be used as a guide only

Houston Pilots Wind Chart







Sustained wind 13 Knots

Gusts 18 Knots

WS: 13

G:18

N

Time Knots	Mon 3am	Mon 4am	Mon 5am			Mon 8am			Mon 11am			Mon 2pm	Mon 3pm	Mon 4pm	Mon 5pm		Mon 7pm	Mon 8pm		Mon 10pm			Tue 1am	Tue 2am	Tue 3am	Tue 4am	Tue 5am	Tue 6am	Tue 7am	Tue 8am	Tue 9am	Tue 10am	Tue 11am	Tue 12pm	Tue 1pm	Tue 2pm
610 Bridge	8 20	8 19	8 19	7 18	7 17	7 20	7 16	7 15	6 13	7 11	8 11	8 10	7	7	7 9	9 11	9 11	7 10	6 9	6	6	6	6	6	6 9	7	7 10	6 10	6 9	6	7 9	8 12	9	10 13	10 13	11 13
-	NE 8	NE 8	NE 8	NE 7	NE 7	NE 7	NE 7	NE 7	ENE 6	ENE 7	ENE 8	E 8	E 7	E 7	E 7	E 9	E 8	E 7	E 6	E 6	E 6	E 6	E 6	E 6	ENE 6	E 7	E 7	ENE 6	ENE 6	ENE 6	E 7	E 8	ESE 10	ESE 10	ESE 10	SE 11
Kinder 1	19 NE	19 NE	19 NE	18 NE	17 NE	20 NE	16 NE	15 NE	13 ENE	12 ENE	11 ENE	10 E	9 E	9 E	9 E	11 E	11 E	10 E	9 E	9 E	9 E	9 E	9 E	9 E	10 ENE	11 E	10 E	10 ENE	9 ENE	10 ENE	9 E	12 E	12 ESE	12 ESE	13 ESE	13 SE
Greens Bayou	8 19 NE	8 19 NE	8 19 NE	6 17 NE	6 17 NE	7 20 NE	7 17 NE	7 14 NE	6 13 NE	7 12 ENE	8 11 ENE	8 10 E	7 9 E	7 9 E	7 9 E	9 11 E	8 11 E	7 10 E	6 9 E	6 9 E	6 10 E	6 9 E	6 9 E	6 10 E	7 10 E	7 11 E	7 11 E	7 10 ENE	6 10 ENE	7 10 E	7 10 E	8 12 E	10 12 ESE	10 12 ESE	11 13 ESE	11 13 SE
Shell Crude	8 19 NNE	8 19 NE	7 19 NE	6 16 NE	6 17 NNE	7 20 NE	7 17 NE	6 14 NE	6 13 NE	7 12 ENE	8 11 ENE	8 10 E	7 9	7 9 E	7 9 E	9 11 E	8 11	7 10 E	6 10 E	6 9	7 10	6 10	6 10	7 10	7 10 E	7 11 E	7 11 E	7 10 ENE	7 10 ENE	7 10	7 10 E	8 12 E	10 12 ESE	11 13 ESE	11 13 ESE	11 13 SE
Lynchburg Ferries	8 19 NNE	7 19 NE	6 18 NE	5 15 NE	5 17 NNE	6 20 NE	7 18 NE	6 14 NE	6 13 NE	7 13 ENE	8 12 ENE	8 10	7	7 9	7 9	9	8 11 ESE	7 10	7 10	7 10	7 10	7 10	7 10	7 10	7 10	8 11	7	7 10 ENE	7 10 ENE	7 10	7 10	9	10 12 ESE	11 12 ESE	11 13 SE	11 13 SE
Exxon 3	7 20 NNE	7 19	6 18	5 16	6 18	6 20	7 18	7 14	7 13	8 13	8 12	8 10	7 9	7	7	9	9	8 11	8 11	7	8 11	8	7	7 10	8	8 11	8 11	8 11	8 11	8 10	8	9	10 13	11 13	11 13	11 13
Morgans Point	9 21	9 19	9 20	NE 8 18	8 18	9 20	10 18	NE 8 14	8 13	9 14	9 13	9	8 10	8 10	8 10	11 13	11 13	10 13	10 12	9	9	9	9	9	9	10 12	10 13	10 12	10 12	9	10 12	11 13	11 14	12 14	SE 12 14	SE 12 14
75/76	NE 16 21	NE 16 21	17 21	16 20	15 19	15 20	14 18	NE 13 15	NE 12 14	13 15	11 13	10 11	10 11	10 11	10 11	13 15	14 16	14 16	14 15	12 14	13 14	12 14	12 13	12 13	12 14	13 14	14 15	14 15	13 15	13 14	13 14	13 15	14 15	14 15	SE 14 16	SE 14 16
63/64	NE 20 22	19 23	NE 20 24	19 23	NE 18 21	NE 17 20	NE 16 18	NE 15 16	NE 14 15	NE 13 15	11 12	9 10	9 10	9 10	E 10 11	E 14 16	15 16	E 15 16	E 15 16	E 14 15	E 14 15	13 14	13 14	13 14	13 15	13 15	14 16	15 16	14 15	E 14 15	14 15	14 15	15 16	15 16	15 17	SE 14 16
	NE 19	NE 19	NE 19	NE 18	NE 16 21	NE 17	NE 15	NE 14	NE 13	NE 12	ENE 10	ENE 8	NE 8	ENE 9	E 12	E 14	E 14	E 14	E 14	E 13	E 13	E 13	E 12	E 12	E 12	E 13	E 14	E 14	ESE 14	E 14	ESE 14	ESE 14	ESE 15	ESE 15	ESE 15	SE 14
51/52	22 NE 19	24 NE 19	25 NE 19	24 NE 18	NE 16	20 NE 16	18 NE 15	17 NE 14	16 NE 13	14 NE 12	12 ENE 10	10 ENE 9	8 ENE 8	10 E 11	12 E 14	15 E 14	16 E 14	16 E 14	15 E 13	15 E 13	14 E 13	14 E 13	13 E 12	13 E 12	14 E 12	14 E 12	15 E 13	15 ESE 13	15 ESE 13	15 ESE 13	15 ESE 14	15 ESE 14	16 ESE 14	17 ESE 15	16 ESE 15	16 ESE 15
37/38	22 NE	23 NE	24 NE	23 NE	20 NE	20 NE	18 NE	16 NE	15 NE	13 NE	11 ENE	10 ENE	9 ENE	12 E	15 E	15 E	15 E	15 E	15 E	14 E	14 E	14 E	13 E	13 E	13 E	14 E	15 ESE	15 ESE	15 ESE	14 ESE	15 ESE	16 ESE	16 ESE	17 ESE	16 ESE	16 ESE
25/26	17 22 NE	17 22 NE	18 23 NE	16 22 NE	15 19 NE	15 19 NE	14 17 NE	13 15 NE	12 14 NE	11 13 ENE	10 11 ENE	9 11 ENE	10 11 ENE	13 15 E	14 16 E	13 15 E	13 14 E	13 14 E	12 14 E	12 14 E	12 14 E	12 14 E	11 13 ESE	11 13 ESE	11 13 ESE	11 13 ESE	12 14 ESE	12 14 ESE	12 14 ESE	12 13 ESE	13 14 ESE	13 15 ESE	14 15 ESE	15 16 ESE	14 16 ESE	14 15 ESE
11/12	17 22 NE	17 22 NE	18 23 NE	16 21 NE	15 19 NE	15 19 NE	14 17 NE	13 15 NE	12 14 NE	11 13 ENE	11 12 ENE	11 13 ENE	11 13 ENE	13 15 ENE	14 16 E	13 15 E	12 14 E	13 15 E	12 14 E	13 15 E	12 14 E	12 14 E	12 13 E	12 14 ESE	11 13 ESE	11 13 ESE	12 14 ESE	12 14 ESE	13 14 ESE	12 14 ESE	13 14 ESE	13 15 ESE	13 15 ESE	14 15 ESE	14 15 ESE	13 15 ESE
1 & 2 Bravo	20 22 NE	21 22 NE	22 23 NE	20 22 NE	19 20 NE	18 19 NE	17 18 NE	16 16 NE	15 16 NE	15 15 ENE	15 16 ENE	14 14 ENE	14 14 ENE	15 15 ENE	15 15 ENE	15 16 E	15 16 E	15 17 E	15 16 E	16 17 E	15 16 E	14 16 E	14 15 E	14 15 ESE	14 15 ESE	14 15 ESE	14 15 ESE	15 16 ESE	15 16 ESE	15 16 ESE	15 16 ESE	16 17 ESE	15 16 ESE	15 17 ESE	15 16 ESE	14 15 ESE

NOTE: This is automated data that may/may not agree with the official BAM thinking that's found on the daily slides.

This data should be used as a guide only

Houston Pilots: Mon. 4/24/2023





Forecast Discussion

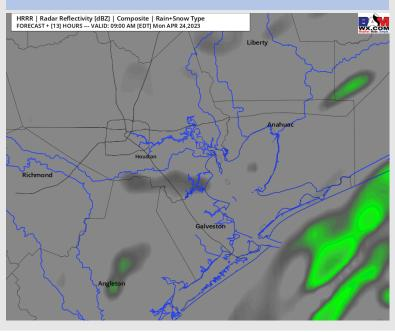
Precip: Anticipating ~20% chances for sporadic light showers through noon. After Noon, chances will taper off leaving dry conditions for the rest of the day. Total precip on the order of a few hundredths of an inch.

Wind: Sustained winds out of the NE today through 5 PM, then out of the E the rest of the day. Winds will be in the 5-10 kts range for stations N of Morgan's Point. Winds will be 18 - 23 kts for stations S of Morgan's Point until around 10 AM with some gusts at the boarding station 23-28+ knots possible. After 10 AM, winds will decrease to 13-18 kts for the rest of the day.

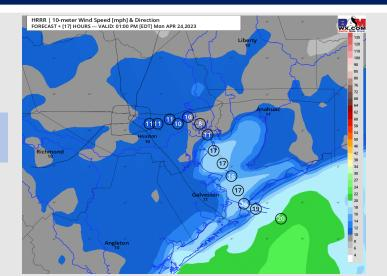
Temps: High temperatures today in the low 70s F across all stations.

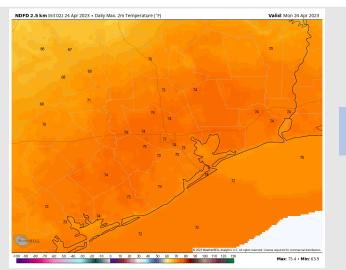
Visibility: Not anticipating any visibility concerns at this time.

Precip Image: 8 AM CT



Wind Speed: 12 PM CT





High Temps Today

Houston Pilots: Tue. 4/25/2023





Forecast Discussion

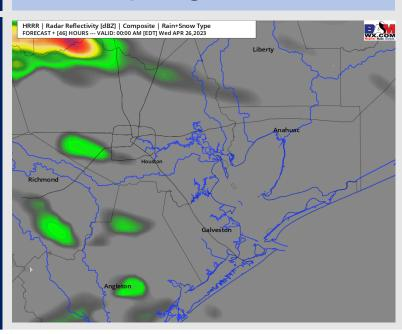
Precip: A 20% chance for precip exists through the mid-PM hours, but favoring primarily dry time across the area. Beyond 6 PM, chances rise a bit to 30% for an isolated shower/thunderstorm, but most of the evening hours are expected to be dry. Data has certainly trended drier for Tue.

Wind: Sustained winds out of the SE all day Tuesday with winds N. of Morgan's Point at 8 – 13 kts and winds south of Morgan's Point seeing 15 – 20 kts. Getting into the afternoon, winds will be 18 - 23 kts with 23-28 kts gusts possible, especially at near the Boarding Station.

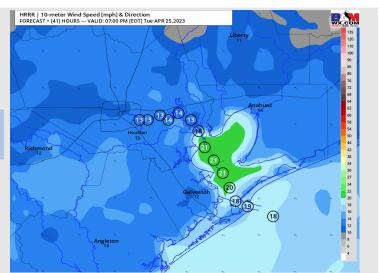
Temps: High temperatures Tuesday in the mid 70s F at the Boarding Station and in there upper 70s F for all other stations.

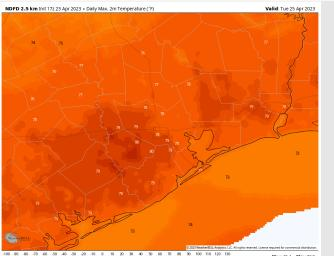
Visibility: No reduced visibility concerns expected at this time.

Precip Image: 11 PM CT



Wind Speed: 6 PM CT





High Temps Tuesday

Houston Pilots: Wed. 4/26/2023





Forecast Discussion

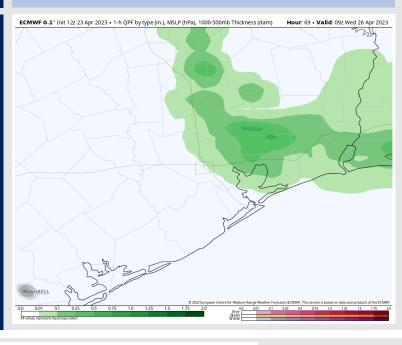
Precip: Anticipating scattered showers / storms Wednesday with the more widespread chances working in during the early AM.

Wind: Sustained winds generally out of the east Wednesday. Winds N of Morgan's Point at 3-8 kts while winds south of Morgan's Point between 13-18 kts. Gusts up to 23 kts will be possible throughout the afternoon.

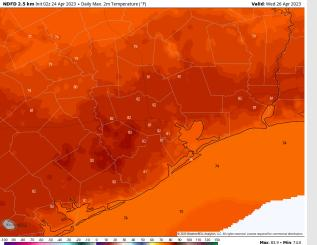
Temps: High temperatures in the mid 70s F at the Boarding Station with all other stations in the low 80s F.

Visibility: No visibility issues anticipated.

Precip Image: 4 AM CT



Wind Speed: 1 PM CT



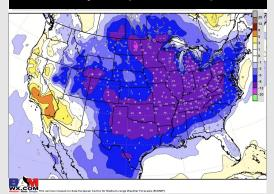
High Temps Wednesday

Houston Pilots: 4/24/23



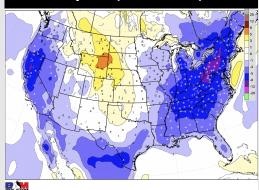


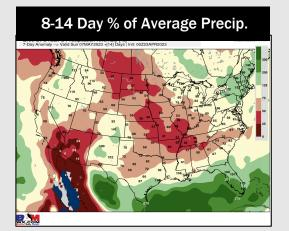
Next 7 Day Temperature Departure



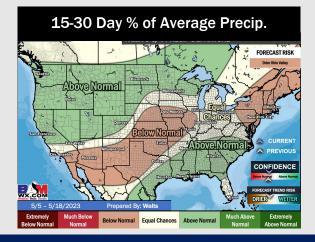
Next 7 Day Total Precipitation NVS VPC TOUR PRECIPITATION (Includes) Accum thru Mon 0020 MAY 2023 - (16) places (Inc. 0022 MAP 2023) Revision Accuments Accuments

8-14 Day Temperature Departure





15-30 Day Temperature Departure FORECAST RISK Warmer Ohio Valley LOUINE DESCRIPTION OF THE PREVIOUS CONFIDENCE TO You'r SO Year BAM 2022 45 41 46 66 Estremely Selow Machabore Below Normal Equal Chances Above Normal Much Above Selows Much Selow



- A few shots of precip coming this week, with the highest chances coming Tue PM/Wed AM, and then Thursday with a cold front. Temps will be below normal for SE TX.
- Expecting near to just above normal precipitation chances and below normal temperatures for the week 2 timeframe.
- Below normal temperatures and above normal chances for precipitation are favored in the week ¾ timeframe.