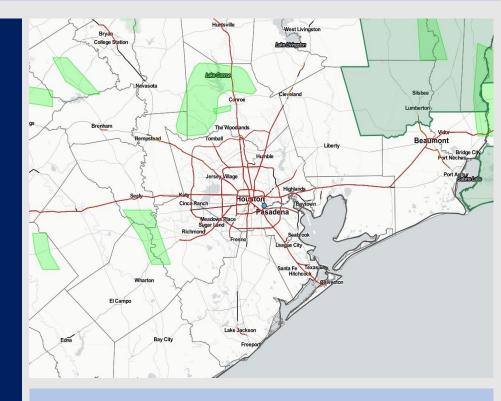
Houston Pilots Forecast Package

Updated: 4:45 AM CT Saturday, April 8, 2023

Forecaster: Jonathan Kipper

Weather Headlines

- Winds anticipated to gradually calm down throughout the day today.
- Moving forward, the pattern gradually dries out the deeper into the weekend we go. Eyeing the middle of next week for more rain chances.
- Fog threats look rather limited moving forward over the next several days.



Houston Pil

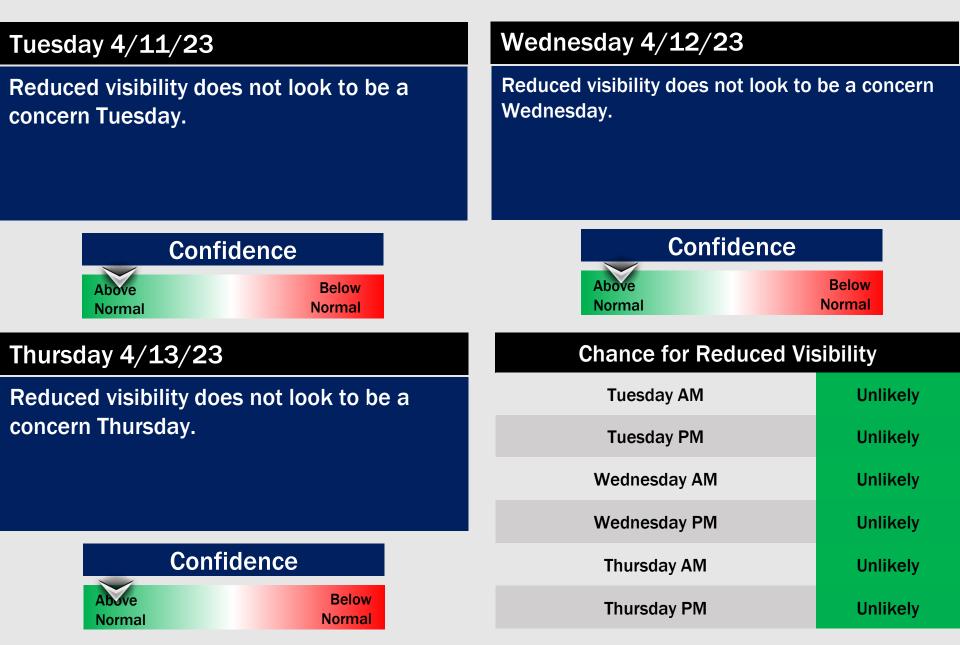
Radar/NWS Alerts: 4:45 AM CT



As always, please do not hesitate to reach out to us with any forecast questions via the chat option on the Weather Porthole or our on-call number, (317)-560-8122 press 1 for forecast questions.

Houston Pilots Extended Range Visibility Report





Houston Pilots Visibility Report





	Sat 3am	Sat 4am	Sat 5am	Sat 6am	Sat 7am	Sat 8am	Sat 9am	Sat 10am	Sat 11am	Sat 12pm	Sat 1pm	Sat 2pm	Sat 3pm	Sat 4pm	Sat 5pm	Sat 6pm	Sat 7pm	Sat 8pm	Sat 9pm	Sat 10pm	Sat 11pm	Sun 12am	Sun 1am	Sun 2am	Sun 3am	Sun 4am	Sun 5am	Sun 6am	Sun 7am	Sun 8am	Sun 9am	Sun 10am	Sun 11am	Sun 12pm	Sun 1pm	Sun 2pm
610 Bridge	7	6	7	10	10	6	6	6	6	7	6	10	10	10	10	10	10	10	10	10	10	10	10	10	10	10	10	10	10	9	10	10	10	10	10	10
Kinder 1	7	6	7	10	10	6	6	6	6	7	6	10	10	10	10	10	10	10	10	10	10	10	10	10	10	10	10	10	10	9	10	10	10	10	10	10
Greens Bayou	7	6	7	10	10	6	6	6	6	7	6	9	10	10	10	10	10	10	10	10	10	10	10	10	10	10	10	10	10	8	10	10	10	10	10	10
Shell Crude	7	6	7	10	10	6	6	6	6	7	6	10	10	10	10	10	10	10	10	10	10	10	10	10	10	10	10	10	10	8	10	10	10	10	10	10
Lynchburg Ferries	7	6	7	10	10	6	6	6	6	7	6	9	10	10	10	10	10	10	10	10	10	10	10	10	10	10	10	10	10	8	10	10	10	10	10	10
Exxon 3	7	6	7	10	10	6	6	6	6	7	6	9	10	10	10	10	10	10	10	10	10	10	10	10	10	10	10	10	10	9	10	10	10	10	10	10
Morgans Point	7	6	7	10	10	6	6	6	6	7	6	10	10	10	10	10	10	10	10	10	10	10	9	10	9	9	10	10	10	9	10	10	10	10	10	10
75/76	7	6	7	10	10	6	6	6	6	7	6	10	10	10	10	10	10	10	10	10	10	10	9	9	9	9	10	10	10	9	10	10	10	10	10	10
63/64	6	6	7	10	10	6	6	6	6	7	6	8	10	10	10	10	10	10	10	10	10	10	9	9	9	9	10	10	10	9	10	10	10	10	10	10
51/52	6	6	6	9	9	6	5	6	6	7	6	8	10	10	10	10	10	10	10	10	10	,	9	9	9	9	9	9	9	9	10	10	10	10	10	10
37/38	4	4	4	6	6	4	4	4	6	6	6	6	9	10	10	10	10	10	10	10	10	10	9	9	9	9	9	9	9	10	10	10	10	10	10	10
25/26	4	4	4	4	6	4	4	4	5	6	6	6	7	10	10	10	10	10	10	10	10	10	9	9	9	9	10	9	9	10	10	10	10	10	10	10
11/12	3	3	3	4	4	4	4	4	5	6	6	6	7	9	10	10	10	10	10	10	10	10	9	9	9	9	10	9	9	10	10	10	10	10	10	10
1 & 2 Bravo	3	4	3	4	5	4	4	4	4	4	5	5	6	8	10	10	10	10	10	10	10	10	10	9	9	9	10	9	10	10	10	10	10	10	10	10

Houston Pilots Wind Report





Time Knots	Sat 3am	Sat 4am	Sat 5am	Sat 6am	Sat 7am	Sat 8am	Sat 9am	Sat 10am	Sat 11am	Sat 12pm	Sat 1pm	Sat 2pm	Sat 3pm	Sat 4pm	Sat 5pm	Sat 6pm	Sat 7pm	Sat 8pm	Sat 9pm	Sat 10pm	Sat 11pm	Sun 12am	Sun 1am	Sun 2am	Sun 3am	Sun 4am	Sun 5am	Sun 6am	Sun 7am	Sun 8am	Sun 9am	Sun 10am	Sun 11am	Sun 12pm	Sun 1pm	Sun 2pm
610 Bridge	6 11	6 12	5 11	4	3 7	5 10	5 11	5 10	6 12	7 12	7 11	6 10	6 10	6 10	6 10	7 8	6 8	57	5	5 7	5	5 7	5 7	5 7	5 8	5 8	5 8	5 8	5 8	5 8	5 7	6 8	6 8	7 8	6 8	6 8
Kinder 1	W 6	N 6 13	NE 5 11	N 4	NNE 3	N 5 10	N 5 10	N 5	N 6	N 7 12	N 7	WSW 6 10	ENE 6	N 6 10	NNE 6	N 7	NNE 6	NNE 5	NNE 5	NNE 5	NNE 5	NNE 5	NNE 5	NE 5	NE 5	NE 5	NE 5	NE 5	NE 5	NE 5	NE 5	NE 6	NE 6	NE 7	NE 6	NE 7
KINGET	5 6	N 6	ţ	N 4	NNE	N 5	NNW	N 5	N 6	N 7	Ņ	WSW 7	SE 6	N	N 6	N 7	NNE 6	NNE 5	NNE 5	NNE 5	NNE 5	NNE 5	NNE 5	NE 5	NE 5	NE 6	NE 5	NE 5	NE 5	NE 5	NE 5	NE 6	NE 7	NE 7	NE 7	NE 7
Greens Bayou	12 NE	12 NNE	11 SSE	8 N	7 NNE	10 N	11 SSE	10 N	12 N	12 N	11 N	10 SW	10 SE	10 N	11 N	8 N	7 N	7 NNE	7 NNE	7 NNE	8 NNE	8 NNE	8 NE	8 NE	8 NE	9 NE	8 NE	8 NE	8 NE	8 NE	7 NE	8 NE	8 NE	8 NE	8 NE	8 NE
Shell Crude	6 12 N	7 13 5	11 ENE	8 NNE	3 8 NNE	5 10 N	6 11 ESE	9 10 N	12 N	12 N	11 N	10 WNW	6 10 WSW	10 N	11 N	8 N	8	7 N	7 NNE	7 NNE	7	7 NNE	8 NE	7	8 NE	9 NE	8 NE	8 NE	8 NE	5 8 NE	7 NE	8 NE	8 NE	8 NE	8 NE	8 NE
Lynchburg Ferries	6 13	7 13	5 11	4 9	4	6	6 11	6 10	7 12	7 12	7 11	7 10	6 10	7 10	6 11	7 9	6	5 8	5 8	5 7	5 8	5 8	5 8	5 8	5 8	6 9	8	5	6 8	6	6 8	6 8	7 8	7 8	7 8	7 8
Exxon 3	N 6 13	SSW 7 13	NNE 5 11	N 4	4 8	N 6 11	N 6 11	N 6 10	N 7 12	N 8 12	N 8 12	NNW 7 11	SSW 7 10	N 7 10	N 7 11	NNE 7	NE 6	6 8	N 6 8	NNE 5 7	NNE 5	NE 5 7	NE 5	NE 5 8	6 8	6 9	6 8	6 8	6 9	6 8	NE 6 8	NE 7	NE 7 8	NE 7	NE 7	NE 7 9
	NNE 7	N 8	NE 7	NNE 6	ţ	NNW 6	Ŋ 7	N 7	N 8	N 9	N 8	N 8	NNW 8	NE 8	ESE 8	ENE 8	SE 7	ESE 7	NNE 7	NNE 6	NNE 6	NE 6	NE 6	NE 6	NE 7	NE 8	NE 8	NE 8	NE 8	NE 8	NE 8	NE 8	NE 8	NE 8	NE 7	NE 8
Morgans Point	12 NNE 10	14 WNW 12	12 E 10	9 NE	9 WSW	10 NNW	11 N	11 N	12 NNW 11	13 N 11	12 N	11 N 10	10 N	11 SW 10	11 SE 10	9 NE	9 E	8 ENE	8 NNE	8 NNE	8 NNE	8 NE	8 NE	8 NE	9 NE	10 NE	10 NE	9 NE 11	10 NE 11	9 NE 11	9 NE	9 NE	9 NE	9 NE	9 NE	10 NE
75/76	12 N	14 E	12 NNE	10 NNE	10 N	10 N	11 ENE	12 N	13 NNW	13 N	13 N	12 N	11 N	11 N	12 ENE	10 NNE	10 NNE	9 NNE	9 NNE	9 NNE	9 NNE	9 NE	9 NE	9 NE	10 NE	11 NE	12 NE	12 NE	12 NE	12 NE	11 NE	11 NE	11 NE	10 NE	11 NE	11 NE
63/64	12 13	14 14	12 13	10 11	11 11	10 10	11 12	12 12	13 13	12 13	11 13	11 12	11 12	11 12	11 12	9 10	9 10	9 9	9 9	8	8 9	8	8 9	9 10	10 11	11 12	12 13	12 13	12 13	12 13	12 12	10 11	10 11	9 11	8 11	9 12
51/52	N 14 15	N 14 15	N 12 13	N 11 11	11 11	10 10	12 13	N 12 13	13 14	N 13 14	12 13	N 11 13	N 11 12	11 12	ENE 11 13	9 10	8 9	8 9	8 9	8 9	8 9	8 8	8 9	9 9	9 10	ENE 10 11	ENE 11 12	ENE 11 12	ENE 12 13	NE 12 13	NE 11 12	NE 10 11	10 11	9 10	8 10	9 11
	NNE 15	N 14	N 13	N 11	SSW 11	ESE 10	SSE 13	W 13	N 13	NNW 13	N 13	N 11	N 11	N	E 12	NNE 8	NNE 8	NNE 7	NNE 7	NNE 7	NE 8	NE 7	NE 7	NE 8	NE 9	ENE 10	ENE 10	ENE 11	ENE 11	NE 11	NE 11	NE 10	NE 10	NE 9	NE 9	NE 10
37/38	16 NNE 14	15 N 13	14 N 12	11 N 10	11 E 10	10 NE 10	13 SSE 12	13 SSE 12	14 N 13	14 NNW 12	13 N 12	13 N 11	12 N 11	12 N 11	13 SE 11	9 N 8	9 NNE 7	8 NNE 6	8 NNE 7	8 NNE 6	9 NE 7	8 NE 7	8 NE 7	9 NE 8	10 NE 8	11 NE 9	11 NE 9	12 NE 10	12 NE 10	12 NE 10	12 NE 10	11 NE 10	11 NE 10	10 NE 10	10 NE 9	11 NE 10
25/26	16 NNE 13	15 N	14 NNE	11 NNE	11 NNE	11 NNE	13 NE	13 E	14 N	13 NNW	13 N	12 N	12 N	12 N	13 W	9 NNE	8 NNE	7 NNE	8 NE	7 NNE	8 NE	8 NE	8 NE	8 NE	9 NE	10 NE	10 NE	11 NE	11 NE	11 NE	11 NE	11 NE	11 NE	10 NE	10 NE	11 NE
11/12	13 17 NNE	13 16	11 13	9 11	9 11	10 11	11 13	11 12	12 14	11 13	11 13	10 12	10 12	10 12	10 12	8	8	6 7	8	7 7	8	8	8	9	9	9	10 11	10 11	11 12	10	11 12	10 11	10 11	10 10	9 10	10 11 NE
1 & 2 Bravo	17 18	N 15 16	N 14 14	NNE 11 12	11 11	NNE 12 12	N 13 13	12 13	N 13 13	NNW 11 12	12 12	N 10 12	11 12	11 12	11 12	NNE 8 8	NNE 8 8	8 8	7 8	7 8	NE 8 9 NE	9 10 NE	9 10 NE	NE 10 10 NE	NE 10 11	10 12	NE 12 13 NE	NE 13 14	NE 13 14 NE	NE 13 14	NE 13 14	12 13	11 12	11 12	10 11	10 11 NE
	Idide	NNE	M	N	N		N	N	N	N	N	N	N	N	N	MINE	NE	NNE	NNE	NINE	INC	INE	NE	NE	NE	INE	NE	NE	INE	INE	NE	NE	INE	NE	NE	NE

Houston Pilots: Sat. 4/8/2023



Forecast Discussion

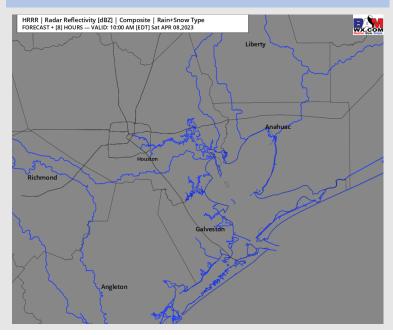
Precip: Anticipating dry conditions throughout the day today outside of some slight mist chances north of Morgan's Point until 9 AM.

Wind: Winds will be out of the N/NE throughout the entire day today. Winds north of Morgan's Point will start out at 6 - 11 kts and south of Morgan's Point at 15-20 kts (gusts 20-25 kts at boarding station will be possible). After 2 PM, winds south of Morgan's Point are closer to 9-14 kts sustained.

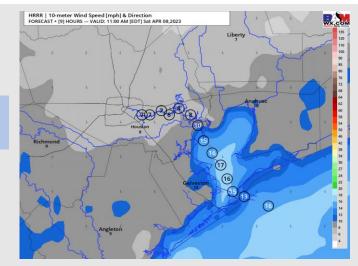
Temps: High temperatures today will be in the low/mid 70s F throughout the day at all stations.

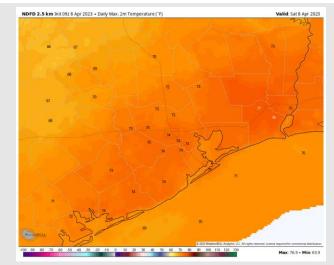
Visibility: Some scattered mist chances through 9 AM will be possible north of Morgan's Point, however anticipating visibility to remain above 5 miles.

Precip Forecast: 9 AM CT









High Temps Today

Houston Pilots: Sun. 4/9/2023



Forecast Discussion

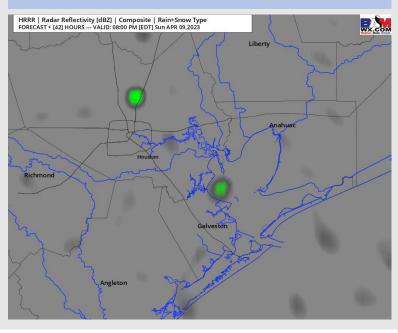
Precip: Favoring dry conditions throughout the day Sunday until around 5 PM. After 5 PM a 10% chance of an isolated shower will be possible until the end of the day Sunday.

Wind: Sustained winds out of the NNE Sunday throughout the day Sunday. Favoring winds of 4-8 kts for stations N of Morgan's Point, favoring winds of 6-13 kts for stations S of Morgan's Point.

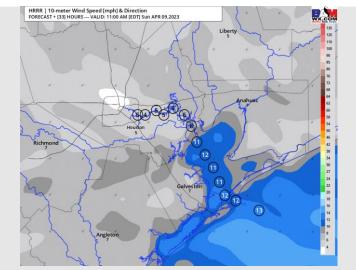
Temps: Favoring high temperatures in the low to mid 70s F for all stations Sunday.

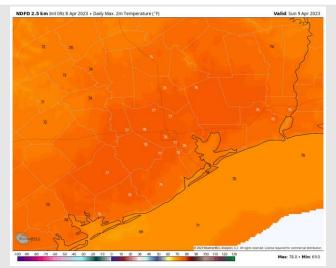
Visibility: Not anticipating any fog concerns for Sunday at this time.

Precip Forecast: 7 PM CT









High Temps Sunday

Houston Pilots: Mon. 4/10/2023



Forecast Discussion

Wind Speed

6 PM CT

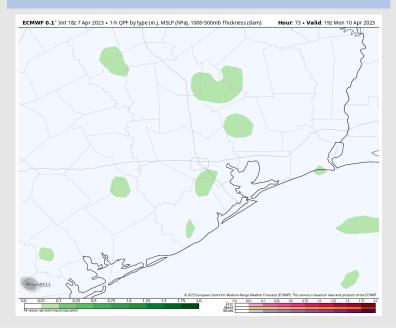
Precip: Isolated shower chances (10%) between 10 AM – 6 PM.

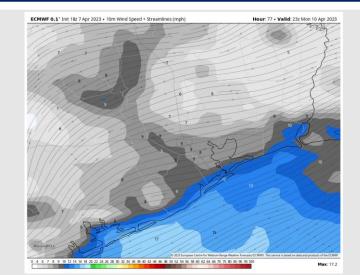
Wind: Sustained winds from the E/NE throughout the entire day on Monday. Winds north of Morgan's Point at 3 – 8 kts and south of Morgan's Point at 8 – 13 kts throughout the day.

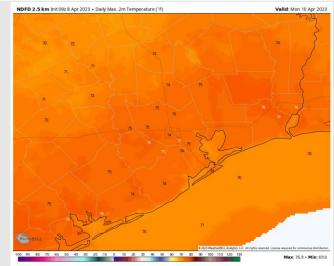
Temps: High temperatures on Monday in the low/mid 70s F at all stations.

Visibility: Not anticipating visibility issues at this time.

Precip Forecast: 2 PM CT



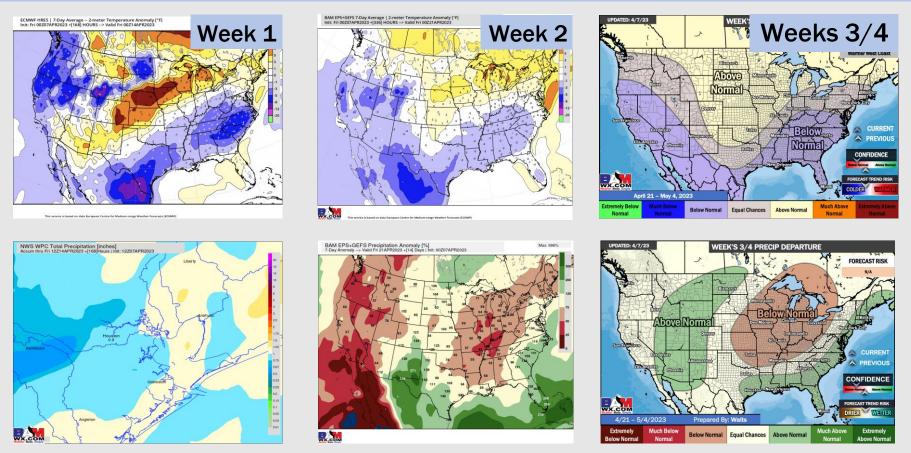




High Temps Monday

Houston Pilots: 4/8/2023





- Expecting a general drying pattern into the weekend with only minor chances for Sat. Eyeing early to mid next week for increased rain chances once again. Temps will be below average for SE TX.
- Expecting near normal precipitation chances and below normal temperatures extending into the week
 2 timeframe.
- Below normal temperatures and above normal chances for precipitation favored in the week ³/₄ timeframe.