Houston Pilots Forecast Package

Updated: 1:00 PM CT

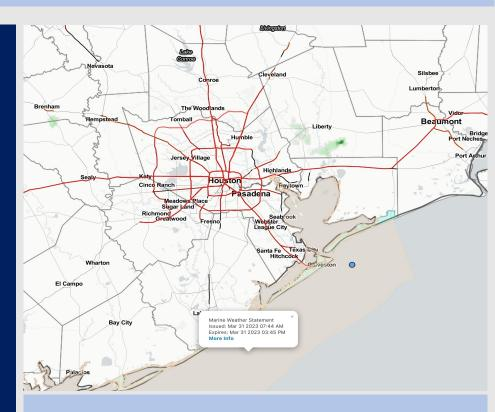
Friday, March 31, 2023

Forecaster: Alyssa McClung



Weather Headlines

- Please see slide below for reduced visibility risks tomorrow AM. Low end risks for reduced visibility down to a few miles will be possible the next few mornings. Warming waters & air temps very close to those water temps make for a tricky forecast if fog can actually develop.
- Some elevated winds will be possible over the next couple days with wind gusts *generally* in the 20-25 kt range (more info in following slides). Anticipating winds to calm down after tonight.
- Overall, several minor chances for precipitation over the next few days with rainfall amounts generally light. Favoring periods of dryness to outweigh periods of sprinkles/showers



Radar/NWS Alerts: 1:00 PM CT



As always, please do not hesitate to reach out to us with any forecast questions via the chat option on the Weather Porthole or our on-call number, (317)-560-8122 press 1 for forecast questions.

Houston Pilots Visibility Report

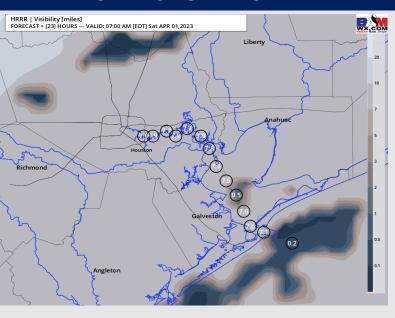


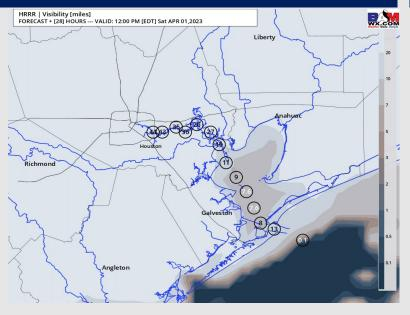



6 AM CT SAT VISIBILITY

11 AM CT SAT VISIBILITY

Confidence







- TIMEFRAME THREAT
 DISCUSSED

 CURRENT 12 PM SAT Low Med
- Risk for a low cloud deck reducing visibility to 2 4 miles will continue through the afternoon and evening today. Warmer water temperatures next to warmer air temps will make it difficult for dense fog to form.
- Confidence is low, but latest model guidance suggesting a low end risk for patchy fog / a low cloud deck tomorrow morning that will sit within the Gulf, posing a risk for slightly reduced visibility down to 3 miles or less at the Boarding Station.
- A weak boundary is expected to work through just before midnight Saturday, causing the front to stall out in the Gulf, keeping this 3 mile or less fog risk at the Boarding Station present into the afternoon Saturday. Greatest risk will be from 6 AM 12 PM.

Houston Pilots Extended Range Visibility Report





Unlikely

Low End Risk

Unlikely

Monday 4/3/23

A low end risk for patchy fog Monday AM.

This is not fully favored at the moment, but something to watch trends moving forward.

Tuesday 4/4/23

Similar to Monday, a pretty low end threat of patchy fog is possible Tuesday AM. Data has been trending weaker with this signal.



Wednesday 4/5/23

Winds out of the SW Wednesday morning, could lead to low end patchy fog risk. A passing front Wednesday evening will make fog diminish fog concerns Wednesday night.

Above Normal Below Normal



Monday AM Monday PM Tuesday AM Chance for Reduced Visibility Low End Risk Low End Risk

Tuesday PM

Wednesday AM

Wednesday PM

Houston Pilots Visibility Report





Confidence

Above Normal



Time	Fri 12pm	Fri 1pm	Fri 2pm	Fri 3pm	Fri 4pm	Fri 5pm	Fri 6pm	Fri 7pm	Fri 8pm	Fri 9pm	Fri 10pm	Fri 11pm	Sat 12am	Sat 1am	Sat 2am	Sat 3am	Sat 4am	Sat 5am	Sat 6am	Sat 7am	Sat 8am	Sat 9am	Sat 10am	Sat 11am	Sat 12pm	Sat 1pm	Sat 2pm	Sat 3pm	Sat 4pm	Sat 5pm	Sat 6pm	Sat 7pm	Sat 8pm	Sat 9pm	Sat 10pm	Sat 11pm
610 Bridge	9	9	10	10	10	9	9	9	9	9	8	7	7	6	5	4	3	2	2	2	2	4	8	9	10	10	10	10	10	10	10	10	10	10	10	10
Kinder 1	9	9	10	10	10	9	9	9	9	9	8	7	7	6	5	4	3	2	3	2	2	4	8	10	10	10	10	10	10	10	10	10	10	10	10	10
Greens Bayou	10	10	10	10	10	10	10	9	9	9	8	7	7	6	5	4	3	3	3	3	2	4	9	10	10	10	10	10	10	10	10	10	10	10	10	10
Shell Crude	10	10	10	10	10	10	10	10	10	9	9	8	7	6	5	4	4	3	3	3	2	4	9	10	10	10	10	10	10	10	10	10	10	10	10	10
Lynchburg Ferries	10	10	10	10	10	10	10	10	10	10	9	8	7	6	5	4	4	3	3	3	2	4	9	10	10	10	10	10	10	10	10	10	10	10	10	10
Exxon 3	10	10	10	10	10	10	10	10	10	10	9	8	7	6	5	4	4	3	3	3	3	5	10	10	10	10	10	10	10	10	10	10	10	10	10	10
Morgans Point	10	10	10	10	10	10	10	10	9	9	8	7	7	6	5	4	4	4	4	4	4	6	10	10	10	10	10	10	10	10	10	10	10	10	10	10
75/76	9	10	10	10	9	9	9	9	9	9	8	7	7	6	5	4	5	5	5	5	5	7	10	10	10	10	10	10	10	10	10	10	10	10	10	10
63/64	9	10	9	9	9	9	9	9	9	8	7	7	6	6	5	4	6	6	6	6	6	7	10	10	10	10	10	10	10	10	10	10	10	10	10	10
51/52	9	9	9	9	9	9	8	8	8	7	7	6	6	5	4	4	6	6	6	6	6	7	10	10	10	10	10	10	10	10	10	10	10	10	10	10
37/38	8	9	8	8	8	8	8	7	7	7	6	6	5	5	4	4	6	6	6	6	5	6	9	10	10	10	10	10	10	10	10	10	10	10	9	9
25/26	7	8	8	8	7	7	7	7	7	6	6	6	5	5	4	4	6	5	5	5	4	5	7	9	10	10	10	10	10	10	10	10	10	9	8	8
11/12	7	8	7	7	7	6	7	6	6	6	6	5	5	4	4	4	7	4	4	4	4	5	7	7	9	10	10	10	10	10	10	10	9	8	8	8
1 & 2 Bravo	6	7	6	6	6	6	6	6	6	6	6	5	5	4	4	4	7	4	4	4	3	4	5	5	6	6	7	9	9	9	9	8	8	8	8	8

Houston Pilots Wind Report







Sustained wind 13 Knots

Gusts 18 Knots

Wind from the N

Example

WS: 13

G:18

N

Time	Fri	Fri	Fri	Fri	Fri	Fri	Fri	Fri	Fri	Fri	Fri	Fri	Sat	Sat	Sat	Sat	Sat	Sat	Sat	Sat	Sat	Sat	Sat	Sat	Sat	Sat	Sat	Sat	Sat	Sat	Sat	Sat	Sat	Sat	Sat	Sat
Knots	12pm	1pm	2pm	3pm	4pm	5pm	6pm	7pm	8pm	9pm	10pm	11pm	12am	1am	2am	3am	4am	5am	6am	7am	8am	9am	10am	11am	12pm	1pm	2pm	3pm	4pm	5pm	6pm	7pm	8pm	9pm '	10pm 1	11pm
610 Bridge	13	13	15	15	14	12	11	10	8	7	7	8	6	6	3	5	4	3	3	3	3	3	4	5	6	6	6	6	6	6	7	6	5	4	3	3
	24	23	24	24	22	19	18	18	19	18	18	20	18	13	10	7	6	5	4	4	4	5	7	8	8	8	8	9	9	8	9	9	8	6	5	5
	SSW	SSW	SSW	SSW	SSW	SW	SSW	SSW	SSW	S	SSW	S	SSW	WNW	W	WSW	W	WNW	NW	NW	NNW	NW	WNW	N	NNE	NNE	NNE	NNE	NE	NE	NE	NE	ENE	E	E	E
Kinder 1	13	13	15	15	14	13	11	10	8	7	7	8	6	6	3	5	4	3	3	3	3	3	4	5	6	6	6	6	6	6	7	6	5	4	3	3
	23	23	24	24	22	19	18	18	19	18	18	20	18	13	10	7	7	5	4	4	4	5	7	8	8	8	8	9	8	8	9	9	8	6	5	5
	SSW	SSW	SSW	SSW	SSW	SW	SSW	SSW	SSW	S	SSW	S	SSW	WNW	W	WSW	W	WNW	NW	NW	NNW	N	NNW	N	NNE	NNE	NNE	NNE	NNE	NE	NE	NE	ENE	E	E	E
Greens Bayou	12 23 S	12 22 SSW	14 24 SSW	14 23 SSW	14 22 SSW	13 20 SW	11 18 SSW	10 19 SSW	8 20 SSW	6 18 S	7 18 S	8 20 S	5 18 SSW	6 13 WNW	3 10 W	5 7 W	4 7 W	3 5 WNW	3 4 NW	3 4 NW	3 4 NNW	3 5 N	4 6 N	5 7 N	6 8 NNE	6 8 NNE	6 8 NNE	6 9 NNE	6 8 NNE	6 8 NE	7 8 NE	6 8 NE	5 7 ENE	4 6 ENE	3 5 E	3 5 ENE
Shell Crude	13	12	15	14	14	13	11	10	8	6	6	7	6	6	3	5	4	3	3	3	3	3	4	5	6	6	6	7	7	6	7	6	5	4	3	3
	23	22	24	23	22	20	18	19	19	17	18	20	18	13	10	8	7	5	5	5	4	5	7	7	8	8	8	9	9	8	8	8	7	6	5	5
	S	SSW	SSW	S	S	S	SSW	WNW	W	W	W	WNW	NW	NW	NNW	N	N	N	NNE	NNE	NNE	NNE	NNE	NE	NE	NE	ENE	E	E	E						
Lynchburg Ferries	13 24 S	12 22 SSW	14 24 SSW	14 23 SSW	14 22 SSW	13 20 SSW	12 19 SSW	10 19 SSW	8 19 S	6 17 S	7 18 S	7 20 S	5 18 SSW	6 13 WNW	2 9 W	5 7 W	4 6 W	4 5 WNW	3 5 NW	3 5 NW	3 4 NNW	3 5 N	4 6 N	5 7 ENE	6 8 NNE	6 8 NNE	6 8 NNE	7 9 NNE	7 9 NNE	6 9 NNE	7 8 NNE	6 8 NE	5 7 ENE	4 6 E	3 5 ENE	4 6 E
Exxon 3	12	13	14	14	14	13	11	10	8	7	7	8	7	5	1	5	4	4	3	4	3	4	4	5	6	6	6	7	7	6	7	6	5	5	4	4
	25	23	24	22	22	20	19	19	19	17	18	19	19	13	8	7	6	6	5	5	5	5	6	7	8	8	8	9	8	9	9	9	7	6	5	6
	S	S	SSW	SSW	SSW	SSW	SSW	SSW	S	S	S	S	SSW	WNW	W	WSW	W	WNW	NW	NW	NNW	NNW	NNW	SE	NNE	NNE	NNE	NNE	NNE	NNE	NE	E	E	E	E	E
Morgans Point	11 25 S	13 25 S	15 25 S	14 23 S	13 21 SSW	12 20 SSW	12 19 S	11 20 S	9 19 S	8 18 S	7 17 S	8 18 S	8 19 S	5 14 SW	2 9 WNW	5 7 WSW	5 6 W	4 6 WNW	4 5 WNW	4 6 NW	4 5 NNW	4 5 NNW	5 6 NNW	5 7 ENE	5 8 NNE	6 8 NNE	6 8 NE	7 9 NE	7 9 NE	7 9 NE	7 9 ENE	7 9 ESE	6 8 ESE	6 7 ESE	4 6 E	5 7 E
75/76	11	12	15	14	13	13	12	13	11	10	8	8	9	5	4	5	5	5	5	5	5	5	5	5	5	5	6	6	7	8	9	9	8	7	5	5
	26	26	26	24	21	20	19	20	20	18	16	18	18	13	9	7	6	6	6	6	5	6	6	7	8	8	9	9	10	10	10	10	9	8	6	7
	S	S	S	S	S	S	S	S	S	S	S	S	S	SSW	NW	WSW	WSW	WNW	NW	NW	NW	NNW	NNW	ENE	NNE	ENE	E	E	ESE	E	ESE	ESE	SE	ESE	E	ENE
63/64	11	13	15	15	13	13	13	13	11	10	8	9	9	5	7	5	4	4	5	5	5	5	4	5	4	5	5	6	7	8	9	9	8	7	6	5
	27	27	27	25	22	20	20	20	19	17	15	17	17	12	10	6	6	5	5	6	6	5	5	6	7	8	8	9	9	10	10	10	9	8	7	7
	S	S	S	S	S	S	S	S	S	S	S	S	S	SW	NW	WSW	WSW	W	WNW	NW	NW	NNW	NNW	SSE	E	E	ESE	E	ESE	ESE	SE	SE	SE	SE	E	ENE
51/52	9	13	14	14	13	13	13	13	12	10	9	9	10	8	9	4	4	4	4	4	5	5	4	5	4	5	5	6	7	8	8	9	8	7	6	5
	27	28	28	26	23	21	21	20	18	16	16	17	17	15	12	6	6	6	5	5	5	6	5	6	6	7	8	8	9	9	9	10	9	8	7	6
	S	SSW	SSW	SSW	S	S	S	S	S	S	S	S	SSW	SSW	NW	WSW	WSW	W	WNW	NW	NW	NNW	NNW	SSW	SSW	SSE	SSE	ESE	SE	SE	SE	SE	SE	SE	ESE	E
37/38	10	13	14	13	13	12	13	12	11	11	9	9	10	11	10	4	4	4	3	4	4	5	5	5	5	5	5	6	7	7	8	8	7	6	5	5
	28	29	28	26	23	21	20	20	16	16	16	17	17	18	12	6	6	6	5	5	5	6	6	6	7	7	8	8	8	9	9	9	8	7	6	7
	SSW	SSW	SSW	SSW	SSW	SSW	SSW	S	S	S	S	S	SSW	SSW	NW	WSW	WSW	W	WNW	NW	NW	NNW	NNW	S	WSW	SW	S	SE	ESE	E						
25/26	13	15	13	14	13	12	12	11	10	10	9	9	10	10	8	4	4	4	3	4	4	5	5	5	5	6	6	6	6	7	7	7	6	6	5	5
	29	30	28	26	24	21	19	18	14	15	16	16	17	17	13	6	6	6	5	5	5	6	6	6	7	7	7	7	8	8	8	8	7	7	6	7
	S	SSW	S	S	S	SSW	SSW	SSW	W	WSW	WSW	WSW	W	NW	NW	NNW	NNW	S	S	SSW	S	ESE	SE	SE	SE	SE	SE	SE	ESE	ESE						
11/12	14	15	13	13	12	10	10	9	8	10	9	10	10	10	7	4	4	4	4	4	4	5	5	5	5	6	5	6	6	7	7	7	6	6	5	5
	28	29	27	27	24	20	18	15	13	15	15	16	17	17	14	6	6	6	5	6	6	6	6	6	7	7	7	7	8	8	7	8	7	7	6	7
	S	SSW	S	S	S	SSW	SSW	SSW	SW	WSW	WSW	WSW	W	WNW	NW	NNW	NNW	SW	ESE	SSW	S	SE	SSE	SSE	SSE	SSE	SE	SE	ESE	ESE						
1 & 2 Bravo	14	15	12	8	6	7	6	7	8	11	10	11	10	11	9	6	4	4	4	4	5	6	5	5	5	5	5	5	6	7	7	7	7	7	6	6
	22	23	21	19	17	16	13	12	13	16	16	17	17	18	17	7	6	6	5	6	6	6	6	7	7	7	6	7	7	8	7	8	8	8	7	8
	S	SSW	SSW	SW	SSW	S	S	S	S	S	S	S	SSW	SSW	SSW	WSW	WSW	WSW	W	W	NW	NNW	NNW	NNW	WSW	W	SSW	S	S	S	S	S	SSE	SSE	SE	ESE

Houston Pilots: Fri. 3/31/2023





Forecast Discussion

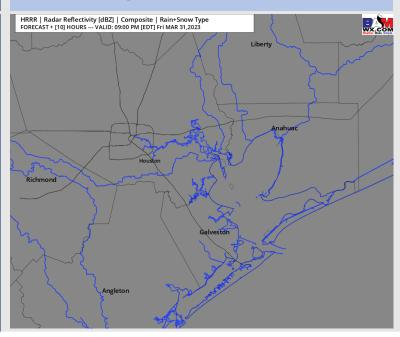
Precip: A 10% chance for a light drizzle will be possible out through 2 PM. Then favoring dry conditions through the rest of the evening.

Wind: Sustained winds out of the south this afternoon. Wind speeds are 13-18 kts for most locations (with gusts 23-28 kts possible at the boarding station). After 5 PM, wind speeds slowly calm to 10-15 kts at the boarding station. Gusts of 30-40 kts will be possible up until sunrise.

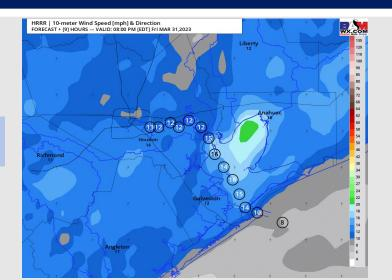
Temps: High temperatures today will be in the mid/upper 70s F south of Morgan's Point and low/mid 80s F north of Morgan's Point.

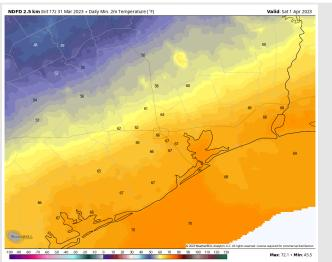
Visibility: While dense fog is not anticipated, a few pockets near the boarding station of mist/drizzle/low clouds may keep visibilities of 2-4 miles around through the evening. This threat will be closely monitored.

Precip Forecast: 8 PM CT



Wind Speed 7 PM CT





Low Temps Saturday AM

Houston Pilots: Sat. 4/1/2023





Forecast Discussion

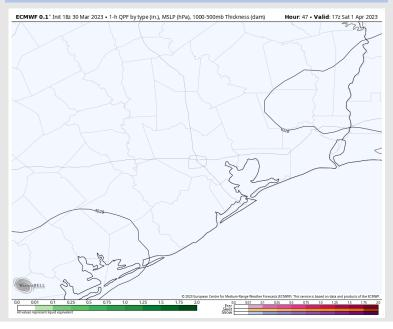
Precip: Anticipating dry conditions on Saturday.

Wind: Winds will start out of the NNW at 3-8 kts through 2 PM. Winds will then shift out of the SE for the rest of the day on Saturday, but still stay at 3-8 kts.

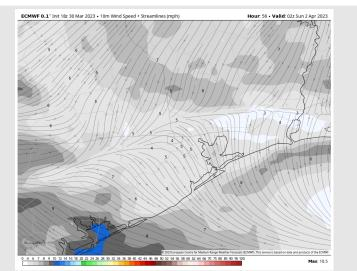
Temps: High temperatures on Saturday will be in the mid 70's F near the boarding station and low/mid 80s F at all other stations.

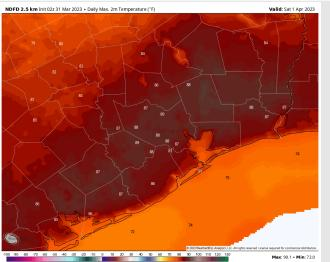
Visibility: There is a low end risk for patchy fog development just before the midnight hours Sat AM near the boarding station, lasting through the mid AM hours Sat. Rather low confidence on this risk, but this would be a window to keep eyes on for reduced visibility potential.

Precip Forecast: 12 PM CT



Wind Speed 9 PM CT





High Temps Saturday

Houston Pilots: Sun. 4/2/2023





Forecast Discussion

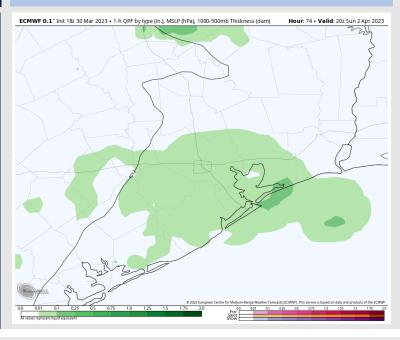
Precip: Favoring dry conditions early Sunday morning until around 5 AM. After 5 AM, favoring a 10-20% chance for showers until around 10 AM. After 10 AM, favoring dry conditions until around 11 AM. After 11 AM chances for showers and thunderstorms will increase to 60-70% until 7 PM. After 7 PM, favoring dry conditions for the rest of the day.

Wind: Favoring winds to start out of the E during the early AM hours and gradually shift to out of the by lunchtime Sunday. During the early morning hours, sustained winds will be at 2-4 kts across all stations before picking up to 7-13 kts across all stations by lunchtime and will remain that way for the rest of the day.

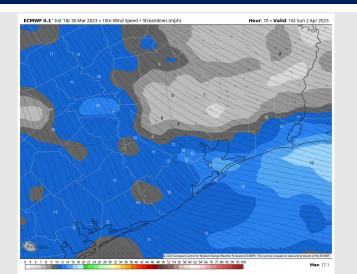
Temps: High temperatures Sunday will be in the mid-upper 70s F for stations S of Morgan's Point and in the low-mid 80s F for stations N of Morgan's Point.

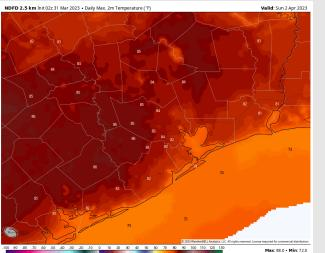
Visibility: While fog risks are not anticipated at this moment, there will once again be a low end risk for fog in the AM hours.

Precip Forecast: 3 PM CT



Wind Speed 11 AM CT



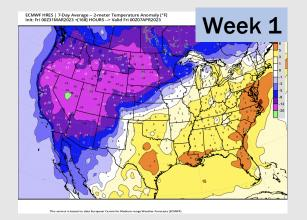


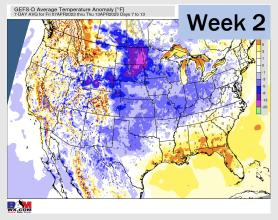
High Temps Sunday

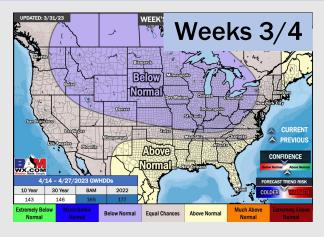
Houston Pilots: 3/31/23

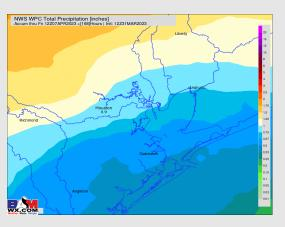


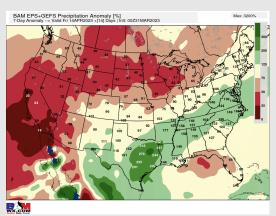














- Expecting the second half of the week into the weekend to be more active in terms of precip. Temperatures are expected to be above normal over the next seven days.
- Expecting above normal precipitation chances and above normal temperatures extending into the week 2 timeframe.
- Anticipating above normal temperatures and above normal chances for precipitation favored in the week 3/4 timeframe.