Houston Pilots Forecast Package

Updated: 2:25 PM CT

Friday, March 24, 2023

Forecaster: Tyler Hollingsworth



Weather Headlines

- Threat for visibility issues continues to be possible this evening into tomorrow morning. More info on the following slides.
- Lingering showers expected until around 5 PM.
- Elevated winds this afternoon
- Additional precipitation chances arrive Sunday



Radar/NWS Alerts: 2:22 PM CT



As always, please do not hesitate to reach out to us with any forecast questions via the chat option on the Weather Porthole or our on-call number, (317)-560-8122 press 1 for forecast questions.

Houston Pilots Visibility Report

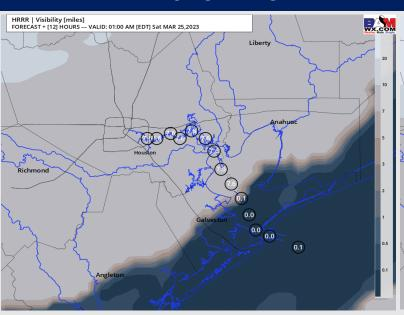


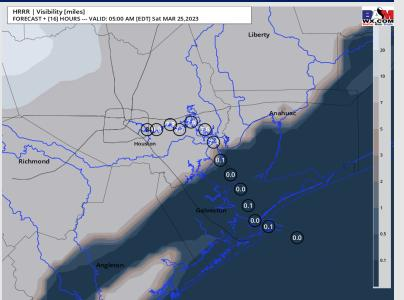



12 AM CT SAT VISIBILITY

4 AM CT SAT VISIBILITY

Confidence







TIMEFRAME DISCUSSED	THREAT
9 PM FRI – 7 AM SAT	Low - Med

- ➤ Lower confidence forecast due to past model guidance performance, however, with current conditions having a more favorable setup for fog development, visibility threat for stations continues to the possible at this time.
- ➤ As we get closer to sundown, threat for fog development increases with the greatest threat for fog being around the midnight to 4 AM window as there continues to be a southwesterly component to generally light winds. Thereafter, light winds start to shift out of the north which should limit the potential.
- ➤ Due to the orientation of the winds, it will be stations south of Morgan's Point with the greatest risk to see this threat.
- ➤ Confidence continues to remain below normal on the potential for dense fog producing visibilities at/ below 1 mile. Compared to the last few days of potential, the lighter winds out ahead of a cold front would be more supportive. Thus the risk is slightly elevated this evening into tomorrow morning vs previous days.

Houston Pilots Extended Range Visibility Report





Possible

Possible

Monday 3/27/23

Winds out of the S for the AM hours will present some potential for sea fog, but a shift in wind from the NE will make fog unlikely in the PM.

Tuesday 3/28/23

Winds out of the NE will make fog unlikely on Tuesday.



Wednesday 3/29/23

Winds will start out of the NE during the AM hours on Wednesday, and then shift to out of the SE by the early afternoon hours. Although low level moisture will not be great, sea fog could be possible.

Confid	lence
Above	Below
Normal	Normal



Chance for Reduced Vis	sibility
Monday AM	Possible
Monday PM	Unlikely
Tuesday AM	Unlikely
Tuesday PM	Unlikely

Wednesday AM

Wednesday PM

Houston Pilots Visibility Report





Confidence

Above Normal




More info regarding fog threats in visibility slide.

Time	Fri 1pm		Fri 3pm	Fri 4pm	Fri 5pm	Fri 6pm	Fri 7pm	Fri 8pm	Fri 9pm	Fri 10pm	Fri 11pm		Sat 1am	Sat 2am	Sat 3am	Sat 4am	Sat 5am		Sat 7am		Sat 9am		Sat 11am			Sat 2pm	Sat 3pm		Sat 5pm		Sat 7pm	Sat 8pm	Sat 9pm	Sat 10pm	Sat 11pm 1	
610 Bridge	10	4	6	9	10	10	10	9	8	8	7	7	7	3	3	5	5	6	6	6	10	10	10	10	10	10	10	10	10	10	10	10	10	10	10	10
Kinder 1	9	4	6	8	10	10	9	8	8	8	7	7	7	2	3	5	5	6	6	6	10	10	10	10	10	10	10	10	10	10	10	10	10	10	10	10
Greens Bayou	8	4	6	8	9	10	9	8	8	8	7	7	7	1	2	5	6	6	7	7	10	10	10	10	10	10	10	10	10	10	10	10	10	10	10	10
Shell Crude	7	5	6	8	9	10	9	8	8	8	7	7	7	1	1	5	5	6	7	6	10	10	10	10	10	10	10	10	10	10	10	10	10	10	10	10
Lynchburg Ferries	7	5	5	7	9	9	9	8	8	8	7	7	7	1	1	5	5	6	7	6	10	10	10	10	10	10	10	10	10	10	10	10	10	10	10	10
Exxon 3	6	6	4	7	9	9	8	8	7	7	7	7	6	0.73	0.39	4	5	6	7	6	10	10	10	10	10	10	10	10	10	10	10	10	10	10	10	10
Morgans Point	6	6	4	7	8	9	8	7	7	7	7	7	4	0.43	0.13	3	5	6	8	7	10	10	10	10	10	10	10	10	10	10	10	10	10	10	10	10
75/76	6	7	5	7	8	8	8	7	7	7	7	6	2	0.09	0.02	2	6	7	9	8	10	10	10	10	10	10	10	10	10	10	10	10	10	10	10	10
63/64	7	6	6	7	7	8	8	7	7	7	6	3	0.38	0.02	0.01	1	6	7	9	9	10	10	10	10	10	10	10	10	10	10	10	10	10	10	10	10
51/52	7	6	6	7	6	7	7	7	7	7	5	1	0.02	0.01	0.01	0.38	6	6	8	9	10	10	10	10	10	10	10	10	10	10	10	10	10	10	10	10
37/38	8	6	7	7	6	7	7	7	7	7	3	0.24	0.01	0	0.01	0.29	5	6	7	8	10	10	10	10	10	10	10	10	10	10	10	10	10	10	10	10
25/26	7	7	7	7	6	7	7	7	7	6	1	0.01	0	0	o	0.29	5	6	7	8	10	10	10	10	10	10	10	10	10	10	10	10	10	10	10	10
11/12	7	7	7	7	6	7	7	7	7	5	1	0.01	0	0	0	0.29	4	7	7	9	10	10	10	10	10	10	10	10	10	10	10	10	10	10	10	10
1 & 2 Bravo	7	7	7	6	7	7	7	7	7	4	0.22	0.01	0	0	0	0.29	2	8	8	10	10	10	10	10	10	10	10	10	10	10	10	10	10	10	10	10

Houston Pilots Wind Report







Sustained wind 13 Knots

Gusts 18 Knots

Wind from the N

WS: 13

G:18

N

Time Knots	Fri 1pm	Fri 2pm	Fri 3pm	Fri 4pm	Fri 5pm	Fri 6pm	Fri 7pm	Fri 8pm	Fri 9pm	Fri 10pm	Fri 11pm											Sat 10am			Sat 1pm			Sat 4pm			Sat 7pm			Sat 10pm 1		
610 Bridge	12 27 SSW	10 21 SSW	11 25 SSW	10 22 SW	9 16 SW	7 14 SSW	5 12 SSW	4 9 SSW	5 12 SSW	6 14 SSW	5 12 SSW	4 11 SSW	4 10 SSW	4 10 WNW	5 11 W	6 9 WSW	5 8 W	4 7 W	4 7 W	5 8 W	5 8 W	8 12 WNW	8 12 WNW	8 11 NW	7 11 NW	7 11 WNW	7 11 WNW	6 10 WNW	6 8 WNW	5 7 WNW	4 5 W	4 5 W	4 6 SSW	4 5 S	4 6 S	3 5 S
Kinder 1	11 25 SSW	10 22 SSW	11 26 SSW	10 23 SW	9 17 SSW	8 14 SSW	5 13 SSW	4 9 SSW	5 12 SSW	6 14 SSW	5 12 SSW	4 11 SSW	4 11 SSW	4 10 W	5 11 W	6 10 WSW	5 8 W	5 7 W	4 7 W	5 8 W	5 8 W	8 12 WNW	8 12 WNW	8 11 NW	7 11 NW	7 10 WNW	7 11 WNW	6 10 WNW	6 8 WNW	5 7 WNW	4 5 W	4 5 W	4 6 SSW	4 5 S	4 6 S	3 5 S
Greens Bayou	11 24 SSW	10 22 SSW	11 26 SSW	10 23 SW	9 17 SW	8 14 SSW	6 14 SSW	4 9 SSW	5 12 SSW	7 14 SSW	5 13 SSW	4 10 SSW	4 10 SW	3 10 WNW	5 10 W	6 10 WSW	5 8 W	5 7 W	5 7 W	5 8 W	5 8 W	8 12 WNW	8 12 WNW	8 11 NW	7 11 NW	7 10 WNW	7 10 WNW	6 10 WNW	6 8 WNW	5 7 WNW	4 5 WNW	4 5 WSW	4 6 S	4 6 S	4 6 S	3 6 S
Shell Crude	10 22 SSW	10 24 S	11 25 SSW	10 24 SW	10 18 SW	8 15 SSW	6 15 SSW	4 10 SSW	6 12 SSW	7 14 SSW	5 13	5 10 SSW	4 11 SSW	3 11 W	5 10 W	7 10 WSW	6 8 W	5 7 W	5 7 W	5 8 W	6 8 W	8 12 WNW	8 12 WNW	8 11 NW	8 11 NW	7 10 NW	7 10 WNW	6 10 WNW	6 8 WNW	5 7 WNW	4 5 W	4 5 SW	4 6 S	4 6 S	4 6 S	4 6 S
Lynchburg Ferries	10 22 S	9 23	11 24 SSW	11 24 SW	10 19 SW	8 15	6 15 SSW	4 10 SSW	5 12 SSW	6 14	5 12	4 10	3 10 SSW	3 10 WNW	5 10 W	7 10 W	6 8 W	5 7 W	5 7 W	5 8 W	6 9 W	8 12 WNW	8 12 WNW	8 11 NW	8 11 NW	7 11 NW	7 10 WNW	7 10 WNW	6 8 WNW	6 7 WNW	4 6 W	4 5 SW	4 6 S	4 6 S	4 7 S	4 6 S
Exxon 3	9 22 S	12 26 S	11 23	11 25 SSW	10 20 SW	8 16	6 15 SSW	4 10 SSW	6 12 S	6 14	5 11	5 10	4 10 SSW	3 10 W	5 9 W	7 10 WSW	6 9 W	5 8 W	5 8 W	5 8 W	6 9 W	8 12 WNW	8 12 WNW	8 11 NW	8 11 NW	7 10 NW	7 10 WNW	6 10 WNW	6 8 WNW	5 7 W	5 6 SW	4 6 S	5 7 S	4 6 S	5 7 S	4 6 S
Morgans Point	9 22 S	14 27 S	12 23 S	12 25 SSW	10 21 SSW	8 16	8 16 SSW	6 11	7 13	7 14 SSW	6 12	5 10	5 11 SSW	4 11 SW	5 8 WNW	7 9 WSW	6 8 W	6 8 W	6 8 W	6 8 W	7 9 WNW	8 12 WNW	8 12 WNW	8 11 NW	7 11 NW	7 10 NW	7 10 NW	6 10 W	6 9 WSW	6 8 SSW	7 8 S	6 7 S	6 8 S	5 7 S	5 7 S	5 6 S
75/76	10 22 S	14 26 S	12 23 S	12 24 SSW	11 21 SSW	10 17 SSW	10 17 SSW	9 13 SSW	9 15	9 15	8 13	7 12 SSW	7 12 SSW	7 12 SW	6 9 WNW	7 9 WSW	7 9 W	7 8 W	8 9 W	7 9 W	8 10 WNW	8 12 WNW	8 12 NW	8 12 NW	7 11 NW	7 10 NW	7 10 SW	6 10 SSW	7 9 S	8 9 SSE	9 10 SSE	8 9 S	8 9 S	7 8 S	6 7 S	5 6 SSW
63/64	11 23 S	13 23 S	12 23 S	14 25 SSW	12 21 SSW	11 18 SSW	11 17 SSW	10 15	10 15 SSW	10 15	9 13	8 13	9 13 SSW	9 14 SSW	8 12 WSW	7 9 W	7 9 W	7 8 W	8 9 W	8 9 W	9 10 WNW	8 11 WNW	8 12 NW	7 11 NW	6 10 NW	6 10 NNW	6 9 ESE	6 9 SE	7 9 SSE	9 9 SSE	9 10 SSE	9 10 S	8 9 S	7 8 S	6 7 S	5 6 SSW
51/52	13 24 S	12 21 S	14 25 S	15 26 SSW	13 23 SSW	12 20 SSW	12 19 SSW	12 17	11 17	11 16	9 14	10 15	11 17 SSW	11 17 SSW	11 16 SW	7 10 W	7 9 W	7 8 W	8 9 W	8 9 W	8 10 WNW	8 11 WNW	8 11 NW	7 10 NW	6 9 NW	6 9 NW	6 9 ESE	6 9 SE	7 9 SSE	8 9 SSE	9 9 SSE	8 9 S	7 8 S	7 8 S	6 7	4 6 SSW
37/38	13 24 S	13 22 S	14 24	14 25 SSW	13 22 SSW	13 23 SSW	12 20 SSW	12 19	11 19	11 17	10 16	10 16	12 18 SSW	12 18 SSW	12 18 SW	7 10 W	7 9 W	7 8 W	7 9 W	7 9 W	8 10 WNW	8 11 WNW	8 11 NW	7 10 NW	6 9 NNW	6 8 WSW	6 8 SE	6 8 ESE	6 8 SE	7 8 SSE	8 9 SSE	7 8 S	7 8 S	6 7	6 7	4 6 SSW
25/26	13 22 S	14 22 S	15 23 S	15 24	12 21 SSW	13 22 SSW	12 19 SSW	11 19	11 18	10 17 SSW	9 16	10 16	11 17	11 17 SSW	12 18 SW	7 11 W	7 10 W	7 9 W	7 9 W	7 9 W	7 10 WNW	8 11 WNW	8 11 NW	7 9 NW	6 8 NNW	6 8 WSW	6 8 S	6 8 E	6 8 SE	7 7 SSE	7 8 SSE	6 7 S	6 8 S	6 7 S	5 7	5 7 SSW
11/12	13 21 S	15 23 S	15 22 S	16 23 S	14 22	13 20 SSW	12 19 SW	11 19 SW	11 18	11 18 SSW	9 16	10 17	11 17	11 18 SSW	12 18 SW	8 12 WSW	7 11 W	7 10 W	7 10 W	7 10 W	8 11 WNW	8 11 WNW	8 11 NW	7 9 NW	7 8 NW	6 8	5 8 WSW	5 8 ESE	6 7 SE	7 7 SSE	7 8 SSE	7 8 S	7 8 S	6 8 S	6 8	5 7 SSW
1 & 2 Bravo	13	14 23 S	15 23 S	13 21 S	16 24	15 23 SSW	14 22 SSW	13 21 SW	13 21 SW	13 21 SW	12 20	11 19 SSW	12 19 SSW	12 20 SSW	12 20 SW	10 13 WSW	9 12 W	9 11 W	9 11 W	9 11	10 12 WNW	9 12 WNW	9 11 NW	7 9 NW	6 8 NW	5 7 NW	5 7 W	4 6 SSE	6 7 SSE	7 8 SSE	8 9 SSE	8 9 S	8 9 S	7 9 S	7 9	6 7 SSW

Houston Pilots: Fri. 3/24/2023





Forecast Discussion

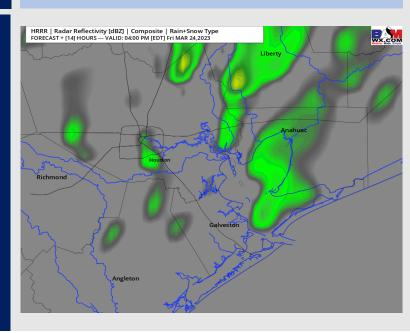
Precip: Lingering showers are expected until 5 PM.

Wind: 11 – 16 knots (windier towards the boarding station) and gusts to 26 knots expected to continue this early afternoon. Highest threat time for these gusts is until 8 PM, with the potential lingering the longest towards the boarding station. South winds from the AM will start to veer out of the SW after 3 PM where they will remain for the evening. After 6 PM winds across the northern half of station will start to weaken to 4 – 7 knots sustained while the southern half stations will be closer to 11 – 14 knots sustained

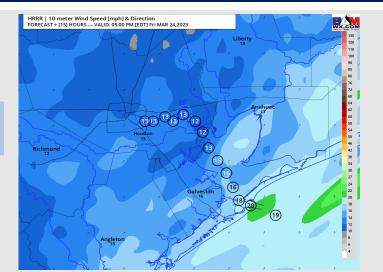
Temps: Low temperatures Saturday morning will be in the low 60s F at all stations.

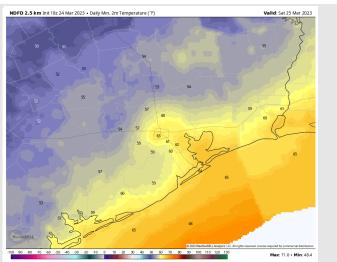
Visibility: More discussion of fog in visibility slide above.

Precip Forecast: 3 PM CT



Wind Speed 4 PM CT





Low Temps Saturday AM

Houston Pilots: Sat. 3/25/2023





Forecast Discussion

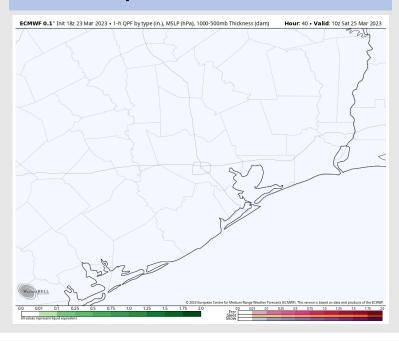
Precip: Favoring dry conditions throughout the day Saturday.

Wind: Winds Saturday will start out of the SW until 6 AM, where they will be from out of the NW. Winds will then shift to the SE by 6 PM. Wind speeds through 4 AM will be at 9-15 kts. After 4 AM, winds will die down to being 3-8 kts for the rest of the day.

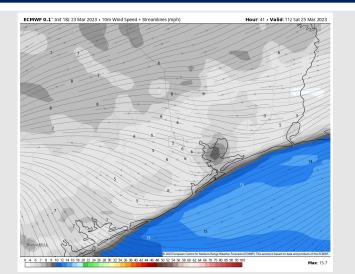
Temps: Anticipating high temperatures Saturday will be in the low 70s F near the boarding station and upper 70's/near 80 F for the other stations.

Visibility: More discussion of fog potential SAT AM on visibility slide.

Precip Forecast: 5 AM CT



Wind Speed 6 AM CT





High Temps Saturday

Houston Pilots: Sun. 3/26/2023





Forecast Discussion

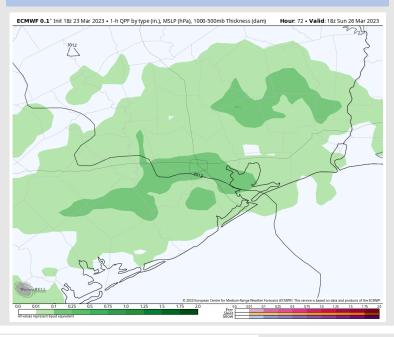
Precip: Favoring dry conditions until 8-9 AM CT Sunday. After 9 AM, favoring a 50-60% chance for showers/thunderstorms until 4 PM. After 4 PM, chances will drop to 20-30% for the rest of the day.

Wind: Favoring winds to be out of the SSE until around 5 AM CT when winds shift to out of the E until gradually shifting back to out of the SSE by 10 AM and remain that way for the rest of the day. Winds will be at 3-12 kts across all stations throughout the day Sunday.

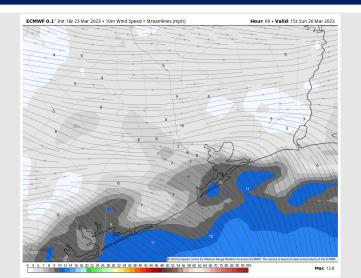
Temps: High temps Sunday will be in the low to mid 70s F across all stations.

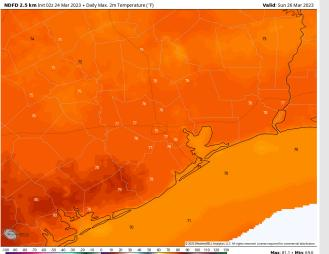
Visibility: Winds out of the S accompanied by low level moisture keep sea fog risks in play, but very low confidence and potential.

Precip Forecast: 1 PM CT



Wind Speed 10 AM CT



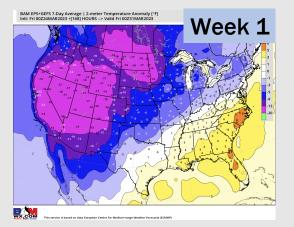


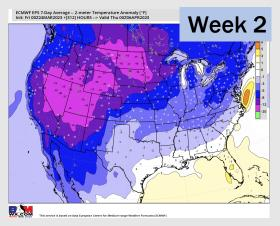
Low Temps Friday AM

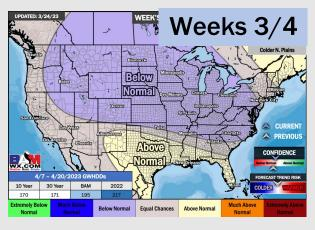
Houston Pilots: 3/24/23

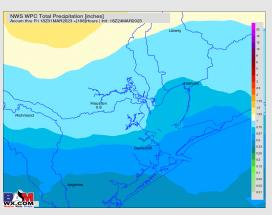


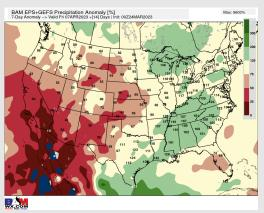














- Rain chances expected early next week. Temperatures are expected to be slightly above normal over the next seven days.
- Expecting above normal precipitation chances and normal temperatures extending into the week
 2 timeframe.
- Anticipating above normal temperatures and above normal chances for precipitation favored in the week ³/₄ timeframe.