Houston Pilots Forecast Package

Updated: 12:00 PM CT Friday, February 3, 2023

Forecaster: Alyssa McClung

Weather Headlines

- Not anticipating any concerns for reduced visibility at this time.
- Expecting a dry weekend for the area.
- Favoring the next two days to hold winds in the 10-20 kt range, with a few gusts of 20-25 kts possible at times (especially at the Boarding Station). Calmer winds expected midday tomorrow.



Houston Pil

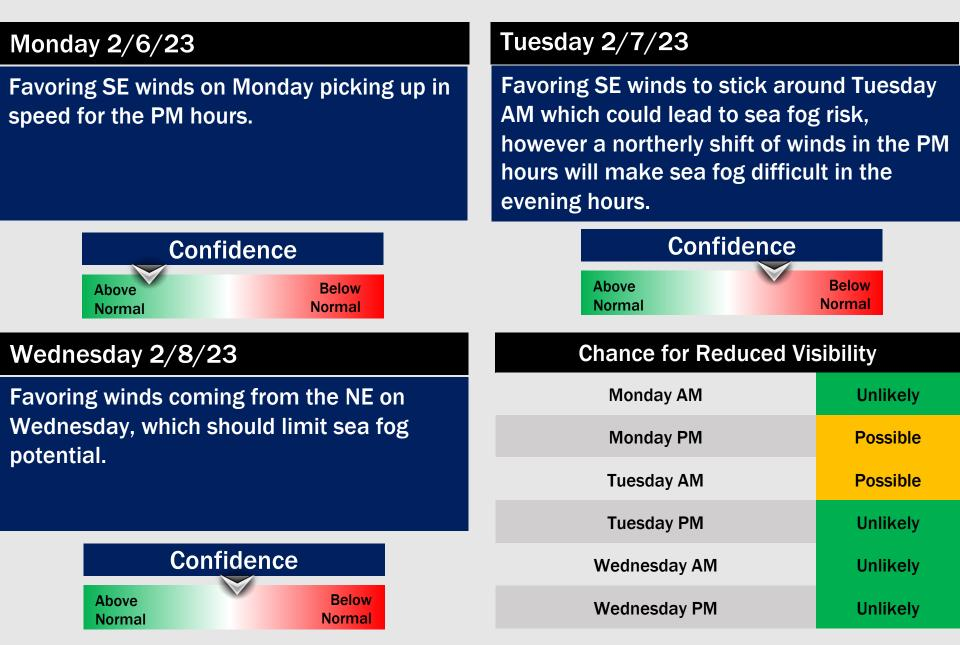
Radar/NWS Alerts: 12:00 PM CT



As always, please do not hesitate to reach out to us with any forecast questions via the chat option on the Weather Porthole or our on-call number, (317)-560-8122 press 1 for forecast questions.

Houston Pilots Extended Range Visibility Report





Houston Pilots Visibility Report



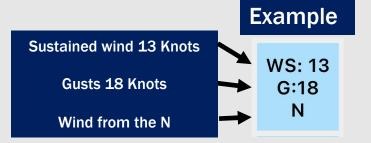


	Fri	Fri	Fri	Fri	Fri	Fri	Fri	Fri	Fri	Fri	Fri	Fri	Fri	Sat																						
Time	11am					4pm	5pm					10pm															1pm		3pm	4pm	5pm		7pm		9pm	
610 Bridge	10	10	10	10	10	10	10	10	10	10	10	10	10	10	10	10	10	10	10	10	10	10	10	10	10	10	10	10	10	10	10	10	10	10	10	10
Kinder 1	10	10	10	10	10	10	10	10	10	10	10	10	10	10	10	10	10	10	10	10	10	10	10	10	10	10	10	10	10	10	10	10	10	10	10	10
Greens Bayou	10	10	10	10	10	10	10	10	10	10	10	10	10	10	10	10	10	10	10	10	10	10	10	10	10	10	10	10	10	10	10	10	10	10	10	10
Shell Crude	10	10	10	10	10	10	10	10	10	10	10	10	10	10	10	10	10	10	10	10	10	10	10	10	10	10	10	10	10	10	10	10	10	10	10	10
Lynchburg Ferries	10	10	10	10	10	10	10	10	10	10	10	10	10	10	10	10	10	10	10	10	10	10	10	10	10	10	10	10	10	10	10	10	10	10	10	10
Exxon 3	10	10	10	10	10	10	10	10	10	10	10	10	10	10	10	10	10	10	10	10	10	10	10	10	10	10	10	10	10	10	10	10	10	10	10	10
Morgans Point	10	10	10	10	10	10	10	10	10	10	10	10	10	10	10	10	10	10	10	10	10	10	10	10	10	10	10	10	10	10	10	10	10	10	10	10
75/76	10	10	10	10	10	10	10	10	10	10	10	10	10	10	10	10	10	10	10	10	10	10	10	10	10	10	10	10	10	10	10	10	10	10	10	10
63/64	10	10	10	10	10	10	10	10	10	10	10	10	10	10	10	10	10	10	10	10	10	10	10	10	10	10	10	10	10	10	10	10	10	10	10	10
51/52	10	10	10	10	10	10	10	10	10	10	10	10	10	10	10	10	10	10	10	10	10	10	10	10	10	10	10	10	10	10	10	10	10	10	10	10
37/38	10	10	10	10	10	10	10	10	10	10	10	10	10	10	10	10	10	10	10	10	10	10	10	10	10	10	10	10	10	10	10	10	10	10	10	10
25/26	10	10	10	10	10	10	10	10	10	10	10	10	10	10	10	10	10	10	10	10	10	10	10	10	10	10	10	10	10	10	10	10	10	10	10	10
11/12	10	10	10	10	10	10	10	10	10	10	10	10	10	10	10	10	10	10	10	10	10	10	10	10	10	10	10	10	10	10	10	10	10	10	10	10
1 & 2 Bravo	10	10	10	10	10	10	10	10	10	10	10	10	10	10	10	10	10	10	10	10	10	10	10	10	10	10	10	10	10	10	10	10	10	10	10	10

Houston Pilots Wind Report







Time	Fri	Fri	Fri	Fri	Fri	Fri	Fri	Sat	Sat	Sat	Sat	Sat	Sat	Sat	Sat	Sat	Sat	Sat	Sat	Sat	Sat		Sat													
Knots	11am	12pm	1pm	2pm	3pm	4pm	5pm	6pm	7pm	8pm	9pm	10pm	11pm	12am	1am	2am	3am	4am	5am	6am	7am	8am	9am	10am	11am	12pm	1pm	2pm	3pm	4pm	5pm	6pm	7pm	8pm		10pm
610 Bridge	6	7	7	6	6	6	4	3	3	4	3	3	3	1	2	4	4	3	4	4	4	4	5	5	6	6	6	7	7	7	7	6	6	5	5	5
	14	13	12	11	10	9	8	7	7	10	9	8	8	7	7	6	6	5	6	6	6	6	7	8	8	8	9	10	10	10	10	9	9	8	7	8
	N	N	NNE	NNE	NNE	NNE	NE	SE	NNW	SSE	SE	NNE	NE	ESE	SSW	NE	ENE	ENE	ENE	ENE	ENE	E	E	ESE	ESE	SE	ESE	ESE	ESE	ESE						
Kinder 1	6	7	7	7	7	6	5	3	3	3	3	3	3	2	2	4	4	4	4	4	4	4	5	5	6	6	6	7	7	7	7	6	6	5	5	5
	14	13	12	11	10	10	8	7	7	9	9	8	8	8	8	6	6	5	6	6	6	6	7	8	9	9	9	10	10	10	10	9	9	8	7	8
	N	N	NNE	NNE	NNE	NNE	N	ESE	N	E	ENE	NNE	NE	ENE	S	NE	ENE	ENE	ENE	ENE	ENE	E	E	ESE	ESE	SE	ESE	ESE	ESE							
Greens Bayou	7 14 N	8 13 N	7 12 NNE	7 11 NNE	7 11 NNE	6 10 NNE	5 9 NNE	3 7 WSW	4 7 N	4 9 NNF	3 9 NNE	3 8 NNE	4 9 NE	3 10 NE	2 9 F	4 6 ENF	4 6 ENE	4 6 FNF	4 6 ENE	4 7 ENE	4 6 FNF	4 6 F	5 8 F	5 8 FSF	6 9 ESE	6 9 SE	6 9 SE	7 10 SE	7 10 SE	7 10 SE	7 10 SE	6 9 SE	6 9 SE	5 8 ESE	5 8 FSF	5 8 ESE
Shell Crude	7	8	7	7	7	6	5	3	3	4	3	3	4	3	2	4	4	4	4	5	4	4	5	6	6	6	7	7	7	7	7	6	6	5	5	5
	14	14	12	11	11	10	9	8	7	9	9	8	9	10	9	7	7	6	7	7	7	7	8	8	9	9	9	10	10	10	10	9	9	8	8	8
	N	N	NNE	NNE	N	NNE	NNE	WNW	WNW	N	NNF	NNE	NE	NE	FNF	ENE	ENE	ENE	ENE	ENE	ENE	F	F	ESE	ESE	SE	ESE	ESE	FSF	ESE						
Lynchburg Ferries	8 14 N	8 14 N	7 12 NNE	7 11 NNE	7 11 N	6 10 NNE	5 9 NNE	3 7 NNW	3 7 5	4 9 NNE	4 9 NNE	3 9 NF	4 10 NE	3 10 NE	3 10 NF	5 7 ENE	5 7 FNF	5 7 ENE	5 7 ENE	5 8 ENE	5 7 ENE	5 7 F	6 8 F	6 8 FSF	6 9 ESE	6 9 SE	7 9 SE	7 10 SE	8 10 SE	8 10 SE	7 10 SE	6 9 SE	6 9 SE	5 8 ESE	5 8 ESE	5 8 ESE
Exxon 3	8	8	7	7	7	6	5	4	4	4	4	3	4	3	3	5	5	5	6	6	5	6	6	6	6	6	6	7	8	8	7	7	6	6	6	6
	14	14	12	11	11	10	9	8	8	9	10	10	11	11	10	7	7	7	8	8	8	8	8	8	9	9	9	10	10	10	10	9	9	8	8	8
	N	NNE	NNE	NNE	N	NNE	NNE	NNW	NNE	NNE	NNE	NE	NE	NE	NE	ENE	ENE	ENE	ENE	ENE	ENE	F	F	FSE	ESE	SE	ESE	ESE	ESE							
Morgans Point	9 15 N	9 15 NNE	8 13 NNE	7 12 NNE	8 11 NNE	7 10 NNE	5 9 N	5 10 N	5 10 N	5 11 NNE	5 12 NNE	5 12 NE	5 12 NE	5 11 NE	5 11 ENE	7 8 ENE	7 9 ENE	7 9 ENE	7 9 ENE	8 10 ENE	7 9 F	7 9 E	7 9 F	7 9 ESE	7 9 ESE	7 10 SE	7 10 SE	8 11 SE	8 11 SE	8 11 SE	8 10 SE	8 10 SE	7 9 ESE	7 9 ESE	6 8 ESE	6 8 ESE
75/76	11	11	10	9	9	8	7	7	8	9	9	8	9	9	9	9	9	10	10	11	10	9	9	8	8	7	7	8	9	9	10	9	9	8	8	8
	17	16	14	13	12	11	10	10	12	13	13	12	13	12	13	10	11	11	12	12	11	11	10	10	10	10	11	11	12	11	11	11	10	9	9	9
	N	NNE	NNE	NNE	NNE	N	N	N	NNF	NNE	NE	NE	NE	ENE	ENE	ENE	ENE	ENE	F	F	F	F	F	F	F	ESE	SE	SE	SE	SE	SE	FSF	ESE	FSF	ESE	ESE
63/64	12	12	11	10	10	9	7	8	10	10	10	10	11	10	11	10	10	11	12	12	11	10	10	9	8	8	8	9	9	9	10	10	9	8	8	8
	18	17	15	14	13	12	10	10	12	13	13	12	13	13	13	11	12	12	13	13	12	12	10	10	10	11	11	11	11	11	11	10	10	9	9	9
	N	NNE	NNE	NNE	NNE	N	N	WSW	NNE	NNE	NE	NE	NE	ENE	ENE	ENE	ENE	ENE	ENE	F	F	F	F	F	F	ESE	SE	ESE	ESE	ESE	ESE	ESE	ESE	FSF	ESE	ESE
51/52	13	12	12	11	10	9	7	7	9	10	10	10	10	10	10	10	10	10	11	11	10	10	9	9	8	8	8	8	9	9	9	9	8	8	8	8
	18	17	16	15	14	12	11	10	11	13	13	13	13	14	13	11	11	11	12	12	11	11	10	10	11	11	11	11	11	11	10	10	9	9	9	9
	N	NNE	NNE	NNE	NNE	N	N	ENE	NNE	NNF	NE	NE	NE	ENE	F	F	F	ESE	ESE	ESE	ESE	ESE	ESE	ESE	ESE	ESE	ESE	ESE	ESE							
37/38	13 19 N	12 18 NNE	12 16 NNE	11 15 NNE	11 14 ENE	9 12 N	8 11 N	8 10 NNE	9 11 NE	11 13 NE	11 13 NE	10 13 NE	10 13 NE	10 13 NE	10 13 ENE	10 11 ENE	10 11 ENE	10 11 ENE	10 12 ENE	10 12 ENE	10 11 ENE	10 11 E	9 10 E	9 10 ESE	9 11 ESE	8 11 ESE	8 11 ESE	8 10 ESE	9 10 ESE	9 10 ESE	9 10 ESE	8 9 ESE	8 9 ESE	7 8 ESE	7 9	8 9 ESE
25/26	13	12	12	11	11	9	8	8	9	10	10	9	9	9	9	9	9	9	10	10	9	9	9	9	9	8	8	8	8	8	8	7	7	7	7	7
	19	17	16	15	14	12	12	11	12	14	14	13	13	13	12	11	11	11	11	11	11	11	11	10	11	11	10	10	10	9	9	8	9	8	9	9
	N	NNE	NNE	NNE	ENE	N	N	NNE	NE	NNE	NE	NE	NE	NE	NE	ENE	ENE	ENE	ENE	ENE	E	E	E	ESE	ESE	ESE	ESE	ESE	ESE	ESE	ESE	ESE	ESE	ESE	ESE	ESE
11/12	12 19 NNE	11 16	11 16 NNE	10 15 NNE	10 13 NNE	9 12 NNE	8 12 NNE	8 11 NNE	9 13 NNE	10 14 NNE	9 13 NE	9 13 NE	9 13 NE	9 13 NE	9 12 NE	10 11 ENE	10 11 ENE	10 11 ENE	10 11 ENE	10 11 ENE	10 11 E	10 11 E	9 11 E	9 11 ESE	9 11 ESE	9 11 ESE	8 10 ESE	8 10 ESE	8 9 ESE	8 9 ESE	8 9 ESE	8 8 ESE	8 9 ESE	8 9 ESE	8 9 ESE	8 9 ESE
1 & 2 Bravo	14 20 NNE	14 17	13 17 NNE	12 16	11 15 NNE	10 13 NNE	10 13 NNE	11 13	12 13 NNE	13 14 NNE	13 14 NE	13 13 NE	13 13 NE	12 12 ENE	12 12 ENE	12 13 ENE	12 13 ENE	12 13 ENE	12 13 E	12 13 E	12 13 E	12 13 E	11 12 E	10 12 ESE	10 11 ESE	9 11 ESE	8 10 ESE	8 9 ESE	8 9 ESE	9 10 ESE	9 9 ESE	9 10 ESE	9 10 ESE	9 10 ESE	9 10	9 10 ESE

Houston Pilots: Fri. 2/3/2023



Forecast Discussion

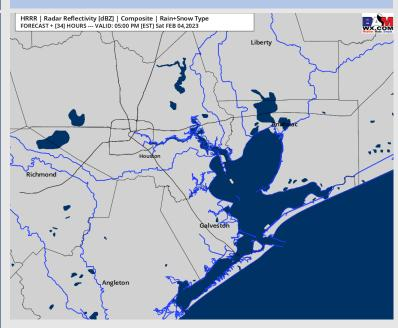
Precip: Anticipating dry conditions for today.

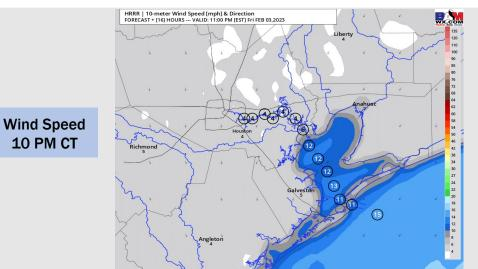
Wind: Expecting winds to gradually decrease down to 10 - 15 kts for stations south of Morgan's Point with winds north of Morgan's Point at 3 - 8 kts. Gusts of 18 kts possible out near the Boarding Station through the evening.

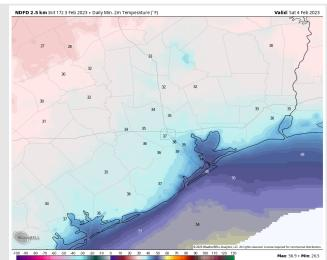
Temps: Favoring low temperatures Saturday AM to be near 50 F at the Boarding Station with low temps in the upper 30s F near 40 F at all other stations.

Visibility: Not anticipating any visibility concerns at this time. Radiation fog possible NW of stations, however not expecting this to impact stations.

Precip Forecast: 2 PM CT







Low Temps Saturday AM

Houston Pilots: Sat. 2/4/2023



Forecast Discussion

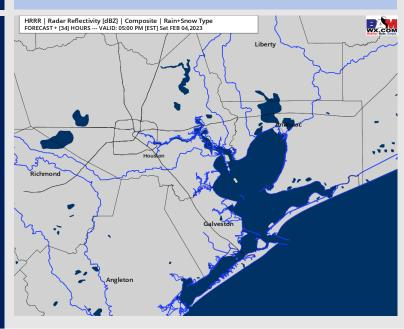
Precip: Anticipating dry conditions the entire day on Saturday.

Wind: Sustained winds from the ENE will veer to out of the SE by 10 AM SAT and last for the rest of the day. Winds north of Morgan's Point will be 3-8 kts the entire day. Winds south of Morgan's Point will be 7-12 kts through 12 PM, then calm down to 4-9 kts for the rest of the day.

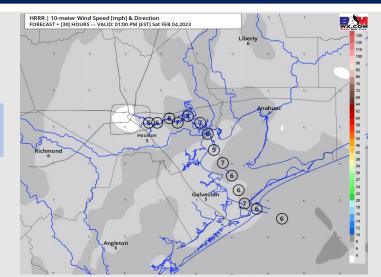
Temps: High temperatures Saturday will be in the near 60s F at all stations.

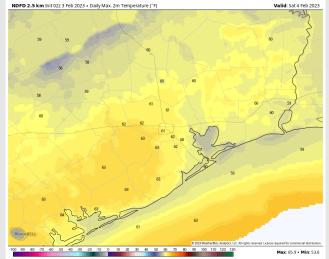
Visibility: Not anticipating any major fog activity at this time.

Precip Forecast: 4 PM CT









High Temps Saturday

Houston Pilots: Sun. 2/5/2023



Forecast Discussion

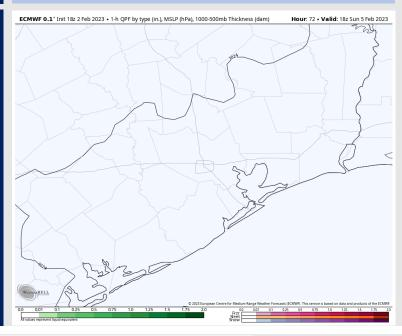
Precip: Anticipating dry conditions throughout the day Sunday.

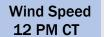
Wind: Sustained winds out of the ESE until 10 AM CST. After 10 AM, winds shift to of of the SE for the rest of the day. Winds at 5 - 10 kts across all stations throughout the day Sunday

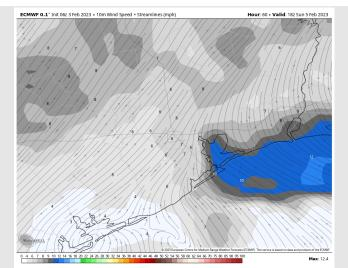
Temps: High temps Sunday in the low 60s F across all stations.

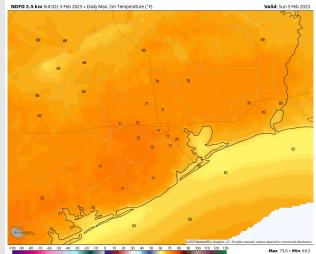
Visibility: Not anticipating any major fog activity at this time.

Precip Forecast: 12 PM CT





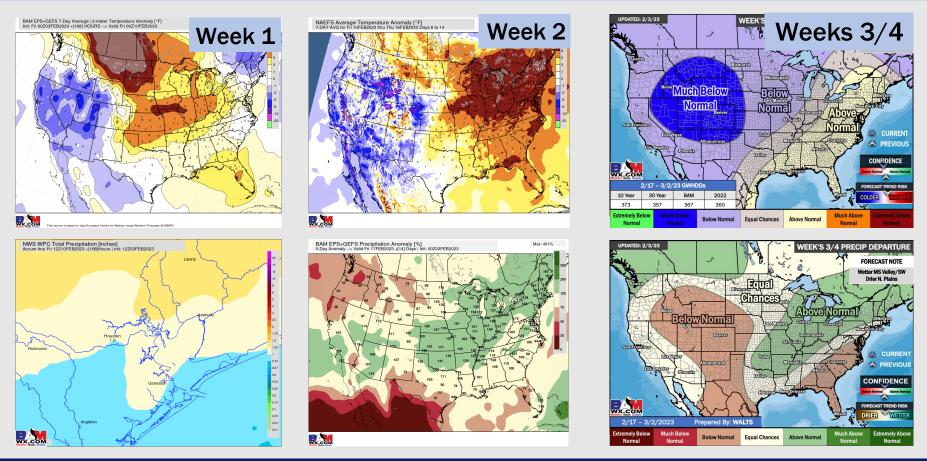




Low Temps Friday AM

Houston Pilots: 2/3/23





- Anticipating the second half of next week to be the better shot for rain with temperatures will be above average.
- Expecting near normal precipitation chances and above normal temperatures for the week 2 timeframe.
- Equal chances for precipitation and above normal temperatures favored in the week ³/₄ timeframe.