Houston Pilots Forecast Package

Updated: 12:00 PM CT

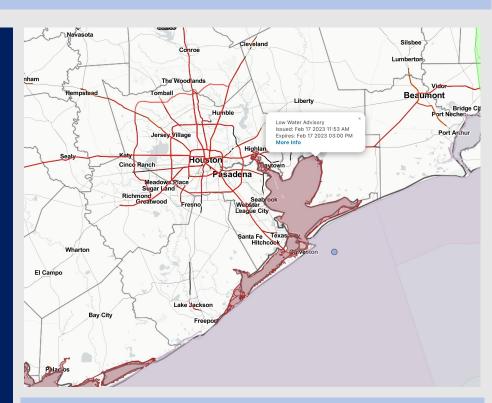
Friday, February 17, 2023

Forecaster: Alyssa McClung



Weather Headlines

- Not anticipating any fog concerns over the next couple days. Need to watch Sunday morning for possible fog development.
- Drier conditions expected through the weekend.
- Low water advisory for Galv. Bay ongoing and expected to last out through 3/4 PM when N. winds shift more out of the NE.
- Check slides below for more details on daily breakdowns of winds as they will continue to be elevated into the evening.



Radar/NWS Alerts: 12:00 PM CT



As always, please do not hesitate to reach out to us with any forecast questions via the chat option on the Weather Porthole or our on-call number, (317)-560-8122 press 1 for forecast questions.

Houston Pilots Extended Range Visibility Report





Possible

Possible

Monday 2/20/23

Elevated SW winds all day Monday. Will need to monitor for sea fog potential, however we are not in favor of this.

Tuesday 2/21/23

Elevated SW winds all day Tuesday. Will need to monitor for sea fog potential, however we are not in favor of this.



Wednesday 2/22/23

Sustained winds from the S/SE throughout the day Wednesday. Will need to monitor for sea fog potential.

Co	nfidence
Above	Below
Normal	Normal



Chance for Reduced Visibility

Monday AM

Wednesday PM

Monday PM	Possible
Tuesday AM	Possible
Tuesday PM	Possible
Wednesday AM	Possible

Houston Pilots Visibility Report





Confidence

Above Normal

Below Normal

Time	Fri 11am	Fri 12pm	Fri 1pm	Fri 2pm	Fri 3pm	Fri 4pm	Fri 5pm	Fri 6pm	Fri 7pm	Fri 8pm	Fri 9pm	Fri 10pm	Fri 11pm	Sat 12am	Sat 1am	Sat 2am	Sat 3am	Sat 4am	Sat 5am	Sat 6am	Sat 7am	Sat 8am	Sat 9am	Sat 10am	Sat 11am	Sat 12pm	Sat 1pm	Sat 2pm	Sat 3pm	Sat 4pm	Sat 5pm	Sat 6pm	Sat 7pm	Sat 8pm	Sat 9pm	Sat 10pm
610 Bridge	10	10	10	10	10	10	10	10	10	10	10	10	10	10	10	10	10	10	10	10	10	10	10	10	10	10	10	10	10	10	10	10	10	10	10	10
Kinder 1	10	10	10	10	10	10	10	10	10	10	10	10	10	10	10	10	10	10	10	10	10	10	10	10	10	10	10	10	10	10	10	10	10	10	10	10
Greens Bayou	10	10	10	10	10	10	10	10	10	10	10	10	10	10	10	10	10	10	10	10	10	10	10	10	10	10	10	10	10	10	10	10	10	10	10	10
Shell Crude	10	10	10	10	10	10	10	10	10	10	10	10	10	10	10	10	10	10	10	10	10	10	10	10	10	10	10	10	10	10	10	10	10	10	10	10
Lynchburg Ferries	10	10	10	10	10	10	10	10	10	10	10	10	10	10	10	10	10	10	10	10	10	10	10	10	10	10	10	10	10	10	10	10	10	10	10	10
Exxon 3	10	10	10	10	10	10	10	10	10	10	10	10	10	10	10	10	10	10	10	10	10	10	10	10	10	10	10	10	10	10	10	10	10	10	10	10
Morgans Point	10	10	10	10	10	10	10	10	10	10	10	10	10	10	10	10	10	10	10	10	10	10	10	10	10	10	10	10	10	10	10	10	10	10	10	10
75/76	10	10	10	10	10	10	10	10	10	10	10	10	10	10	10	10	10	10	10	10	10	10	10	10	10	10	10	10	10	10	10	10	10	10	10	10
63/64	10	10	10	10	10	10	10	10	10	10	10	10	10	10	10	10	10	10	10	10	10	10	10	10	10	10	10	10	10	10	10	10	10	10	10	10
51/52	10	10	10	10	10	10	10	10	10	10	10	10	10	10	10	10	10	10	10	10	10	10	10	10	10	10	10	10	10	10	10	10	10	10	10	10
37/38	10	10	10	10	10	10	10	10	10	10	10	10	10	10	10	10	10	10	10	10	10	10	10	10	10	10	10	10	10	10	10	10	10	10	10	10
25/26	10	10	10	10	10	10	10	10	10	10	10	10	10	10	10	10	10	10	10	10	10	10	10	10	10	10	10	10	10	10	10	10	10	10	10	10
11/12	10	10	10	10	10	10	10	10	10	10	10	10	10	10	10	10	10	10	10	10	10	10	10	10	10	10	10	10	10	10	10	10	10	10	10	10
1 & 2 Bravo	10	10	10	10	10	10	10	10	10	10	10	10	10	10	10	10	10	10	10	10	10	10	10	10	10	10	10	10	10	10	10	10	10	10	10	10

Houston Pilots Wind Report







Sustained wind 13 Knots

Gusts 18 Knots

Wind from the N

Wind From the N

Time Knots	Fri 11am	Fri 12pm	Fri 1pm	Fri 2pm	Fri 3pm	Fri 4pm	Fri 5pm	Fri 6pm	Fri 7pm	Fri 8pm	Fri 9pm	Fri 10pm	Fri 11pm	Sat 12am	Sat 1am	Sat 2am	Sat 3am	Sat 4am	Sat 5am	Sat 6am	Sat 7am	Sat 8am	Sat 9am	Sat 10am	Sat 11am	Sat 12pm	Sat 1pm	Sat 2pm	Sat 3pm	Sat 4pm	Sat 5pm	Sat 6pm	Sat 7pm	Sat 8pm		Sat 10pm
610 Bridge	13 21 N	12 19 N	12 20 N	13 19 WNW	12 18 N	12 19 N	10 17 N	8 16 NNE	5 13 NNE	3 8 NNE	3 8 NE	3 7 NE	3 7 ENE	3 9 ENE	3 8 NE	6 8 NE	6 9 NE	5 8 NE	6 9 NE	6 9 ENE	6 10 ENE	7 10 ENE	8 12 E	8 12 E	8 11 E	7 10 E	7 8 ESE	6 9 ESE	6 8 SE	6 7 SE	6 9 SE	6 9 SE	6 9 SE	5 8 SE	4 7 SSE	4 6 SE
Kinder 1	14 21 N	13 19 N	12 20 N	13 19 W	12 18 N	12 19 N	11 17 N	8 16 NNE	5 13 NNE	3 9 NNE	3 8 NNE	3 7 NE	3 8 ENE	3 9 ENE	3 8 NE	6 8 NE	6 9 NE	5 8 NE	6 9 NE	6 9 ENE	6 10 ENE	7 10 ENE	8 12 E	8 12 E	8 11 E	7 10 E	7 8 ESE	6 9 ESE	6 8 SE	6 7 SE	7 8 SE	6 9 SE	6 9 SE	5 8 SSE	4 7 SSE	4 6 SSE
Greens Bayou	14 21 N	13 20 N	13 20 N	13 20 SW	12 18 N	12 19 N	10 17 N	8 16 NNE	5 13 N	3 9 NNE	3 8 NNE	2 7 NE	3 10 ENE	3 9 ENE	3 7 NE	5 8 NE	6 9 NE	5 8 NE	6 9 NE	6 9 ENE	6 10 ENE	7 10 ENE	8 12 E	8 12 E	8 11 E	7 10 ESE	7 8 ESE	6 9 ESE	6 8 SE	6 8 SE	7 8 SE	6 9 SE	6 9 SE	5 8 SSE	4 7 SSE	4 6 SSE
Shell Crude	14 22 N	13 20 N	13 20 N	13 20 NW	12 19 ENE	12 19 N	11 18 N	8 17 E	5 14 N	3 9 NNE	3 9 NNE	2 9 NE	3 11 ENE	3 9 ENE	3 8 NE	6 9 NE	6 9 NE	6 9 NE	6 9 NE	6 9 ENE	7 10 ENE	7 11 ENE	8 13 E	8 12 E	8 11 E	8 10 E	7 9 ESE	7 9 ESE	6 8 SE	6 8 SE	7 8 SE	6 9 SE	6 9 SE	5 8 SSE	5 7 SSE	4 6 SSE
Lynchburg Ferries	15 22 N	14 21 N	14 20 N	13 20 N	12 19 S	13 19 N	11 18 N	7 17 SW	5 13 N	3 10 NNE	3 10 NE	3 10 NE	3 11 ENE	3 9 ENE	3 8 NE	6 9 NE	6 9 NE	6 8 NE	6 9 NE	6 9 ENE	7 10 ENE	7 11 ENE	8 13 E	8 12 E	8 11 E	8 10 E	7 9 ESE	7 9 SE	6 8 SE	6 8 SE	7 9 SE	6 9 SE	6 9 SE	5 8 SSE	5 7 SE	4 6 SE
Exxon 3	15 23 N	14 21 N	14 20 N	14 20 N	13 19 NNW	13 20 NE	10 18 ESE	7 17 NNW	5 15 N	3 13 NNE	3 13 NE	4 12 NE	4 12 ENE	3 12 ENE	3 11 NE	7 9 NE	6 9 NE	7 9 NE	7 10 NE	7 10 ENE	7 11 ENE	8 11 ENE	9 13 E	9 12 E	9 11 E	8 10 E	7 9 ESE	7 9 SE	7 8 SE	6 8 SE	7 8 SE	7 9 SE	6 9 SE	6 9 SE	5 7 SE	4 6 SE
Morgans Point	16 24 N	15 22 N	15 21 N	15 21 N	14 20 N	14 20 SE	12 19 S	8 17 WNW	6 16 N	6 15 NNE	6 15 NE	6 13 NE	6 14 ENE	6 14 NE	6 13 NE	8 11 NE	8 11 NE	8 11 NE	9 11 NE	9 12 ENE	10 13 ENE	10 13 ENE	11 14 E	10 13 E	9 12 E	8 11 E	8 10 ESE	8 10 SE	7 9 SE	7 9 SE	7 9 SE	8 10 SE	8 10 SE	7 9 SE	6 8 SE	6 7 SSE
75/76	21 25 N	19 24 N	18 23 N	19 23 N	17 21 NNW	18 21 SW	16 20 SW	13 18 SE	12 17 NNE	12 16 NNE	11 16 NE	11 14 NE	12 15 ENE	12 14 ENE	12 14 ENE	12 13 NE	12 13 NE	12 14 ENE	13 15 ENE	13 15 ENE	14 16 ENE	14 16 ENE	14 16 E	12 14 E	11 13 E	9 12 E	9 11 ESE	8 11 ESE	8 10 SE	8 10 SE	9 10 SE	9 10 SE	9 11 SE	9 10 SE		7 8 SSE
63/64	23 27 N	21 25 N	19 24 N	21 24 N	19 22 N	20 22 WNW	18 21 WSW	16 19 NNE	16 18 NNE	15 16 NNE	14 16 NE	13 14 ENE	14 15 ENE	13 15 ENE	13 14 ENE	14 15 NE	14 15 ENE	15 16 ENE	16 17 ENE	16 17 ENE	16 18 ENE	16 17 ENE	15 17 ENE	13 15 ENE	12 13 E	10 12 E	9 11 E	9 11 ESE	9 10 ESE	8 10 SE	9 10 SE	9 10 SE	9 10 SE	9 10 SE	_	7 8 SSE
51/52	24 28 N	22 25 N	20 24 N	21 25 N	20 23 N	20 23 WSW	19 21 SSE	17 19 NNE	16 18 NNE	14 16 NE	14 16 NE	13 15 ENE	14 16 ENE	13 15 ENE	12 15 ENE	14 15 NE	14 15 NE	15 16 ENE	15 17 ENE	15 17 ENE	15 17 ENE	15 17 ENE	15 17 ENE	13 15 ENE	12 14 E	10 12 E	9 11 E	9 10 ESE	9 10 ESE	8 10 ESE	9 9 ESE	9 10 ESE	9 SE	9 10 SE		9 SSE
37/38	25 28 N	23 26 N	21 25 N	22 25 N	22 25 N	21 24 SSW	19 22 ENE	20 NNE	16 18 NNE	15 17 NE	14 17 NE	14 15 NE	14 16 NE	13 15 NE	13 15 ENE	14 15 NE	14 16 NE	15 16 ENE	15 17 ENE	16 17 ENE	16 17 ENE	16 17 ENE	15 17 ENE	14 15 ENE	13 15 E	11 13 E	10 12 E	9 11 ESE	10 ESE	8 10 ESE	9 ESE	8 9 ESE	9 ESE	9 SE	8 10 SE	9 SSE
25/26	24 28 N	22 26 N	21 25 N	21 25 N	21 25 N	20 24 SSE	18 22 N	16 19 NNE	15 18 NNE	17 NE	13 17 NE	12 16 NE	12 16 NE	12 15 NE	12 15 NE	14 15 NE	14 16 NE	14 16 NE	15 17 NE	15 17 ENE	15 17 ENE	15 17 ENE	15 17 ENE	14 15 E	13 15 E	11 13 E	10 12 E	10 11 E	10 E	9 ESE	8 ESE	8 ESE	9 ESE	9 SE	10 SE	9 SSE
11/12	22 27 NNW	21 25 NNW	20 24 N	20 24 N	20 24 SW	19 23 NNE	17 21 N	15 19 NNE	14 18 NNE	13 17 NNE	13 16 NE	12 16 NE	12 15 NE	12 15 NE	12 15 NE	14 16 NE	14 16 NE	15 16 NE	15 17 NE	15 18 ENE	15 17 ENE	15 17 ENE	15 17 ENE	14 16 E	13 15 E	12 13 E	10 12 E	9 11 E	10 E	8 9 E	8 E	8 ESE	9 ESE	10 SE		8 10 SSE
1 & 2 Bravo	24 26 N	23 25 N	22 25 N	22 24 WNW	22 24 N	21 23 N	20 22 NNE	19 21 NNE	19 20 NNE	17 19 NNE	17 18 NE	16 17 NE	15 16 NE	15 15 NE	15 15 NE	17 19 NE	18 19 NE	18 20 NE	18 20 ENE	19 21 ENE	19 20 ENE	18 20 ENE	18 20 ENE	17 18 E	17 E	13 14 E	11 12 E	10 10 E	9 10 E	9 10 E	9 E	9 10 E	10 ESE	10 10 SE	10 11 SE	10 10 SE

Houston Pilots: Fri. 2/17/2023





Forecast Discussion

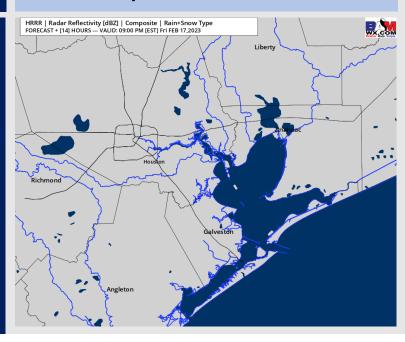
Precip: Anticipating dry conditions for today.

Wind: Sustained winds out of the NE of 13 – 18 kts for stations north of Morgan's Point and 18-23 kts for stations south of Morgan's Point will continue until 4 PM. Winds will then gradually decrease to 4-10 kts for stations north of Morgan's Point and 12 – 17 kts for stations south of Morgan's Point and stay that way for the rest of the evening. Wind gusts of 20-25 knots at the Boarding Station will be possible throughout the evening.

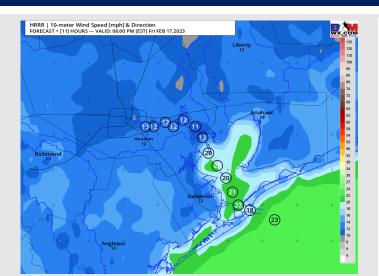
Temps: Low temperatures near the Boarding Station in the upper 40s F with all other stations seeing low temps in the upper 30s F.

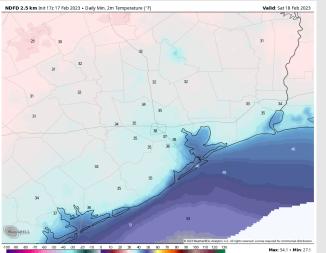
Visibility: Not anticipating visibility concerns at this time.

Precip Forecast: 8 PM CT



Wind Speed 5 PM CT





Low Temps Saturday AM

Houston Pilots: Sat. 2/18/2023





Forecast Discussion

Wind Speed

11 AM CT

Precip: Anticipating dry conditions on Saturday.

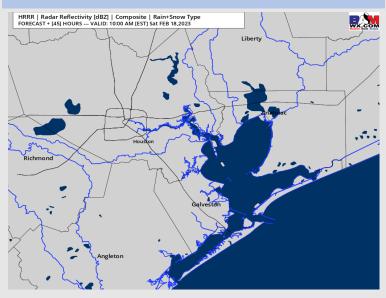
Wind: Sustained winds out of the NE will gradually veer to the SE by 2 PM. Winds north of Morgan's Point will be 5-10 kts for the entire day. Winds south of Morgan's Point will be 12-17 kts until 3 PM, before decreasing to 5-10 kts for the rest of the day.

Temps: High temperatures Saturday will be in the mid 50s F for all stations.

Visibility: Not anticipating any fog risks for Saturday.



Precip Forecast: 9 AM CT





High Temps Saturday

Houston Pilots: Sun. 2/19/2023





Forecast Discussion

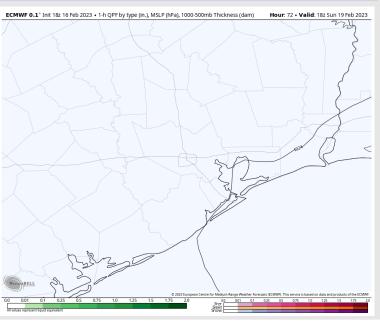
Precip: Anticipating dry conditions throughout the day Sunday.

Wind: Sustained winds out of the S/SE at 3-11 kts across all stations throughout the day Sunday.

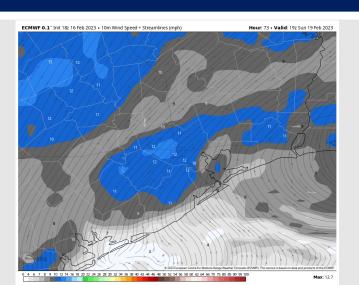
Temps: High temperatures today will be in the low 60s F across all stations.

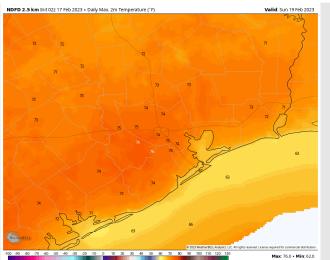
Visibility: Fog risk will be possible Sunday. Will continue to keep an eye on these chances.

Precip Forecast: 12 PM CT



Wind Speed 1 PM CT



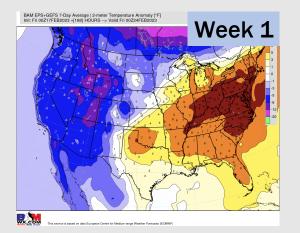


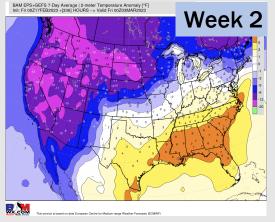
High Temps Sunday

Houston Pilots: 2/17/23

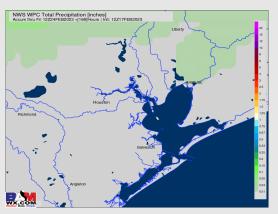


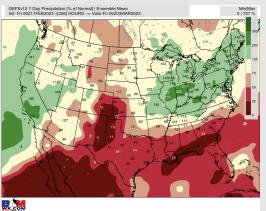


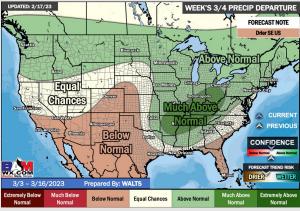












- Rain chances expected Wednesday and Friday next week with temperatures slightly above normal for the 1 week timeframe.
- Expecting below normal precipitation chances and above normal temperatures for the week 2 timeframe.
- Below normal chances for precipitation and above normal temperatures favored in the week ¾ timeframe.