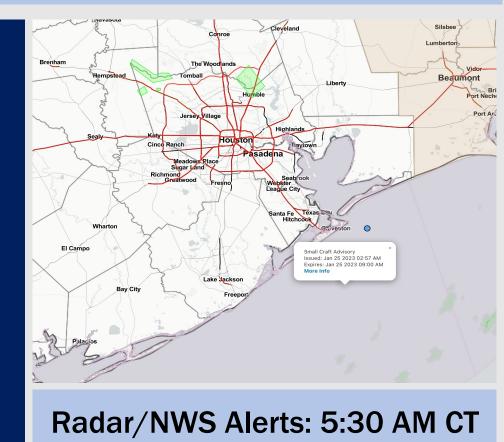
Houston Pilots Forecast Package

Updated: 5:30 AM CT Wednesday, January 25, 2023

Forecaster: Alyssa McClung

Weather Headlines

- Not favoring any fog concerns at this time. High confidence exists that fog will not be concern at least through Friday AM. Fog looks to return in the picture as early as Saturday AM.
- Anticipating a dry stretch over the next 72 hours with the next shot of light rain entering the region Saturday afternoon. Sunday looks more probable for rain.
- Today will hold elevated wind gusts of around 20 25 kts. Thursday and Friday will hold calmer winds in the 5 – 15 kt range.
- Worth keeping eyes out for today and tomorrow for lower water levels over the bay from prolonged elevated NW winds.



Houston Pilots



As always, please do not hesitate to reach out to us with any forecast questions via the chat option on the Weather Porthole or our on-call number, (317)-560-8122 press 1 for forecast questions.

Houston Pilots Extended Range Visibility Report



Saturday 1/28/23

SE winds will be possible in the 10 - 15kt range making sea fog a possibility. It will take some time for the low levels of the atmosphere to saturate

Sunday 1/29/23

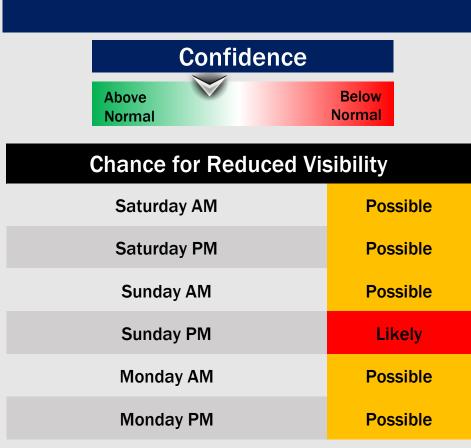
Southerly winds possible for Sunday as well, with winds across the bay in the 15 – 20kt range. Sea fog is looking probable, especially towards Sunday afternoon.

Confid	ence
Above	Below
Normal	Normal

Monday 1/30/23

Calm winds Monday morning with plentiful low-level moisture will make fog likely for Monday. Towards the afternoon hours winds look to be from the ESE.





Houston Pilots Visibility Report





Time		Wed 6am				Wed 10am				Wed 2pm										Thu 12am			Thu 3am				Thu 7am		Thu 9am	Thu 10am	Thu 11am				Thu 3pm	
610 Bridge	10	9	10	9	10	9	10	10	10	10	10	10	10	10	10	10	10	10	10	10	10	10	10	10	10	10	10	10	10	10	10	10	10	10	10	10
Kinder 1	10	9	10	9	10	9	10	10	10	10	10	10	10	10	10	10	10	10	10	10	10	10	10	10	10	10	10	10	10	10	10	10	10	10	10	10
Greens Bayou	10	9	10	9	10	9	10	10	10	10	10	10	10	10	10	10	10	10	10	10	10	10	10	10	10	10	10	10	10	10	10	10	10	10	10	10
Shell Crude	10	10	10	9	10	9	10	10	10	10	10	10	10	10	10	10	10	10	10	10	10	10	10	10	10	10	10	10	10	10	10	10	10	10	10	10
Lynchburg Ferries	10	10	9	9	9	9	10	10	10	10	10	10	10	10	10	10	10	10	10	10	10	10	10	10	10	10	10	10	10	10	10	10	10	10	10	10
Exxon 3	10	10	10	9	9	9	10	10	10	10	10	10	10	10	10	10	10	10	10	10	10	10	10	10	10	10	10	10	10	10	10	10	10	10	10	10
Morgans Point	10	10	10	9	9	9	10	10	10	10	10	10	10	10	10	10	10	10	10	10	10	10	10	10	10	10	10	10	10	10	10	10	10	10	10	10
75/76	10	10	10	9	10	9	10	10	10	10	10	10	10	10	10	10	10	10	10	10	10	10	10	10	10	10	10	10	10	10	10	10	10	10	10	10
63/64	10	10	10	9	10	9	10	10	10	10	10	10	10	10	10	10	10	10	10	10	10	10	10	10	10	10	10	10	10	10	10	10	10	10	10	10
51/52	10	10	10	9	10	9	10	10	10	10	10	10	10	10	10	10	10	10	10	10	10	10	10	10	10	10	10	10	10	10	10	10	10	10	10	10
37/38	10	10	10	9	10	9	10	10	10	10	10	10	10	10	10	10	10	10	10	10	10	10	10	10	10	10	10	10	10	10	10	10	10	10	10	10
25/26	10	10	10	10	10	10	10	10	10	10	10	10	10	10	10	10	10	10	10	10	10	10	10	10	10	10	10	10	10	10	10	10	10	10	10	10
11/12	10	10	10	10	10	10	10	10	10	10	10	10	10	10	10	10	10	10	10	10	10	10	10	10	10	10	10	10	10	10	10	10	10	10	10	10
1 & 2 Bravo	10	10	10	10	10	10	10	10	10	10	10	10	10	10	10	10	10	10	10	10	10	10	10	10	10	10	10	10	10	10	10	10	10	10	10	10

Houston Pilots Wind Report





	. 6	Example	
Sustained wind 13 Knots		WO 10	
Gusts 18 Knots		WS: 13 G:18	
Wind from the N		Ν	

Time Knots	Wed 5am	Wed 6am	Wed 7am	Wed 8am	Wed 9am	Wed 10am	Wed 11am	Wed 12pm	Wed 1pm	Wed 2pm	Wed 3pm	Wed 4pm	Wed 5pm	Wed 6pm	Wed 7pm	Wed 8pm	Wed 9pm	Wed 10pm		Thu 12am	Thu 1am	Thu 2am	Thu 3am	Thu 4am	Thu 5am	Thu 6am	Thu 7am	Thu 8am	Thu 9am	Thu 10am	Thu 11am	Thu 12pm	Thu 1pm	Thu 2pm	Thu 3pm	Thu 4pm
610 Bridge	9 25 NW	7 22 NW	8 19 NNW	7 15 NNW	8 16 NW	8 17 NW	8 16 NW	8 15 NW	8 14 NW	9 15 NW	10 16 NW	8 16 NW	7 16 NW	5 15 NNW	5 12 NNW	7 10 NNW	6 9 NNW	5 8 NNW	5 7 NNW	4 7 NNW	4 7 NNW	5 8 NNW	5 8 N	5 8 NNW	5 8 N	5 7 NNW	5 7 NNW	4 7 N	6 9 WNW	6 9 N	7 10 N	6 10 N	7 10 N	7 11 N	7 10 NNW	7 10 NNW
Kinder 1	9 25 NW	7 22 NW	8 18 NNW	7 15 NNW	8 16 NW	8 17 NW	9 16 NW	8 15 NW	8 14 NW	9 15 NW	10 16 NW	8 16 NW	7 16 NW	5 14 NNW	5 12 NNW	7 10 NNW	6 9 NNW	5 8 NNW	5 7 NNW	4 7 NNW	5 7 NNW	5 8 NNW	5 8 NNW	5 8 NNW	5 8 N	5 7 NNW	5 7 NNW	4 7 N	6 9 NNW	6 9 N	7 10 N	6 10 N	7 10 N	7 11 N	7 10 NNW	7 10 NNW
Greens Bayou	9 25 NW	7 21 NW	8 18 NNW	7 16 NW	8 16 NW	9 17 NW	9 16 NW	9 15 NW	9 14 NW	10 15 NW	10 16 NW	8 17 NW	7 16 NW	5 15 NNW	5 12 NNW	7 10 NNW	6 9 NNW	5 8 NNW	5 7 NNW	4 7 NNW	5 7 NNW	5 8 NNW	5 8 NNW	5 8 NNW	5 8 N	5 8 NNW	5 7 NNW	5 7 NNW	6 9 N	6 9 N	7 10 N	6 10 N	7 10 N	7 11 N	7 10	7 10 NNW
Shell Crude	9 25 NW	8 21 NW	8 18 NNW	7 15 NW	8 16 NW	9 17 NW	9 16 NW	9 15 NW	8 14 NW	10 15 NW	10 16 NW	9 17 NW	7 16 NW	5 15 NNW	5 13 NNW	7 10 NNW	6 9 NNW	5 8 NNW	5 7 NNW	5 7 NNW	5 8 NNW	5 8 NNW	6 8 NNW	5 8 NNW	5 8 N	5 8 NNW	5 7 NNW	5 7 NNW	6 9 N	6 9 N	7 10 N	7 10 N	7 10 N	7 11 N	8 10 NNW	7 10 NNW
Lynchburg Ferries	9 25 NW	8 20 NW	8 18 NNW	8 15 NW	9 16 NW	9 17 NW	9 16 NW	9 15 NW	9 14 NW	10 15 NW	10 16 NW	9 16 NW	7 16 NW	6 16 NNW	5 13 NNW	7 10 NNW	6 8 NNW	5 8 NNW	5 7 NNW	5 7 NNW	5 8 NNW	5 8 NNW	5 8 NNW	5 8 NNW	5 8 N	5 8 NNW	5 7 NNW	5 7 NNW	6 9 N	6 9 N	7 10 NE	7 10 N	7 10 N	8 11 NNW	8 10 NNW	7 10 NNW
Exxon 3	9 24 NW	9 20 NW	8 17 NNW	8 15 NW	9 16 NW	9 17 NW	9 16 NW	9 15 NW	9 14 NW	10 15 NW	10 16 NW	9 17 NW	7 17 NW	6 17 NNW	5 15 NNW	7 11 NNW	6 9 NNW	6 8 NNW	5 7 NNW	5 7 NNW	5 8 NNW	5 8 NNW	6 8 NNW	6 8 NNW	6 8 N	6 8 NNW	5 8 NNW	5 8 NNW	6 9 N	6 10 N	7 10 NNE	7 10 N	7 10 N	8 11 NNW	8 11 NNW	8 10 NNW
Morgans Point	11 25 NW	10 21 NW	10 18 NW	9 16 NW	10 17 NW	10 18 NW		10 16 NW	10 14 NW	10 15 NW	11 17 NW	11 18 NW	9 18 NNW	8 18 NNW	7 18 NNW	9 12 NNW	7 10 NNW	9 NNW	6 8 NNW	6 8 NNW	6 8 NNW	7 9 NNW	7 9 N	7 9 NNW	9 NW	7 9 NW	7 9 N	7 9 N	7 10 N	7 10 N	7 10 N	7 10 N	7 10 N	8 11 NNW	9 11 NNW	8 10 NNW
75/76	16 26 NW	15 22 NW	14 19 NW	12 16 NW	13 18 NW	14 19 NW	13 19 NW	13 17 NW	12 15 NW	12 17 NW	14 17 NW	15 19 NW	13 20 NNW	12 20 NNW	12 20 NNW	12 13 NNW	10 11 NNW	9 10 NNW	8 10 NNW	8 9 NNW	9 NNW	9 10 N	9 10 N	9 11 SW	10 11 S	10 11 SSE	9 10 WSW	9 10 NW	9 11 SW	8 11 N	8 11 N	7 11 NW	8 11 N	9 12 NNW	10 12 NNW	9 11 NNW
63/64	19 27 NW 21	18 23 NW	16 21 NW	14 17 NNW	15 19 NW	15 20 NW 16	15 19 NW 15	14 18 NW	13 16 NW	13 17 NW	15 18 NW	18 20 NW 18	16 22 NNW 18	15 21 NNW	16 22 NNW	13 15 NNW 13	12 13 NNW 12	10 11 N 10	10 11 N	9 10 N 10	9 11 N	10 11 N	10 11 N 11	11 12 NNE	12 13 N 12	11 13 N 12	11 12 NNE 11	11 12 ESE	10 12 NNE	9 11 N 10	8 11 N 9	7 11 W 8	0 11 N	9 12 N	9 12 NNW	9 11 NNW 9
51/52	21 28 NW 21	20 24 NW 19	21 NW	15 18 NNW 16	16 19 NW 16	20 NW 16	20 NW 15	14 18 NW 14	13 17 NW 13	13 17 NW 13	16 18 NW 16	21 NW 18	23 NNW 19	15 21 NNW 15	22 NNW 16	15 15 NNW 13	12 13 NNW 12	10 12 N	10 12 N 11	10 11 N 10	10 11 N 10	10 11 N 10	11 12 N 11	11 12 N 11	12 13 N 12	12 13 N 12	13 N 11	11 12 N 11	10 12 N 11	10 11 N 10	9 11 N 9	8 0 0 11 0 0 0 0 0 0 0 0 0 0 0 0 0 0 0 0	0 11 N	0 11 N	9 11 NNW	9 11 NNW 9
37/38	28 NW 20	24 NNW 18	21 NW 16	18 NNW 15	19 NW 16	20 NW 16	20 NW 14	19 NW 14	17 NW 12	16 NW 13	19 NW 15	21 NW 17	23 NNW 18	21 NNW 14	21 NNW 14	15 NNW 13	14 14 NNW 12	12 N 11	12 N 11	10 12 N 10	10 12 N 10	10 12 N 10	12 W 10	13 N 11	13 N 12	13 N 11	13 N 11	13 N 11	12 N 10	10 12 N 10	9 11 N 9	11 WSW 9	11 N 9	11 NNW 9	11 NNW 9	10 NNW 8
25/26	28 NW 19	23 NNW 17	21 NNW 16	18 NNW 15	19 NW 15	20 NW 16	19	18 NW 13	17 NW 12	15 NW 12	19 NW 14	21 NW 17	22 NW 17	20 NNW 13	20 NNW 13	14 NNW 13	14 NNW 12	13 NNW 11	13 N 11	12 N 11	12 N 11	12 N 11	13 W 11	13 N 11	14 N 12	14 N 12	13 N 11	13 N 11	13 N 11	12 N 10	12 N 9	11 WSW 9	11 N 9	11 NNW 9	11 NNW 9	10 NNW 9
11/12	27 NW 21	22 NW 19	20 NNW 18	19 NNW 18	19 NW 18	20 NW 18	19	18 NW 16	17 NW 14	16 NW 15	19 NW 16	21 NW 19	22 NW 20	20 NNW 17	20 NNW 16	15 NNW 16	15 NNW 16	13 N 14	13 N 14	13 N 13	13 N 13	13 N 13	13 SW 13	14 N 14	14 N 15	14 N 14	14 N 14	14 N 14	13 N 13	12 N 12	11 N 10	11 WSW 9	11 N 9	11 NNW 10	11 NNW 10	10 NNW 10
1 & 2 Bravo	26 NW	23 NW	21 NNW	20 NNW	20 NNW	20 NW	20	18 NW	18 NW	17 NW	21 NW	21 NW	22 NW	21 NNW	21 NNW	17 NNW	17 NNW	15 N	15 N	14 N	14 N	14 N	14 ENE	16 N	16 N	16 N	15 N	15 N	14 N	13 N	12 N	11 SSE	11 N	11	12 NNW	11

Houston Pilots: Wed. 1/25/2023



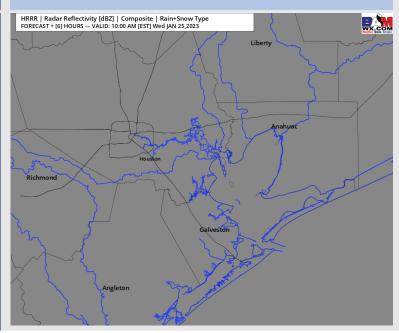
Forecast Discussion

Precip: Anticipating dry conditions throughout the day.

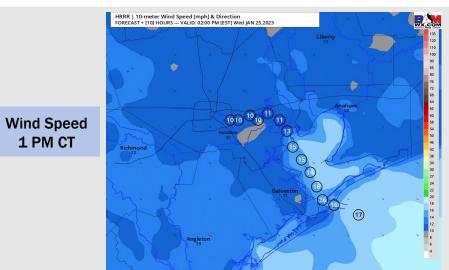
Wind: Sustained winds will be from the NW for the entire day Wednesday. Winds N of Morgan's point will range from 10 - 15 kts, and S of Morgan's Point will be more elevated at 15 – 20 kts. Gusts at the boarding station can reach 25-30 knots through the AM. After 5 PM winds N of Morgan's Point will calm to 5 – 10 kts and winds S of Morgan's point will be at 10 – 15 kts. A few pockets of up to 20 kts will be possible at the boarding station after 5 PM. Gusts after 5 PM likely sit 20-25 knots.

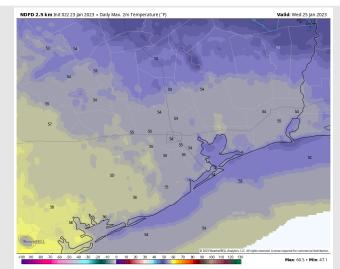
Temps: Much cooler behind the cold front. High temps today will be in the mid 50s F across all stations.

Precip Forecast: 9 PM CT



Visibility: Not favoring fog to be a concern at this time.





High Temps Today

Houston Pilots: Thur. 1/26/2023



Forecast Discussion

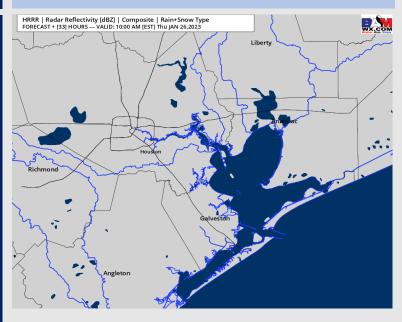
Precip: High pressure will continue to build into the area Thursday, yielding dry conditions.

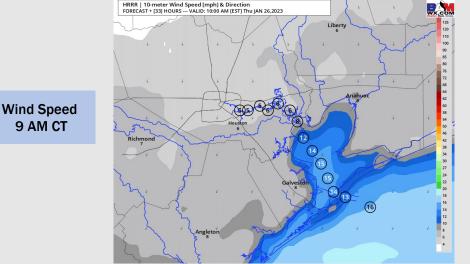
Wind: Sustained winds will be from the NNW on Thursday. Winds N of Morgan's point will be 4 - 9 kts and S of Morgan's Point will be slightly elevated at 7 - 12 kts. A few pockets of up to 15-kt winds will be possible at the Boarding Station between 5 - 9 AM.

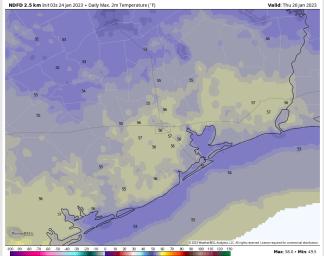
Temps: High temperatures will be in the mid to lower 50s F across all stations.

Visibility: Not anticipating any visibility concerns at this time.

Precip Forecast: 9 AM CT







High Temps Thursday

Houston Pilots: Fri. 1/27/2023



Forecast Discussion

10 PM CT

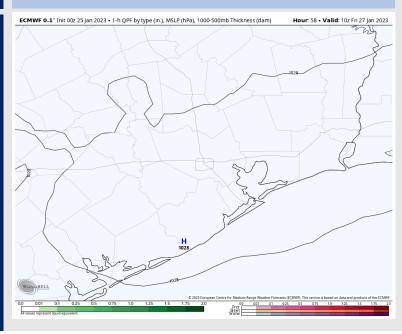
Precip: Dominant high pressure on Friday will allow for dry conditions.

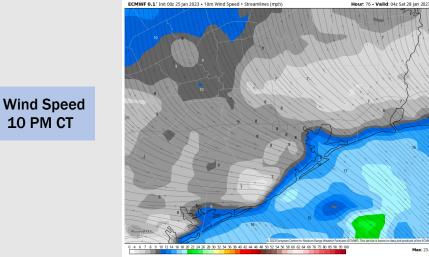
Wind: Variable winds in the AM will favor more of an easterly direction by 8 AM and southeasterly by 1 PM. Winds at all stations will start out at 1 – 6 kts with winds increasing by 2 PM to 5 – 10 kts. Towards 10 PM winds will pickup even more S of Morgan's Point to 9 – 16 kts.

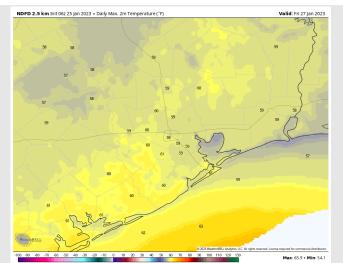
Temps: High temperatures Friday will be in the upper 50s to near 60 F.

Visibility: Not anticipating any visibility concerns at this time. While winds will eventually be from the SE In the afternoon, the low levels of the atmosphere will be too dry.

Precip Forecast: 4 AM CT



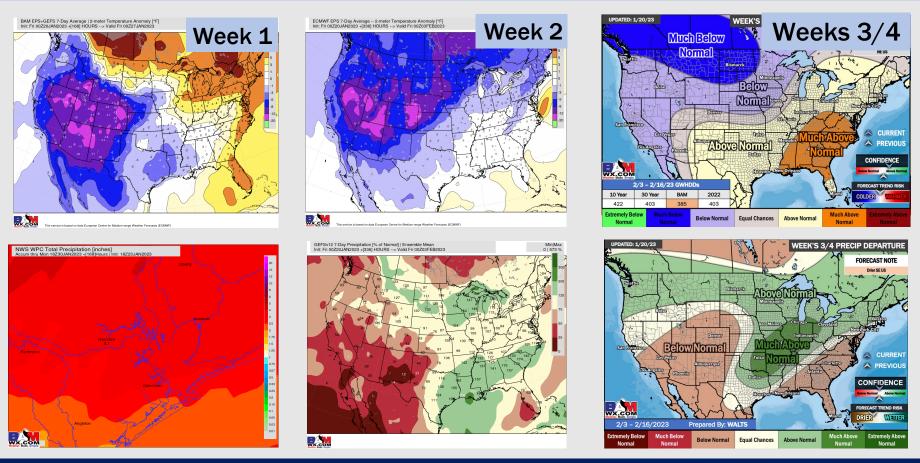




High Temps Friday

Houston Pilots: 1/25/23





- After rain chances today, the next rain chances come Saturday. Temps will be below normal.
- Above normal precipitation and near normal temperatures are expected for the 2 week timeframe.
- Near normal precipitation chances and above normal temperatures expected in the weeks ³/₄ timeframe.