# **Houston Pilots Forecast Package**

Updated: 4:30 AM CT

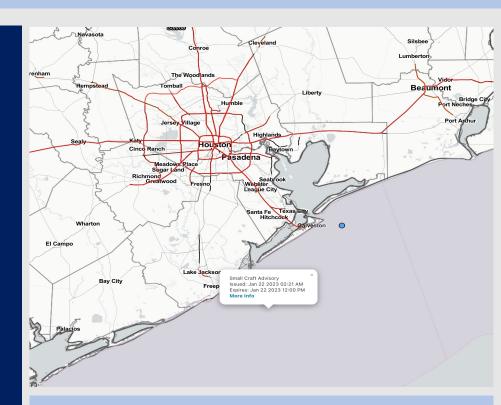
Sunday, January 22, 2023

Forecaster: Alyssa McClung



## **Weather Headlines**

- A few pockets of mist will be possible south of Morgan's Point that could put visibilities in the 4 6 Mile range. Not anticipating any fog concerns over the next few days.
- Today and Monday will be dry days with substantial rain entering the region towards the mid-week timeframe.
- ➤ Today will hold calmer sustained winds with gusts of 25+ being possible. Tuesday looks to be a very gusty day ahead of a cold front, where gusts could reach as high as 40 − 45 kts in the afternoon. Please see further details on each daily slide.
- Worth keeping eyes out on Wednesday Thursday next week for low water levels over the bay from prolonged elevated NW winds.



Radar/NWS Alerts: 4:30 AM CT



As always, please do not hesitate to reach out to us with any forecast questions via the chat option on the Weather Porthole or our on-call number, (317)-560-8122 press 1 for forecast questions.

### **Houston Pilots Extended Range Visibility Report**





**Unlikely** 

Unlikely

#### **Wednesday 1/25/23**

Winds will be from the NW throughout the day, making fog unlikely. Need to watch for potential low water levels across the bay as winds may be particularly strong.

Confidence												
Apove	Below											
Normal	Normal											

#### Friday 1/27/23

Friday will hold light and variable winds, with a southeasterly wind favored by the time we reach the afternoon. Low levels of the atmosphere will be too dry to support fog.

Confi	dence
Above	Below
Normal	Normal

### **Thursday 1/26/23**

Northwesterly winds will continue for Thursday, albeit at calmer speeds than on Wednesday.



#### **Chance for Reduced Visibility**

Wednesday AM

Friday PM

Wednesday PM	Unlikely
Thursday AM	Unlikely
Thursday PM	Unlikely
Friday AM	Unlikely

# **Houston Pilots Visibility Report**





# Above Normal Below Normal

Time		Sun 3am		Sun 5am	Sun 6am	Sun 7am		Sun 9am	Sun 10am	Sun 11am			Sun 2pm		Sun 4pm	Sun 5pm	Sun 6pm			Sun 9pm			Mon 12am	Mon 1am		Mon 3am			Mon 6am	Mon 7am					Mon 12pm	
610 Bridge	4	9	10	10	10	10	10	10	10	10	10	10	10	10	10	10	10	10	10	10	10	10	10	10	10	10	10	10	10	10	10	10	10	10	10	10
Kinder 1	4	8	10	10	10	10	10	10	10	10	10	10	10	10	10	10	10	10	10	10	10	10	10	10	10	10	10	10	10	10	10	10	10	10	10	10
Greens Bayou	4	7	10	10	10	10	10	10	10	10	10	10	10	10	10	10	10	10	10	10	10	10	10	10	10	10	10	10	10	10	10	10	10	10	10	10
Shell Crude	4	4	10	10	10	10	10	10	10	10	10	10	10	10	10	10	10	10	10	10	10	10	10	10	10	10	10	10	10	10	10	10	10	10	10	10
Lynchburg Ferries	4	4	10	10	10	10	10	10	10	10	10	10	10	10	10	10	10	10	10	10	10	10	10	10	10	10	10	10	10	10	10	10	10	10	10	10
Exxon 3	6	1	10	10	10	10	10	10	10	10	10	10	10	10	10	10	10	10	10	10	10	10	10	10	10	10	10	10	10	10	10	10	10	10	10	10
Morgans Point	6	0.96	10	10	10	10	10	10	10	10	10	10	10	10	10	10	10	10	10	10	10	10	10	10	10	10	10	10	10	10	10	10	10	10	10	10
75/76	10	0.77	10	10	10	10	10	10	10	10	10	10	10	10	10	10	10	10	10	10	10	10	10	10	10	10	10	10	10	10	10	10	10	10	10	10
63/64	10	1	10	10	10	10	10	10	10	10	10	10	10	10	10	10	10	10	10	10	10	10	10	10	10	10	10	10	10	10	10	10	10	10	10	10
51/52	10	2	7	10	10	10	10	10	10	10	10	10	10	10	10	10	10	10	10	10	10	10	10	10	10	10	10	10	10	10	10	10	10	10	10	10
37/38	10	3	0.6	10	10	10	10	10	10	10	10	10	10	10	10	10	10	10	10	10	10	10	10	10	10	10	10	10	10	10	10	10	10	10	10	10
25/26	10	4	2	10	10	10	10	10	10	10	10	10	10	10	10	10	10	10	10	10	10	10	10	10	10	10	10	10	10	10	10	10	10	10	10	10
11/12	10	4	2	10	10	10	10	10	10	10	10	10	10	10	10	10	10	10	10	10	10	10	10	10	10	10	10	10	10	10	10	10	10	10	10	10
1 & 2 Bravo	10	4	5	8	10	10	10	10	10	10	10	10	10	10	10	10	10	10	10	10	10	10	10	10	10	10	10	10	10	10	10	10	10	10	10	10

# **Houston Pilots Wind Report**







Example **Sustained wind 13 Knots Gusts 18 Knots** Wind from the N

WS: 13 G:18 N

Time Knots	Sun 2am	Sun 3am	Sun 4am	Sun 5am	Sun 6am	Sun 7am	Sun 8am	Sun 9am	Sun 10am	Sun 11am	Sun 12pm	Sun 1pm	Sun 2pm	Sun 3pm	Sun 4pm	Sun 5pm	Sun 6pm	Sun 7pm	Sun 8pm		Sun 10pm	Sun 11pm	Mon 12am	Mon 1am	Mon 2am	Mon 3am		Mon 5am	Mon 6am	Mon 7am				Mon 11am		Mon 1pm
610 Bridge	4 13 NW	3 11 WNW	6 16 NW	6 20 NW	5 18 NW	3 16 NW	5 21 NW	8 19 NNW	9 17 NW	10 18 NW	10 19 NW	9 16 NW	9 17 NW	9 18 NW	9 18 NW	9 14 NW	7 10 NW	6 9 NNW	5 8 NNW	5 7 N	5 7 N	5 8 N	5 8 NNE	6 9 NNE	7 11 NNE	8 13 NE	8 12 NE	8 12 NE	7 10 NE	7 10 NE	6 9 NE	7 11 ENE	7 11 ENE	8 11 ENE	7 10 ENE	8 9 ENE
Kinder 1	4 13 NW	3 11 WNW	6 16 NW	6 20 NW	5 18 NW	4 16 NW	5 21 NW	8 19 NNW	9 17 NW	10 18 NW	10 19 NW	9 16 NW	10 17 NW	9 17 NW	9 18 NW	9 14 NW	7 10 NW	6 9 NW	5 8 NNW	5 7 NNW	5 7 N	5 8 N	5 8 NNE	6 9 NNE	7 11 NNE	8 13 NE	8 12 NE	8 12 NE	7 10 NE	6 10 NE	6 9 NE	7 11 ENE	7 11 ENE	8 11 ENE	7 10 ENE	8 9 ENE
Greens Bayou	4 13 NW	3 11 WNW	6 17 NW	6 20 NW	5 18 NW	4 16 NW	5 21 NW	9 19 NNW	9 17 NW	10 18 NW	10 19 NW	9 17 NW	10 17 NW	10 16 NW	9 18 NW	9 13 NW	7 10 NW	6 9 NNW	5 8 NNW	5 7 NNW	5 8 N	5 8 N	5 8 NNE	6 9 NNE	7 11 NNE	8 13 NNE	8 12 NE	8 12 NE	7 10 NE	6 9 NE	6 9 NE	7 10 ENE	7 10 ENE	8 10 ENE	7 9 ENE	8 9 ENE
Shell Crude	4 13 NW	3 10 WNW	6 17 NW	7 20 NW	5 18 NW	4 17 NW	5 20 NW	9 19 NNW	9 17 NW	10 19 NW	10 19 NW	9 17 NW	10 17 NW	9 15 NW	9 18 NW	9 13 NW	7 10 NW	6 9 NNW	5 8 NNW	5 7 NNW	5 8 N	5 8 N	6 8 NNE	6 10 NNE	7 11 NNE	9 13 NNE	8 12 NE	8 12 NE	7 11 NE	6 10 NE	6 9 NE	7 11 ENE	7 11 ENE	8 10 ENE	8 10 ENE	8 9 ENE
Lynchburg Ferries	4 13 NW	2 9 WNW	6 16 NW	7 19 NW	6 19 NW	4 17 NW	5 20 NW	9 19 NNW	9 17 NW	10 19 NW	10 20 NW	10 17 NW	10 18 NW	10 16 NW	9 18 NW	9 13 NW	7 10 NW	6 9 NNW	5 8 NNW	5 7 NNW	5 8 NNW	5 8 N	5 8 NNE	6 9 NNE	7 10 NNE	8 12 NNE	8 12 NE	8 11 NE	7 10 NE	6 9 NE	6 9 NE	7 10 ENE	7 10 ENE	8 10 ENE	7 9 ENE	8 9 ENE
Exxon 3	5 13 NW	3 8 WNW	6 13 NW	7 19 NW	6 20 NW	5 17 NW	5 19 NW	9 19 NNW	9 17 NW	10 19 NW	10 19 NW	9 18 NW	9 17 NW	9 16 NW	8 15 NW	9 13 NW	7 11 NW	7 10 NNW	6 9 NNW	5 8 NNW	5 8 NNW	5 8 N	6 8 NNE	7 10 NNE	7 10 NNE	8 12 NNE	8 12 NE	8 12 NE	8 11 NE	7 10 NE	6 9 NE	7 10 ENE	7 11 ENE	8 10 ENE	8 10 ENE	8 9 ENE
Morgans Point	6 13 NW	4 9 WNW	7 13 NW	9 20 NW	8 20 NW	7 19 NW	7 19 NW	10 20 NNW	10 17 NW	11 19 NW	10 19 NW	10 18 NW	9 15 NW	9 15 NW	8 14 NW	10 14 NW	9 11 NNW	8 10 NNW	7 10 NNW	6 8 NNW	6 9 N	7 9 N	7 9 NNE	8 10 NNE	8 11 NNE	10 13 NNE	10 13 NE	10 13 NE	9 12 NE	8 11 NE	8 10 NE	8 11 ENE	8 11 ENE	9 11 ENE	8 11 ENE	9 10 ENE
75/76	7 13 NW	6 10 NW	8 14 NW	12 21 NW	12 21 NW	12 20 NW	11 19 NW	13 20 NNW	12 18 NW	12 19 NW	12 19 NW	11 19 NW	9 15 NW	8 14 NNW	7 14 NNW	11 14 NNW	11 12 NNW	10 11 NNW	9 11 NNW	8 9 NNW	8 10 N	9 10 N	9 10 NNF	9 11 NNE	11 12 NNE	12 14 NNF	13 15 NE	13 15 NE	12 14 NE	11 13 NE	11 13 ENE	11 12 ENE	11 13 ENE	10 13	9 12 ENE	10 12 ENE
63/64	8 13 NW	8 11 NW	9 14 NW	14 21	14 21 NW	14 21 NW	14 19 NW	14 20 NW	13 18 NW	13 19 NW	13 19 NW	12 18	8 15 NW	7 13 NNW	7 14 NNW	12 14 NNW	12 13	11 12 NNW	10 11 NNW	9 10	9 10 N	10 11	10 11 NNE	11 12 NNE	12 14 NNE	14 15	15 17 NE	15 17 NF	15 16 NE	14 15 NE	13 14 ENE	12 13 ENE	12 13 ENE	11 13 ENE	10 13	10 13 ENE
51/52	8 12	9 14 NW	9 15 NW	14 21 NW	15 22 NNW	15 21 NNW	16 20 NNW	15 20 NW	13 18	13 19	13 19	12 17 NW	8 15 NW	7 14 NNW	7 13 NNW	12 13	11 13	11 12 NNW	10 12 NNW	10 11	9 11	10 12	10 12	11 13 NNE	13 14 NNE	14 16 NNE	15 17 NE	15 17 NE	15 16 NE	14 15 NE	13 14 ENE	12 13 ENE	12 13 ENE	11 13	10 13	10 12 ENE
37/38	9	10 15 NW	11 15 NW	15 21	16 22 NNW	16 21 NNW	17 20 NNW	15 20 NW	14 19 NNW	13 18 NW	13 20	12 17 NW	9 15 NNW	8 14 NNW	7	12 13	11 13	11 12 NNW	10 12 NNW	10 12	10 12	10 12 N	10 12	12 13 NNE	13 15 NNE	14 16 NNE	15 17 NE	15 17	15 17 NE	14 15 NE	13 15 NE	13 14 ENE	13 14 ENE	12 13 ENE	11 13	11 13 ENE
25/26	9 13 NNW	10 16 NW	11 17 NW	14 21	15 22 NNW	15 21 NNW	16 21 NNW	15 20 NNW	14 19 NNW	13 18 NW	13 20	12 17 NW	10 15 NW	8 14 NNW	8 14	11 14	10 13	10 13 NNW	10 13 NNW	10 13	10 13 N	10 13 N	10 13 NNE	11 14 NNE	13 15 NNE	14 16 NNE	14 17 NE	14 17 NE	14 17 NE	13 15 NE	13 15 NE	13 15	13 14 ENE	12 14	11 13	12 13 ENE
11/12	9 14	11 16	11 18	13 20	14 22	14 21	16 22	15 21	14 20	13 19	14 20	13 19	10 16	9 15	9 14	11 14	11 13	11 13	11 13	10 14	10 13	11 13	11 13	12 14	13 16	14 17	15 17	15 18	14 17	13 16	13 15	13 15	13 14	12 14	11 13	12 13
1 & 2 Bravo	11 15 NNW	14 19 NW	14 19 NW	14 21 NNW	17 22 NNW	17 22 NNW	19 22 NNW	20 23 NNW	18 21 NNW	16 20 NW	17 22 NW	15 21 NW	14 19 NW	12 18 NW	13 17 NNW	14 15 NNW	13 15 NNW	14 15 NNW	14 15 NNW	14 15 N	N 13 14 N	N 14 15 N	14 15 N	15 16 NNE	16 17 NNE	17 19 NNE	18 20 NNE	18 20 NE	18 19 NE	16 18 NE	16 17 NE	16 17 NE	15 16 ENE	15 16	13 14	13 15 ENE

# Houston Pilots: Sun. 1/22/2023





### **Forecast Discussion**

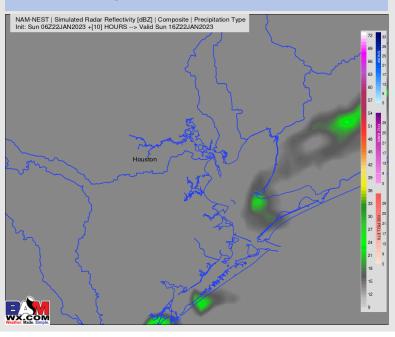
**Precip:** Anticipating a 10% chance for light scatted showers to work through until 10 AM. After 10 AM anticipating dry conditions the rest of the day.

Wind: Sustained winds out of the NNW throughout the day Sunday. Winds at 12-18 kts for all stations until 8 AM. After 8 AM winds gradually decrease back down to 4-9 kts for the rest of the day. Gusts of 20-25 kts possible through 3 PM today.

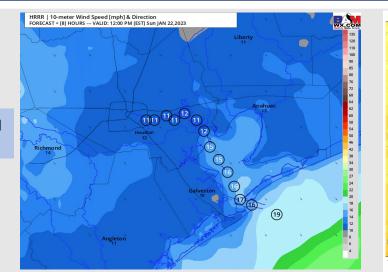
Temps: High temperatures Sunday in the upper 50s for all stations.

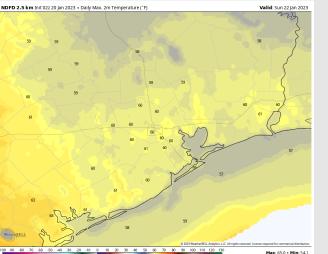
Visibility: Visibilities may be slightly reduced due to misty conditions through 6 – 7 AM. However not favoring fog to be a concern at this time.

#### **Precip Forecast: 10 AM CT**



Wind Speed 11 AM CT





High Temps Today

# Houston Pilots: Mon. 1/23/2023





#### **Forecast Discussion**

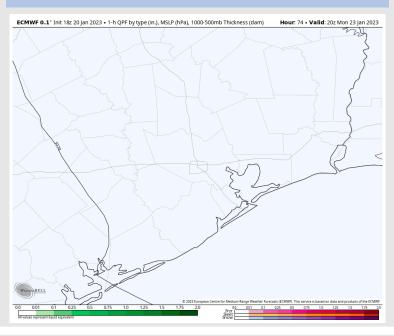
**Precip:** Anticipating a dry day for Monday. A 10% chance for a sprinkle will be possible at the Boarding Station in the early afternoon.

Wind: Sustained winds from the NNE will slowly veer from the east by the evening, and ESE by midnight. Winds N of Morgan's Point will start out at 5 to 9 kts and S of Morgan's Point will be more elevated at 9 – 16 kts. By 12 PM winds will be at 10 – 16 kts across all stations and remain as such for the rest of the day. Winds at the Boarding Station will be slightly elevated at 14 – 19 kts after 12 PM. Wind gusts of up to 22 kts will be possible across all stations from the 11 AM – 6 PM timeframe.

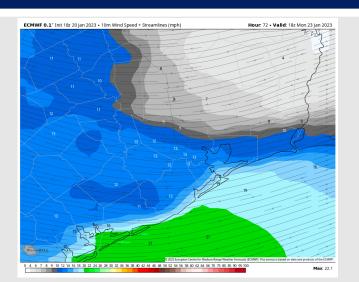
**Temps:** High temperatures Monday will be in the mid to lower 60s F across all stations.

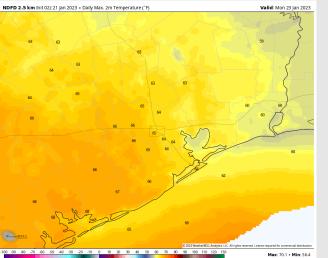
Visibility: Not anticipating any visibility concerns at this time.

#### **Precip Forecast: 2 PM CT**



Wind Speed 12 PM CT





High Temps Monday

# Houston Pilots: Tue. 1/24/2023





#### **Forecast Discussion**

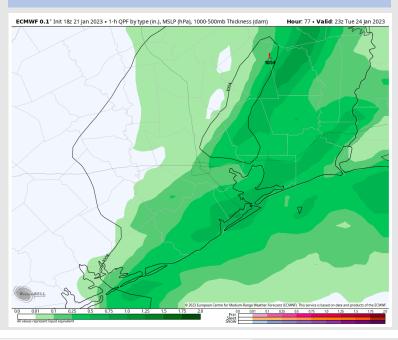
Precip: Anticipating dry conditions until about 4 AM. After 4 AM showers and thunderstorms will begin to fill in the region throughout the morning hours, with the heaviest of rain occurring from 10 AM – 7 PM. Anticipating the cold front to pass through the region by 8 PM, brining dry conditions for the late evening hours.

Wind: Sustained winds from the ENE in the AM hours will slowly begin to veer from the south by 3 PM and then WNW in the late evening towards midnight. Winds will be around 8-13 kts N of Morgan's point and 13-19 kts S of Morgan's Point during the AM hours, with increasing winds to 17-23 kts across all stations by 12 PM. For the afternoon hours (12 PM -6 PM) winds will generally stay sustained at 17-23 kts, with the strongest winds S of 37/38 where winds will be in the 25-30-kt range. After 9 PM winds will wane slightly to 15-23 kts across all stations. Wind gusts will be strongest between 1-7 PM at the 38-45 kt-range.

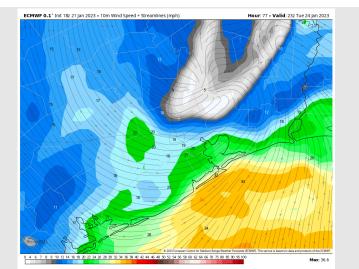
Temps: High temperatures Tuesday will be in the mid 60s F across all stations.

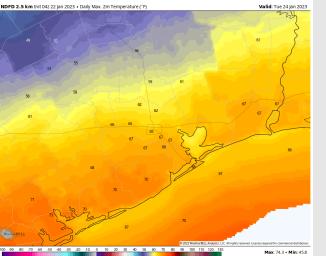
Visibility: Not anticipating a fog threat for visibility concerns, however heavy rain, especially during the 1 PM – 6 PM timeframe could reduce visibilities to less than 2 miles at times.

#### **Precip Forecast: 5 PM CT**



Wind Speed 5 PM CT



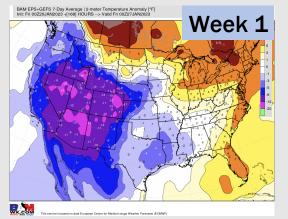


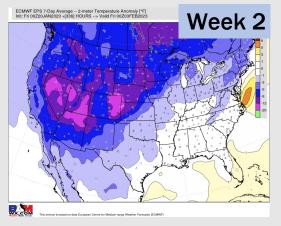
High Temps Tuesday

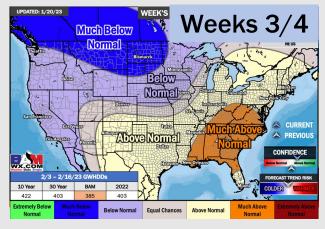
# **Houston Pilots: 1/22/23**

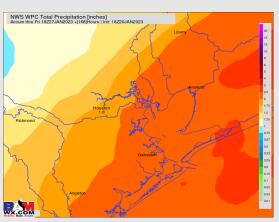


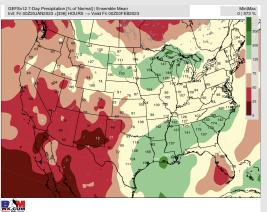


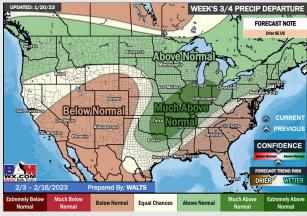












- Next rain chances come Saturday and the following Tuesday will leading to a slightly more active pattern vs average. Temps will be below normal.
- Above normal precipitation and near normal temperatures are expected for the 2 week timeframe.
- Near normal precipitation chances and above normal temperatures expected in the weeks <sup>3</sup>/<sub>4</sub> timeframe.