Houston Pilots Forecast Package

Updated: 5:00 AM CT

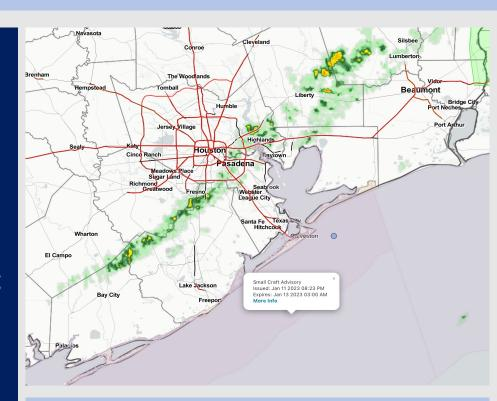
Thursday, January 12, 2023

Forecaster: Alyssa McClung



Weather Headlines

- Not anticipating a fog threat for the rest of the day and through the weekend.
- Outside the rain this morning as the front passes over the area, mainly drier days are anticipated through the weekend.
- Number of days with gusty winds look to be on the increase, with Today/Fri/Sun/Mon running the risk of the Boarding Station seeing gusts 20+ knots.
- Worth watching Monday (1/16) for increased risks of wave heights reaching at/over 5 feet.



Radar/NWS Alerts: 5:00 AM CT



As always, please do not hesitate to reach out to us with any forecast questions via the chat option on the Weather Porthole or our on-call number, (317)-560-8122 press 1 for forecast questions.

Houston Pilots Extended Range Visibility Report





Unlikely

Sunday 1/15/23

North Winds will be from the S to SSW on Sunday, but the low levels of the atmosphere look too dry to support fog. This will need to be monitored.

Above Below Normal

Tuesday 1/17/23

Confidence remains low, but not favoring fog at this time.

Above Normal Below Normal

Monday 1/16/23

Southerly winds possible for Monday with more low-level moisture available will make fog a possibility.

Above Below Normal

Chance for Reduced Visibility

Sunday AM

Sunday PM	Unlikely
Monday AM	Possible
Monday PM	Possible

Tuesday AM Unlikely

Tuesday PM Unlikely

Houston Pilots Visibility Report





Above Normal Below Normal

			Thu 6am						Thu 12pm												Fri 12am	Fri 1am	Fri 2am	Fri 3am	Fri 4am	Fri 5am	Fri 6am	Fri 7am	Fri 8am	Fri 9am	Fri 10am	Fri 11am	Fri 12pm	Fri 1pm	Fri 2pm	Fri 3pm
610 Bridge	10	10	10	10	10	10	10	10	10	10	10	10	10	10	10	10	10	10	10	10	10	10	10	10	10	10	10	10	10	10	10	10	10	10	10	10
Kinder 1	10	10	10	10	10	10	10	10	10	10	10	10	10	10	10	10	10	10	10	10	10	10	10	10	10	10	10	10	10	10	10	10	10	10	10	10
Greens Bayou	10	10	10	10	10	10	10	10	10	10	10	10	10	10	10	10	10	10	10	10	10	10	10	10	10	10	10	10	10	10	10	10	10	10	10	10
Shell Crude	10	10	10	10	10	10	10	10	10	10	10	10	10	10	10	10	10	10	10	10	10	10	10	10	10	10	10	10	10	10	10	10	10	10	10	10
Lynchburg Ferries	10	10	10	10	10	10	10	10	10	10	10	10	10	10	10	10	10	10	10	10	10	10	10	10	10	10	10	10	10	10	10	10	10	10	10	10
Exxon 3	10	10	10	10	10	10	10	10	10	10	10	10	10	10	10	10	10	10	10	10	10	10	10	10	10	10	10	10	10	10	10	10	10	10	10	10
Morgans Point	10	10	10	10	10	10	10	10	10	10	10	10	10	10	10	10	10	10	10	10	10	10	10	10	10	10	10	10	10	10	10	10	10	10	10	10
75/76	9	10	10	10	10	10	10	10	10	10	10	10	10	10	10	10	10	10	10	10	10	10	10	10	10	10	10	10	10	10	10	10	10	10	10	10
63/64	9	10	10	10	10	10	10	10	10	10	10	10	10	10	10	10	10	10	10	10	10	10	10	10	10	10	10	10	10	10	10	10	10	10	10	10
51/52	9	9	10	10	10	10	10	10	10	10	10	10	10	10	10	10	10	10	10	10	10	10	10	10	10	10	10	10	10	10	10	10	10	10	10	10
37/38	9	8	8	10	10	10	10	10	10	10	10	10	10	10	10	10	10	10	10	10	10	10	10	10	10	10	10	10	10	10	10	10	10	10	10	10
25/26	9	8	8	10	10	10	10	10	10	10	10	10	10	10	10	10	10	10	10	10	10	10	10	10	10	10	10	10	10	10	10	10	10	10	10	10
11/12	8	7	8	10	10	10	10	10	10	10	10	10	10	10	10	10	10	10	10	10	10	10	10	10	10	10	10	10	10	10	10	10	10	10	10	10
1 & 2 Bravo	8	7	7	10	10	10	10	10	10	10	10	10	10	10	10	10	10	10	10	10	10	10	10	10	10	10	10	10	10	10	10	10	10	10	10	10

Houston Pilots Wind Report







Sustained wind 13 Knots

Gusts 18 Knots

WS: 13

G:18

N

Time Knots	Thu 4am	Thu 5am	Thu 6am	Thu 7am	Thu 8am	Thu 9am	Thu 10am	Thu 11am	Thu 12pm	Thu 1pm	Thu 2pm	Thu 3pm	Thu 4pm	Thu 5pm	Thu 6pm	Thu 7pm	Thu 8pm	Thu 9pm	Thu 10pm	Thu 11pm	Fri 12am	Fri 1am	Fri 2am	Fri 3am	Fri 4am	Fri 5am	Fri 6am	Fri 7am	Fri 8am	Fri 9am	Fri 10am	Fri 11am	Fri 12pm	Fri 1pm	Fri 2pm	Fri 3pm
610 Bridge	10 27 WSW	10 25 W	9 23 WNW	12 31	14 32 NNW	14 29 NNW	14 26 NNW	14 23 NNW	13 21 NNW	14 23	14 22 NNW	14 23 NNW	12 21 NNW	12 23 NNW	10 24	11 19 NNW	10 19 NNW	10 18 NNW	10 17 NNW	9 16 NNW	9 16 NNW	9 16 N	9 15 N	9 15 N	8 16 N	8 16 N	8 15 N	7 15 N	7 13 N	8 13 N	8 12 N	8 13 NNW	8 14 NNW	9 13 NNW	9 14 NNW	9 14 NNW
Kinder 1	10 27 WSW	10 25 W	9 22 WNW	12 30	14 32 NW	14 29	14 26	14 23	13 21	14 23	14 22	14 23	12 21 NNW	12 23	10 23	11 19 NNW	10 18	10 18 NNW	10 17 NNW	9 16 NNW	9 16	9 16	9 15	9 15 N	8 16	8 16	8 15	7 15	7 13	8 14	8 12	8 13	8 14	9 13	9 14 NNW	9 14 NNW
Greens Bayou	10 25 WSW	10 25 W	9 21	11 29	14 32 NW	14 29	14 26	14 23	14 21	14 23	14 22	14 22	12 20	12 22	10 24	11 19	10 18	10 18 NNW	10 17	9 16 NNW	9 16 NNW	9	9 15	9 16 N	8 16	8 15	8 15	7 14	7 14	8 14	8 13	8 13	8 14	9 13	9	9 13 NNW
Shell Crude	9 24 WSW	10 25	9 20	10 27	13 31	14 29	14 26	14 22	14 21	14 22	14 22	14 22	13 21	12 22	10 24	11 19	10 18	10 18	10 17 NNW	9 16	9	9	9 16	9 16 N	8 16	8 16	8 15	8 15	7 14	9	8 13	9	9 14	9 13	9	9 14
Lynchburg	8 22 WSW	9 24	8 19	9 24	13 30	13 29	14 26	13 22	14 21	14 22	14 22	14 22	12 21	11 22	9 24	11 19	10 18	10 18	10 17	9 16	9 16	9 17	9 16	9	8 16	8 16	8 15 N	8 15	7 15	9 15	8 14	9 13	9 14	9 14	9 14	9 14
Exxon 3	8 21 WSW	8 23	9 19	8 20	12 30	13 29	13 26	13 22	13 22	14 22	14 22	13 23	12 22	10 22	8 23	11 19	11 19	10 18	10 18	10 17 NNW	9 17 NNW	10 18	9 17	9 18	9 18	9 17	9 17	8 16	8 16	9 15	N 9 14 N	9 13	9 14 NNW	9 14 NNW	9 14 NNW	9 14 NNW
Morgans Point	9 20 WSW	9 22 W	10 19 WNW	9 18 NW	13 29 NW	13 29	14 27	13 23	13 22	13 22	13 23	13 23	12 22	10 22	9 23	12 21	12 20	11 20	11 20	11 19 NNW	11 19 NNW	11 19	11 19	11 20	10 20	10 19	10 19	9 18	9 17 N	9 15	9 14 N	9	9 14	9 14	9 14	10 14 NNW
75/76	10 20 WSW	9 19 WSW	11 20 W	11 19	17 29 NW	16 30	16 28	15 24	14 22	14 24	13 23	12 23	13 23	12 23	11 23	14 22	14 22	14 22	13 22 NNW	13 21 NNW	13 21 NNW	13 22 N	13 22 N	14 22 N	13 22 N	13 21 N	13 21	12 20 WNW	11 18	11 16	10 15 N	10 14	10 14	9 14	10 15	10 15 NNW
63/64	10 19	9 16 WSW	11 19	14 21 WNW	19 29	18 32	17 29	16 25	15 23	15 25	13 23	11 22	15 25	13 24	11 21	15 23	15 23	15 23	15 23	15 22	15 22	15 23 N	15 23 N	15 23 N	15 23 N	15 23	15 22 W	14 21 ESE	13 19	12 17	11 15	10 15	10 15	10 15	10 15	11 15
51/52	10 17	11 16	12 19 W	14 21	18 28	19 33	18 30	16 26	16 24	16 26	15 24	14 23	14 27	15 25	12 20	16 24	16 25	16 24	16 24	16 23	16 23	16 23 N	16 24	16 24 N	16 24	N 16 23	15 23	15 21	14 19	12 17	N 11 16	11 15	11 15	11 15	11 15	11 15
37/38	10 16 W	10 15 WSW	11 19 W	12 20 WNW	17 27	19 34	19 31	17 26	17 25	17 26	17 26	16 25 NNW	14 26	17 27	15 23	17 25	17 26	17 26	17 25	17 24	17 23	17 24 N	17 24	17 24 N	17 24	17 24 S	16 23	15 21	14 19 SF	13 17	N 12 16 N	11 15	11 15	11 15 NNW	11 15	12 16
25/26	11 16	9 15 WSW	10 18	11 18 WNW	17 27	19 34	20 31	18 27	18 26	17 26	18 27	17 27	14 26	19 29	17 26	17 25	18 26	18 26	18 25	17 24	17 24	17 24	17 24	17 24	17 24	17 24	16 23	15 21	14 19	13 17	12 16 N	12 15	11 15	11 15	12 15	12 16
11/12	12 18 WSW	9 14 WSW	9 15 WSW	12 18 WNW	16 25 NW	19 34	20 32	18 28	18 27	18 27	19 28	17 27 NNW	14 26	19 31	17 27	18 26 NNW	19 27 NNW	19 26	18 26	18 25	18 24	N 18 24 N	18 24 N	N 18 24 N	18 24 NW	17 24	N 17 23 N	16 22	15 19	14 17	13 16 N	12 16	12 15	12 16 NNW	12 16	12 16 NNW
1 & 2 Bravo	13 21	11 17 WSW	11 18	15 22 W	15 25 NW	25 35	24 34	22 29	20 27	21 28	21 29	21 28	19 27	23 32	24 31	21 28	21 28	20 28	20 27	20 26	19 25	20 25 N	20 25 N	20 25 N	19 25 SW	19 24 NNE	19 24 N	17 22	16 20	15 18	13 17 N	13 16 N	12 15	12 16	13 16	13 17
	WSW	WSW	VV	W	NW	NW	MMM	NNW	NNW	MMW	NINW	NNW	NNW	MMW	MMW	NNW	NNW	NNW	N	N	N	N	N	N	SW	NNE	N	N	N	VV IN VV	N	N	NNW	NNW	MMM	NNW

Houston Pilots: Thur. 1/12/2023





Forecast Discussion

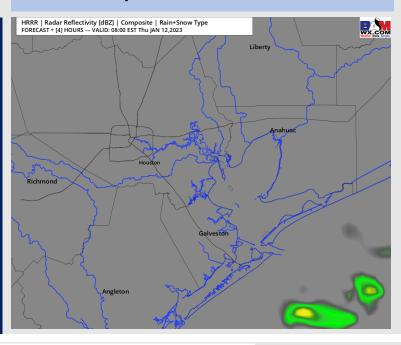
Precip: Anticipating a 40% chance for showers along the cold front that will march through the area in the 6 – 7 AM timeframe. Beyond this, we are favoring a dry day today.

Wind: Winds out of the SW this AM at 10–15 kts, gradually veering from the NW as front currently works through. After 8 AM, winds north of Morgan's Point will range remain 10 – 15 kts (even after the front pushes through) and south of Morgan's point will be more elevated at 20 – 25 kts. After 6 PM, winds will begin to calm a bit to 8 – 13 kts for all stations north of 11/12, still out of the NW. Wind gusts could reach as high as 27 kts across all stations from 9 AM – 3 PM. Wind gusts will be highest near Boarding Station, where gusts could reach 30-35 kts throughout the day.

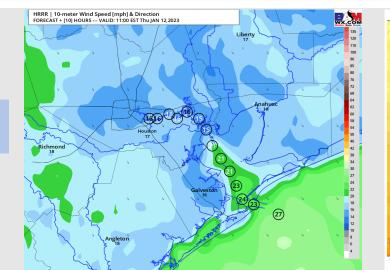
Temps: High temperatures Thursday will be in the mid 60s F across all stations.

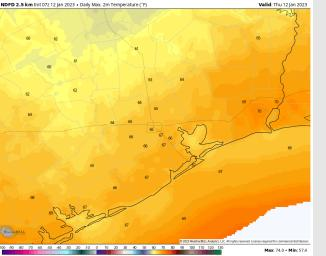
Visibility: Favoring fog to not be likely today as cold front continues to work through the area throughout the morning. Very low end risk out through 7 AM for an isolated pocket of visibility reduced to under 2 miles.

Precip Forecast: 7 AM CT



Wind Gusts 10 AM CT





High Temps Thursday

Houston Pilots: Fri. 1/13/2023





Forecast Discussion

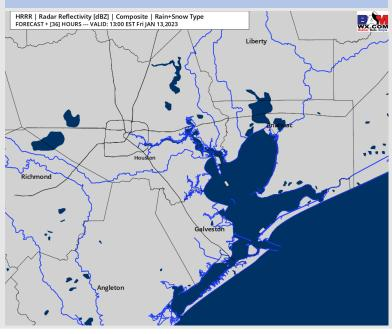
Precip: Anticipating a dry day for Friday.

Wind: Sustained winds will be from the NNW for the entire day. Winds will start most elevated in the morning, where north of Morgan's point will be 5 – 10 kts from 6 AM – 6 PM. South of Morgan's Point will be in the 9 – 16-kt range during the same timeframe. After 6 PM winds will lighten to 4 – 8 kts north of Morgan's and 8 – 15 kts south of Morgan's point. Wind gusts south of 51/52 will range from 20 – 25 kts from 1 – 6 AM.

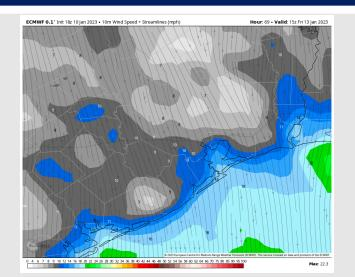
Temps: High temperatures Friday will be in the lower 60s F north of Morgan's Point and in the mid to upper 50s F south of Morgan's Point.

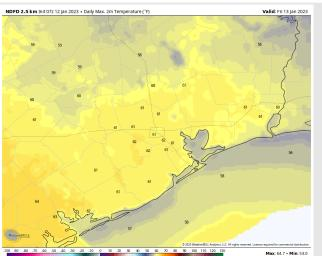
Visibility: Not anticipating any visibility concerns at this time.

Precip Forecast: 12 PM CT



Wind Speed 10 AM CT





High Temps Friday

Houston Pilots: Sat. 1/14/2023





Forecast Discussion

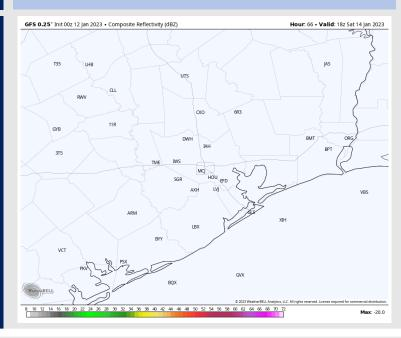
Precip: Anticipating dry conditions for the duration of Saturday.

Wind: Sustained winds for the AM period will start out of the ENE at 5 – 10kts. Winds to veer out of the S/SW by late afternoon / early evening, from 5-10kts. Wind gusts of up to 16 - 21 kts will be possible across all stations throughout the evening.

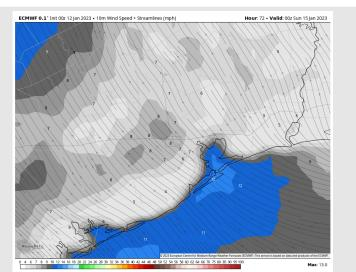
Temps: High temps Saturday in the upper 50s F and lower 60s F for all stations.

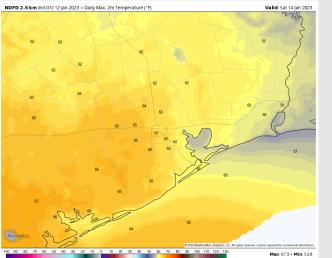
Visibility: Lower confidence in specifics, but low-end patchy fog risk will exist during evening hours.

Precip Forecast: 12 PM CT



Wind Speed 6 PM CT



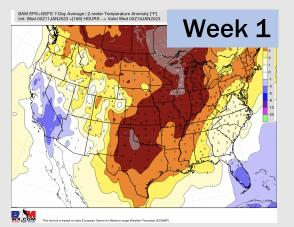


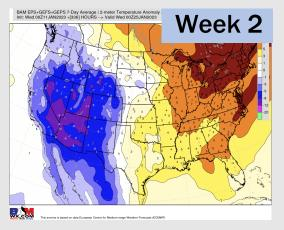
High Temps Saturday

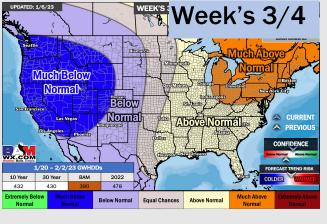
Houston Pilots: 1/12/23

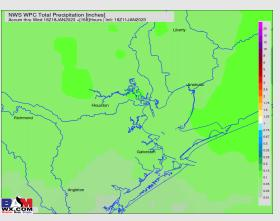


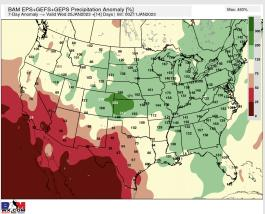


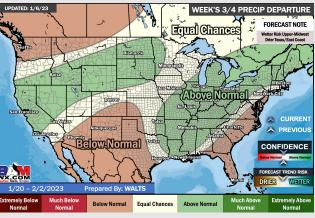












- A generally drier pattern with the best chances for precip moving forward coming Monday, and again next Wed/Thu. Temps will continue to remain above average.
- Week 2 precipitation is expected to be near normal for the week 2 timeframe.
 Temperatures are to be above normal.
- Near normal precipitation chances and warmer weather is expected in the weeks ³/₄ timeframe.