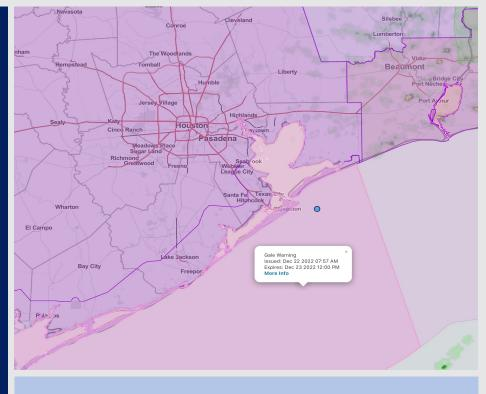
Houston Pilots Forecast Package

Thursday, December 22, 2022

Forecaster: Alyssa McClung

Weather Headlines

- Anticipating a minor chance for a light showers this afternoon but overall favoring mostly dry conditions the next couple days.
- Today and tomorrow will be breezy days with winds ranging from 15 – 30 kts. Eyeing 35 – 45 kt potential gusts late tonight into early tomorrow morning.
- The pattern ahead looks rather unfavorable for sea fog due to winds out of the NE.
- Temperatures tomorrow morning will be near to below freezing tomorrow. Temperatures will remain below average getting into the weekend.



Houston Pilots

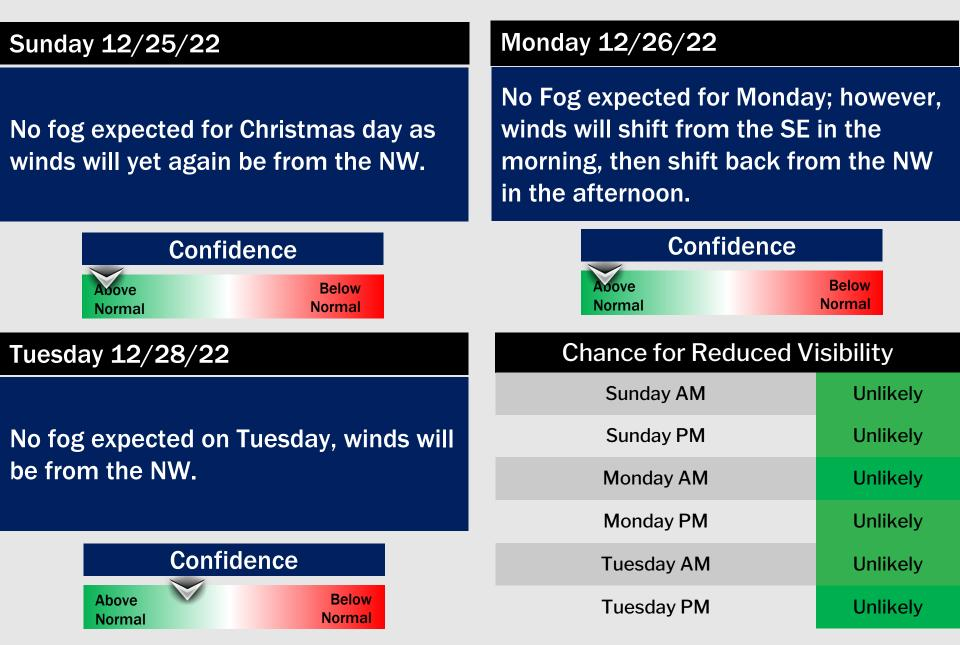
Radar/NWS Alerts: 1:45 PM CT



As always, please do not hesitate to reach out to us with any forecast questions via the chat option on the Weather Porthole or our on-call number, (317)-560-8122 press 1 for forecast questions.

Houston Pilots Extended Range Visibility Report





Houston Pilots Visibility Report



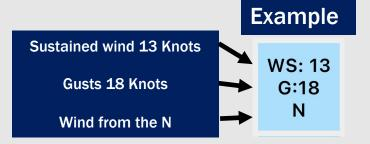


Time		Thu		Thu	Thu	Fri	Fri	Fri	Fri	Fri	Fri	Fri	Fri	Fri	Fri	Fri	Fri	Fri	Fri	Fri	Fri	Fri	Fri	Fri	Fri	Fri	Fri	Fri								
Time	11am	12pm	1pm	2pm	3pm	4pm	5pm	6pm	7pm	8pm	9pm	10pm	11pm	12am	1am	2am	3am	4am	5am	6am	7am	8am	9am	10am	11am	12pm	1pm	2pm	3pm	4pm	5pm	6pm	7pm	8pm	9pm	10pm
610 Bridge	9	10	10	10	10	10	10	10	10	10	10	10	10	10	10	10	10	10	10	10	10	10	10	10	10	10	10	10	10	10	10	10	10	10	10	10
Kinder 1	9	10	10	10	10	10	10	10	10	10	10	10	10	10	10	10	10	10	10	10	10	10	10	10	10	10	10	10	10	10	10	10	10	10	10	10
Greens Bayou	9	10	10	10	10	10	10	10	10	10	10	10	10	10	10	10	10	10	10	10	10	10	10	10	10	10	10	10	10	10	10	10	10	10	10	10
Shell Crude	9	10	10	10	10	10	10	10	10	10	10	10	10	10	10	10	10	10	10	10	10	10	10	10	10	10	10	10	10	10	10	10	10	10	10	10
Lynchburg Ferries	9	10	10	10	10	10	10	10	10	10	10	10	10	10	10	10	10	10	10	10	10	10	10	10	10	10	10	10	10	10	10	10	10	10	10	10
Exxon 3	8	10	10	10	10	10	10	10	10	10	10	10	10	10	10	10	10	10	10	10	10	10	10	10	10	10	10	10	10	10	10	10	10	10	10	10
Morgans Point	8	9	10	10	10	10	10	10	10	10	10	10	10	10	10	10	10	10	10	10	10	10	10	10	10	10	10	10	10	10	10	10	10	10	10	10
75/76	8	9	10	10	10	10	10	10	10	10	10	10	10	10	10	10	10	10	10	10	10	10	10	10	10	10	10	10	10	10	10	10	10	10	10	10
63/64	8	8	9	10	10	10	10	10	10	10	10	10	10	10	10	10	10	10	10	10	10	10	10	10	10	10	10	10	10	10	10	10	10	10	10	10
51/52	8	8	9	10	10	10	10	10	10	10	10	10	10	10	10	10	10	10	10	10	10	10	10	10	10	10	10	10	10	10	10	10	10	10	10	10
37/38	8	8	9	9	10	10	10	10	10	10	10	10	10	10	10	10	10	10	10	10	10	10	10	10	10	10	10	10	10	10	10	10	10	10	10	10
25/26	8	8	9	9	10	10	10	10	10	10	10	10	10	10	10	10	10	10	10	10	10	10	10	10	10	10	10	10	10	10	10	10	10	10	10	10
11/12	8	8	9	9	10	10	10	10	10	10	10	10	10	10	10	10	10	10	10	10	10	10	10	10	10	10	10	10	10	10	10	10	10	10	10	10
1 & 2 Bravo	8	8	8	8	10	10	10	10	10	10	10	10	10	10	10	10	10	10	10	10	10	10	10	10	10	10	10	10	10	10	10	10	10	10	10	10

Houston Pilots Wind Report







Time	Thu	Thu	Thu	Thu	Thu	Thu	Thu	Thu	Thu	Thu	Thu	Thu	Thu	Fri	Fri	Fri																				
Knots	11am	12pm	1pm	2pm	3pm	4pm	5pm	6pm	7pm	8pm	9pm	10pm	11pm	12am	1am	2am	3am	4am	5am	6am	7am	8am	9am	10am	11am	12pm	1pm	2pm	3pm	4pm	5pm	6pm	7pm	8pm	9pm	10pm
610 Bridge	3	5	9	9	17	17	16	17	16	17	17	17	16	16	15	14	14	14	14	14	14	14	15	15	14	14	14	14	13	13	13	11	10	10	9	9
	9	12	16	19	27	30	30	31	32	32	32	32	31	30	29	24	24	23	22	21	21	21	22	21	20	19	19	19	18	18	17	16	16	14	13	14
	SW	NW	NW	WNW	NNW	N	N	N	N	N	N	N	N	N	N	N	N	N	N	N	N	N	N	N	N	N	N	N	N	N						
Kinder 1	3	5	9	9	17	17	16	17	16	17	17	17	17	16	16	14	14	14	14	14	14	14	15	15	14	14	14	14	13	13	12	10	10	9	8	8
	8	11	16	19	27	30	30	31	32	32	32	32	32	30	29	24	24	23	22	21	21	21	21	21	19	18	18	18	17	17	17	16	16	14	13	14
	SW	NW	NW	WNW	NNW	N	N	N	N	N	N	N	N	N	N	N	N	N	N	N	N	N	N	N	N	N	N	N	N							
Greens Bayou	2 8 W	5 7 NW	8 16 NW	10 20 WNW	17 27 NNW	18 30 NNW	17 30 NNW	17 31 NNW	17 32 NNW	17 32 NNW	18 32 NNW	18 32 NNW	18 31 N	18 30 N	17 29 N	14 24 N	14 24 N	14 23 N	14 22 N	14 21 N	14 21 N	14 21 N	15 21 N	15 20 N	15 19 N	14 18 N	14 18 N	14 18 N	13 17 N	13 17 N	13 17 N	11 16 N	10 16 N	9 14 N	8 13 N	9 14 N
Shell Crude	2	4	8	9	17	17	17	18	17	17	18	18	18	18	17	15	15	15	15	15	15	15	16	15	15	15	15	15	14	14	13	12	11	10	9	10
	7	7	16	19	28	30	31	32	33	32	32	32	32	31	29	24	24	23	23	22	21	21	21	21	19	18	18	18	18	17	17	16	16	14	13	14
	WNW	NW	NW	WNW	NNW	N	N	N	N	N	N	N	N	N	N	N	N	N	N	N	N	N	N	N	N	N	N	N	N							
Lynchburg Ferries	1 7 NW	4 7 NW	7 16 NW	9 20 WNW	17 28 NNW	18 30 NNW	17 31 NNW	18 32 NNW	18 33 NNW	18 32 NNW	19 32 NNW	19 33 NNW	19 32 N	19 31 N	18 29 N	17 25 N	17 25 N	16 24 N	16 23 N	16 23 N	16 22 N	16 22 N	16 21 N	16 20 N	15 19 N	15 18 N	15 18 N	15 18 N	15 18 N	14 17 N	13 17 N	13 17 N	12 16 N	12 15 N	11 15 N	11 15 N
Exxon 3	3	3	7	8	16	19	20	21	20	21	20	21	21	21	21	18	17	17	17	17	17	17	17	17	15	15	15	15	15	14	14	13	13	12	12	12
	3	7	15	19	27	30	32	33	34	34	33	33	33	32	31	26	26	25	25	23	23	23	21	21	20	19	19	19	18	18	17	17	17	16	16	16
	NNW	NNW	NW	NW	NW	NNW	N	N	N	N	N	N	N	N	N	N	N	N	N	N	N	N	N	N	N	N	N	N	N	N						
Morgans Point	4 4 NNW	3 7 N	8 15 NW	10 18 NW	13 21 NW	27 31 NNW	29 34 NNW	29 35 NNW	29 35 NNW	30 36 NNW	29 36 NNW	29 36 NNW	28 35 N	28 35 N	28 33 N	20 29 N	19 28 N	18 28 N	18 27 N	18 26 N	18 25 N	17 24 N	17 23 N	17 22 N	17 20 N	16 20 N	16 19 N	15 19 N	15 19 N	15 19 N	14 18 N	14 18 N	13 18 N	13 18 N	13 17 N	13 18 N
75/76	5	4	10	11	14	29	31	30	31	32	31	31	31	30	30	22	21	20	20	20	19	19	19	18	17	17	17	17	16	16	16	15	15	15	15	15
	5	6	15	18	21	33	35	35	36	37	36	37	36	36	34	29	29	28	28	27	26	25	24	23	22	21	20	20	20	19	19	19	19	18	18	18
	N	N	NW	NW	NW	NNW	N	N	N	N	N	N	N	N	N	N	N	N	N	N	N	N	N	N	N	N	N	N	N	N						
63/64	7	5	12	12	14	29	32	31	32	32	31	31	31	31	30	23	23	22	21	21	21	20	20	19	19	18	17	17	17	17	17	16	16	16	16	16
	7	5	15	19	21	33	36	35	36	37	36	37	36	36	35	29	29	29	28	27	27	26	25	24	23	22	21	21	20	20	20	20	19	19	19	19
	N	NNW	NNW	NW	NW	NNW	N	N	N	N	N	N	N	N	N	N	N	N	N	N	N	N	N	N	N	N	N	N	NNW	NW						
51/52	7	6	13	11	14	30	33	31	33	32	32	32	32	32	32	24	24	23	22	22	22	21	21	20	19	19	18	18	17	17	17	17	17	17	17	17
	7	6	15	18	21	35	37	35	37	36	36	37	36	37	35	30	30	29	28	28	27	26	26	24	23	22	21	21	21	20	20	20	20	19	19	19
	N	NNW	NNW	NW	NW	NNW	N	N	N	N	N	N	N	N	N	N	N	N	N	N	N	N	N	N	N	N	N	N	N	N						
37/38	8	7	13	11	13	32	34	32	33	32	32	32	33	32	32	25	24	24	23	23	23	22	22	21	20	19	19	18	18	17	17	17	17	17	17	17
	8	7	14	19	21	37	38	36	37	36	36	37	36	36	36	30	30	29	29	28	27	27	26	25	24	23	22	22	21	21	20	20	20	19	19	19
	N	NNW	NNW	NW	NW	NNW	N	N	N	N	N	N	N	N	N	N	N	N	N	N	N	N	N	N	N	N	N	NNE	N	N						
25/26	8 8 N	7 7 N	13 13 NNW	11 19 NW	13 20 NNW		34 38 NNW	32 36 NNW	33 37 NNW	32 36 NNW	32 36 NNW	32 37 NNW	33 36 N	32 36 N	32 36 N	25 31 N	24 30 N	24 30 N	23 29 N	23 28 N	23 28 N	22 27 N	22 26 N	21 25 N	20 24 N	20 23 N	19 23 N	18 22 N	18 21 N	18 21 N	17 20 N	17 20 N	17 19 N	17 19 NE	17 20 N	17 20 N
11/12	8 8 NNW	7 7 NNW	12 13 NNW	13 19 NW	14 20 NNW		34 38 NNW	32 37 NNW	33 38 NNW	32 37 NNW	32 36 NNW	32 36 NNW	33 37 N	32 36 N	32 35 N	26 31 N	25 31 N	25 30 N	24 30 N	24 29 N	24 28 N	23 27 N	23 26 N	22 25 N	21 24 N	20 24 N	20 23 N	19 23 N	19 22 N	18 21 N	18 21 N	18 20 N	18 20 E	18 20 N	18 20 N	18 20 N
1 & 2 Bravo	7	9	12	18	16	24	34	33	34	35	33	33	33	31	30	27	26	26	25	25	24	24	23	22	21	21	20	20	19	19	19	19	18	18	19	18
	7	9	12	20	21	29	39	37	38	39	37	37	37	36	35	31	31	30	30	29	29	28	26	25	24	23	23	23	22	21	21	21	20	20	21	21
	N	NW	NW	NNW	NW	NNW	N	N	N	N	N	N	N	N	N	N	N	N	N	N	N	N	N	N	N	N	SSE	N	N	N						

Houston Pilots: Thur. 12/22/2022



Forecast Discussion

7 PM CT

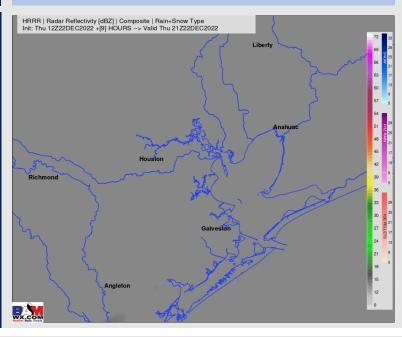
Precip: A 10% chance for a light shower will be possible until 3 PM. After 3 PM, expecting dry conditions throughout the evening

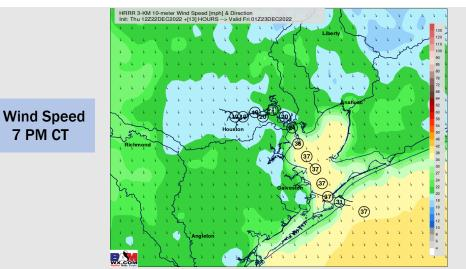
Wind: Winds will continue out of the N around 16 – 21 kts N of Morgan's Point, and 20 – 28 kts S of Morgan's. Winds will remain at respective speeds for the rest of the afternoon and evening. Wind gusts in the afternoon hours from 4 PM through midnight can range from 35 – 45+ kts . This will be a gusty day.

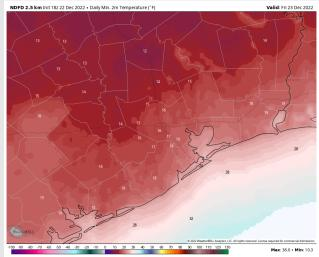
Temps: Low temps tomorrow AM will be in the upper 20s F and in the upper teens for all other stations.

Visibility: Not anticipating visibility concerns the rest of the evening.

Precip Forecast: 3 PM CT







Low Temps Friday AM

Houston Pilots: Fri. 12/23/2022



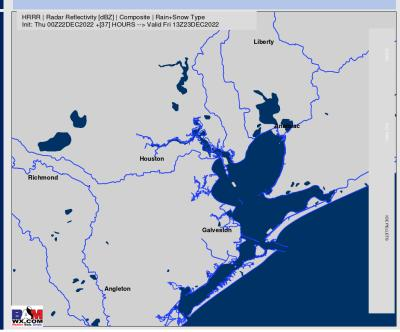
Forecast Discussion

Precip: Anticipating dry conditions Friday.

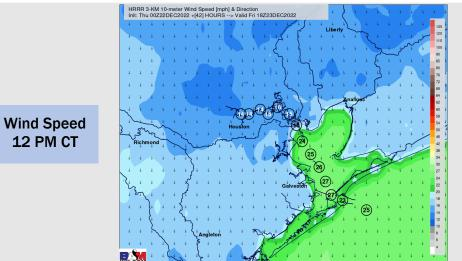
Wind: Sustained winds from the North for the entire day will slowly decrease as the day goes on across all stations. At 6 AM winds N of Morgan's Point will be 10 - 17 kts and S of Morgan's Point will be 17 - 26 kts. From 6 AM to 6 PM winds across all stations will decrease slightly to 8 - 12 kts N of Morgan's Point and 14 - 20 kts S of Morgan's Point and remain as such for the rest of the evening. Wind gusts at the Boarding station could be up to 40 kts in the early morning (12 - 5 AM). Otherwise, gusts can range from 25 - 30 kts across all stations until 2 PM.

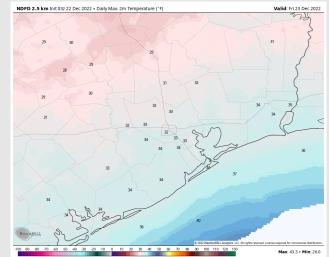
Temps: Well below average temperatures Friday will be in the mid to low 30s F across all stations.

Precip Forecast: 7 AM CT



Visibility: Not anticipating any visibility concerns.





High Temps Friday

Houston Pilots: Sat. 12/24/2022



Forecast Discussion

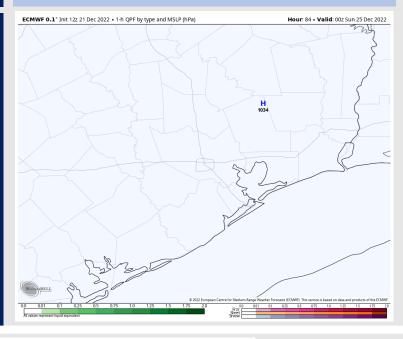
Precip Forecast: 6 PM CT

Precip: Anticipating dry conditions all day Saturday.
Wind: Winds continue out of the NW throughout the entire day Saturday. Early Saturday AM winds anticipating sustained winds of 10-19 kts for all stations. After 7 AM, winds will

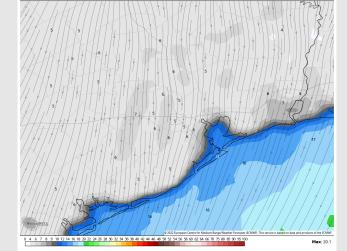
gradually decrease throughout the day to 4-9 kts for all stations.

Temps: High temps Saturday in the lower 40s F for all stations.

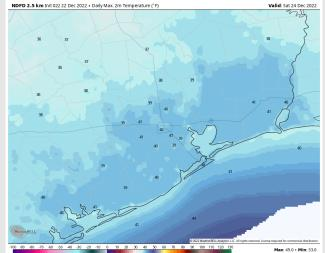
Visibility: Not anticipating any visibility concerns at this time.



Wind Speed 8 PM CT



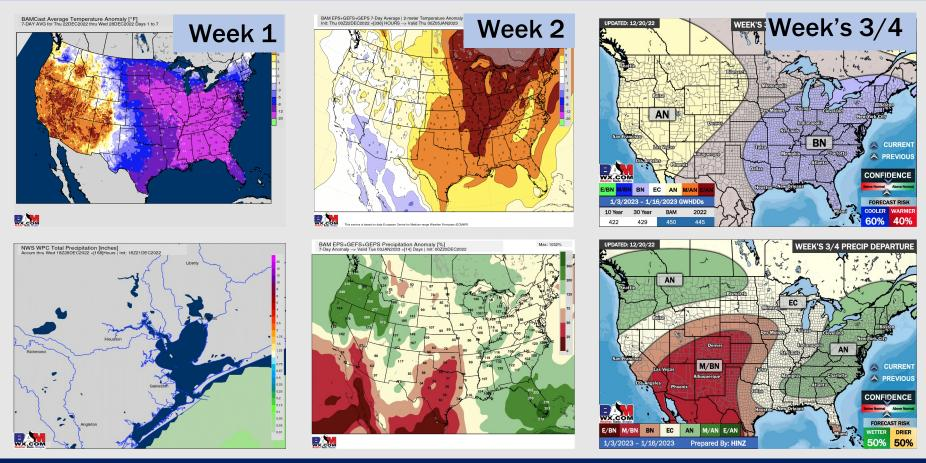
ur: 86 • Valid: 02z Sun 25 Dec 202



Low Temps Thursday AM

Houston Pilots: 12/21/22





- An overall dry forecast is expected the next several days. Temperatures to remain much below normal.
- Week 2 precipitation is expected to be at/ below normal for the week 2 timeframe.
 Temperatures are to be above normal.
- \blacktriangleright Below normal moisture and cooler weather is expected in the weeks $\frac{3}{4}$ timeframe.