# Houston Pilots Forecast Package Houston Pilots

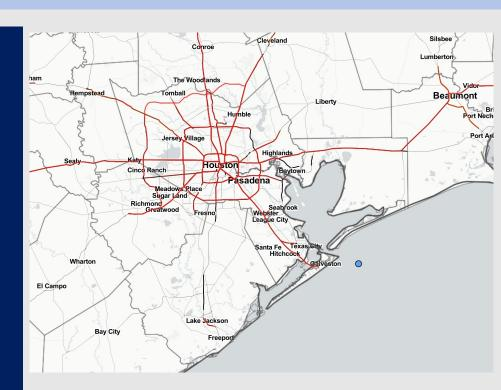
Updated: 3:50 PM CT

Saturday, November 5, 2022

Forecaster: Alyssa McClung

## **Weather Headlines**

- Anticipating scattered chances for showers/storms over the next few days.
- No direct tropical activity is favored in SE TX over the next 7-10 days.
- Sustained winds will begin to veer out of the SE this evening and continue the next few days.
- Anticipating areas of patchy dense fog to be possible between 3AM-CST to 12PM-CST. View visibility slide for more details.



Radar/ NWS Alerts: 3:50 PM CT



As always, please do not hesitate to reach out to us with any forecast questions via the chat option on the Weather Porthole or our on-call number, (317)-560-8122 press 1 for forecast questions.

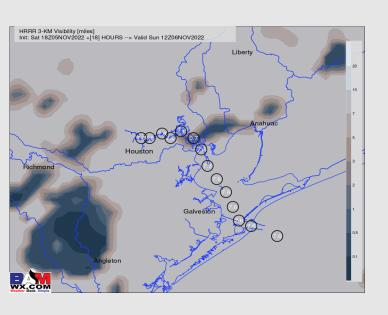
# **Houston Pilots Visibility Report**

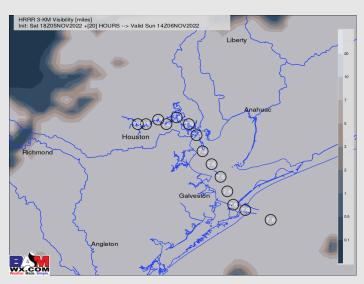





### 6 AM-CST SUN Visibility (miles) 8 AM-CST SUN Visibility (miles)

#### Confidence







#### **Reduced Visibility Threat**

3 AM SUN ~ 12 PM SUN

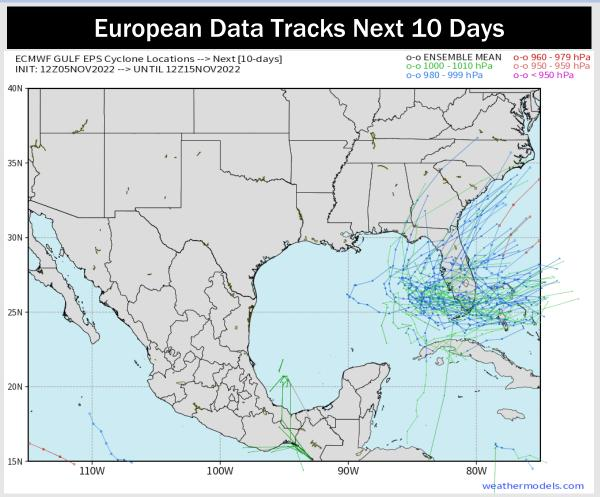
Low to Medium

- Majority of data continues to suggest areas of fog, with greatest widespread risk to the West and North of Galv. Bay.
- While model/application may be a bit aggressive with this setup, localized areas of patchy fog with visibilities less than < .5 mi will be possible for stations North of Morgan's Point.
- Lower confidence still exists on how long patchy reduced visibility/fog can linger Sunday morning, but favoring areas of reduced visibility to recede no later than 12PM-CST.
- Widespread fog risk may be possible Monday AM.

### **Houston Pilots Extended Range Tropical Report**







There are no tropical threats anticipated for SE TX over the next 7-10 days.



# **Houston Pilots Visibility Report**







Time	11-05- 2022 Sat 2 2pm				11-05- 022 Sat 2 6pm			022 Sat 2	11-05- 2022 Sat : 10pm		11-06- 022 Sun 2 12am		11-06- 022 Sun 1am	11-06- 2022 Sun 2 2am	11-06- 2022 Sun : 3am	2022 Sun 4am	2022 Sun : 5am	2022 Sun 6am	71-06- 2022 Sun 7am	2022 Sun 3 8am	2022 Sun 9am	2022 Sun 10am	2022 Sun 11am	11-06- 2022 Sun 12pm	11-06- 2022 Sun 1pm	2022 Sun 2pm	2022 Sun 3pm	11-06- 2022 Sun 4pm	2022 Sun 5pm	2022 Sun 6pm	2022 Sun 2 7pm	2022 Sun 8pm	11-06- 2022 Sun 2 9pm	2022 Sun 10pm	2022 Sun 11pm	2022 Mon 12am
Houston Pilots N - 610 Bridge	10.000	10.000	10.000	10.000	10.000	10.000	10.000	10.000	10.000	10.000	10.000	10.000	9.731	9.380	8.638	10.000	10.000	10.000	7.919	9.033	10.000	10.000	10.000	10.000	10.000	10.000	10.000	10.000	10.000	10.000	10.000	10.000	8.988	6.964	5.930	4.931
Houston Pilots M - Kinder 1	10.000	10.000	10.000	10.000	10.000	10.000	10.000	10.000	10.000	10.000	10.000	10.000	9.731	9.380	8.638	10.000	10.000	10.000	7.940	9.033	10.000	10.000	10.000	10.000	10.000	10.000	10.000	10.000	10.000	10.000	10.000	10.000	8.988	7.212	6.449	5.745
Houston Pilots L - Greens Bayou	10.000	10.000	10.000	10.000	10.000	10.000	10.000	10.000	10.000	10.000	10.000	10.000	9.731	9.380	8.638	10.000	10.000	10.000	7.966	9.033	10.000	10.000	10.000	10.000	10.000	10.000	10.000	10.000	10.000	10.000	10.000	10.000	8.988	7.573	7.146	6.752
Houston Pilots K - Shell Crude	10.000	10.000	10.000	10.000	10.000	10.000	10.000	10.000	10.000	10.000	10.000	9.823	9.731	9.217	8.608	10.000	10.000	10.000	7.999	9.033	10.000	10.000	10.000	10.000	10.000	10.000	10.000	10.000	10.000	10.000	10.000	10.000	8.988	8.033	8.033	8.033
Houston Pilots J - Lynchburg Ferries	10.000	10.000	10.000	10.000	10.000	10.000	10.000	10.000	10.000	10.000	10.000	9.122	9.667	8.987	8.471	10.000	10.000	10.000	7.999	9.033	10.000	10.000	10.000	10.000	10.000	10.000	10.000	10.000	10.000	10.000	10.000	10.000	8.988	8.033	8.033	8.033
Houston Pilots I - Exxon 3	10.000	10.000	10.000	10.000	10.000	10.000	10.000	10.000	10.000	10.000	10.000	8.770	9.088	8.771	8.004	10.000	10.000	10.000	7.999	9.459	10.000	10.000	10.000	10.000	10.000	10.000	10.000	10.000	10.000	10.000	10.000	10.000	8.988	8.033	8.033	8.033
Houston Pilots H - Morgans Point	10.000	10.000	10.000	10.000	10.000	10.000	10.000	10.000	10.000	10.000	10.000	8.979	8.405	8.178	7.772	10.000	10.000	10.000	7.999	9.459	10.000	10.000	10.000	10.000	10.000	10.000	10.000	10.000	10.000	10.000	10.000	10.000	8.988	8.033	8.033	8.748
Houston Pilots G - 75/76	10.000	10.000	10.000	10.000	10.000	10.000	10.000	10.000	10.000	10.000	10.000	8.689	8.405	8.095	7.583	10.000	10.000	10.000	7.999	9.459	10.000	10.000	10.000	10.000	10.000	10.000	10.000	10.000	10.000	10.000	10.000	10.000	8.988	8.033	8.033	8.988
Houston Pilots F - 63/64	10.000	10.000	10.000	10.000	10.000	10.000	10.000	10.000	10.000	10.000	10.000	8.627	8.405	8.095	7.581	10.000	10.000	10.000	7.999	9.459	10.000	10.000	10.000	10.000	10.000	10.000	10.000	10.000	10.000	10.000	10.000	10.000	8.988	8.033	8.033	8.988
Houston Pilots E - 51/52	10.000	10.000	10.000	10.000	10.000	10.000	10.000	10.000	10.000	10.000	10.000	8.530	8.308	7.989	7.581	10.000	10.000	10.000	9.033	9.701	10.000	10.000	10.000	10.000	10.000	10.000	10.000	10.000	10.000	10.000	10.000	10.000	8.988	8.033	8.033	8.988
Houston Pilots D - 37/38	10.000	10.000	10.000	10.000	10.000	10.000	10.000	10.000	10.000	10.000	9.328	8.495	8.077	7.761	7.596	10.000	10.000	10.000	9.033	9.701	10.000	10.000	10.000	10.000	10.000	10.000	10.000	10.000	10.000	10.000	10.000	10.000	8.765	8.033	8.033	8.988
Houston Pilots C - 25/26	10.000	10.000	10.000	10.000	10.000	10.000	10.000	10.000	10.000	10.000	9.442	8.606	8.213	7.907	7.669	10.000	10.000	10.000	9.033	9.701	10.000	10.000	10.000	10.000	10.000	10.000	10.000	10.000	10.000	10.000	10.000	10.000	8.033	8.033	8.686	8.988
Houston Pilots B - 11/12	10.000	10.000	10.000	10.000	10.000	10.000	10.000	10.000	10.000	10.000	9.442	8.606	8.220	8.022	7.689	10.000	10.000	10.000	9.033	9.701	10.000	10.000	10.000	10.000	10.000	10.000	10.000	10.000	10.000	10.000	10.000	10.000	8.033	8.033	8.988	8.988
Houston Pilots A - 1 & 2 Bravo	10.000	10.000	10.000	10.000	10.000	10.000	10.000	10.000	10.000	9.902	9.338	8.582	8.207	7.888	7.586	9.038	9.109	9.143	8.554	9.236	9.548	9.548	9.548	9.548	9.289	9.289	9.050	9.050	9.050	9.064	9.583	9.583	8.033	8.033	8.988	8.988

# **Houston Pilots Wind Report**







Sustained wind 13 Knots

Gusts 18 Knots

WS: 13

G:18

N

Time Knots		11-05- 2022 Sat 3pm	11-05- 2022 Sat 4pm	11-05- 2022 Sat 5pm	11-05- 2022 Sat 6pm			11-05- 2022 Sat 9pm	11-05- 2022 Sat 10pm	11-05- 2022 Sat 11pm				11-06- 2022 Sun 2am	11-06- 2022 Sun 3am			11-06- 2022 Sun 6am	11-06- 2022 Sun 7am	11-06- 2022 Sun 8am			11-06- 2022 Sun 11am	11-06- 2022 Sun 12pm	11-06- 2022 Sun 1pm				11-06- 2022 Sun 5pm	11-06- 2022 Sun 6pm	11-06- 2022 Sun 7pm			11-06- 2022 Sun 10pm	11-06- 2022 Sun 11pm	11-07- 2022 Mon 12am
Houston Pilots N - 610 Bridge	WS: 3 G:4 NNE	WS: 3 G:4 NE	WS: 3 G:4 E	WS: 4 G:5 ESE	WS: 3 G:4 ESE	WS: 3 G:6 SE	WS: 3 G:7 SE	WS: 2 G:6 SSE	WS: 2 G:7 SSE	WS: 2 G:8 SE	WS: 3 G:8 ESE	WS: 2 G:6 NE	WS: 2 G:5 NE	WS: 2 G:5 ENE	WS: 3 G:5 E	WS: 1 G:2 ENE	WS: 2 G:3 ENE	WS: 2 G:2 ENE	WS: 3 G:3 ENE	WS: 3 G:4 E	WS: 3 G:5 ESE	WS: 4 G:6 SE	WS: 4 G:9 SE	WS: 5 G:10 SSE	WS: 6 G:10 SE	WS: 7 G:11 SE	WS: 6 G:11 SE	WS: 7 G:12 SE	WS: 7 G:11 SE	WS: 6 G:11 SE	WS: 6 G:10 SE	WS: 5 G:10 SE	WS: 5 G:9 SE	WS: 4 G:9 SE	WS: 4 G:9 SE	WS: 4 G:8 SE
Houston Pilots M - Kinder 1	WS: 3 G:4 NNE	WS: 3 G:4 NE	WS: 3 G:4 E	WS: 4 G:5 ESE	WS: 3 G:3 ESE	WS: 3 G:6 SE	WS: 3 G:7 SE	WS: 1 G:6 SSE	WS: 2 G:7 SSE	WS: 2 G:7 SE	WS: 3 G:8 ESE	WS: 2 G:6 NE	WS: 2 G:5 NE	WS: 2 G:5 ENE	WS: 2 G:5 E	WS: 1 G:2 ENE	WS: 2 G:3 ENE	WS: 2 G:3 ENE	WS: 3 G:3 ENE	WS: 3 G:4 E	WS: 3 G:5 ESE	WS: 4 G:7 SE	WS: 4 G:9 SE	WS: 5 G:10 SE	WS: 6 G:10 SE	WS: 7 G:11 SE	WS: 6 G:11 SE	WS: 7 G:12 SE	WS: 7 G:11 SE	WS: 6 G:10 SE	WS: 5 G:10 SE	WS: 5 G:9 SE	WS: 5 G:9 SE	WS: 5 G:9 SE	WS: 4 G:8 SE	WS: 4 G:8 SE
Houston Pilots L - Greens Bayou	WS: 3 G:4 NE	WS: 3 G:4 NE	WS: 3 G:4 E	WS: 4 G:5 ESE	WS: 2 G:3 ESE	WS: 3 G:5 SE	WS: 3 G:6 SSE	WS: 1 G:5 S	WS: 2 G:6 SSE	WS: 2 G:7 SE	WS: 3 G:7 ESE	WS: 2 G:5 NE	WS: 2 G:5 NE	WS: 3 G:6 ENE	WS: 2 G:5 E	WS: 2 G:2 ENE	WS: 2 G:3 ENE	WS: 2 G:3 ENE	WS: 3 G:4 ENE	WS: 3 G:4 E	WS: 4 G:5 ESE	WS: 4 G:7 ESE	WS: 5 G:9 SE	WS: 6 G:11 SE	WS: 6 G:11 SE	WS: 7 G:11 SE	WS: 6 G:11 SE	WS: 7 G:12 SE	WS: 7 G:11 SE	WS: 6 G:10 SE	WS: 5 G:9 SE	WS: 5 G:9 SE	WS: 5 G:9 SE	WS: 5 G:9 SE	WS: 4 G:8 SE	WS: 4 G:8 SE
Houston Pilots K - Shell Crude	WS: 3 G:4 NNE	WS: 3 G:4 NE	WS: 3 G:4 E	WS: 3 G:5 ESE	WS: 2 G:3 ESE	WS: 3 G:4 SE	WS: 3 G:7 SSE	WS: 1 G:5 S	WS: 2 G:7 SE	WS: 2 G:7 ESE	WS: 3 G:7 E	WS: 2 G:6 ENE	WS: 2 G:5 NNE	WS: 3 G:6 ENE	WS: 2 G:5 ENE	WS: 1 G:2 ENE	WS: 2 G:3 ENE	WS: 2 G:3 ENE	WS: 3 G:4 ENE	WS: 3 G:4 E	WS: 4 G:5 ESE	WS: 4 G:7 ESE	WS: 5 G:9 SE	WS: 6 G:11 SE	WS: 7 G:11 SE	WS: 7 G:11 SE	WS: 7 G:11 SE	WS: 7 G:11 SE	WS: 7 G:11 SE	WS: 6 G:10 SE	WS: 5 G:9 SE	WS: 5 G:9 SE	WS: 5 G:9 SE	WS: 5 G:9 SE	WS: 4 G:8 SE	WS: 4 G:8 SE
Houston Pilots J - Lynchburg Ferries	WS: 3 G:4 NNE	WS: 3 G:4 NE	WS: 3 G:4 E	WS: 3 G:5 ESE	WS: 2 G:3 ESE	WS: 2 G:3 SSE	WS: 4 G:6 SSE	WS: 1 G:5 S	WS: 2 G:7 SE	WS: 3 G:7 ESE	WS: 3 G:7 ESE	WS: 2 G:6 ENE	WS: 2 G:5 NE	WS: 3 G:6 ENE	WS: 2 G:6 E	WS: 2 G:2 ENE	WS: 2 G:3 ENE	WS: 2 G:3 ENE	WS: 3 G:4 ENE	WS: 3 G:4 E	WS: 4 G:6 ESE	WS: 4 G:7 ESE	WS: 5 G:9 SE	WS: 6 G:11 SE	WS: 7 G:11 SE	WS: 7 G:11 SE	WS: 7 G:11 SE	WS: 8 G:11 SE	WS: 7 G:11 SE	WS: 6 G:10 SE	WS: 6 G:9 SE	WS: 5 G:9 SE	WS: 5 G:9 SE	WS: 5 G:9 SE	WS: 5 G:9 SE	WS: 5 G:9 SE
Houston Pilots I - Exxon 3	WS: 3 G:4 NNE	WS: 3 G:4 NE	WS: 2 G:4 E	WS: 3 G:5 ESE	WS: 1 G:4 E	WS: 2 G:3 SSE	WS: 4 G:6 SSE	WS: 2 G:6 SSE	WS: 4 G:9 SE	WS: 3 G:8 ESE	WS: 4 G:7 ESE	WS: 3 G:7 E	WS: 2 G:5 NE	WS: 3 G:5 ENE	WS: 3 G:6 E	WS: 2 G:3 ENE	WS: 2 G:4 ENE	WS: 2 G:4 ENE	WS: 3 G:4 ENE	WS: 4 G:5 E	WS: 4 G:6 ESE	WS: 4 G:7 SE	WS: 5 G:9 SE	WS: 6 G:11 SSE	WS: 7 G:11 SE	WS: 8 G:11 SE	WS: 8 G:12 SE	WS: 8 G:11 SE	WS: 7 G:11 SE	WS: 6 G:10 SE	WS: 6 G:10 SE	WS: 6 G:9 SE	WS: 5 G:9 SE	WS: 5 G:9 SE	WS: 5 G:9 SE	WS: 5 G:9 SE
Houston Pilots H - Morgans Point	WS: 4 G:5 NNE	WS: 4 G:5 ENE	WS: 4 G:5 E	WS: 3 G:6 E	WS: 1 G:5 E	WS: 3 G:4 SSE	WS: 5 G:7 SSE	WS: 5 G:8 SE	WS: 6 G:10 SE	WS: 6 G:10 SE	WS: 5 G:8 ESE	WS: 5 G:9 ESE	WS: 4 G:5 E	WS: 4 G:5 ENE	WS: 4 G:6 E	WS: 2 G:4 ENE	WS: 3 G:4 ENE	WS: 3 G:4 ENE	WS: 3 G:5 E	WS: 4 G:6 E	WS: 4 G:6 ESE	WS: 5 G:8 SE	WS: 6 G:9 SE	WS: 6 G:11 SSE	WS: 7 G:11 SE	WS: 8 G:12 SE	WS: 8 G:12 SE	WS: 8 G:11 SE	WS: 8 G:11 SE	WS: 7 G:11 SE	WS: 6 G:10 SE	WS: 6 G:10 SE	WS: 6 G:10 SE	WS: 6 G:10 SE	WS: 6 G:10 SE	WS: 6 G:10 SE
Houston Pilots G - 75/76	WS: 4 G:7 NE	WS: 5 G:6 E	WS: 5 G:7 E	WS: 2 G:6 E	WS: 2 G:5 ESE	WS: 3 G:4 SSE	WS: 7 G:8 SE	WS: 8 G:10 ESE	WS: 8 G:11 ESE	WS: 8 G:11 SE	WS: 7 G:10 SE	WS: 8 G:10 SE	WS: 5 G:7 ESE	WS: 5 G:6 E	WS: 5 G:7 E	WS: 3 G:4 E	WS: 4 G:5 E	WS: 4 G:5 ENE	WS: 4 G:6 E	WS: 5 G:7 E	WS: 5 G:7 ESE	WS: 5 G:8 ESE	WS: 6 G:10 SE	WS: 7 G:11 SSE	WS: 7 G:11 SE	WS: 8 G:12 SE	WS: 8 G:12 SE	WS: 8 G:12 SE	WS: 8 G:11 SE	WS: 7 G:11 SE	WS: 7 G:11 SE	WS: 7 G:11 SE	WS: 8 G:11 SE	WS: 7 G:11 SE	WS: 7 G:12 SE	WS: 7 G:11 SE
Houston Pilots F - 63/64	WS: 5 G:8 NE	WS: 4 G:7 ENE	WS: 4 G:7 ENE	WS: 2 G:5 ESE	WS: 1 G:5 SE	WS: 4 G:5 SE	WS: 8 G:10 ESE	WS: 9 G:11 ESE	WS: 8 G:11 ESE	WS: 8 G:11 SE	WS: 8 G:11 SE	WS: 8 G:11 SE	WS: 5 G:7 ESE	WS: 5 G:7 E	WS: 5 G:8 E	WS: 4 G:5 E	WS: 4 G:5 E	WS: 4 G:6 E	WS: 5 G:7 E	WS: 5 G:7 E	WS: 5 G:8 ESE	WS: 6 G:9 ESE	WS: 6 G:10 SE	WS: 7 G:11 SE	WS: 8 G:11 SE	WS: 8 G:12 SE	WS: 8 G:12 SE	WS: 8 G:11 SE	WS: 8 G:11 SE	WS: 8 G:11 SE	WS: 8 G:11 SE	WS: 8 G:11 SE	WS: 8 G:12 SE	WS: 8 G:12 SE	WS: 8 G:12 SE	WS: 8 G:12 SE
Houston Pilots E - 51/52	WS: 5 G:8 NE	WS: 3 G:6 NE	WS: 3 G:7 ENE	WS: 3 G:6 ESE	WS: 4 G:6 ESE	WS: 7 G:8 ESE	WS: 9 G:10 ESE	WS: 8 G:11 ESE	WS: 7 G:10 ESE	WS: 8 G:12 SE	WS: 8 G:11 SE	WS: 7 G:11 SE	WS: 5 G:8 SE	WS: 4 G:7 E	WS: 5 G:8 E	WS: 4 G:5 E	WS: 4 G:5 E	WS: 4 G:6 E	WS: 5 G:7 E	WS: 5 G:8 E	WS: 6 G:8 ESE	WS: 6 G:9 SE	WS: 7 G:10 SE	WS: 7 G:11 SE	WS: 8 G:11 SE	WS: 8 G:11 SE	WS: 8 G:12 SE	WS: 8 G:11 SE	WS: 8 G:11 SE	WS: 8 G:11 SE	WS: 8 G:11 SE	WS: 8 G:11 SE	WS: 8 G:12 SE	WS: 8 G:13 SE	WS: 8 G:13 SE	WS: 8 G:12 SE
Houston Pilots D - 37/38	WS: 5 G:8 NE	WS: 3 G:7 ENE	WS: 4 G:8 ENE	WS: 5 G:7 E	WS: 6 G:7 E	WS: 7 G:9 E	WS: 7 G:10 E	WS: 7 G:10 ESE	WS: 7 G:10 ESE	WS: 8 G:12 SE	WS: 8 G:11 SE	WS: 7 G:11 SE	WS: 5 G:10 SE	WS: 5 G:7 ESE	WS: 5 G:8 E	WS: 4 G:5 E	WS: 4 G:5 E	WS: 5 G:6 E	WS: 5 G:7 E	WS: 6 G:8 ESE	WS: 6 G:9 ESE	WS: 7 G:9 ESE	WS: 7 G:10 SE	WS: 7 G:11 SE	WS: 8 G:11 SE	WS: 8 G:11 SE	WS: 8 G:11 SE	WS: 8 G:11 SE	WS: 8 G:11 SE	WS: 8 G:10 SE	WS: 8 G:10 SE	WS: 8 G:11 SE	WS: 9 G:12 SE	WS: 9 G:13 SE	WS: 9 G:13 SE	WS: 8 G:13 SE
Houston Pilots C - 25/26	WS: 6 G:8 ENE	WS: 5 G:7 ENE	WS: 6 G:9 ENE	WS: 6 G:8 E	WS: 7 G:9 E	WS: 6 G:9 E	WS: 7 G:9 E	WS: 7 G:11 ESE	WS: 6 G:10 ESE	WS: 8 G:12 SE	WS: 7 G:12 SE	WS: 7 G:12 SE	WS: 5 G:10 SE	WS: 4 G:7 ESE	WS: 4 G:7 ESE	WS: 4 G:5 E	WS: 4 G:5 ESE	WS: 5 G:7 E	WS: 5 G:8 ESE	WS: 6 G:8 ESE	WS: 6 G:9 ESE	WS: 6 G:9 ESE	WS: 7 G:10 SE	WS: 7 G:10 SE	WS: 7 G:10 SE	WS: 8 G:10 SE	WS: 7 G:11 SE	WS: 7 G:10 SE	WS: 8 G:10 SE	WS: 7 G:10 SE	WS: 8 G:10 SE	WS: 8 G:11 SE	WS: 8 G:12 SE	WS: 8 G:12 SE	WS: 9 G:13 SE	WS: 8 G:12 SE
Houston Pilots B - 11/12	WS: 7 G:8 ENE	WS: 6 G:8 ENE	WS: 8 G:9 ENE	WS: 8 G:9 ENE	WS: 8 G:9 E	WS: 7 G:9 E	WS: 8 G:10 E	WS: 9 G:12 ESE	WS: 8 G:11 ESE	WS: 9 G:13 SE	WS: 8 G:12 SE	WS: 8 G:13 SE	WS: 5 G:10 SE	WS: 5 G:7 ESE	WS: 5 G:7 ESE	WS: 4 G:6 ESE	WS: 4 G:6 ESE	WS: 5 G:7 ESE	WS: 6 G:8 ESE	WS: 6 G:9 ESE	WS: 6 G:9 ESE	WS: 7 G:9 ESE	WS: 7 G:10 SE	WS: 7 G:10 SE	WS: 7 G:10 ESE	WS: 8 G:10 ESE	WS: 7 G:10 ESE	WS: 7 G:10 ESE	WS: 8 G:10 ESE	WS: 8 G:10 SE	WS: 8 G:10 SE	WS: 8 G:11 SE	WS: 9 G:12 SE	WS: 9 G:13 SE	WS: 9 G:13 SE	WS: 9 G:12 SE
Houston Pilots A - 1 & 2 Bravo	WS: 10 G:10 ENE	WS: 10 G:10 ENE	WS: 10 G:11 ENE	WS: 10 G:10 ENE	WS: 9 G:10 E	WS: 9 G:10 E	WS: 9 G:11 E	WS: 11 G:12 ESE	WS: 9 G:11 ESE	WS: 11 G:14 SE	WS: 9 G:14 SE	WS: 8 G:13 SSE	WS: 5 G:9 SSE	WS: 4 G:6 ESE	WS: 6 G:7 ESE	WS: 4 G:6 ESE	WS: 5 G:6 ESE	WS: 6 G:7 ESE	WS: 7 G:8 ESE	WS: 7 G:9 ESE	WS: 7 G:10 ESE	WS: 7 G:9 ESE	WS: 7 G:10 SE	WS: 8 G:10 SE	WS: 8 G:10 ESE	WS: 8 G:10 ESE	WS: 8 G:10 ESE	WS: 8 G:10 ESE	WS: 8 G:10 ESE	WS: 8 G:10 SE	WS: 9 G:11 SE	WS: 10 G:12 SE	WS: 10 G:13 SE	WS: 10 G:14 SE	WS: 10 G:14 SE	WS: 10 G:13 SE

See slides below for official thoughts on winds.

## Houston Pilots: Sat. 11/5/2022





### **Forecast Discussion**

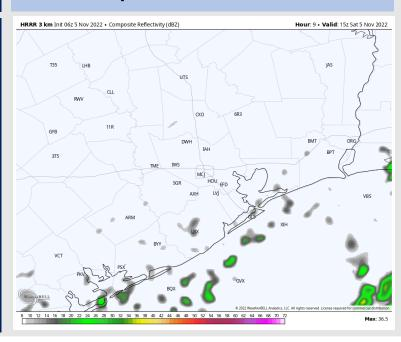
**Precip:** Favoring dry conditions thereafter and for the remainder of the day.

Wind: Sustained winds out of the NE 3-7 kts N of Morgan's Point and 8-12 kts S of Morgan's Point through 5 PM. After 5 PM and through the rest of the day, winds will gradually veer out of the ESE and all stations will be 4-9 kts.

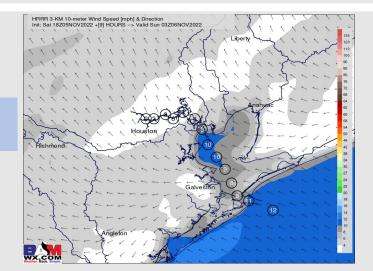
Temps: Low temps Sunday AM in the upper 60s F at the boarding station and near 60 F at all other stations.

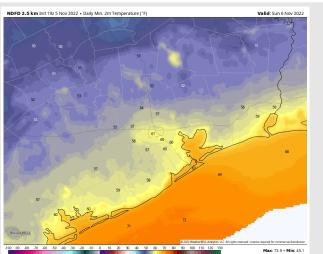
Visibility: Not anticipating any visibility concerns at this time.

#### **Precip Forecast: 10 AM CT**









Low Temps Sunday AM

# Houston Pilots: Sun. 11/6/2022





### **Forecast Discussion**

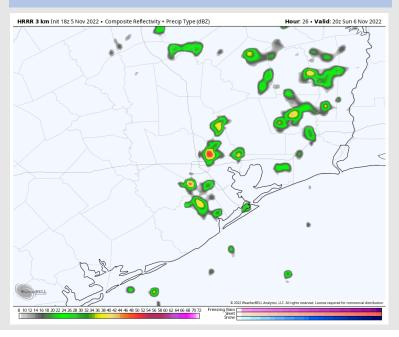
Precip: Anticipating a 30% chance of scattered showers to move through the region between 7 AM-CST and 4 PM-CST. Dry conditions expected beyond 8 PM.

Wind: Sustained winds out of the ESE Sunday AM at 3-7 kts until 5 AM-CST. Winds N of Morgan's Point 3-7 kts, winds S of Morgan's Point 7-12 kts after 5 AM-CST. Starting around 4 PM-CST, winds will shift to out of the SE and continue for the rest of the day.

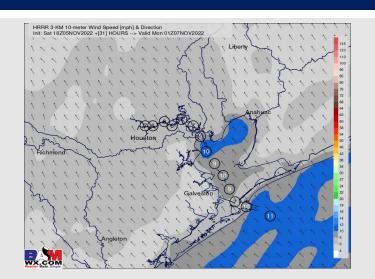
Temps: High temps Sunday in the mid 70s F near the boarding station and in the upper 70s F to lower 80s F at all other stations.

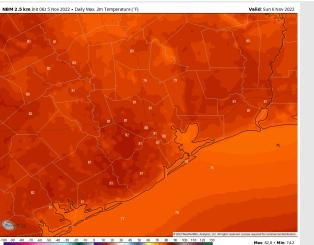
**Visibility:** Not anticipating any visibility concerns at this time.

#### **Precip Forecast: 2 PM-CST**



Wind Speed 7 PM-CST





High Temps Sunday

# Houston Pilots: Mon. 11/7/2022





### **Forecast Discussion**

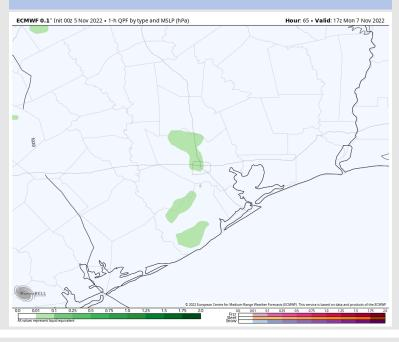
Precip: Anticipating dry conditions through most of the morning Monday. From 10AM-3PM-CST scattered showers will move through with better coverage just west of stations.

Wind: Sustained winds out of the SE/E throughout the whole day. Winds N of Morgan's Point will be 4-9 kts with winds S of Morgan's point 9-13 kts.

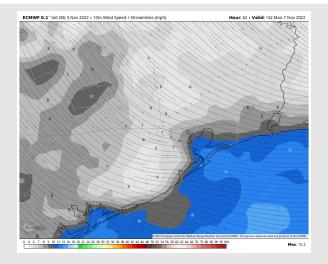
Temps: High temps in the mid 70s F at the boarding station and in the low 80s F at all other stations.

**Visibility:** Anticipating widespread dense fog at this time.

#### **Precip Forecast: 11 AM CST**



Wind Speed 7 AM CST



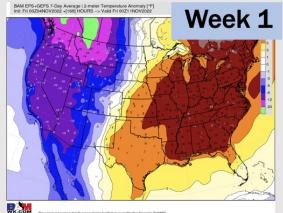


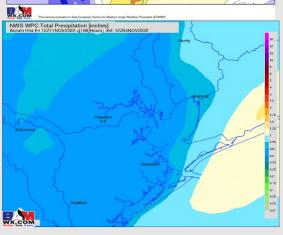
High Temps Monday

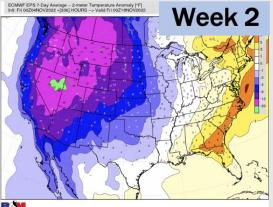
## **Houston Pilots: 11/4/22**

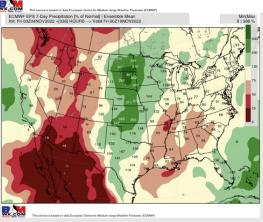


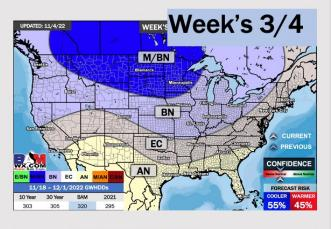


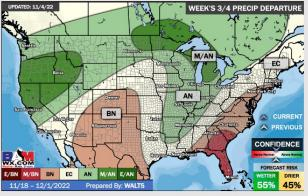












- > Temperatures expected to be above normal next week. More widespread chances of precipitation will be today.
- Week 2 to feature normal temperatures and below normal precipitation.
- The weeks <sup>3</sup>/<sub>4</sub> timeframe into November looks to feature above normal temperatures and normal risks for precipitation.