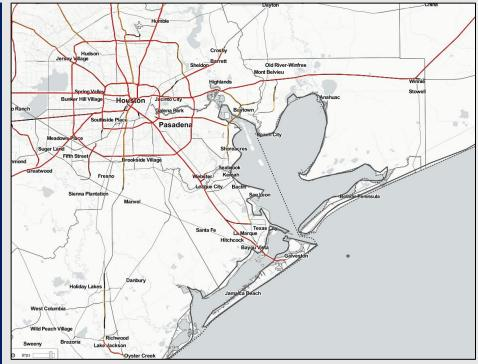
# Houston Pilots Forecast Package Houston Pilots

Updated: 6:15 AM CT Saturday, October 1, 2022

**Forecaster: Jonathan Kipper** 

### **Weather Headlines**

- Not expecting much in the way of rainfall over the next 7 days.
- No direct tropical activity is favored in SE TX over the next 7-10 days.
- Calmer winds expected moving forward over the next several days in the Houston area.
- > No fog concerns moving forward.



### Radar/ NWS Alerts: 6:15 AM CT



As always, please do not hesitate to reach out to us with any forecast questions via the chat option on the Weather Porthole or our on-call number, (317)-560-8122 press 1 for forecast questions.

### **Houston Pilots Extended Range Tropical Report**





o-o ENSEMBLE MEAN o-o 960 - 979 hPa ECMWF ATLANTIC EPS Cyclone Locations --> Next [10-days] o-o 1000 - 1010 hPa o-o 950 - 959 hPa INIT: 00Z010CT2022 --> UNTIL 00Z110CT2022 o-o 980 - 999 hPa o-o < 950 hPa 601 55N 50N 45N 40N 35N 30N 2.000 25N 20N 15N 10N 5N 85'W 75W 7. ÓW 65 W 60W 45W 40W 35'W 3 ÓW 25W 20'W 15'W 10W 105W 100W 95W 90W 80W 55W 5.0W

weathermodels.com



ConfidenceAboveBelowNormalNormal

## **Houston Pilots Visibility Report**





Time	10-01- 2022 Sat 4am	10-01- 2022 Sat Sam	10-01- 2022 Sat 6am	10-01- 2022 Sat 7am	10-01- 2022 Sat 8am	10-01- 2022 Sat 9am	10-01- 2022 Sat 10am	10-01- 2022 Sat 11am	10-01- 2022 Sat 12pm	10-01- 2022 Sat 1pm	10-01- 2022 Sat 2pm	10-01- 2022 Sat 3pm	10-01- 2022 Sat 4pm	10-01- 2022 Sat 5pm	10-01- 2022 Sat 6pm	10-01- 2022 Sat 7pm	10-01- 2022 Sat 8pm	10-01- 2022 Sat 9pm	10-01- 2022 Sat 10pm	10-01- 2022 Sat 11pm	10-02- 2022 Sun 12am	10-02- 2022 Sun 1am	10-02- 2022 Sun 2am	10-02- 2022 Sun 3am	10-02- 2022 Sun 4am	10-02- 2022 Sun Sam	10-02- 2022 Sun 6am	10-02- 2022 Sun 7am	10-02- 2022 Sun 8am	10-02- 2022 Sun 9am	10-02- 2022 Sun 10am	10-02- 2022 Sun 11am	10-02- 2022 Sun 12pm	10-02- 2022 Sun 1pm	10-02- 2022 Sun 2pm	10-02- 2022 Sun 3pm
Houston Pilots N - 610 Bridge	10.000	10.000	10.000	10.000	10.000	10.000	10.000	10.000	10.000	10.000	10.000	10.000	10.000	10.000	10.000	10.000	10.000	10.000	10.000	10.000	10.000	10.000	10.000	10.000	10.000	10.000	10.000	10.000	10.000	10.000	10.000	10.000	10.000	10.000	10.000	10.000
Houston Pilots M - Kinder 1	10.000	10.000	10.000	10.000	10.000	10.000	10.000	10.000	10.000	10.000	10.000	10.000	10.000	10.000	10.000	10.000	10.000	10.000	10.000	10.000	10.000	10.000	10.000	10.000	10.000	10.000	10.000	10.000	10.000	10.000	10.000	10.000	10.000	10.000	10.000	10.000
Houston Pilots L - Greens Bayou	10.000	10.000	10.000	10.000	10.000	10.000	10.000	10.000	10.000	10.000	10.000	10.000	10.000	10.000	10.000	10.000	10.000	10.000	10.000	10.000	10.000	10.000	10.000	10.000	10.000	10.000	10.000	10.000	10.000	10.000	10.000	10.000	10.000	10.000	10.000	10.000
Houston Pilots K - Shell Crude	10.000	10.000	10.000	10.000	10.000	10.000	10.000	10.000	10.000	10.000	10.000	10.000	10.000	10.000	10.000	10.000	10.000	10.000	10.000	10.000	10.000	10.000	10.000	10.000	10.000	10.000	10.000	10.000	10.000	10.000	10.000	10.000	10.000	10.000	10.000	10.000
Houston Pilots J - Lynchburg Ferries	10.000	10.000	10.000	10.000	10.000	10.000	10.000	10.000	10.000	10.000	10.000	10.000	10.000	10.000	10.000	10.000	10.000	10.000	10.000	10.000	10.000	10.000	10.000	10.000	10.000	10.000	10.000	10.000	10.000	10.000	10.000	10.000	10.000	10.000	10.000	10.000
Houston Pilots I - Exxon 3	10.000	10.000	10.000	10.000	10.000	10.000	10.000	10.000	10.000	10.000	10.000	10.000	10.000	10.000	10.000	10.000	10.000	10.000	10.000	10.000	10.000	10.000	10.000	10.000	10.000	10.000	10.000	10.000	10.000	10.000	10.000	10.000	10.000	10.000	10.000	10.000
Houston Pilots H - Morgans Point	10.000	10.000	10.000	10.000	10.000	10.000	10.000	10.000	10.000	10.000	10.000	10.000	10.000	10.000	10.000	10.000	10.000	10.000	10.000	10.000	10.000	10.000	10.000	10.000	10.000	10.000	10.000	10.000	10.000	10.000	10.000	10.000	10.000	10.000	10.000	10.000
Houston Pilots G - 75/76	10.000	10.000	10.000	10.000	10.000	10.000	10.000	10.000	10.000	10.000	10.000	10.000	10.000	10.000	10.000	10.000	10.000	10.000	10.000	10.000	10.000	10.000	10.000	10.000	10.000	10.000	10.000	10.000	10.000	10.000	10.000	10.000	10.000	10.000	10.000	10.000
Houston Pilots F - 63/64	10.000	10.000	10.000	10.000	10.000	10.000	10.000	10.000	10.000	10.000	10.000	10.000	10.000	10.000	10.000	10.000	10.000	10.000	10.000	10.000	10.000	10.000	10.000	10.000	10.000	10.000	10.000	10.000	10.000	10.000	10.000	10.000	10.000	10.000	10.000	10.000
Houston Pilots E - 51/52	10.000	10.000	10.000	10.000	10.000	10.000	10.000	10.000	10.000	10.000	10.000	10.000	10.000	10.000	10.000	10.000	10.000	10.000	10.000	10.000	10.000	10.000	10.000	10.000	10.000	10.000	10.000	10.000	10.000	10.000	10.000	10.000	10.000	10.000	10.000	10.000
Houston Pilots D - 37/38	10.000	10.000	10.000	10.000	10.000	10.000	10.000	10.000	10.000	10.000	10.000	10.000	10.000	10.000	10.000	10.000	10.000	10.000	10.000	10.000	10.000	10.000	10.000	10.000	10.000	10.000	10.000	10.000	10.000	10.000	10.000	10.000	10.000	10.000	10.000	10.000
Houston Pilots C - 25/26	10.000	10.000	10.000	10.000	10.000	10.000	10.000	10.000	10.000	10.000	10.000	10.000	10.000	10.000	10.000	10.000	10.000	10.000	10.000	10.000	10.000	10.000	10.000	10.000	10.000	10.000	10.000	10.000	10.000	10.000	10.000	10.000	10.000	10.000	10.000	10.000
Houston Pilots B - 11/12	10.000	10.000	10.000	10.000	10.000	10.000	10.000	10.000	10.000	10.000	10.000	10.000	10.000	10.000	10.000	10.000	10.000	10.000	10.000	10.000	10.000	10.000	10.000	10.000	10.000	10.000	10.000	10.000	10.000	10.000	10.000	10.000	10.000	10.000	10.000	10.000
Houston Pilots A - 1 & 2 Bravo	10.000	10.000	10.000	10.000	10.000	10.000	10.000	10.000	10.000	10.000	10.000	10.000	10.000	10.000	10.000	10.000	10.000	10.000	10.000	10.000	10.000	10.000	10.000	10.000	10.000	10.000	10.000	10.000	10.000	10.000	10.000	10.000	10.000	10.000	10.000	10.000

## **Houston Pilots Wind Report**



		Opufidoreo																			Ex	Example														
	Confider													ice										Sus	tain	ed v	wind			NS	: 13	3				
						Ab No					Below Normal													Gusts 18 MPH Wind from the N								•	G: N			
																								wind from th					IN		•					
Time	10-01- 2022 Sat 4am	10-01- 2022 Sat 5am	10-01- 2022 Sat 6am	10-01- 2022 Sat 7am	10-01- 2022 Sat 8am	10-01- 2022 Sat 9am	10-01- 2022 Sat 10am	10-01- 2022 Sat 11am	10-01- 2022 Sat 12pm	10-01- 2022 Sat 1pm	10-01- 2022 Sat 2pm	10-01- 2022 Sat 3pm	10-01- 2022 Sat 4pm	10-01- 2022 Sat 5pm	10-01- 2022 Sat 6pm	10-01- 2022 Sat 7pm	10-01- 2022 Sat 8pm	10-01- 2022 Sat 9pm	10-01- 2022 Sat 10pm	10-01- 2022 Sat 11pm	10-02- 2022 Sun 12am	10-02- 2022 Sun 1am	10-02- 2022 Sun 2am	10-02- 2022 Sun 3am	10-02- 2022 Sun 4am	10-02- 2022 Sun Sam	10-02- 2022 Sun 6am	10-02- 2022 Sun 7am	10-02- 2022 Sun 8am	10-02- 2022 Sun 9am	10-02- 2022 Sun 10am	10-02- 2022 Sun 11am	10-02- 2022 Sun 12pm	10-02- 2022 Sun 1pm	10-02- 2022 Sun 2pm	10-02- 2022 Sun 3pm
Houston Pilots N - 610 Bridge	WS: 4 G:9 NNE	WS: 4 G:11 NE	WS: 3 G:11 NNE	WS: 3 G:10 NE	WS: 4 G:9 NE	WS: 5 G:11 NE	WS: 4 G:7 NE	WS: 4 G:6 NE	WS: 4 G:5 NE	WS: 4 G:5 NE	WS: 5 G:6 NE	WS: 4 G:5 NE	WS: 5 G:6 NE	WS: 5 G:6 NE	WS: 5 G:6 NE	WS: 5 G:6 ENE	WS: 5 G:5 E	WS: 4 G:4 SE	WS: 3 G:4 SSE	WS: 2 G:3 SE	WS: 2 G:2 SSE	WS: 1 G:2 NNW	WS: 1 G:3 N	WS: 1 G:3 N	WS: 2 G:4 N	WS: 3 G:4 NNE	WS: 3 G:5 NNE	WS: 3 G:5 NNE	WS: 4 G:5 NNE	WS: 4 G:7 NE	WS: 5 G:7 NE	WS: 5 G:7 NE	WS: 6 G:9 NE	WS: 6 G:9 NNE	WS: 7 G:10 NNE	WS: 7 G:10 NNE
Houston Pilots M - Kinder 1	WS: 4 G:9 NNE	WS: 4 G:11 NE	WS: 3 G:11 NNE	WS: 3 G:10 NE	WS: 3 G:9 NE	WS: 5 G:11 NE	WS: 4 G:7 NE	WS: 4 G:6 NE	WS: 4 G:5 NE	WS: 4 G:5 NE	WS: 5 G:6 NE	WS: 5 G:6 NE	WS: 5 G:6 NE	WS: 5 G:6 NE	WS: 4 G:6 NE	WS: 5 G:6 ENE	WS: 4 G:4 E	WS: 4 G:4 SE	WS: 3 G:4 SSE	WS: 2 G:3 SE	WS: 2 G:2 WNW	W5: 2 G:2 NW	WS: 1 G:2 N	WS: 1 G:3 N	WS: 2 G:4 NNE	WS: 3 G:4 NNE	WS: 3 G:5 NNE	WS: 3 G:5 NNE	WS: 3 G:5 NNE	WS: 4 G:7 NE	WS: 5 G:7 NE	WS: 5 G:8 NE	W5: 6 G:9 NE	WS: 6 G:9 NNE	WS: 7 G:10 NNE	WS: 7 G:10 NNE
Houston Pilots L - Greens Bayou	WS: 4 G:10 NNE	WS: 4 G:12 NE	WS: 4 G:10 NNE	WS: 3 G:10 NNE	WS: 3 G:9 NNE	WS: 5 G:11 NE	WS: 4 G:8 NE	WS: 4 G:6 NE	WS: 4 G:5 NE	WS: 5 G:6 NE	WS: 5 G:6 ENE	WS: 5 G:6 E	WS: 5 G:6 ENE	WS: 5 G:6 E	WS: 4 G:6 ESE	WS: 5 G:6 NE	WS: 4 G:4 ESE	WS: 4 G:4 SE	WS: 2 G:3 SE	WS: 2 G:3 ESE	WS: 2 G:2 S	WS: 2 G:2 ESE	WS: 2 G:2 WNW	W5: 2 G:3 WNW	WS: 2 G:4 NNE	WS: 3 G:4 NNE	WS: 3 G:5 NNE	WS: 3 G:5 NNE	WS: 4 G:5 NNE	WS: 4 G:7 NE	WS: 5 G:7 NE	WS: 5 G:7 NE	WS: 6 G:9 NNE	WS: 6 G:9 NNE	WS: 7 G:10 NNE	WS: 7 G:10 NNE
Houston Pilots K - Shell Crude	WS: 4 G:10 NNE	WS: 4 G:12 NE	WS: 3 G:10 NNE	WS: 3 G:10 NE	WS: 3 G:9 NNE	WS: 5 G:10 NE	WS: 4 G:8 NE	WS: 4 G:5 NE	WS: 4 G:5 NE	WS: 5 G:6 E	WS: 5 G:6 E	WS: 5 G:6 SE	WS: 5 G:6 SE	WS: 5 G:6 SSE	WS: 4 G:5 SSE	WS: 5 G:6 ENE	WS: 4 G:4 ESE	WS: 4 G:4 SE	WS: 2 G:4 SSE	WS: 2 G:3 SE	WS: 1 G:3 ENE	WS: 2 G:2 ENE	WS: 2 G:3 SSW	WS: 2 G:3 SW	WS: 2 G:4 NNE	WS: 3 G:5 NNE	WS: 3 G:5 NE	WS: 4 G:5 NNE	WS: 4 G:6 NNE	WS: 4 G:7 NE	WS: 5 G:8 NE	WS: 5 G:7 NE	WS: 6 G:9 NNE	WS: 6 G:9 NNE	WS: 7 G:10 NNE	WS: 7 G:10 NNE
Houston Pilots J - Lynchburg Ferries	WS: 4 G:12 NNE	WS: 4 G:12 NE	WS: 3 G:11 NNE	WS: 3 G:9 ENE	WS: 3 G:9 NNE	WS: 5 G:10 NE	WS: 4 G:8 NE	WS: 4 G:5 NE	WS: 4 G:5 NE	WS: 5 G:6 E	WS: 5 G:6 SE	WS: 5 G:6 S	WS: 5 G:6 S	WS: 5 G:6 S	WS: 4 G:6 SSE	WS: 5 G:6 ENE	WS: 4 G:5 ESE	WS: 4 G:5 SE	WS: 3 G:4 SSE	WS: 3 G:4 ENE	WS: 2 G:3 NNE	WS: 2 G:3 NNE	WS: 3 G:3 SSW	WS: 3 G:3 NNE	WS: 3 G:5 NNE	WS: 4 G:5 NNE	WS: 4 G:5 NE	WS: 4 G:6 NNE	WS: 4 G:6 NNE	WS: 5 G:7 NE	WS: 5 G:8 NE	WS: 5 G:7 NE	WS: 6 G:9 NNE	WS: 6 G:9 NNE	WS: 7 G:10 NNE	WS: 7 G:9 NNE
Houston Pilots I - Exxon 3	WS: 5 G:13 NNE	WS: 5 G:13 NE	WS: 4 G:12 NNE	WS: 3 G:10 NE	WS: 3 G:10 NNE	WS: 5 G:10 NE	WS: 4 G:8 NE	WS: 4 G:5 NE	WS: 3 G:5 ENE	WS: 4 G:5 ESE	WS: 5 G:6 ESE	WS: 5 G:6 SSE	WS: 4 G:6 SSE	WS: 4 G:6 SSE	WS: 3 G:5 SE	WS: 5 G:6 SE	WS: 5 G:6 SE	WS: 4 G:6 SSE	WS: 4 G:5 SSE	WS: 3 G:4 ESE	WS: 3 G:4 NE	WS: 3 G:4 E	WS: 4 G:4 SSE	WS: 4 G:5 NNE	WS: 4 G:6 NNE	WS: 5 G:6 NNE	WS: 5 G:7 NNE	WS: 5 G:7 NNE	WS: 5 G:7 NNE	WS: 6 G:8 NE	WS: 6 G:8 NE	WS: 6 G:8 NE	WS: 6 G:9 NNE	WS: 6 G:9 NNE	WS: 7 G:9 NNE	WS: 7 G:9 NNE
Houston Pilots H - Morgans Point	WS: 7 G:13 NNE	WS: 7 G:14 NE	WS: 6 G:12 NE	WS: 6 G:11 NE	WS: 5 G:11 NE	WS: 6 G:10 NE	WS: 5 G:8 NE	WS: 5 G:6 NE	WS: 4 G:5 ENE	WS: 5 G:7 E	WS: 5 G:7 ESE	WS: 5 G:7 SE	WS: 4 G:6 SE	WS: 4 G:6 SE	WS: 4 G:5 SE	WS: 5 G:7 SSE	WS: 4 G:6 SSE	WS: 4 G:6 SSE	WS: 4 G:5 S	WS: 3 G:5 SSE	WS: 3 G:4 NE	WS: 3 G:5 ESE	WS: 4 G:5 ENE	WS: 4 G:6 NE	WS: 5 G:7 NNE	WS: 5 G:7 NNE	WS: 5 G:8 NNE	WS: 6 G:8 NNE	WS: 6 G:8 NNE	WS: 6 G:9 NE	WS: 6 G:9 NE	WS: 6 G:8 NE	WS: 6 G:9 NE	WS: 6 G:9 NE	WS: 6 G:9 ENE	WS: 6 G:9 ENE
Houston Pilots G - 75/76	WS: 12 G:14 NE	WS: 13 G:15 NE	WS: 11 G:13 NE	WS: 10 G:12 NE	WS: 9 G:11 NE	WS: 9 G:10 NE	WS: 8 G:9 NE	WS: 7 G:8 NE	WS: 6 G:7 ENE	WS: 6 G:8 E	WS: 6 G:8 ESE	WS: 5 G:7 SSE	WS: 4 G:7 SSE	WS: 4 G:6 SSE	WS: 5 G:6 SSE	WS: 5 G:7 SSE	WS: 5 G:7 SSE	WS: 4 G:7 S	WS: 4 G:6 S	WS: 4 G:6 S	WS: 4 G:6 ENE	WS: 5 G:6 ENE	WS: 5 G:7 NNE	WS: 6 G:8 NNE	WS: 7 G:9 NNE	WS: 7 G:10 NNE	WS: 7 G:10 NE	WS: 8 G:10 NE	WS: 8 G:10 NE	WS: 8 G:10 NE	WS: 8 G:10 NE	WS: 7 G:9 NE	WS: 6 G:9 NE	WS: 6 G:9 ENE	WS: 6 G:9 E	WS: 6 G:9 E
Houston Pilots F - 63/64	WS: 15 G:16 NE	WS: 15 G:16 ENE	WS: 13 G:14 ENE	WS: 12 G:13 NE	WS: 11 G:12 NE	WS: 11 G:11 NE	WS: 9 G:10 NE	WS: 8 G:8 NE	WS: 6 G:7 NE	WS: 6 G:7 NE	WS: 4 G:8 E	WS: 2 G:7 S	WS: 2 G:7 S	WS: 3 G:7 SSE	WS: 6 G:7 SSE	WS: 5 G:8 SSE	WS: 5 G:8 SSE	WS: 5 G:7 S	WS: 4 G:6 S	WS: 4 G:6 S	WS: 4 G:6 ENE	WS: 5 G:7 NE	WS: 6 G:8 NNE	WS: 7 G:8 NNE	WS: 8 G:10 NNE	WS: 8 G:10 NE	WS: 8 G:11 NE	WS: 9 G:11 NE	WS: 9 G:11 NE	WS: 9 G:12 NE	WS: 9 G:11 NE	WS: 8 G:10 NE	WS: 7 G:9 NE	WS: 6 G:9 NE	WS: 6 G:9 ENE	WS: 6 G:9 NE
Houston Pilots E - 51/52	WS: 15 G:17 NE	WS: 15 G:17 NE	WS: 13 G:15 ENE	WS: 13 G:14 NE	WS: 12 G:13 NE	WS: 10 G:12 NE	WS: 8 G:10 NE	WS: 7 G:8 NE	WS: 6 G:7 ENE	WS: 6 G:7 SE	WS: 4 G:6 S	WS: 2 G:7 SSW	WS: 3 G:7 S	WS: 5 G:8 SSE	WS: 7 G:7 SSE	WS: 6 G:8 SSE	WS: 5 G:7 SSE	WS: 5 G:6 S	WS: 4 G:6 S	WS: 4 G:6 SSW	WS: 5 G:7 ENE	WS: 6 G:7 NNE	WS: 6 G:8 NNE	WS: 7 G:8 NNE	WS: 8 G:10 NE	WS: 8 G:10 NE	WS: 9 G:11 NE	WS: 9 G:11 NE	WS: 9 G:11 NE	WS: 9 G:12 NE	WS: 9 G:11 NE	WS: 8 G:10 NE	WS: 8 G:10 NNE	WS: 7 G:9 NNE	WS: 6 G:9 NNE	WS: 6 G:9 E
Houston Pilots D - 37/38	WS: 15 G:17 NE	WS: 15 G:17 NE	WS: 13 G:15 NE	WS: 12 G:14 NE	WS: 12 G:13 NE	WS: 10 G:12 NE	WS: 9 G:10 NE	WS: 7 G:9 NE	WS: 6 G:7 NE	WS: 6 G:7 S	WS: 5 G:6 WSW	WS: 3 G:5 SW	WS: 3 G:6 S	WS: 5 G:7 SSE	WS: 7 G:7 SSE	WS: 6 G:7 SSE	WS: 5 G:7 SSE	WS: 5 G:6 SSE	WS: 4 G:5 S	WS: 4 G:6 S	WS: 5 G:6 NE	WS: 6 G:7 NNE	WS: 6 G:8 NE	WS: 7 G:8 NNE	WS: 8 G:10 NE	WS: 9 G:11 NE	WS: 9 G:11 NE	WS: 10 G:12 NE	WS: 10 G:12 NE	WS: 10 G:12 NE	WS: 10 G:11 NE	WS: 8 G:10 NE	WS: 8 G:10 NNE	WS: 7 G:9 NNE	WS: 6 G:9 ENE	WS: 6 G:9 W
Houston Pilots C - 25/26	WS: 13 G:16 NE	WS: 13 G:16 NE	WS: 11 G:14 NE	WS: 11 G:14 NE	WS: 10 G:13 NE	WS: 10 G:11 NE	WS: 8 G:10 NE	WS: 8 G:9 NE	WS: 7 G:8 NE	WS: 6 G:8 SE	WS: 5 G:6 S	WS: 3 G:5 SSW	WS: 2 G:5 SE	WS: 4 G:6 SE	WS: 7 G:7 SSE	WS: 5 G:7 SSE	WS: 5 G:6 SSE	WS: 4 G:5 SSE	WS: 4 G:5 SSE	WS: 4 G:5 SSE	WS: 4 G:6 NE	WS: 5 G:6 NNE	WS: 6 G:7 NE	WS: 6 G:8 NE	WS: 8 G:10 NE	WS: 9 G:11 NE	WS: 9 G:12 NE	WS: 10 G:12 NE	WS: 10 G:12 NE	WS: 10 G:12 NE	WS: 10 G:12 NE	WS: 9 G:11 NE	WS: 8 G:10 NE	WS: 7 G:9 NNE	WS: 6 G:8 N	WS: 6 G:8 NE
Houston Pilots B - 11/12	WS: 13 G:16 NE	WS: 13 G:16 NE	WS: 11 G:14 NE	WS: 11 G:13 NE	WS: 10 G:13 NE	WS: 10 G:11 NE	WS: 9 G:11 NE	WS: 8 G:9 NE	WS: 7 G:8 NE	WS: 7 G:8 ENE	WS: 5 G:6 ESE	WS: 4 G:5 SSE	WS: 4 G:4 SE	WS: 5 G:5 SE	WS: 7 G:7 SSE	WS: 5 G:6 SSE	WS: 4 G:6 SSE	WS: 4 G:5 SSE	WS: 4 G:5 SSE	WS: 4 G:6 SSE	WS: 5 G:6 NE	WS: 5 G:6 NNE	WS: 6 G:7 NNE	WS: 7 G:8 NE	WS: 8 G:10 NE	WS: 9 G:11 NE	WS: 10 G:11 NE	WS: 10 G:12 NE	WS: 10 G:12 NE	WS: 10 G:12 NE	WS: 10 G:12 NE	WS: 9 G:11 NE	WS: 8 G:10 NE	WS: 7 G:9 NE	WS: 6 G:8 NNE	WS: 5 G:8 NE
Houston Pilots A - 1 & 2 Bravo	WS: 16 G:17 NE	WS: 15 G:16 NE	WS: 14 G:14 NE	WS: 13 G:13 NE	WS: 12 G:12 NE	WS: 12 G:12 NE	WS: 11 G:11 NE	WS: 10 G:11 NE	WS: 10 G:10 NE	WS: 8 G:9 ENE	WS: 7 G:8 E	WS: 5 G:5 ESE	WS: 4 G:4 SE	WS: 4 G:4 SSE	WS: 6 G:6 SSE	WS: 4 G:6 SSE	WS: 4 G:5 SSE	WS: 4 G:5 SSE	WS: 4 G:5 SE	WS: 4 G:6 ESE	WS: 5 G:6 NE	WS: 6 G:7 NNE	WS: 7 G:8 NE	WS: 8 G:9 NE	WS: 10 G:10 NE	WS: 10 G:11 NE	WS: 11 G:12 NE	WS: 11 G:12 NE	WS: 11 G:12 NE	WS: 11 G:13 NE	WS: 11 G:12 NE	WS: 10 G:12 NE	WS: 9 G:11 NE	WS: 8 G:10 NE	WS: 7 G:8 ENE	WS: 6 G:7 ENE

See slides below for official thoughts on winds.

# Houston Pilots: Sat. 10/1/2022



### **Forecast Discussion**

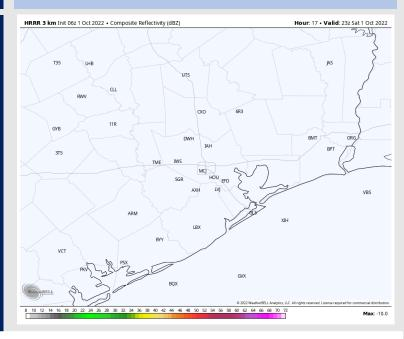
**Precip:** Anticipating dry conditions all day Saturday.

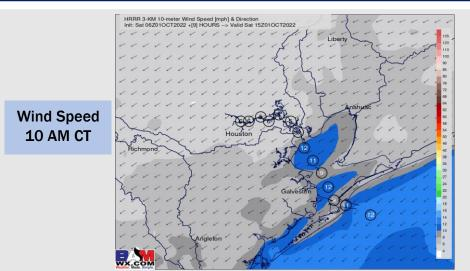
Wind: Sustained winds out of the NE 9-14 MPH lasting until 1 PM south of Morgan's Point and 5-10 MPH north. Then winds calm to 5-10 MPH for all stations and continue for the rest of the PM (direction changes from NE to SE near ~6 PM).

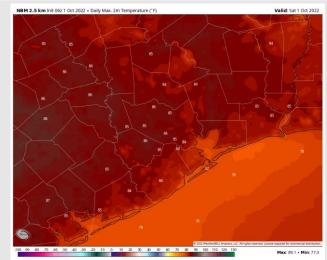
**Temps:** High temps Saturday near 80 F at the boarding station and in the mid 80s F at all other stations.

Visibility: Not anticipating fog concerns at this time.

### Precip Forecast: 5 PM CT







High Temps Saturday

# Houston Pilots: Sun. 10/2/2022



### **Forecast Discussion**

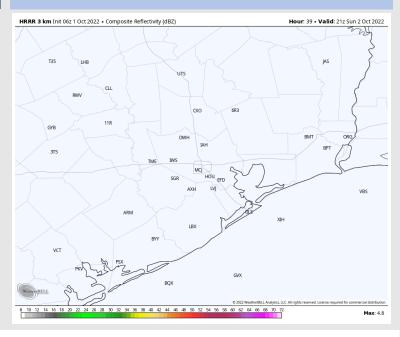
**Precip:** Anticipating dry conditions all day Sunday.

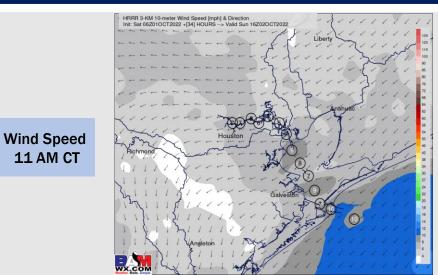
Wind: Sustained winds Sunday AM out of the NE at 6-11 MPH until 2PM. Winds then become more variable at 3-8 MPH before coming out of the SE around 8PM where they continue for the rest of the night.

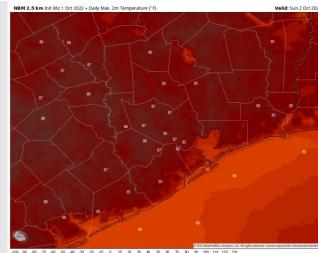
**Temps:** High temps Sunday in the low 80s F near the boarding station and in the mid to upper 80s F at all other stations

#### Visibility: Not anticipating fog concerns at this time.

### Precip Forecast: 3 PM CT







High Temps Sunday

# Houston Pilots: Mon. 10/3/2022



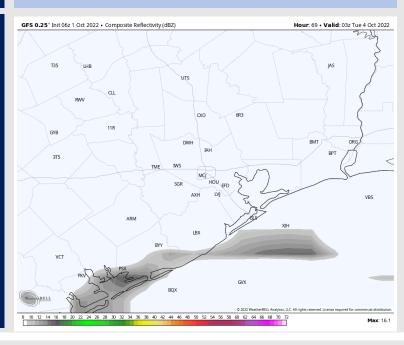
### **Forecast Discussion**

**Precip:** Anticipating dry conditions for most stations, with a 20% chances of pop-up showers from 8PM-CT into the overnight period for the boarding station.

Wind: Winds will begin calm and out of the NE, before increasing at 4AM at 10-15MPH for stations south of Morgan's Point and continue through 3PM-ET. Stations North of Morgan's Point seeing 3-8 MPH during this time. An occasional gust of up to 20mph will be possible as well. From 3PM through the remainder of the evening, sustained winds of 3-8MPH for all stations, veering out of the south.

**Temps:** High temps to be low 80's near the boarding stations and upper 80s at all other stations.

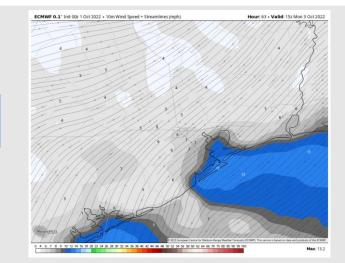
#### Precip Forecast: 10 PM CT

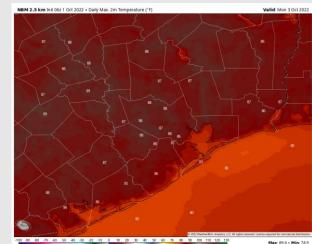


#### Visibility: Not anticipating fog concerns at this time.

Wind Speed

10 AM CT

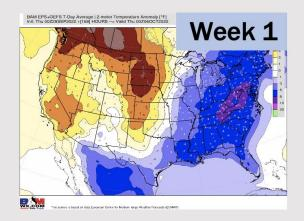


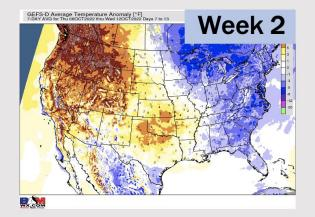


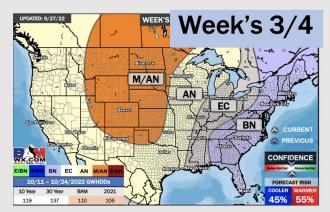
#### High Temps Monday

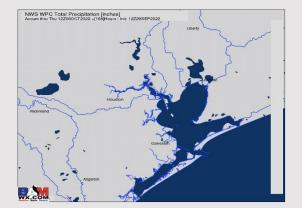
## Houston Pilots: 9/29/22

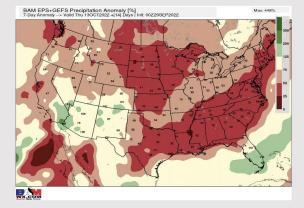


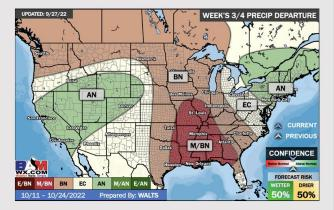












- Temperatures expected to be below normal for the next week. Expecting the next several days to be drier.
- Week 2 likely features slightly above average temperatures and below normal precipitation.
- The weeks <sup>3</sup>/<sub>4</sub> timeframe into mid October looks to feature sightly above average temperatures and below normal risks for precip.