Houston Pilots Forecast Package Houston Pilots

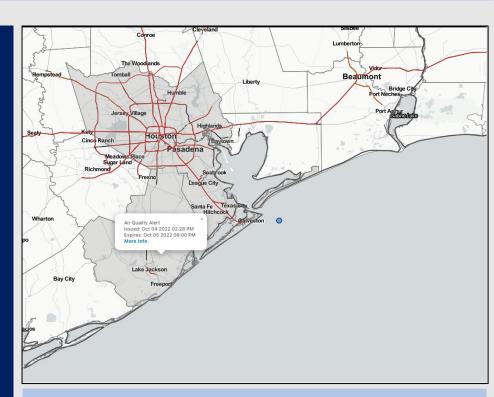
Updated: 5:00 AM CT

Wednesday, October 5, 2022

Forecaster: Vince Bryan

Weather Headlines

- Favoring a dry next several days.
- No direct tropical activity is favored in SE TX over the next 7-10 days. Monitoring the E. Atlantic for potential development beyond the 10 day period.
- Calmer winds expected for the Houston area over the next few days.
- Worth keeping an eye on Thursday AM for a few instance of *possible* reduced visibility for the extreme northern stations.



Radar/ NWS Alerts: 5:00 AM CT



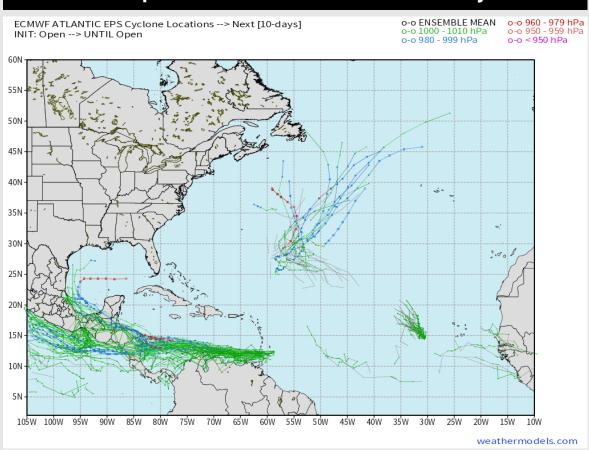
As always, please do not hesitate to reach out to us with any forecast questions via the chat option on the Weather Porthole or our on-call number, (317)-560-8122 press 1 for forecast questions.

Houston Pilots Extended Range Tropical Report





European Data Tracks Next 10 Days



There are no tropical threats for SE TX over the next 7-10 days. Monitoring Central America for potential impacts from a tropical system ~5-7 days from now, however this is not a risk for SE TX.

Confidence



Below Normal

Houston Pilots Visibility Report







Time	10-05- 2022 Wed 20 3am									10-05- 022 Wed : 12pm						10-05- 2022 Wed : 6pm	10-05- 2022 Wed 2 7pm	10-05- 2022 Wed 8pm	10-05- 2022 Wed 2 9pm	10-05- 2022 Wed : 10pm	10-05- 2022 Wed 11pm	10-06- 2022 Thu 12am	10-06- 2022 Thu 1am	10-06- 2022 Thu 2am	10-06- 2022 Thu 3am	10-06- 2022 Thu 4am	10-06- 2022 Thu 5am	10-06- 2022 Thu 6am	10-06- 2022 Thu 7am	10-06- 2022 Thu 8am	10-06- 2022 Thu 9am	10-06- 2022 Thu 10am	10-06- 2022 Thu : 11am	10-06- 2022 Thu 12pm		10-06- 2022 Thu 2pm
Houston Pilots N 610 Bridge	10.000	10.000	10.000	10.000	10.000	10.000	10.000	10.000	10.000	10.000	10.000	10.000	10.000	10.000	10.000	10.000	10.000	10.000	10.000	10.000	10.000	10.000	10.000	10.000	10.000	10.000	10.000	10.000	10.000	7.954	10.000	10.000	10.000	10.000	10.000	10.000
Houston Pilots M Kinder 1	10.000	10.000	10.000	10.000	10.000	10.000	10.000	10.000	10.000	10.000	10.000	10.000	10.000	10.000	10.000	10.000	10.000	10.000	10.000	10.000	10.000	10.000	10.000	10.000	10.000	10.000	10.000	10.000	10.000	7.974	10.000	10.000	10.000	10.000	10.000	10.000
Houston Pilots L Greens Bayou	10.000	10.000	10.000	10.000	10.000	10.000	10.000	10.000	10.000	10.000	10.000	10.000	10.000	10.000	10.000	10.000	10.000	10.000	10.000	10.000	10.000	10.000	10.000	10.000	10.000	8.988	10.000	9.014	9.488	8.000	10.000	10.000	10.000	10.000	10.000	10.000
Houston Pilots K Shell Crude	10.000	10.000	10.000	10.000	10.000	10.000	10.000	10.000	10.000	10.000	10.000	10.000	10.000	10.000	10.000	10.000	10.000	10.000	10.000	10.000	10.000	10.000	10.000	10.000	10.000	8.988	10.000	9.014	9.659	8.033	10.000	10.000	10.000	10.000	10.000	10.000
Houston Pilots J Lynchburg Ferrie	10.000	10.000	10.000	10.000	10.000	10.000	10.000	10.000	10.000	10.000	10.000	10.000	10.000	10.000	10.000	10.000	10.000	10.000	10.000	10.000	10.000	10.000	10.000	10.000	10.000	8.988	10.000	8.988	8.988	8.033	10.000	10.000	10.000	10.000	10.000	10.000
Houston Pilots I - Exxon 3	10.000	10.000	10.000	10.000	10.000	10.000	10.000	10.000	10.000	10.000	10.000	10.000	10.000	10.000	10.000	10.000	10.000	10.000	10.000	10.000	10.000	10.000	10.000	10.000	10.000	8.988	10.000	9.658	9.677	8.033	10.000	10.000	10.000	10.000	10.000	10.000
Houston Pilots H Morgans Point	10.000	10.000	10.000	10.000	10.000	10.000	10.000	10.000	10.000	10.000	10.000	10.000	10.000	10.000	10.000	10.000	10.000	10.000	10.000	10.000	10.000	10.000	10.000	10.000	10.000	8.988	10.000	9.736	10.000	8.033	10.000	10.000	10.000	10.000	10.000	10.000
Houston Pilots G 75/76	10.000	10.000	10.000	10.000	10.000	10.000	10.000	10.000	10.000	10.000	10.000	10.000	10.000	10.000	10.000	10.000	10.000	10.000	10.000	10.000	10.000	10.000	10.000	10.000	10.000	10.000	10.000	10.000	10.000	8.988	10.000	10.000	10.000	10.000	10.000	10.000
Houston Pilots F 63/64	10.000	10.000	10.000	10.000	10.000	10.000	10.000	10.000	10.000	10.000	10.000	10.000	10.000	10.000	10.000	10.000	10.000	10.000	10.000	10.000	10.000	10.000	10.000	10.000	10.000	10.000	10.000	10.000	10.000	9.636	10.000	10.000	10.000	10.000	10.000	10.000
Houston Pilots E 51/52	10.000	10.000	10.000	10.000	10.000	10.000	10.000	10.000	10.000	10.000	10.000	10.000	10.000	10.000	10.000	10.000	10.000	10.000	10.000	10.000	10.000	10.000	10.000	10.000	10.000	10.000	10.000	10.000	10.000	10.000	10.000	10.000	10.000	10.000	10.000	10.000
Houston Pilots D 37/38	10.000	10.000	10.000	10.000	10.000	10.000	10.000	10.000	10.000	10.000	10.000	10.000	10.000	10.000	10.000	10.000	10.000	10.000	10.000	10.000	10.000	10.000	10.000	10.000	10.000	10.000	10.000	10.000	10.000	10.000	10.000	10.000	10.000	10.000	10.000	10.000
Houston Pilots C 25/26	10.000	10.000	10.000	10.000	10.000	10.000	10.000	10.000	10.000	10.000	10.000	10.000	10.000	10.000	10.000	10.000	10.000	10.000	10.000	10.000	10.000	10.000	10.000	10.000	10.000	10.000	10.000	10.000	10.000	10.000	10.000	10.000	10.000	10.000	10.000	10.000
Houston Pilots B 11/12	10.000	10.000	10.000	10.000	10.000	10.000	10.000	10.000	10.000	10.000	10.000	10.000	10.000	10.000	10.000	10.000	10.000	10.000	10.000	10.000	10.000	10.000	10.000	10.000	10.000	10.000	10.000	10.000	10.000	10.000	10.000	10.000	10.000	10.000	10.000	10.000
Houston Pilots A 1 & 2 Bravo	10.000	10.000	10.000	10.000	10.000	10.000	10.000	10.000	10.000	10.000	10.000	10.000	10.000	10.000	10.000	10.000	10.000	10.000	10.000	10.000	10.000	10.000	10.000	10.000	10.000	10.000	10.000	10.000	10.000	10.000	10.000	9.822	10.000	10.000	10.000	10.000

Houston Pilots Wind Report







Sustained wind 13 MPH

Gusts 18 MPH

Wind from the N

WS: 13

G:18

N

Time	10-05- 2022 Wed 3am	10-05- 2022 Wed 4am	10-05- 2022 Wed 5am		10-05- 2022 Wed 7am	10-05- 2022 Wed 8am	10-05- 2022 Wed 9am	10-05- 2022 Wed 10am						10-05- 2022 Wed 4pm		10-05- 2022 Wed 6pm					10-05- 2022 Wed 11pm	10-06- 2022 Thu 12am	10-06- 2022 Thu 1am	10-06- 2022 Thu 2am	10-06- 2022 Thu 3am	10-06- 2022 Thu 4am	10-06- 2022 Thu 5am	10-06- 2022 Thu 6am	10-06- 2022 Thu 7am	10-06- 2022 Thu 8am	10-06- 2022 Thu 9am	10-06- 2022 Thu 10am	10-06- 2022 Thu 11am	10-06- 2022 Thu 12pm	10-06- 2022 Thu : 1pm	10-06- 2022 Thu 2pm
Houston Pilots N - 610 Bridge	WS: 3 G:6 NNE	WS: 3 G:8 NE	WS: 3 G:7 NE	WS: 3 G:6 NNE	WS: 3 G:7 NE	WS: 3 G:9 ENE	WS: 4 G:7 ENE	WS: 3 G:4 ENE	WS: 3 G:3 NNE	WS: 3 G:6 NE	WS: 4 G:8 ENE	WS: 4 G:8 NE	WS: 5 G:7 NE	WS: 6 G:8 NE	WS: 6 G:8 NE	WS: 7 G:8 E	WS: 8 G:9 ESE	WS: 7 G:8 SE	WS: 6 G:8 SSE	WS: 4 G:7 SSE	WS: 3 G:5 S	WS: 2 G:4 S	WS: 1 G:3 SSW	WS: 1 G:2 W	WS: 1 G:2 NNW	WS: 1 G:2 NNW	WS: 2 G:2 N	WS: 2 G:3 N	WS: 2 G:3 WNW	WS: 2 G:3 N	WS: 3 G:4 SSE	WS: 4 G:4 WNW	WS: 4 G:5 W	WS: 4 G:7 NNE	WS: 5 G:9 N	WS: 6 G:12 NNE
Houston Pilots M - Kinder 1	WS: 3 G:6 NNE	WS: 3 G:7 NNE	WS: 3 G:6 NE	WS: 3 G:6 NNE	WS: 3 G:7 NNE	WS: 3 G:9 ENE	WS: 4 G:7 ENE	WS: 3 G:4 ENE	WS: 3 G:3 NE	WS: 3 G:6 NNE	WS: 4 G:8 NE	WS: 5 G:9 NE	WS: 5 G:8 NE	WS: 6 G:8 NE	WS: 6 G:8 NE	WS: 7 G:9 E	WS: 8 G:9 SE	WS: 7 G:8 SE	WS: 6 G:8 SSE	WS: 4 G:7 SSE	WS: 3 G:5 S	WS: 2 G:4 S	WS: 1 G:3 SSW	WS: 1 G:2 W	WS: 1 G:2 NNW	WS: 1 G:2 SSW	WS: 2 G:2 N	WS: 2 G:3 N	WS: 2 G:3 SE	WS: 2 G:3 N	WS: 3 G:4 SSW	WS: 4 G:4 W	WS: 4 G:5 WSW	WS: 4 G:7 NE	WS: 5 G:9 NNE	WS: 6 G:11 NE
Houston Pilots L - Greens Bayou	WS: 4 G:7 SE	WS: 3 G:6 ESE	WS: 3 G:6 SSE	WS: 3 G:6 NE	WS: 3 G:7 NNE	WS: 3 G:8 NE	WS: 3 G:7 ENE	WS: 3 G:4 ENE	WS: 3 G:3 NNE	WS: 3 G:6 NE	WS: 4 G:8 NE	WS: 5 G:8 NE	WS: 6 G:8 ENE	WS: 6 G:8 NE	WS: 6 G:8 NE	WS: 7 G:9 E	WS: 7 G:9 SE	WS: 6 G:8 SE	WS: 5 G:8 SSE	WS: 4 G:7 SSE	WS: 3 G:5 S	WS: 2 G:4 S	WS: 1 G:3 SSW	WS: 1 G:2 WNW	WS: 1 G:2 NNW	WS: 1 G:3 ENE	WS: 2 G:2 NNW	WS: 2 G:3 NNW	WS: 2 G:3 NNE	WS: 2 G:4 N	WS: 3 G:5 WNW	WS: 4 G:5 WNW	WS: 4 G:5 W	WS: 4 G:7 NE	WS: 4 G:9 NNE	WS: 6 G:11 NNE
Houston Pilots K - Shell Crude	WS: 3 G:7 SE	WS: 3 G:6 SSE	WS: 3 G:6 SW	WS: 3 G:6 ESE	WS: 3 G:6 NE	WS: 3 G:8 NE	WS: 3 G:7 ENE	WS: 3 G:4 NE	WS: 3 G:3 NE	WS: 4 G:6 E	WS: 4 G:8 E	WS: 5 G:8 E	WS: 5 G:8 ESE	WS: 6 G:8 E	WS: 6 G:8 ENE	WS: 7 G:9 ESE	WS: 8 G:9 SE	WS: 6 G:8 SE	WS: 5 G:8 SSE	WS: 4 G:7 SSE	WS: 3 G:5 SSE	WS: 2 G:4 S	WS: 1 G:3 SSW	WS: 1 G:2 WNW	WS: 1 G:2 NNW	WS: 1 G:3 N	WS: 2 G:2 SSW	WS: 2 G:3 S	WS: 2 G:4 N	WS: 2 G:4 N	WS: 3 G:5 S	WS: 4 G:5 SSW	WS: 4 G:5 SSE	WS: 4 G:7 NNE	WS: 5 G:9 NNE	WS: 6 G:11 NNE
Houston Pilots J - Lynchburg Ferries	WS: 4 G:9 SSE	WS: 3 G:7 SSW	WS: 3 G:6 W	WS: 3 G:6 SSE	WS: 3 G:7 NE	WS: 3 G:8 NE	WS: 3 G:7 ENE	WS: 3 G:4 NE	WS: 2 G:3 NE	WS: 3 G:5 SSE	WS: 4 G:7 S	WS: 4 G:7 S	WS: 5 G:8 SSW	WS: 6 G:8 SE	WS: 5 G:7 SE	WS: 7 G:9 SE	WS: 8 G:10 SE	WS: 6 G:9 SSE	WS: 5 G:8 SSE	WS: 4 G:7 SSE	WS: 3 G:5 SSE	WS: 3 G:5 S	WS: 2 G:4 S	WS: 2 G:3 NW	WS: 2 G:3 NNW	WS: 2 G:3 N	WS: 3 G:3 SSE	WS: 3 G:4 E	WS: 3 G:4 N	WS: 3 G:4 N	WS: 4 G:5 SSW	WS: 4 G:5 NNW	WS: 4 G:5 NNW	WS: 4 G:7 SSW	WS: 4 G:9 NNE	WS: 6 G:10 NNE
Houston Pilots I - Exxon 3	WS: 4 G:10 ENE	WS: 3 G:7 SSE	WS: 3 G:7 S	WS: 3 G:7 SE	WS: 3 G:7 ESE	WS: 2 G:8 NE	WS: 3 G:7 ENE	WS: 3 G:4 NE	WS: 2 G:3 ENE	WS: 3 G:4 SE	WS: 4 G:6 SSE	WS: 5 G:7 S	WS: 5 G:7 S	WS: 5 G:8 SSE	WS: 6 G:8 SE	WS: 8 G:10 SE	WS: 8 G:11 SE	WS: 7 G:10 SSE	WS: 6 G:9 SSE	WS: 5 G:8 SSE	WS: 4 G:7 SSE	WS: 4 G:6 SSE	WS: 3 G:4 SSE	WS: 3 G:4 NW	WS: 3 G:4 NNW	WS: 3 G:4 SE	WS: 3 G:4 SE	WS: 4 G:5 NE	WS: 4 G:5 N	WS: 4 G:5 NNE	WS: 4 G:5 SSW	WS: 5 G:6 W	WS: 4 G:5 NNW	WS: 4 G:6 W	WS: 4 G:8 NNE	WS: 6 G:9 NE
Houston Pilots H - Morgans Point	WS: 5 G:10 NE	WS: 4 G:8 ESE	WS: 4 G:7 ESE	WS: 4 G:7 E	WS: 4 G:7 ESE	WS: 4 G:7 NE	WS: 4 G:7 ENE	WS: 4 G:5 ENE	WS: 3 G:3 ENE	WS: 3 G:4 ESE	WS: 5 G:6 ESE	WS: 6 G:8 SSE	WS: 7 G:8 SSE	WS: 6 G:8 SSE	WS: 9 G:11 SE	WS: 8 G:11 SE	WS: 8 G:12 SSE	WS: 7 G:11 SSE	WS: 6 G:10 SSE	WS: 6 G:9 SSE	WS: 5 G:8 SSE	WS: 4 G:7 SSE	WS: 3 G:5 SSE	WS: 3 G:4 SSW	WS: 3 G:4 NNW	WS: 3 G:4 WNW	WS: 3 G:4 NNW	WS: 4 G:5 ESE	WS: 4 G:6 NNE	WS: 4 G:6 NE	WS: 4 G:6 SSW	WS: 5 G:6 SE	WS: 4 G:6 WSW	WS: 4 G:6 S	WS: 4 G:7 ENE	WS: 5 G:8 ESE
Houston Pilots G - 75/76	WS: 8 G:10 ENE	WS: 7 G:9 NE	WS: 7 G:8 NNE	WS: 7 G:8 NE	WS: 7 G:7 ENE	WS: 7 G:8 NE	WS: 7 G:8 ENE	WS: 6 G:7 ENE	WS: 5 G:5 ENE	WS: 4 G:5 E	WS: 5 G:6 ESE	WS: 6 G:7 SSE	WS: 7 G:8 SSE	WS: 8 G:9 SSE	WS: 12 G:13 SSE	WS: 9 G:11 SE	WS: 9 G:12 SSE	WS: 8 G:12 SSE	WS: 8 G:11 SSE	WS: 7 G:11 SSE	WS: 6 G:9 SSE	WS: 5 G:8 SSE	WS: 4 G:6 SSE	WS: 3 G:6 SSE	WS: 3 G:5 WNW	WS: 4 G:5 N	WS: 4 G:5 N	WS: 5 G:6 WSW	WS: 6 G:7 ENE	WS: 6 G:7 NE	WS: 5 G:7 ESE	WS: 5 G:7 N	WS: 5 G:7 NNE	WS: 4 G:6 ENE	WS: 4 G:7 SE	WS: 5 G:7 SE
Houston Pilots F - 63/64	WS: 9 G:10 ENE	WS: 9 G:10 NE	WS: 8 G:9 NE	WS: 8 G:9 NE	WS: 8 G:8 ENE	WS: 8 G:8 ENE	WS: 8 G:8 ENE	WS: 7 G:7 NE	WS: 5 G:5 NE	WS: 4 G:4 NE	WS: 3 G:4 E	WS: 4 G:6 SSE	WS: 6 G:7 SSE	WS: 9 G:10 SSE	WS: 12 G:13 SSE	WS: 9 G:12 SE	WS: 9 G:12 SE	WS: 8 G:12 SSE	WS: 8 G:11 SSE	WS: 7 G:11 SSE	WS: 6 G:9 SSE	WS: 5 G:8 SSE	WS: 4 G:7 SSE	WS: 4 G:6 SSE	WS: 3 G:5 ESE	WS: 3 G:4 W	WS: 5 G:5 SSE	WS: 5 G:6 ENE	WS: 6 G:8 N	WS: 6 G:8 N	WS: 6 G:8 N	WS: 6 G:8 N	WS: 5 G:7 NNE	WS: 4 G:6 NE	WS: 4 G:6 ESE	WS: 4 G:7 SSE
Houston Pilots E - 51/52	WS: 9 G:10 ENE	WS: 9 G:10 NE	WS: 9 G:10 NE	WS: 9 G:10 ENE	WS: 8 G:8 ENE	WS: 8 G:9 NE	WS: 8 G:8 NE	WS: 6 G:6 NE	WS: 4 G:5 NE	WS: 4 G:4 SE	WS: 3 G:4 SSW	WS: 2 G:4 SSW	WS: 4 G:6 SSE	WS: 8 G:10 SSE	WS: 12 G:13 SSE	WS: 9 G:11 SE	WS: 9 G:12 SE	WS: 8 G:11 SE	WS: 8 G:11 SSE	WS: 8 G:11 SSE	WS: 7 G:9 SSE	WS: 6 G:8 SSE	WS: 5 G:8 SSE	WS: 4 G:6 SE	WS: 3 G:5 E	WS: 3 G:4 NE	WS: 5 G:5 NNE	WS: 6 G:7 N	WS: 7 G:8 N	WS: 7 G:8 N	WS: 7 G:8 N	WS: 7 G:8 N	WS: 6 G:7 NNE	WS: 5 G:6 NNE	WS: 4 G:5 ESE	WS: 4 G:6 SSE
Houston Pilots D - 37/38	WS: 9 G:10 ENE	WS: 9 G:10 NE	WS: 9 G:10 NE	WS: 9 G:10 NE	WS: 8 G:8 ENE	WS: 8 G:8 NE	WS: 8 G:8 NE	WS: 6 G:7 NE	WS: 5 G:5 NE	WS: 5 G:5 ENE	WS: 5 G:5 SW	WS: 3 G:4 SW	WS: 2 G:5 SSE	WS: 8 G:9 SE	WS: 11 G:12 SE	WS: 9 G:11 SE	WS: 9 G:11 SE	WS: 8 G:11 SE	WS: 8 G:11 SE	WS: 8 G:11 SSE	WS: 7 G:10 SSE	WS: 6 G:9 SSE	WS: 5 G:8 SSE	WS: 4 G:7 SE	WS: 3 G:5 ESE	WS: 3 G:4 NE	WS: 4 G:5 NE	WS: 6 G:7 N	WS: 7 G:8 N	WS: 7 G:8 N	WS: 7 G:9 NNE	WS: 7 G:9 N	WS: 7 G:8 N	WS: 5 G:7 NNE	WS: 4 G:6 ENE	WS: 4 G:6 SE
Houston Pilots C - 25/26	WS: 8 G:10 NE	WS: 8 G:10 NE	WS: 8 G:10 NE	WS: 8 G:9 NE	WS: 7 G:8 ENE	WS: 7 G:8 ENE	WS: 7 G:8 NE	WS: 6 G:7 NE	WS: 6 G:6 NE	WS: 5 G:6 NE	WS: 5 G:6 SE	WS: 4 G:5 SSE	WS: 3 G:5 ESE	WS: 8 G:8 SE	WS: 10 G:10 SE	WS: 8 G:10 SE	WS: 8 G:11 SE	WS: 8 G:11 SE	WS: 8 G:11 SE	WS: 7 G:11 SE	WS: 6 G:10 SE	WS: 6 G:9 SE	WS: 5 G:8 SE	WS: 4 G:7 SE	WS: 3 G:5 ESE	WS: 3 G:4 ENE	WS: 4 G:5 NNE	WS: 5 G:6 NNE	WS: 6 G:8 NNE	WS: 7 G:8 NNE	WS: 7 G:9 NNE	WS: 7 G:9 NNE	WS: 7 G:8 N	WS: 6 G:7 NNE	WS: 5 G:6 NNE	WS: 4 G:6 ESE
Houston Pilots B - 11/12	WS: 7 G:9 NE	WS: 8 G:10 NE	WS: 8 G:10 NE	WS: 7 G:9 NE	WS: 7 G:8 NE	WS: 7 G:8 NE	WS: 7 G:8 NE	WS: 7 G:7 NE	WS: 7 G:7 ENE	WS: 7 G:7 ENE	WS: 6 G:7 E	WS: 5 G:6 ESE	WS: 6 G:6 ESE	WS: 8 G:9 SE	WS: 9 G:10 SE	WS: 8 G:10 SE	WS: 8 G:10 SE	WS: 8 G:11 SE	WS: 8 G:11 SE	WS: 8 G:11 SE	WS: 7 G:10 SE	WS: 6 G:9 SE	WS: 5 G:8 SE	WS: 5 G:7 SE	WS: 4 G:6 ESE	WS: 3 G:5 ENE	WS: 4 G:5 NNE	WS: 5 G:6 NNE	WS: 6 G:7 NNE	WS: 7 G:8 NNE	WS: 7 G:9 NNE	WS: 7 G:9 NNE	WS: 7 G:8 NNE	WS: 6 G:7 NNE	WS: 5 G:6 NE	WS: 4 G:6 ESE
Houston Pilots A - 1 & 2 Bravo	WS: 7 G:8 NE	WS: 8 G:9 NE	WS: 9 G:9 NE	WS: 9 G:9 NE	WS: 8 G:8 NE	WS: 8 G:8 NE	WS: 9 G:9 NE	WS: 10 G:10 NE	WS: 10 G:10 NE	WS: 9 G:10 ENE	WS: 8 G:8 ENE	WS: 7 G:7 E	WS: 8 G:8 ESE	WS: 8 G:8 SE	WS: 9 G:9 SE	WS: 8 G:10 ESE	WS: 8 G:10 SE	WS: 9 G:11 SE	WS: 9 G:12 SE	WS: 9 G:12 SE	WS: 8 G:11 SE	WS: 7 G:10 SE	WS: 6 G:9 SE	WS: 5 G:8 SE	WS: 4 G:7 ESE	WS: 4 G:6 E	WS: 4 G:6 NE	WS: 6 G:7 NNE	WS: 7 G:8 NNE	WS: 8 G:9 NNE	WS: 8 G:10 NNE	WS: 8 G:10 NNE	WS: 7 G:9 NNE	WS: 6 G:7 NE	WS: 5 G:6 E	WS: 5 G:6 SE

See slides below for official thoughts on winds.

Houston Pilots: Wed. 10/5/2022





Forecast Discussion

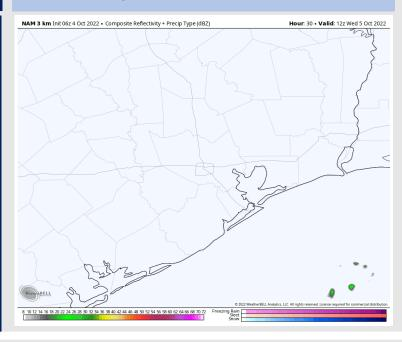
Precip: Anticipating dry conditions throughout the day.

Wind: Variable winds this morning at 2-7 MPH (5-10 MPH closer to the boarding station). Near 7AM winds will be out of the NE and gradually increase to 5-10 MPH. Near ~1 PM, watching for winds to shift more out of the E. Expecting winds to be more out of the SE by 5 PM. Gusts 10 – 15 MPH will be possible 5 – 11 PM.

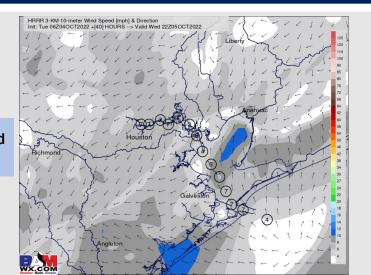
Temps: High temps today near 80 F at the boarding station and in the upper 80s for all other stations.

Visibility: Very isolated pockets of lower visibility (3-5 miles) around the HOU metro area will be possible through 9 AM, however not expecting impacts at the stations.

Precip Forecast: 10 AM CT



Wind Speed 5 PM CT





High Temps Today

Houston Pilots: Thurs. 10/6/2022





Forecast Discussion

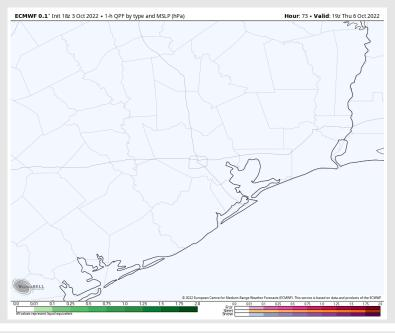
Precip: Anticipating dry conditions for the day on Thursday.

Wind: Expecting sustained winds of 5-8 MPH out of the SE early Thursday AM for all stations. After 5 AM, winds shift out of the NE at 5-10 MPH until 4 PM. After 4 PM, winds shift to back out of the SE at 7-12 MPH for the rest of the day.

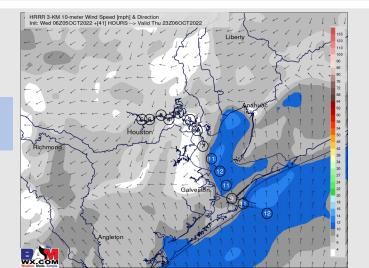
Temps: High temps hover near 80 F near the boarding station and upper 80s/ near 90 F at all other stations.

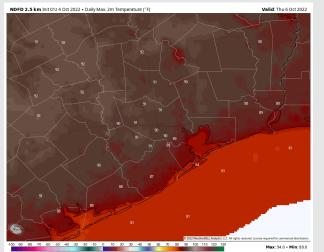
Visibility: Eyeing the 5-9 AM window for some patchy reduced visibility possible near the downtown Houston area. Chances of seeing pockets of reduced visibility north of Greens Bayou cannot be fully ruled out, however the threat is low as of now.

Precip Forecast: 2 PM CT



Wind Speed 6 PM CT





High Temps Thursday

Houston Pilots: Fri. 10/7/2022





Forecast Discussion

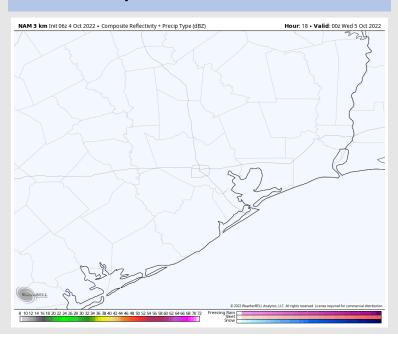
Precip: Anticipating dry conditions for Friday, but will watch for a few isolated shower chances possible after sundown Friday.

Wind: Winds 5-10 MPH out of the NW during the AM hours on Friday. After noon, winds veer to the NE and eventually to the SE by 4 PM at 3-8 MPH. Winds increase again to 6-11 MPH out of the SSE by 7 PM through the rest of the evening hours.

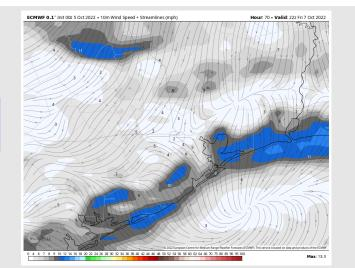
Temps: High temperatures in the low 80s near the boarding station and low 90s at all other stations.

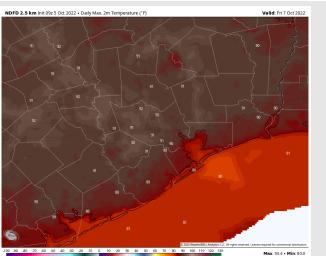
Visibility: Not anticipating fog concerns at this time.

Precip Forecast: 7 PM CT



Wind Speed 5 PM CT



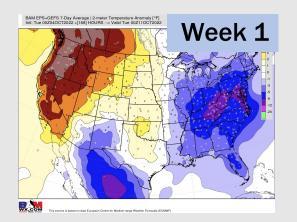


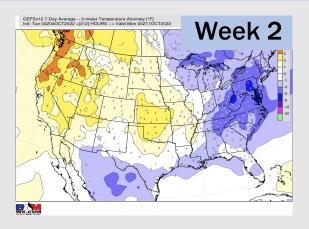
High Temps Friday

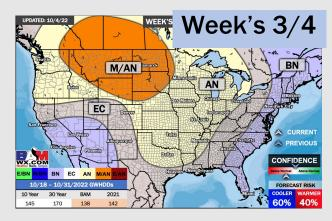
Houston Pilots: 10/5/22



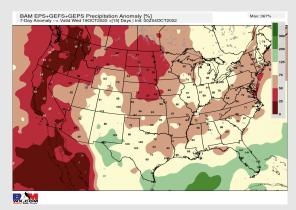


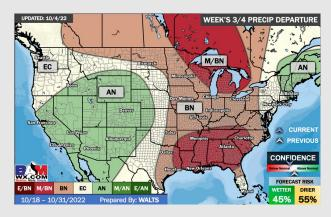












- Temperatures expected to be near normal for the next week. Expecting the next several days to be drier.
- Week 2 likely features near normal temperatures and below normal precipitation.
- The weeks 3/4 timeframe into late October looks to feature near normal temperatures and below normal risks for precip.