Houston Pilots Forecast Package Houston Pilots

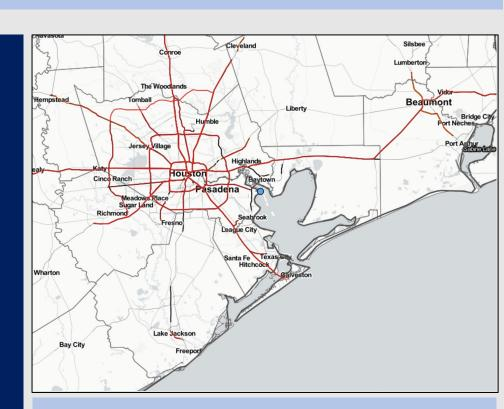
Updated: 7:30 AM CT

Friday, October 14, 2022

Forecaster: Tyler Hollingsworth

Weather Headlines

- Anticipating the next best shot of rain to move in Sunday afternoon.
- No direct tropical activity is favored in SE TX over the next 7-10 days.
- Some gusts of 20+ MPH possible over next couple of days. More details on wind forecasts for each day below.



Radar/ NWS Alerts: 7:10 AM CT



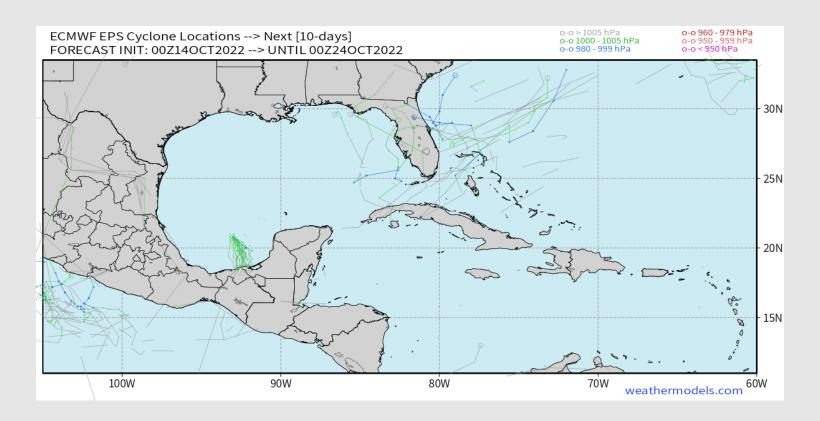
As always, please do not hesitate to reach out to us with any forecast questions via the chat option on the Weather Porthole or our on-call number, (317)-560-8122 press 1 for forecast questions.

Houston Pilots Extended Range Tropical Report





European Data Tracks Next 10 Days



There are no tropical threats associated with Karl nor any anticipated tropical activity for SE TX over the next 7-10 days.



Houston Pilots Visibility Report







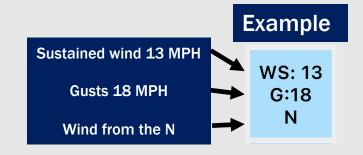
	10-14- 2022 Fri 4am		10-14- 2022 Fri 6am	10-14- 2022 Fri 7am	10-14- 2022 Fri 8am	10-14- 2022 Fri 9am		10-14- 2022 Fri 11am	10-14- 2022 Fri 12pm	10-14- 2022 Fri 1pm	10-14- 2022 Fri 2pm	10-14- 2022 Fri 3pm				10-14- 2022 Fri 7pm	10-14- 2022 Fri 8pm	10-14- 2022 Fri 9pm	10-14- 2022 Fri 10pm				10-15- 2022 Sat 2 2am	10-15- 2022 Sat : 3am	10-15- 2022 Sat 2 4am			10-15- 2022 Sat 7am	10-15- 2022 Sat 8am	10-15- 2022 Sat 9am	10-15- 2022 Sat 10am	10-15- 2022 Sat 11am	10-15- 2022 Sat : 12pm	10-15- 2022 Sat 2 1pm	10-15- 2022 Sat 2 2pm	10-15- :022 Sat 3pm
Houston Pilots N - 610 Bridge	10.000	10.00	0 10.00	0 10.00	0 10.000	10.000	0 10.000	10.000	10.000	10.000	10.000	10.000	10.000	10.000	10.000	10.000	10.000	10.000	10.000	10.000	10.000	10.000	10.000	7.954	6.964	6.964	6.513	6.513	4.931	10.000	10.000	10.000	10.000	10.000	10.000 1	10.000
Houston Pilots M - Kinder 1	10.000	10.00	0 10.00	0 10.00	0 10.000	10.000	0 10.000	10.000	10.000	10.000	10.000	10.000	10.000	10.000	10.000	10.000	10.000	10.000	10.000	10.000	10.000	10.000	10.000	8.225	7.462	7.436	6.700	6.661	5.581	10.000	10.000	10.000	10.000	10.000	10.000 1	10.000
Houston Pilots L - Greens Bayou	10.000	10.00	0 10.00	0 10.00	0 10.000	10.000	0 10.000	10.000	10.000	10.000	10.000	10.000	10.000	10.000	10.000	10.000	10.000	10.000	10.000	10.000	10.000	10.000	10.000	8.560	8.133	8.133	7.706	9.480	7.312	10.000	10.000	10.000	10.000	10.000	10.000 1	10.000
Houston Pilots K - Shell Crude	10.000	10.00	0 10.00	0 10.00	0 10.000	10.000	0 10.000	10.000	10.000	10.000	10.000	10.000	10.000	10.000	10.000	10.000	10.000	10.000	10.000	10.000	10.000	10.000	10.000	10.000	10.000	10.000	10.000	10.000	10.000	10.000	10.000	10.000	10.000	10.000	10.000 1	10.000
Houston Pilots J - Lynchburg Ferries	10.000	10.00	0 10.00	0 10.00	0 10.000	10.000	0 10.000	10.000	10.000	10.000	10.000	10.000	10.000	10.000	10.000	10.000	10.000	10.000	10.000	10.000	10.000	10.000	10.000	10.000	10.000	10.000	10.000	10.000	10.000	10.000	10.000	10.000	10.000	10.000	10.000 1	10.000
Houston Pilots I - Exxon 3	10.000	10.00	0 10.00	0 10.00	0 10.000	10.000	0 10.000	10.000	10.000	10.000	10.000	10.000	10.000	10.000	10.000	10.000	10.000	10.000	10.000	10.000	10.000	10.000	10.000	10.000	10.000	10.000	10.000	10.000	10.000	10.000	10.000	10.000	10.000	10.000	10.000 1	10.000
Houston Pilots H - Morgans Point	10.000	10.00	0 10.00	0 10.00	0 10.000	10.000	0 10.000	10.000	10.000	10.000	10.000	10.000	10.000	10.000	10.000	10.000	10.000	10.000	10.000	10.000	10.000	10.000	10.000	10.000	10.000	10.000	10.000	10.000	10.000	10.000	10.000	10.000	10.000	10.000	10.000 1	10.000
Houston Pilots G - 75/76	10.000	10.00	0 10.00	0 10.00	0 10.000	10.000	0 10.000	10.000	10.000	10.000	10.000	10.000	10.000	10.000	10.000	10.000	10.000	10.000	10.000	10.000	10.000	10.000	10.000	10.000	10.000	10.000	10.000	10.000	10.000	10.000	10.000	10.000	10.000	10.000	10.000 1	10.000
Houston Pilots F - 63/64	10.000	10.00	0 10.00	0 10.00	0 10.000	10.000	0 10.000	10.000	10.000	10.000	10.000	10.000	10.000	10.000	10.000	10.000	10.000	10.000	10.000	10.000	10.000	10.000	10.000	10.000	10.000	10.000	10.000	10.000	10.000	10.000	10.000	10.000	10.000	10.000	10.000 1	0.000
Houston Pilots E - 51/52	10.000	10.00	0 10.00	0 10.00	0 10.000	10.000	0 10.000	10.000	10.000	10.000	10.000	10.000	10.000	10.000	10.000	10.000	10.000	10.000	10.000	10.000	10.000	10.000	10.000	10.000	10.000	10.000	10.000	10.000	10.000	10.000	10.000	10.000	10.000	10.000	10.000 1	10.000
Houston Pilots D - 37/38	10.000	10.00	0 10.00	0 10.00	0 10.000	10.000	10.000	10.000	10.000	10.000	10.000	10.000	10.000	10.000	10.000	10.000	10.000	10.000	10.000	10.000	10.000	10.000	10.000	10.000	10.000	10.000	10.000	10.000	10.000	10.000	10.000	10.000	10.000	10.000	10.000 1	0.000

Houston Pilots Wind Report









Time								10-14- 2022 Fri 11am																						10-15- 2022 Sat 9am				10-15- 2022 Sat 2 1pm		
Houston Pilots N - 610 Bridge	WS: 2 G:7 NE	WS: 4 G:10 NNE	WS: 6 G:12 NNE	WS: 5 G:12 NNE	WS: 4 G:10 NE	WS: 6 G:13 NE	WS: 6 G:10 ENE	WS: 6 G:9 ENE	WS: 6 G:8 E	WS: 6 G:8 ESE	WS: 7 G:8 SE	WS: 8 G:9 SE	WS: 9 G:11 SE	WS: 9 G:12 SE	WS: 9 G:13 SE	WS: 8 G:11 SE	WS: 7 G:10 SE	WS: 6 G:9 SSE	WS: 5 G:8 SSE	WS: 4 G:8 SSE	WS: 4 G:8 SSE	WS: 4 G:7 SSE	WS: 4 G:7 SSE	WS: 3 G:7 SSE	WS: 3 G:7 SSE	WS: 3 G:5 SSE	WS: 2 G:5 SSE	WS: 2 G:4 SE	WS: 2 G:5 SE	WS: 4 G:7 S	WS: 6 G:9 S	WS: 6 G:8 S	WS: 6 G:10 SSE	WS: 7 G:10 SSE	WS: 8 G:11 SE	WS: 9 G:13 SE
Houston Pilots M - Kinder 1	WS: 3 G:7 NE	WS: 4 G:10 NNE	WS: 6 G:13 NNE	WS: 5 G:12 NNE	WS: 4 G:11 NE	WS: 6 G:14 NE	WS: 6 G:10 ENE	WS: 6 G:9 ENE	WS: 6 G:8 ESE	WS: 6 G:8 ESE	WS: 7 G:8 SE	WS: 8 G:10 SE	WS: 9 G:11 SE	WS: 9 G:12 SE	WS: 8 G:13 SE	WS: 8 G:11 SE	WS: 7 G:10 SE	WS: 6 G:9 SSE	WS: 5 G:8 SSE	WS: 4 G:8 SSE	WS: 4 G:8 SSE	WS: 4 G:8 SSE	WS: 4 G:7 SSE	WS: 3 G:7 SSE	WS: 3 G:7 SSE	WS: 3 G:6 SSE	WS: 2 G:5 SSE	WS: 2 G:4 SE	WS: 2 G:5 SE	WS: 4 G:7 S	WS: 6 G:9 S	WS: 6 G:8 S	WS: 7 G:9 SSE	WS: 8 G:10 SSE	WS: 9 G:11 SE	WS: 10 G:13 SE
Houston Pilots L - Greens Bayou	WS: 3 G:7 NNE	WS: 4 G:10 NNE	WS: 6 G:13 NNE	WS: 5 G:12 NNE	WS: 4 G:12 NE	WS: 6 G:14 NE	WS: 6 G:10 ENE	WS: 6 G:9 E	WS: 6 G:8 ESE	WS: 6 G:8 ESE	WS: 7 G:9 SE	WS: 8 G:10 SSE	WS: 9 G:12 SE	WS: 9 G:13 SE	WS: 9 G:13 SE	WS: 8 G:11 SE	WS: 7 G:10 SSE	WS: 6 G:9 SSE	WS: 5 G:8 SSE	WS: 4 G:8 SSE	WS: 4 G:8 SSE	WS: 4 G:8 SSE	WS: 4 G:7 SSE	WS: 3 G:7 SSE	WS: 3 G:7 SSE	WS: 3 G:6 SSE	WS: 2 G:6 SSE	WS: 2 G:5 SSE	WS: 2 G:5 SE	WS: 4 G:7 SSE	WS: 6 G:9 S	WS: 6 G:8 S	WS: 7 G:10 SSE	WS: 8 G:10 SSE	WS: 9 G:11 SE	WS: 10 G:13 SE
Houston Pilots K - Shell Crude	WS: 3 G:7 NNE	WS: 4 G:10 NNE	WS: 6 G:13 NNE	WS: 5 G:12 NNE	WS: 4 G:11 NE	WS: 6 G:14 NE	WS: 6 G:10 ENE	WS: 6 G:9 E	WS: 7 G:9 ESE	WS: 7 G:8 ESE	WS: 7 G:9 SE	WS: 9 G:11 SE	WS: 9 G:12 SE	WS: 9 G:13 SE	WS: 9 G:13 SE	WS: 8 G:11 SE	WS: 7 G:10 SSE	WS: 6 G:9 SSE	WS: 5 G:8 SSE	WS: 4 G:7 SSE	WS: 4 G:8 SSE	WS: 4 G:8 SSE	WS: 4 G:7 SSE	WS: 3 G:7 SSE	WS: 3 G:7 SSE	WS: 3 G:6 SSE	WS: 3 G:6 SSE	WS: 2 G:5 SSE	WS: 2 G:5 SE	WS: 4 G:8 SSE	WS: 6 G:9 S	WS: 6 G:8 S	WS: 7 G:10 SSE	WS: 8 G:11 SE	WS: 10 G:12 SE	WS: 11 G:13 SE
Houston Pilots J - Lynchburg Ferries	WS: 3 G:7 NNE	WS: 5 G:10 N	WS: 6 G:13 NNE	WS: 5 G:13 NNE	WS: 4 G:13 NNE	WS: 6 G:14 NE	WS: 6 G:10 ENE	WS: 7 G:10 E	WS: 7 G:9 ESE	WS: 7 G:8 ESE	WS: 8 G:9 SSE	WS: 9 G:11 SSE	WS: 10 G:13 SSE	WS: 10 G:14 SSE	WS: 9 G:14 SSE	WS: 8 G:12 SSE	WS: 7 G:11 SSE	WS: 6 G:10 SSE	WS: 5 G:9 SSE	WS: 5 G:8 SSE	WS: 5 G:8 SSE	WS: 5 G:8 SSE	WS: 5 G:7 SSE	WS: 4 G:7 SSE	WS: 4 G:8 SSE	WS: 4 G:7 SSE	WS: 3 G:7 SSE	WS: 3 G:5 SSE	WS: 3 G:6 SE	WS: 4 G:8 SSE	WS: 6 G:9 S	WS: 6 G:9 S	WS: 7 G:10 SSE	WS: 9 G:11 SE	WS: 10 G:12 SE	WS: 11 G:13 SE
Houston Pilots I - Exxon 3	WS: 3 G:8 NNE	WS: 4 G:10 N	WS: 6 G:14 NNE	WS: 5 G:14 NNE	WS: 4 G:13 NNE	WS: 6 G:15 NE	WS: 7 G:11 ENE	WS: 7 G:11 E	WS: 8 G:10 ESE	WS: 7 G:9 SE	WS: 8 G:10 SSE	WS: 10 G:12 SSE	WS: 10 G:13 SSE	WS: 10 G:14 SSE	WS: 9 G:14 SSE	WS: 9 G:12 SSE	WS: 7 G:11 SSE	WS: 7 G:11 SSE	WS: 6 G:10 SSE	WS: 6 G:9 SSE	WS: 6 G:9 SSE	WS: 6 G:9 SSE	WS: 6 G:9 S	WS: 5 G:9 SSE	WS: 5 G:9 S	WS: 5 G:8 S	WS: 4 G:8 S	WS: 4 G:7 S	WS: 4 G:7 SSE	WS: 5 G:8 S	WS: 6 G:9 S	WS: 7 G:9 SSE	WS: 8 G:10 SSE	WS: 10 G:11 SE	WS: 10 G:12 SSE	WS: 11 G:13 SE
Houston Pilots H - Morgans Point	WS: 4 G:8 NNE	WS: 5 G:10 NNE	WS: 8 G:14 NNE	WS: 7 G:15 NNE	WS: 6 G:15 NNE	WS: 8 G:15 NE	WS: 9 G:13 ENE	WS: 9 G:13 E	WS: 9 G:11 E	WS: 7 G:9 ESE	WS: 8 G:10 SSE	WS: 11 G:13 SSE	WS: 11 G:14 SSE	WS: 11 G:14 SSE	WS: 10 G:13 SSE	WS: 9 G:12 SSE	WS: 8 G:12 SSE	WS: 8 G:11 SSE	WS: 7 G:11 SSE	WS: 7 G:11 SSE	WS: 7 G:11 SSE	WS: 7 G:11 SSE	WS: 7 G:11 S	WS: 6 G:11 SSE	WS: 6 G:11 S	WS: 6 G:10 S	WS: 5 G:10 S	WS: 5 G:9 S	WS: 5 G:9 S	WS: 5 G:9 S	WS: 6 G:9 S	WS: 7 G:9 SSE	WS: 8 G:10 SE	WS: 9 G:11 SE	WS: 10 G:12 SE	WS: 11 G:13 SE
Houston Pilots G - 75/76	WS: 7 G:8 NNE	WS: 8 G:9 NNE	WS: 12 G:14 NNE	WS: 11 G:15 NNE	WS: 11 G:16 NE	WS: 12 G:15 NE	WS: 12 G:15 ENE	WS: 11 G:14 ENE	WS: 8 G:12 E	WS: 6 G:9 SE	WS: 10 G:11 SSE	WS: 13 G:14 SSE	WS: 13 G:15 SSE	WS: 12 G:14 SSE	WS: 11 G:13 SSE	WS: 9 G:13 SSE	WS: 9 G:12 SSE	WS: 9 G:13 SSE	WS: 9 G:13 SSE	WS: 9 G:12 SSE	WS: 9 G:12 SSE	WS: 9 G:12 SSE	WS: 9 G:12 S	WS: 8 G:12 S	WS: 8 G:12 S	WS: 7 G:12 S	WS: 7 G:11 S	WS: 6 G:10 S	WS: 6 G:10 S	WS: 6 G:9 S	WS: 7 G:9 S	WS: 7 G:10 SSE	WS: 9 G:11 SE	WS: 10 G:12 SE	WS: 10 G:13 SE	WS: 11 G:14 SE
Houston Pilots F - 63/64	WS: 9 G:9 NNE	WS: 9 G:9 NE	WS: 12 G:13 NNE	WS: 13 G:15 NNE	WS: 13 G:15 NE	WS: 14 G:16 NE	WS: 13 G:15 ENE	WS: 10 G:13 ENE	WS: 7 G:11 E	WS: 7 G:10 SE	WS: 12 G:13 SE	WS: 13 G:15 SE	WS: 13 G:14 SE	WS: 12 G:14 SE	WS: 11 G:13 SE	WS: 9 G:12 SE	WS: 9 G:12 SE	WS: 9 G:12 SE	WS: 9 G:13 SSE	WS: 9 G:13 SSE	WS: 10 G:13 SSE	WS: 9 G:13 SSE	WS: 9 G:13 SSE	WS: 9 G:13 SSE	WS: 9 G:13 S	WS: 8 G:12 S	WS: 8 G:11 S	WS: 7 G:11 S	WS: 7 G:10 S	WS: 7 G:10 S	WS: 7 G:10 SSE	WS: 8 G:10 SE	WS: 9 G:11 SE	WS: 10 G:12 SE	WS: 10 G:13 SE	WS: 11 G:14 SE
Houston Pilots E - 51/52	WS: 9 G:10 NNE	WS: 9 G:9 NE	WS: 11 G:12 NE	WS: 14 G:15 NNE	WS: 14 G:16 NE	WS: 14 G:16 NE	WS: 12 G:15 ENE	WS: 10 G:14 E	WS: 9 G:13 ESE	WS: 11 G:13 ESE	WS: 13 G:14 ESE	WS: 13 G:14 SE	WS: 13 G:14 SE	WS: 12 G:13 SE	WS: 11 G:12 SE	WS: 10 G:12 SE	WS: 9 G:12 SE	WS: 10 G:12 SE	WS: 10 G:13 SSE	WS: 9 G:13 SSE	WS: 9 G:13 S	WS: 9 G:12 SSE	WS: 8 G:12 S	WS: 8 G:11 S	WS: 7 G:11 S	WS: 8 G:10 S	WS: 8 G:10 SSE	WS: 8 G:10 SSE	WS: 9 G:11 SE	WS: 10 G:12 SE		WS: 11 G:13 SE				
Houston Pilots D - 37/38	WS: 9 G:10 NNE	WS: 9 G:9 NE	WS: 9 G:11 NE	WS: 14 G:15 NNE	WS: 14 G:16 NE	WS: 13 G:17 NE	WS: 12 G:15 ENE	WS: 11 G:15 E	WS: 12 G:15 E	WS: 12 G:14 ESE	WS: 13 G:14 ESE	WS: 13 G:14 SE	WS: 12 G:13 SE	WS: 11 G:13 SE	WS: 10 G:12 SE	WS: 10 G:12 SE	WS: 10 G:12 SE	WS: 10 G:12 SE	WS: 10 G:13 SSE	WS: 9 G:13 SSE	WS: 9 G:12 SSE	WS: 8 G:12 SSE	WS: 8 G:11 SSE	WS: 8 G:10 SSE	WS: 8 G:10 SSE	WS: 8 G:10 SSE	WS: 8 G:10 SSE	WS: 9 G:11 SE	WS: 9 G:11 SE	WS: 10 G:12 SE	WS: 10 G:12 SE					
Houston Pilots C - 25/26	WS: 8 G:9 NNE	WS: 8 G:9 NE	WS: 8 G:10 NE	WS: 12 G:15 NNE	WS: 13 G:16 NE	WS: 12 G:17 NE	WS: 12 G:15 ENE	WS: 11 G:16 ENE	WS: 13 G:16 E	WS: 13 G:15 E	WS: 12 G:14 ESE	WS: 12 G:14 ESE	WS: 11 G:13 SE	WS: 11 G:12 SE	WS: 9 G:12 SE	WS: 10 G:12 SE	WS: 10 G:12 SE	WS: 10 G:12 SE	WS: 10 G:12 SSE	WS: 10 G:12 SSE	WS: 10 G:13 SSE	WS: 10 G:13 SSE	WS: 10 G:13 SSE	WS: 10 G:13 SSE	WS: 9 G:13 SSE	WS: 9 G:12 SSE	WS: 9 G:12 SSE	WS: 8 G:11 SSE	WS: 8 G:10 SSE	WS: 8 G:10 SSE	WS: 8 G:10 SSE	WS: 8 G:10 SSE	WS: 9 G:10 SE	WS: 9 G:11 SE		WS: 10 G:12 SE
Houston Pilots B - 11/12	WS: 8 G:10 NNE	WS: 8 G:10 NNE	WS: 8 G:10 NE	WS: 12 G:15 NNE	WS: 12 G:16 NNE	WS: 13 G:17 NE	WS: 13 G:16 ENE	WS: 13 G:16 ENE	WS: 14 G:17 E	WS: 14 G:16 E	WS: 13 G:15 ESE	WS: 12 G:13 ESE	WS: 12 G:13 ESE	WS: 11 G:13 SE	WS: 10 G:12 SE	WS: 10 G:12 SE	WS: 10 G:12 SE	WS: 10 G:12 SE	WS: 10 G:12 SE	WS: 10 G:12 SSE	WS: 10 G:13 SSE	WS: 11 G:13 SSE	WS: 10 G:13 SSE	WS: 10 G:13 SSE	WS: 10 G:13 SSE	WS: 10 G:12 SSE	WS: 9 G:12 SSE	WS: 9 G:11 SSE	WS: 8 G:11 SSE	WS: 8 G:11 SSE	WS: 8 G:10 SSE	WS: 8 G:10 SSE	WS: 8 G:10 SE	WS: 9 G:11 SE	WS: 9 G:11 SE	WS: 9 G:11 SE
Houston Pilots A - 1 & 2 Bravo	WS: 11 G:11 NNE	WS: 10 G:10 NNE	WS: 10 G:10 NE	WS: 15 G:16 NNE	WS: 15 G:16 NE	WS: 16 G:18 NE	WS: 16 G:18 ENE	WS: 17 G:18 ENE	WS: 17 G:18 E	WS: 15 G:16 E	WS: 14 G:15 E	WS: 13 G:14 ESE	WS: 13 G:14 ESE	WS: 12 G:13 ESE	WS: 11 G:12 SE	WS: 11 G:12 SE	WS: 11 G:12 SE	WS: 11 G:12 SE	WS: 11 G:12 SE	WS: 11 G:13 SSE	WS: 11 G:13 SSE	WS: 11 G:14 SSE	WS: 11 G:13 SSE	WS: 11 G:13 SSE	WS: 11 G:13 SSE	WS: 10 G:12 SSE	WS: 10 G:12 SSE	WS: 9 G:11 SSE	WS: 9 G:11 SSE	WS: 9 G:11 SSE	WS: 9 G:11 SSE	WS: 8 G:10 SSE	WS: 8 G:10 SE	WS: 9 G:10 SE	WS: 9 G:10 SE	WS: 9 G:11 SE

See slides below for official thoughts on winds.

Houston Pilots: Fri. 10/14/2022





Forecast Discussion

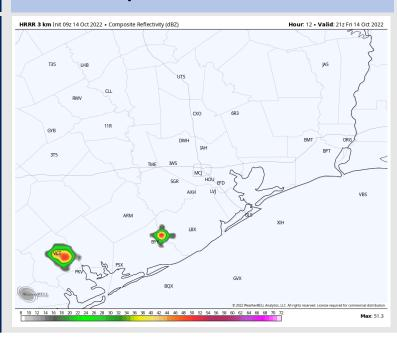
Precip: Favoring dry conditions today with isolated chances staying W of monitored stations.

Wind: Sustained winds this morning 10-15 MPH out of the NE until 9AM for stations S of Morgan's Point and 5-8 MPH out of the NE N of Morgan's Point. Then sustained winds will veer more out of the E with speeds at 8-13 MPH S of Morgan's Point and 4-9 MPH N of Morgan's Point until 1PM. After 1PM winds will gradually veer out the SE/SSE at 10-15 MPH for all monitored stations and last for the rest of the evening the exception being stations N of Morgan's Point where winds will subside to 5-8 MPH after sunset. Gusts of 18-20 MPH possible after 10PM.

Temps: High temps Friday near 80 F for the boarding station and in the mid 80s F at all other stations.

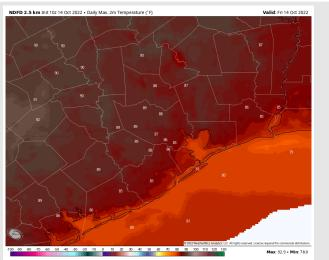
Visibility: Not anticipating visibility concerns at this time.

Precip Forecast: 4 PM CT



Wind Speed 9 AM CT





High Temps Friday

Houston Pilots: Sat. 10/15/2022





Forecast Discussion

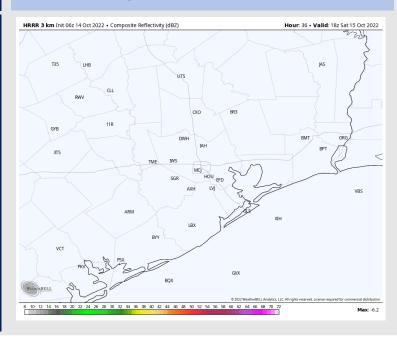
Precip: Anticipating dry conditions Saturday.

Wind: Sustained winds out of the SE at 8-13 MPH until 9AM where winds will calm down to 5-10 MPH. Winds north of Morgan's Point will see a bit calmer winds at 3-8 MPH during that timeframe. Around 2 PM, SE winds steadily increase to 10-15 MPH sustained. By sunset, winds subside to 8-13 MPH for stations S of Morgan's Point and 5-8 MPH N of Morgan's Point. Winds may steadily increase to 10-15 MPH by midnight near the boarding stations with gusts of 20 MPH possible.

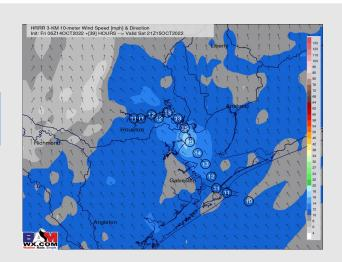
Temps: High temps in the low 80s F at the boarding station and in the upper 80s F at all other stations.

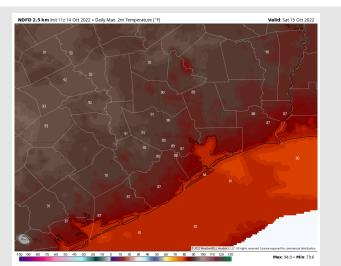
Visibility: Not favoring any concerns for reduced visibility.

Precip Forecast: 1 PM CT



Wind Speed 4 PM CT





High Temps Saturday

Houston Pilots: Sun. 10/16/2022





Forecast Discussion

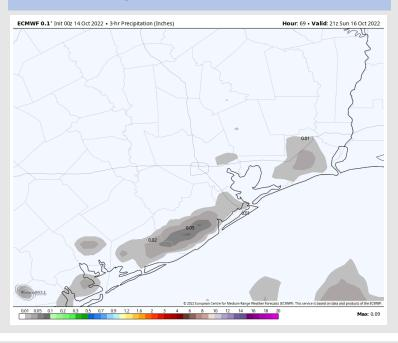
Precip: Anticipating drier conditions through the first half of the day Sunday. Around 11AM-4PM, some showers/storms will be present around the monitored stations producing a couple isolated chances. Anticipating drier conditions after 6PM. After midnight into Monday morning, we will see an increased shot for showers/storms.

Wind: Sustained winds out of the SSE at 10-15 MPH with winds N of Morgan's Point at 3-8 MPH until 10AM. After 10AM, winds N of Morgan's Point increase to 5-10 MPH where gusts of 20 MPH are possible and winds S of Morgan's Point decrease 8-13 MPH still out of the SSE where they continue for the rest of day.

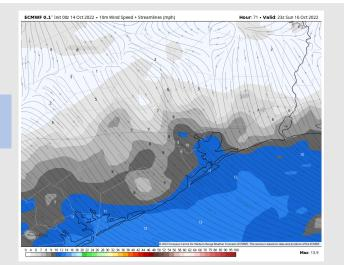
Temps: High temps Sunday near 80 F at the boarding station and in the low to mid 80s F at all other stations.

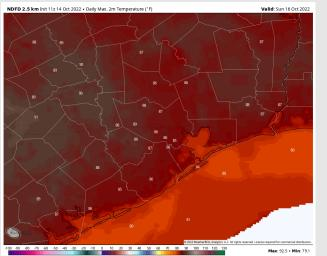
Visibility: Not anticipating visibility concerns at this time.

Precip Forecast: 4 PM CT



Wind Speed 6 PM CT



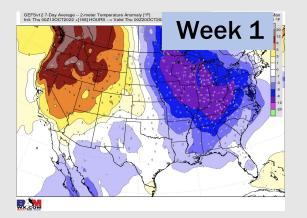


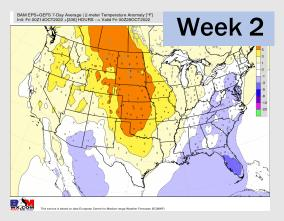
High Temps Sunday

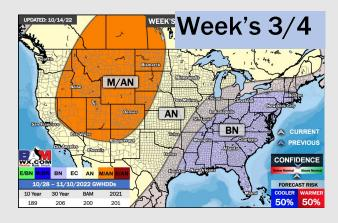
Houston Pilots: 10/14/22

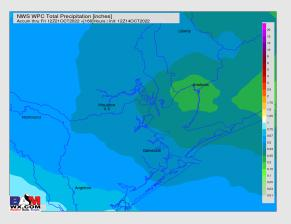


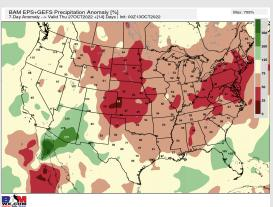


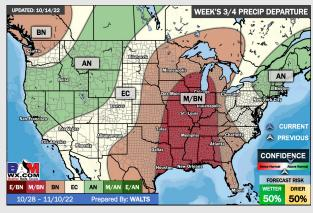












- > Temperatures expected to be normal next week. More widespread chances of rain on Monday and Tuesday.
- > Week 2 to feature normal temperatures and below normal precipitation.
- > The weeks 3/4 timeframe into late October looks to feature below normal temperatures and below normal risks for precip.