# Houston Pilots Forecast Package Huston Pilots

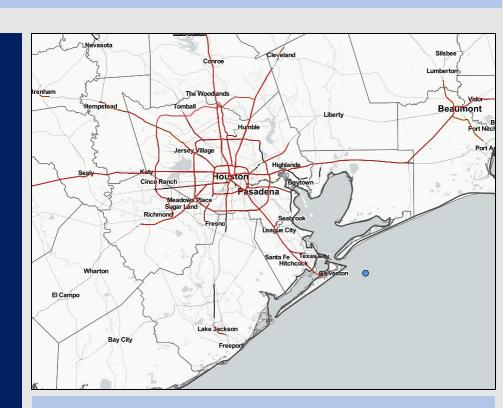
Updated: 6:30 AM CT

Monday, October 10, 2022

Forecaster: Tyler Hollingsworth

# **Weather Headlines**

- Monitoring the potential for scattered showers and thunderstorms Wednesday PM.
- No direct tropical activity is favored in SE TX over the next 7-10 days.
- Gusts of up to 20-22 mph will be possible today. More details on wind forecasts for each day below.



Radar/ NWS Alerts: 5:00 AM CT



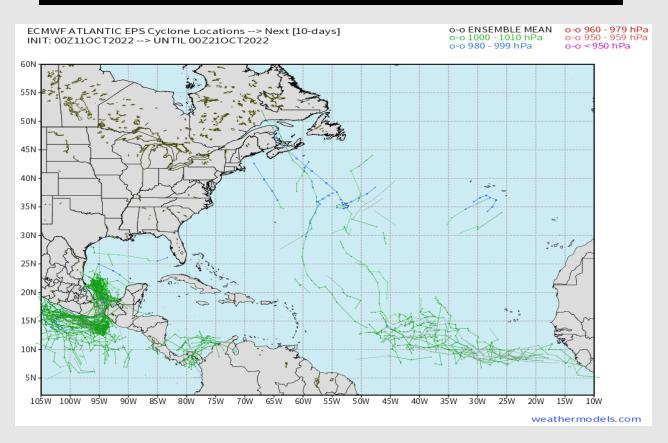
As always, please do not hesitate to reach out to us with any forecast questions via the chat option on the Weather Porthole or our on-call number, (317)-560-8122 press 1 for forecast questions.

## **Houston Pilots Extended Range Tropical Report**





## **European Data Tracks Next 10 Days**



There are no tropical threats anticipated for SE TX over the next 7-10 days. Tropical Storm Julia to impact C America early this week. Will continue to monitor S Gulf of Mexico.



# **Houston Pilots Visibility Report**





## Confidence

Above Normal Below Normal

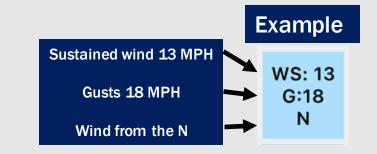
Time	10-11- 2022 Tue 3am	10-11- 2022 Tue 4am		10-11- 2022 Tue 6am	10-11- 2022 Tue 7am	10-11- 2022 Tue 8am				10-11- 2022 Tue 2 12pm	10-11- 2022 Tue 1pm	10-11- 2022 Tue 2pm	10-11- 2022 Tue 3pm	10-11- 2022 Tue 4pm	10-11- 2022 Tue 5pm	10-11- 2022 Tue 6pm	10-11- 2022 Tue 7pm	10-11- 2022 Tue 8pm	10-11- 2022 Tue 9pm	10-11- 2022 Tue 10pm	10-11- 2022 Tue 11pm	10-12- 2022 Wed 12am	10-12- 2022 Wed 1am	10-12- 2022 Wed 2am	10-12- 2022 Wed 3am	10-12- 2022 Wed 4am	10-12- 2022 Wed 5am	10-12- 2022 Wed 6am	10-12- 2022 Wed 7am	10-12- 2022 Wed 8am	10-12- 2022 Wed 9am	10-12- 2022 Wed 10am	10-12- 2022 Wed 11am	10-12- 2022 Wed 12pm	10-12- 2022 Wed 1pm	10-12- 2022 Wed 2pm
Houston Pilots N - 610 Bridge	10.000	10.000	10.000	10.000	10.000	10.000	10.000	10.000	10.000	10.000	10.000	10.000	10.000	10.000	10.000	10.000	10.000	10.000	10.000	10.000	10.000	10.000	10.000	10.000	10.000	9.287	7.243	6.958	5.524	4.931	6.930	10.000	10.000	10.000	10.000	10.000
Houston Pilots M - Kinder 1	10.000	10.000	10.000	10.000	10.000	10.000	10.000	10.000	10.000	10.000	10.000	10.000	10.000	10.000	10.000	10.000	10.000	10.000	10.000	10.000	10.000	10.000	10.000	10.000	10.000	10.000	7.396	7.198	5.711	5.706	7.178	10.000	10.000	10.000	10.000	10.000
Houston Pilots L - Greens Bayou	10.000	10.000	10.000	10.000	10.000	10.000	10.000	10.000	10.000	10.000	10.000	10.000	10.000	10.000	10.000	10.000	10.000	10.000	10.000	10.000	10.000	10.000	10.000	10.000	10.000	10.000	7.626	7.573	7.145	6.752	7.539	10.000	10.000	10.000	10.000	10.000
Houston Pilots K - Shell Crude	10.000	10.000	10.000	10.000	10.000	10.000	10.000	10.000	10.000	10.000	10.000	10.000	10.000	10.000	10.000	10.000	10.000	10.000	10.000	10.000	10.000	10.000	10.000	10.000	10.000	10.000	8.221	8.238	7.999	8.033	7.999	10.000	10.000	10.000	10.000	10.000
Houston Pilots J - Lynchburg Ferries	10.000	10.000	10.000	10.000	10.000	10.000	10.000	10.000	10.000	10.000	10.000	10.000	10.000	10.000	10.000	10.000	10.000	10.000	10.000	10.000	10.000	10.000	10.000	10.000	10.000	10.000	8.528	8.522	7.999	8.033	8.152	10.000	10.000	10.000	10.000	10.000
Houston Pilots I - Exxon 3	10.000	10.000	10.000	10.000	10.000	10.000	10.000	10.000	10.000	10.000	10.000	10.000	10.000	10.000	10.000	10.000	10.000	10.000	10.000	10.000	10.000	10.000	10.000	10.000	10.000	10.000	9.033	8.988	7.999	8.033	8.933	10.000	10.000	10.000	10.000	10.000
Houston Pilots H - Morgans Point	10.000	10.000	10.000	10.000	10.000	10.000	10.000	10.000	10.000	10.000	10.000	10.000	10.000	10.000	10.000	10.000	10.000	10.000	10.000	10.000	10.000	10.000	10.000	10.000	10.000	10.000	9.058	8.988	7.999	8.033	9.033	10.000	10.000	10.000	10.000	10.000
Houston Pilots G - 75/76	10.000	10.000	10.000	10.000	10.000	10.000	10.000	10.000	10.000	10.000	10.000	10.000	10.000	10.000	10.000	10.000	10.000	10.000	10.000	10.000	10.000	10.000	10.000	10.000	10.000	10.000	10.000	9.562	9.033	8.873	9.033	10.000	10.000	10.000	10.000	10.000
Houston Pilots F - 63/64	10.000	10.000	10.000	10.000	10.000	10.000	10.000	10.000	10.000	10.000	10.000	10.000	10.000	10.000	10.000	10.000	10.000	10.000	10.000	10.000	10.000	10.000	10.000	10.000	10.000	10.000	10.000	10.000	9.033	8.988	9.033	10.000	10.000	10.000	10.000	10.000
Houston Pilots E - 51/52	10.000	10.000	10.000	10.000	10.000	10.000	10.000	10.000	10.000	10.000	10.000	10.000	10.000	10.000	10.000	10.000	10.000	10.000	10.000	10.000	10.000	10.000	10.000	10.000	10.000	10.000	10.000	10.000	10.000	8.988	9.033	10.000	10.000	10.000	10.000	10.000
Houston Pilots D - 37/38	10.000	10.000	10.000	10.000	10.000	10.000	10.000	10.000	10.000	10.000	10.000	10.000	10.000	10.000	10.000	10.000	10.000	10.000	10.000	10.000	10.000	10.000	10.000	10.000	10.000	10.000	10.000	10.000	10.000	8.988	9.033	10.000	10.000	10.000	10.000	10.000
Houston Pilots C - 25/26	10.000	10.000	10.000	10.000	10.000	10.000	10.000	10.000	10.000	10.000	10.000	10.000	10.000	10.000	10.000	10.000	10.000	10.000	10.000	10.000	10.000	10.000	10.000	10.000	10.000	10.000	10.000	10.000	10.000	8.988	9.033	10.000	10.000	10.000	10.000	10.000
Houston Pilots B - 11/12	10.000	10.000	10.000	10.000	10.000	10.000	10.000	10.000	10.000	10.000	10.000	10.000	10.000	10.000	10.000	10.000	10.000	10.000	10.000	10.000	10.000	10.000	10.000	10.000	10.000	10.000	10.000	10.000	10.000	8.988	9.033	10.000	10.000	10.000	10.000	10.000
Houston Pilots A - 1 & 2 Bravo	10.000	10.000	10.000	10.000	10.000	10.000	10.000	10.000	10.000	10.000	10.000	10.000	10.000	10.000	10.000	10.000	10.000	10.000	10.000	10.000	10.000	10.000	10.000	10.000	9.822	10.000	10.000	9.822	9.808	8.988	9.033	9.822	9.808	9.808	9.808	9.808

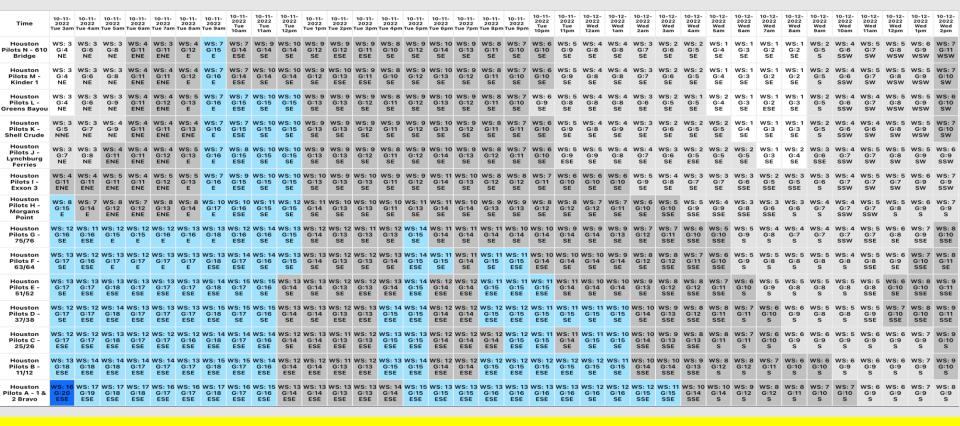
# **Houston Pilots Wind Report**











See slides below for official thoughts on winds.

# Houston Pilots: Tue. 10/11/2022





### **Forecast Discussion**

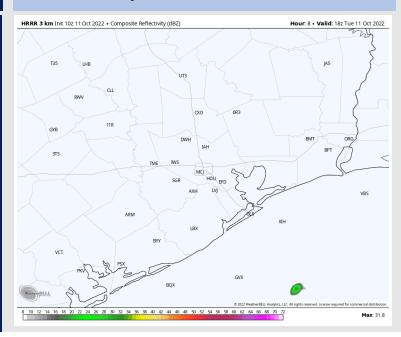
**Precip:** Anticipating dry conditions on Tuesday.

Wind: Sustained winds out of the SE Tuesday. Winds at 12-17 MPH until 5 PM. After 5 PM, winds decrease to 10-15 MPH for the rest of the day. Gusts of 20-22 MPH possible at the boarding station until 12 PM

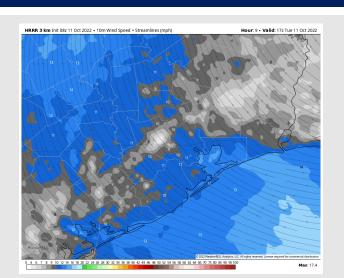
Temps: High temps Tuesday near 80 F for the boarding station and in the mid 80s F at all other stations.

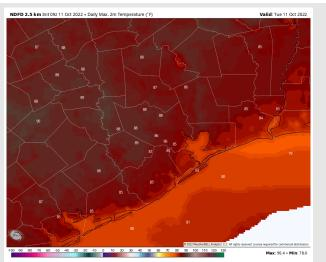
**Visibility:** Not anticipating visibility concerns at this time.

#### **Precip Forecast: 1 PM CT**



Wind Speed 12 PM CT





High Temps Today

# Houston Pilots: Wed. 10/12/2022





## **Forecast Discussion**

Precip: Favoring a 20-40% for scattered showers and thunderstorms from 1-8 PM. This is anticipated to be hit or miss rather than a washout.

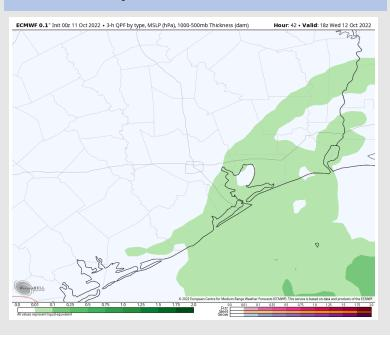
Wind: Sustained winds in the AM out of the SE at 10-16 MPH south of Morgan's Point, shifting S at 4 AM. Around 8 AM, winds at all stations will subside to 5-8 MPH before slightly increasing in the bay area to 5-10 MPH. Winds out of the SW slightly increase in the bay area to 8-13 MPH for the rest of the day.

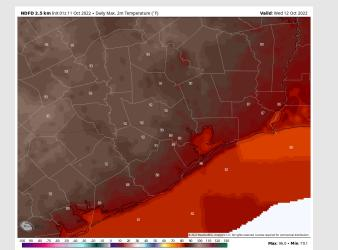
Temps: High temps Wednesday in the lower 80s F for the boarding station and in the mid 80s F at all other stations.

Visibility: Not anticipating fog at this time.

# Wind Speed **12 PM CT**

#### **Precip Forecast: 2 PM CT**





**High Temps** Wednesday

# Houston Pilots: Thurs. 10/13/2022





## **Forecast Discussion**

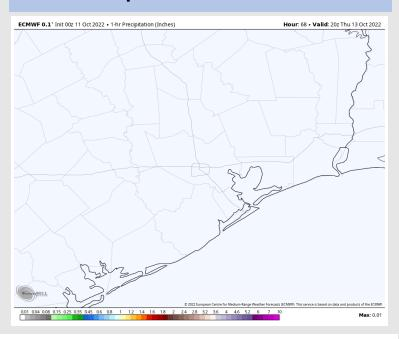
**Precip:** Anticipating mostly dry conditions Thursday.

Wind: Sustained winds will start out of the S Thursday AM at 8-13 MPH. Winds gradually shift clockwise to come from the N by 10 AM. The clockwise shift continues through the end of the day ending with 10-12 MPH SE winds.

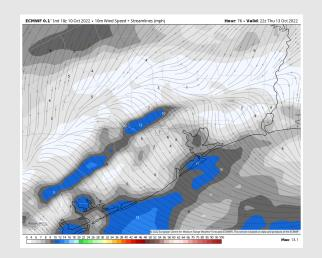
Temps: High temps Monday in the low 80s F near the boarding station and mid 80s F for all stations Monday.

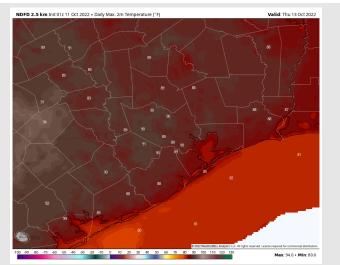
Visibility: Not anticipating visibility concerns at this time.

#### **Precip Forecast: 3 PM CT**



Wind Speed 5 PM CT



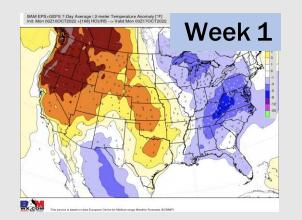


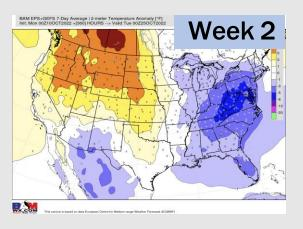
High Temps Thursday

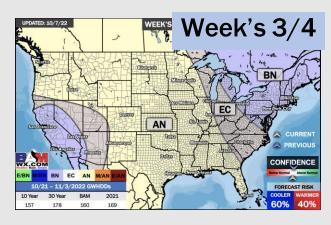
## **Houston Pilots: 10/11/2022**

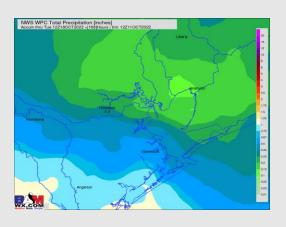


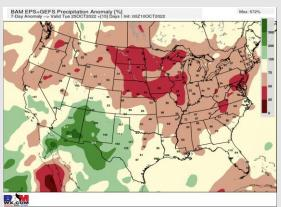














- Temperatures expected to be near normal for the next week. Expecting the next several days to be drier (excluding Wed.) with chances for rain Mon.-Tues. next week.
- > Week 2 likely feature periods of normal temperatures and below normal precipitation.
- > The weeks 3/4 timeframe into late October looks to feature normal temperatures and below normal risks for precip.