Houston Pilots Forecast Package Houston Pilots

Updated: 5:00 AM CT Monday, September 5, 2022

Forecaster: Vince Bryan

Weather Headlines

- Expecting this rather active pattern to slowly taper off with daily chances slowly decreasing with some drier days expected by the end of the week.
- No tropical activity is favored in the Gulf over the next 7-10 days with Danielle and Earl remaining in the Atlantic.
- Winds will continue to remain calmer with any elevated winds likely coming from pockets of stronger precipitation.

Improvide
Top Woorlinds
Beard
Beard
Top Woorlinds
<t

Radar/ NWS Alerts: 5:00 AM CT



As always, please do not hesitate to reach out to us with any forecast questions via the chat option on the Weather Porthole or our on-call number, (317)-560-8122 press 1 for forecast questions.

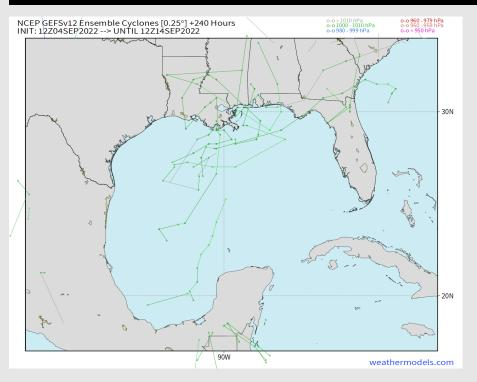
Houston Pilots Extended Range Tropical Report



European Data Tracks Next 10 Days



American Data Tracks Next 10 Days



No tropical threats over the next 7 days in the Gulf Of Mexico. Any tropical activity will stay confined to the Atlantic.



Houston Pilots Visibility Report





Time	2022		2022	2022		2022	09-05- 2022 Mon 9am	09-05- 2022 Mon 10am	09-05- 2022 Mon 11am	09-05- 2022 Mon 12pm	09-05- 2022 Mon 1pm	09-05- 2022 Mon 2pm	2022	2022	09-05- 2022 Mon 5pm	09-05- 2022 Mon 6pm	2022	2022	09-05- 2022 Mon 9pm	09-05- 2022 Mon 10pm	09-05- 2022 Mon 11pm		09-06- 2022 Tue 1am							09-06- 2022 Tue 8am					09-06- 2022 Tue 2 1pm	09-06- 2022 Tue 2pm
Houston Pilots N - 610 Bridge	10.000	9.038	6.935	6.935	5.981	6.935	10.000	10.000	10.000	10.000	10.000	10.000	10.000	10.000	10.000	10.000	10.000	10.000	10.000	10.000	10.000	10.000	10.000	10.000	10.000	9.339	9.339	10.000	8.988	8.988	10.000	10.000	10.000	10.000	10.000	10.000
Houston Pilots M - Kinder 1	10.000	9.038	6.935	6.935	5.981	6.935	10.000	10.000	10.000	10.000	10.000	10.000	10.000	10.000	10.000	10.000	10.000	10.000	10.000	10.000	10.000	10.000	10.000	10.000	10.000	8.988	8.988 [/]	10.000	8.299	8.988	10.000	10.000	10.000	10.000	10.000 f	10.000
Houston Pilots L - Greens Bayou	10.000	9.038	6.923	7.317	5.960	6.923	10.000	10.000	10.000	10.000	10.000	10.000	10.000	10.000	10.000	10.000	10.000	10.000	10.000	10.000	10.000	10.000	10.000	10.000	10.000	8.988	8.902	8.988	7.573	8.158	10.000	10.000	10.000	10.000	10.000 f	10.000
Houston Pilots K - Shell Crude	10.000	9.495	8.514	8.602	6.344	6.919	10.000	10.000	10.000	10.000	10.000	10.000	10.000	10.000	10.000	10.000	10.000	10.000	10.000	10.000	10.000	10.000	10.000	10.000	10.000	8.988	8.988	8.988	8.988	8.988	10.000	10.000	10.000	10.000	10.000 f	10.000
Houston Pilots J - Lynchburg Ferries	10.000	9.495	8.514	8.514	6.383	6.890	10.000	10.000	10.000	10.000	10.000	10.000	10.000	10.000	10.000	10.000	10.000	10.000	10.000	10.000	10.000	10.000	10.000	10.000	10.000	8.988	8.988	8.988	8.988	8.988	10.000	10.000	10.000	10.000	10.000	10.000
Houston Pilots I - Exxon 3	10.000	10.000	10.000	10.000	10.000	7.370	10.000	10.000	10.000	10.000	10.000	10.000	10.000	10.000	10.000	10.000	10.000	10.000	10.000	10.000	10.000	10.000 /	10.000	10.000	9.862	9.862	9.862	9.862	9.862	9.862	10.000	10.000	10.000	10.000	10.000 f	10.000
Houston Pilots H - Morgans Point	10.000	10.000	10.000	10.000	10.000	8.399	10.000	10.000	10.000	10.000	10.000	10.000	10.000	10.000	10.000	10.000	10.000	10.000	10.000	10.000	10.000	10.000 /	10.000	10.000	9.862	9.862	9.862	9.862	9.862	9.862	10.000	10.000	10.000	10.000	10.000	10.000
Houston Pilots G - 75/76	10.000	10.000	10.000	10.000	10.000	9.038	10.000	10.000	10.000	10.000	10.000	10.000	10.000	10.000	10.000	10.000	10.000	10.000	10.000	10.000	10.000	10.000 '	10.000	10.000	10.000	10.000	10.000	10.000	10.000	10.000	10.000	10.000	10.000	10.000	10.000	10.000
Houston Pilots F - 63/64	10.000	10.000	10.000	10.000	10.000	10.000	10.000	10.000	10.000	10.000	10.000	10.000	10.000	10.000	10.000	10.000	10.000	10.000	10.000	10.000	10.000	10.000 '	10.000	10.000	10.000	10.000	10.000	10.000	10.000	10.000	10.000	10.000	10.000	10.000	10.000	10.000
Houston Pilots E - 51/52	10.000	10.000	10.000	10.000	10.000	10.000	10.000	10.000	10.000	10.000	10.000	10.000	10.000	10.000	10.000	10.000	10.000	10.000	10.000	10.000	10.000	10.000 '	10.000	10.000	10.000	10.000	10.000 '	10.000	10.000	10.000	10.000	10.000	10.000	10.000	10.000	10.000
Houston Pilots D - 37/38	10.000	10.000	10.000	10.000	10.000	10.000	10.000	10.000	10.000	10.000	10.000	10.000	10.000	10.000	10.000	10.000	10.000	10.000	10.000	10.000	10.000	10.000 ′	10.000	10.000	10.000	10.000	10.000 '	10.000	10.000	10.000	10.000	10.000	10.000	10.000	10.000	10.000
Houston Pilots C - 25/26	10.000	10.000	10.000	10.000	10.000	10.000	10.000	10.000	10.000	10.000	10.000	10.000	10.000	10.000	10.000	10.000	10.000	10.000	10.000	10.000	10.000	10.000 ′	10.000	10.000	10.000	10.000	10.000 '	10.000	10.000	10.000	10.000	10.000	10.000	10.000	10.000	10.000
Houston Pilots B - 11/12	10.000	10.000	10.000	10.000	10.000	10.000	10.000	10.000	10.000	10.000	10.000	10.000	10.000	10.000	10.000	10.000	10.000	10.000	10.000	10.000	10.000	10.000	10.000	10.000	10.000	10.000	10.000	10.000	10.000	10.000	10.000	10.000	10.000	10.000	10.000	10.000
Houston Pilots A - 1 & 2 Bravo	10.000	10.000	10.000	10.000	10.000	10.000	10.000	10.000	10.000	10.000	10.000	10.000	10.000	10.000	10.000	10.000	10.000	10.000	10.000	10.000	10.000	10.000	10.000	10.000	10.000	10.000	10.000	10.000	10.000	10.000	10.000	10.000	10.000	10.000	10.000	10.000



Houston Pilots Wind Report

																										Ex	ar									
	Confi												dence											Sustained wind 13 MPH						РΗ						
							ove rma									elow ma												MPI the			7 7		G	5: 1: :18 N		
Time	09-05- 2022 Mon 3am	09-05- 2022 Mon 4am	09-05- 2022 Mon 5am	09-05- 2022 Mon 6am	09-05- 2022 Mon 7am	09-05- 2022 Mon 8am	09-05- 2022 Mon 9am	09-05- 2022 Mon 10am	09-05- 2022 Mon 11am	09-05- 2022 Mon 12pm	09-05- 2022 Mon 1pm	09-05- 2022 Mon 2pm	09-05- 2022 Mon 3pm	09-05- 2022 Mon 4pm	09-05- 2022 Mon 5pm	09-05- 2022 Mon 6pm	09-05- 2022 Mon 7pm	09-05- 2022 Mon 8pm	2022	09-05- 2022 Mon 10pm	09-05- 2022 Mon 11pm	09-06- 2022 Tue 12am	09-06- 2022 Tue 1am	09-06- 2022 Tue 2am	09-06- 2022 Tue 3am				09-06- 2022 Tue 7am					09-06- 2022 Tue 12pm		
Houston Pilots N - 610 Bridge	WS: 2 G:10 SW	WS: 3 G:9 W	WS: 3 G:9 W	WS: 2 G:10 WSW	WS: 3 G:11 W	WS: 4 G:10 W	WS: 4 G:11 W	WS: 5 G:11 W	WS: 5 G:8 W	WS: 5 G:6 W	WS: 5 G:6 W	WS: 5 G:6 WNW	WS: 4 G:5 WNW	WS: 3 G:4 SW	WS: 4 G:6 SE	WS: 7 G:12 SSE	WS: 7 G:12 S	WS: 5 G:9 S	WS: 4 G:7 S	WS: 4 G:6 S	WS: 4 G:6 SSW	WS: 3 G:6 SSW	WS: 3 G:5 SSW	WS: 3 G:5 SW	WS: 2 G:3 WSW	WS: 2 G:3 WSW	WS: 2 G:2 W	WS: 2 G:3 W	WS: 2 G:3 WNW	WS: 2 G:3 W	WS: 3 G:6 WNW	WS: 4 G:6 WNW	WS: 4 G:6 WNW	WS: 3 G:6 WNW	WS: 4 G:7 WSW	WS: 5 G:9 WSW
Houston Pilots M - Kinder 1	WS: 2 G:10 SW	WS: 3 G:9 WNW	WS: 3 G:9 W	WS: 2 G:9 WSW	WS: 3 G:11 W	WS: 4 G:9 W	WS: 4 G:11 W	WS: 5 G:11 W	WS: 4 G:8 W	WS: 4 G:6 W	WS: 5 G:6 W	WS: 4 G:5 W	WS: 3 G:4 WNW	WS: 3 G:4 SSE	WS: 6 G:8 E	WS: 7 G:11 S	WS: 7 G:11 S	WS: 5 G:9 S	WS: 4 G:7 S	WS: 4 G:6 S	WS: 4 G:6 SSW	WS: 3 G:6 SSW	WS: 3 G:5 SSW	WS: 3 G:5 SW	WS: 2 G:3 WSW	WS: 2 G:3 WSW	WS: 2 G:2 W	WS: 2 G:2 WNW	WS: 2 G:3 WNW	WS: 2 G:3 W	WS: 3 G:6 WNW	WS: 4 G:6 WNW	WS: 4 G:6 WNW	WS: 4 G:6 WNW	WS: 4 G:7 WSW	WS: 5 G:8 SW
Houston Pilots L - Greens Bayou	WS: 3 G:10 SW	WS: 3 G:10 W	WS: 3 G:10 W	WS: 2 G:8 WSW	WS: 3 G:11 W	WS: 4 G:9 W	WS: 4 G:10 W	WS: 4 G:11 W	WS: 4 G:8 WSW	WS: 4 G:7 WSW	WS: 4 G:6 W	WS: 3 G:5 W	WS: 2 G:3 WSW	WS: 4 G:5 ESE	WS: 8 G:11 ESE	WS: 7 G:11 S	WS: 7 G:11 S	WS: 5 G:8 S	WS: 4 G:8 S	WS: 4 G:6 S	WS: 4 G:6 SSW	WS: 3 G:6 SSW	WS: 3 G:5 SSW	WS: 3 G:5 SW	WS: 2 G:3 WSW	WS: 2 G:2 WSW	WS: 2 G:2 W	WS: 2 G:2 WNW	WS: 2 G:3 WNW	WS: 2 G:3 WNW	WS: 3 G:6 WNW	WS: 4 G:6 WNW	WS: 4 G:6 WNW	WS: 4 G:7 W	WS: 4 G:7 WSW	WS: 5 G:8 SSW
Houston Pilots K - Shell Crude	WS: 3 G:10 SW	WS: 2 G:9 WNW	WS: 3 G:10 W	WS: 2 G:8 WSW	WS: 4 G:12 W	WS: 4 G:9 W	WS: 5 G:10 W	WS: 4 G:11 W	WS: 3 G:8 WSW	WS: 3 G:6 WSW	WS: 3 G:5 WSW	WS: 2 G:4 W	WS: 2 G:4 SSW	WS: 6 G:7 E	WS: 9 G:12 SE	WS: 7 G:11 S	WS: 7 G:11 S	WS: 5 G:8 S	WS: 4 G:7 S	WS: 4 G:6 S	WS: 4 G:6 SSW	WS: 3 G:6 SSW	WS: 3 G:5 SW	WS: 3 G:5 SW	WS: 2 G:4 SW	WS: 2 G:3 WSW	WS: 2 G:2 W	WS: 2 G:2 WNW	WS: 2 G:3 WNW	WS: 2 G:3 WNW	WS: 3 G:5 WNW	WS: 4 G:6 WNW	WS: 4 G:6 WNW	WS: 4 G:6 WNW	WS: 4 G:6 WSW	WS: 5 G:8 SSE
Houston Pilots J - Lynchburg Ferries		WS: 2 G:9 W	WS: 3 G:10 W	WS: 2 G:8 WSW	WS: 4 G:12 W	WS: 3 G:9 WSW	WS: 5 G:9 W	WS: 4 G:11 W	WS: 3 G:9 WSW	WS: 3 G:7 WSW	WS: 3 G:6 WSW	WS: 2 G:5 WSW	WS: 3 G:5 SE	WS: 8 G:10 SE	WS: 10 G:13 SE	WS: 7 G:11 S	WS: 7 G:11 S	WS: 5 G:9 S	WS: 4 G:8 S	WS: 4 G:6 S	WS: 4 G:6 SSW	WS: 4 G:6 SSW	WS: 3 G:6 SW	WS: 3 G:5 SW	WS: 2 G:4 SW	WS: 2 G:3 WSW	WS: 3 G:3 WNW	WS: 2 G:3 WNW	WS: 3 G:3 WNW	WS: 2 G:3 WNW	WS: 3 G:6 WNW	WS: 4 G:6 WNW	WS: 4 G:6 WNW	WS: 4 G:6 WNW	WS: 4 G:6 WSW	WS: 5 G:8 SSE
Houston Pilots I - Exxon 3	WS: 3 G:10 SW	WS: 3 G:10 WNW	WS: 3 G:10 W	WS: 3 G:9 W	WS: 4 G:13 W	WS: 3 G:9 WSW	WS: 5 G:10 WNW	G:11	WS: 3 G:9 WSW	WS: 3 G:7 SW	WS: 3 G:6 SW	WS: 3 G:5 SSW	WS: 6 G:8 SE	WS: 10 G:12 SE	WS: 10 G:14 SSE	WS: 7 G:11 S	WS: 7 G:11 S	WS: 5 G:9 SSW	WS: 4 G:8 SSW	WS: 4 G:7 SSW	WS: 4 G:7 SSW	WS: 4 G:6 SW	WS: 3 G:6 SW	WS: 3 G:6 SW	WS: 3 G:5 WSW	WS: 3 G:5 W	WS: 3 G:4 WNW	WS: 2 G:4 WNW	WS: 3 G:4 WNW	WS: 2 G:4 WNW	WS: 3 G:5 WNW	WS: 4 G:6 WNW	WS: 4 G:6 NW	WS: 4 G:6 WNW	WS: 4 G:6 SW	WS: 5 G:8 SSE
Houston Pilots H - Morgans Point	WS: 5 G:11 SW	WS: 5 G:11 W	WS: 5 G:11 W	WS: 5 G:11 W	WS: 7 G:14 WNW	WS: 4 G:10 W	WS: 6 G:11 WNW	G:11	WS: 3 G:9 WSW	WS: 3 G:8 SW	WS: 4 G:7 SSW	WS: 5 G:7 S	WS: 9 G:10 SSE	WS: 12 G:14 SSE	WS: 12 G:15 SSE	WS: 8 G:11 S	WS: 7 G:11 SSW	WS: 6 G:9 SSW	WS: 5 G:8 SSW	WS: 5 G:8 SSW	WS: 5 G:7 SW	WS: 4 G:7 SW	WS: 4 G:7 SW	WS: 4 G:7 SW	WS: 4 G:6 WSW	WS: 4 G:6 W	WS: 4 G:5 WNW	WS: 3 G:5 WNW	WS: 3 G:5 WNW	WS: 3 G:5 WNW	WS: 4 G:5 NW	WS: 4 G:6 NW	WS: 4 G:6 NW	WS: 3 G:6 WNW	WS: 4 G:7 S	WS: 5 G:8 SSE
Houston Pilots G - 75/76	WS: 9 G:12 SW	WS: 9 G:12 W	WS: 8 G:12 W	WS: 8 G:13 W	WS: 11 G:15 WNW	WS: 7 G:11 W	WS: 8 G:13 W	WS: 7 G:11 W	WS: 3 G:9 WSW	WS: 4 G:8 SW	WS: 6 G:8 SSW	WS: 8 G:8 S	WS: 11 G:11 SSE	WS: 13 G:14 SSE	WS: 15 G:16 SSE	WS: 8 G:11 S	WS: 8 G:11 SSW	WS: 7 G:10 SSW	WS: 7 G:9 SSW	WS: 7 G:8 SSW	WS: 6 G:8 SW	WS: 6 G:8 SW	WS: 5 G:8 SW	WS: 5 G:7 SW	WS: 5 G:7 WSW	WS: 5 G:7 W	WS: 5 G:6 W	WS: 5 G:6 WNW	WS: 4 G:6 WNW	WS: 4 G:6 WNW	WS: 4 G:6 NW	WS: 4 G:7 NW	WS: 3 G:6 NW	WS: 3 G:6 SW	WS: 3 G:6 SE	WS: 5 G:8 SE
Houston Pilots F - 63/64	WS: 10 G:12 SW	WS: 10 G:13 WSW	WS: 10 G:12 W	WS: 10 G:14 W	WS: 12 G:15 WNW	WS: 8 G:12 W	WS: 9 G:13 W	WS: 8 G:11 W	WS: 4 G:9 WSW	WS: 5 G:9 WSW	WS: 7 G:8 SW	WS: 7 G:7 S	WS: 12 G:13 SSE	WS: 14 G:14 SSE	WS: 15 G:16 SSE	WS: 9 G:11 S	WS: 8 G:11 SSW	WS: 8 G:10 SSW	WS: 7 G:9 SSW	WS: 7 G:8 SSW	WS: 6 G:8 SW	WS: 6 G:8 SW	WS: 6 G:8 WSW	WS: 6 G:8 SW	WS: 6 G:8 WSW	WS: 6 G:7 W	WS: 5 G:7 W	WS: 5 G:7 WNW	WS: 5 G:7 WNW	WS: 5 G:7 WNW	WS: 5 G:7 NW	WS: 5 G:7 NW	WS: 3 G:6 NNW	WS: 3 G:6 SSE	WS: 3 G:6 ESE	WS: 5 G:7 SE
Houston Pilots E - 51/52	WS: 9 G:11 SW	WS: 9 G:12 WSW	WS: 10 G:12 W	WS: 12 G:15 W	WS: 12 G:15 W	WS: 9 G:11 W	WS: 9 G:12 W	WS: 8 G:12 W	WS: 5 G:8 W	WS: 6 G:9 WSW	WS: 6 G:8 WSW	WS: 10 G:11 S	WS: 13 G:13 SSE	WS: 14 G:14 SSE	WS: 15 G:16 SSE	WS: 9 G:11 S	WS: 8 G:11 SSW	WS: 8 G:10 SSW	WS: 7 G:9 SSW	WS: 7 G:8 SSW	WS: 7 G:8 SSW	WS: 6 G:8 SW	WS: 6 G:7 WSW	WS: 6 G:7 SW	WS: 6 G:7 WSW	WS: 6 G:7 W	WS: 6 G:7 W	WS: 6 G:7 WNW	WS: 5 G:7 WNW	WS: 5 G:7 WNW	WS: 5 G:7 NW	WS: 5 G:7 NNW	WS: 4 G:6 NNW	WS: 3 G:6 SSW	WS: 3 G:6 ESE	WS: 5 G:7 SE
Houston Pilots D - 37/38	WS: 9 G:11 WSW	WS: 9 G:11 WSW	WS: 10 G:12 W	WS: 12 G:15 WNW	WS: 11 G:15 W	WS: 8 G:11 W	WS: 8 G:11 W	WS: 7 G:11 W	WS: 4 G:8 W	WS: 5 G:8 WSW	WS: 7 G:8 SW	WS: 11 G:12 S	WS: 11 G:11 S	WS: 13 G:13 SSE	WS: 14 G:15 SSE	WS: 9 G:12 S	WS: 9 G:11 SSW	WS: 8 G:10 SSW	WS: 7 G:9 SSW	WS: 7 G:8 SSW	WS: 7 G:8 SSW	WS: 6 G:8 SW	WS: 6 G:7 SW	WS: 6 G:7 SW	WS: 6 G:7 WSW	WS: 6 G:7 W	WS: 6 G:7 WNW	WS: 6 G:7 WNW	WS: 5 G:7 WNW	WS: 5 G:7 WNW	WS: 5 G:7 NW	WS: 5 G:7 NNW	WS: 4 G:6 NNW	WS: 4 G:6 SW	WS: 3 G:6 ESE	WS: 5 G:7 SE
Houston Pilots C - 25/26	WS: 8 G:10 WSW	WS: 8 G:10 W	WS: 9 G:11 W	WS: 11 G:14 WNW	WS: 11 G:15 W	WS: 7 G:10 W	WS: 7 G:10 W	WS: 6 G:9 W	WS: 4 G:7 W	WS: 5 G:7 WSW	WS: 9 G:10 SW	WS: 9 G:10 S	WS: 9 G:10 S	WS: 11 G:12 S	WS: 12 G:14 SSE	WS: 9 G:11 SSW	WS: 8 G:10 SSW	WS: 7 G:9 SSW	WS: 7 G:8 SSW	WS: 7 G:8 SSW	WS: 6 G:8 SSW	WS: 6 G:7 SSW	WS: 6 G:7 SW	WS: 5 G:7 SW	WS: 5 G:7 WSW	WS: 5 G:7 W	WS: 5 G:6 WNW	WS: 5 G:6 WNW	WS: 5 G:7 WNW	WS: 5 G:7 NW	WS: 5 G:7 NW	WS: 5 G:7 NNW	WS: 4 G:6 NNW	WS: 4 G:7 SSW	WS: 3 G:6 E	WS: 5 G:7 SE
Houston Pilots B - 11/12	WS: 7 G:9 WSW	WS: 7 G:9 W	WS: 9 G:11 W	WS: 10 G:13 WNW	WS: 11 G:14 W	WS: 6 G:9 WNW	WS: 8 G:10 W	WS: 5 G:7 W	WS: 3 G:7 W	WS: 5 G:7 WSW	WS: 12 G:13 SSW	WS: 9 G:10 SSW	WS: 9 G:10 S	WS: 11 G:12 S	WS: 12 G:14 SSE	WS: 8 G:11 SSW	WS: 8 G:10 SSW	WS: 7 G:9 SSW	WS: 7 G:8 SSW	WS: 7 G:8 SSW	WS: 7 G:8 SSW	WS: 6 G:8 SSW	WS: 6 G:7 SSW	WS: 6 G:7 SW	WS: 6 G:7 SW	WS: 5 G:7 WSW	WS: 5 G:7 WNW	WS: 5 G:7 WNW	WS: 5 G:7 W	WS: 5 G:7 NW	WS: 5 G:7 NNW	WS: 5 G:7 NNW	WS: 4 G:6 NNW	WS: 4 G:6 SSE	WS: 3 G:6 ESE	WS: 5 G:7 SE
Houston Pilots A - 1 & 2 Bravo	WS: 7 G:7 SW	WS: 6 G:6 W	WS: 11 G:11 W	WS: 12 G:12 WNW	WS: 12 G:13 WSW	WS: 8 G:9 NW	WS: 11 G:12 W	WS: 5 G:5 W	WS: 5 G:5 WNW	WS: 6 G:7 WSW	WS: 13 G:13 SW	WS: 9 G:9 SSW	WS: 9 G:9 S	WS: 12 G:12 S	WS: 13 G:13 S	WS: 9 G:11 SSW	WS: 8 G:10 SSW	WS: 8 G:9 SSW	WS: 8 G:8 SSW	WS: 8 G:8 SSW	WS: 8 G:8 SSW	WS: 7 G:8 SSW	WS: 7 G:8 SSW	WS: 7 G:8 SSW	WS: 7 G:8 SSW	WS: 6 G:7 SW	WS: 5 G:7 WSW	WS: 6 G:7 WNW	WS: 6 G:8 WSW	WS: 5 G:7 NW	WS: 5 G:8 NNW	WS: 5 G:7 NNW	WS: 5 G:7 N	WS: 4 G:6 NNE	WS: 3 G:6 E	WS: 5 G:6 SE

See slides below for official thoughts on winds.

Houston Pilots: Mon. 9/5/2022



Forecast Discussion

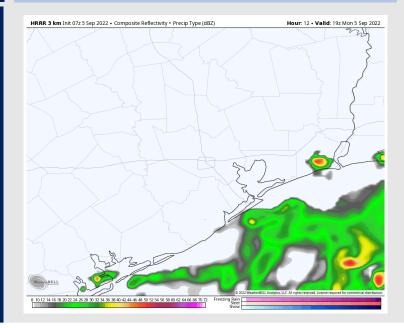
Precip: While an isolated threat of precipitation (~20%) exists today for most stations, favoring a mainly dry day with most precip set up along and south of the boarding station. Expecting the overwhelming majority of rain to remain further east into the Gulf.

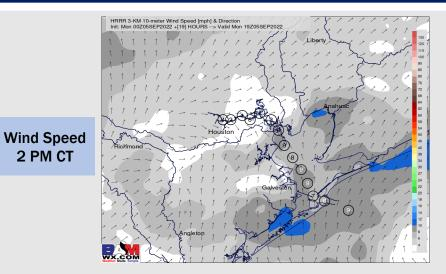
Wind: Sustained winds generally out of the W/SW 3-8 MPH this AM at the boarding station. From 8AM – Noon winds becoming variable 5-10 MPH. After 1 PM winds will veer out of the S still at 5-10 MPH for all stations. Gusts of 13-18 MPH possible under stronger pockets of precip.

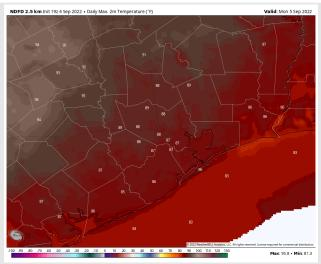
Temps: High temps expected in the mid to high 80s F for all stations.

Visibility: Not anticipating any fog concerns at this time.

Precip Forecast: 1 PM CT







High Temps Today

Houston Pilots: Tue. 9/6/2022



Forecast Discussion

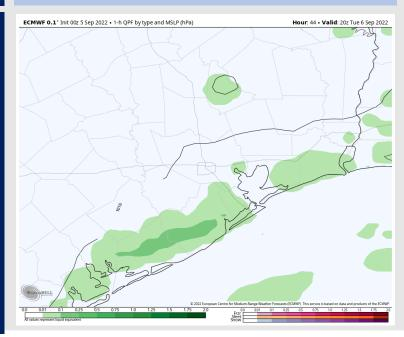
Precip: Anticipating 30% chance of showers/storms Tuesday AM before 9 AM at the boarding station with conditions north being primarily dry. Favoring drier conditions between 10AM-2PM with better coverage being further east into the Gulf. After 2 PM, a 20-30% chance of isolated showers/thunderstorms will be possible for all stations until 7 PM. After 7 PM favoring dry conditions for the rest of the evening.

Wind: Winds out of the S/SW at 3-8 MPH in the early Tuesday morning for all stations. There may be periods of variable winds with the light speeds. After 3 PM, winds shift back out of the S/SE at 5-10 MPH for the rest of the day.

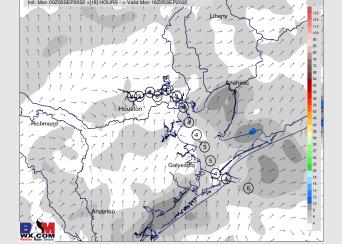
Temps: High temps Tuesday in the mid 80s F near the boarding station and in the upper 80s F at all other stations.

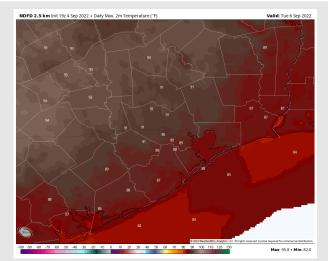
Visibility: Not anticipating fog concerns Tuesday, but lower visibility under stronger cell possible.

Precip Forecast: 12 PM CT



Wind Speed 1 PM CT





High Temps Tuesday

Houston Pilots: Wed. 9/7/2022



Forecast Discussion

Wind Speed

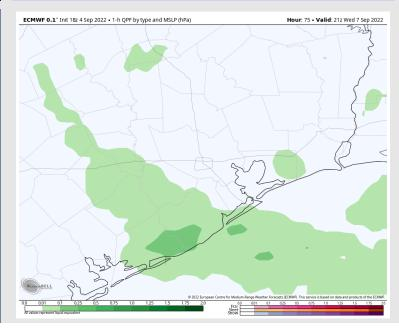
4 PM CT

Precip: Anticipating a 20-30% chance for sporadic showers/storms in the AM Wednesday. Best chance for scattered showers/storms will move in between 1-4PM (30-40%). Lightning, strong wind and locally heavy downpours all possible with stronger storms.

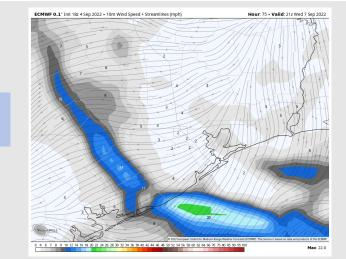
Wind: Variable winds throughout the AM 3-8 MPH. Beginning around 12PM winds will veer from the NE still 3-8 MPH with a wave of stronger winds up to 20 MPH around 3 PM, then resuming to 3-8 MPH the rest of the evening.

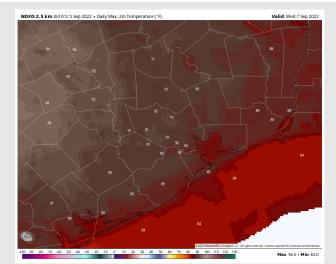
Temps: High temps Wednesday in the mid 80s F near the boarding station and near 90 F at all other stations.

Precip Forecast: 4 PM CT



Visibility: Not anticipating any fog concerns at this time.

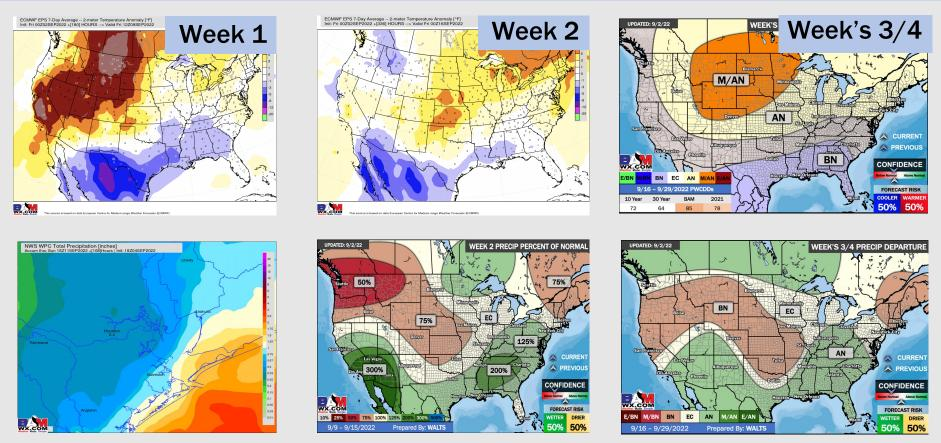




High Temps Wednesday

Houston Pilots: 9/5/22





- Temperatures expected to be below normal for the next week. Increased rainfall chances as storms move through the area the next several days.
- > Week 2 likely features below normal temperatures and above normal precipitation.
- The weeks ³/₄ timeframe into mid September looks to feature below normal temperatures and above normal risks for precip.