Houston Pilots Forecast Package Houston Pilots

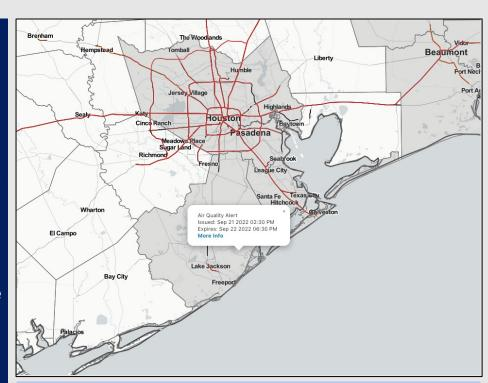
Updated: 1:00 PM CT

Thursday, September 22, 2022

Forecaster: Vince Bryan

Weather Headlines

- Mainly dry forecast throughout the remainder of the week and into next week.
- No tropical activity is favored in SE TX over the next 7 days. Please check slide below for more thoughts on tropical activity.
- Winds look to remain generally calmer the next several days, but an uptick in winds will be possible starting next ~Tuesday (27th) as we likely feel some sort of influence of tropical system (regardless of the track).



Radar/ NWS Alerts: 1:00 PM CT



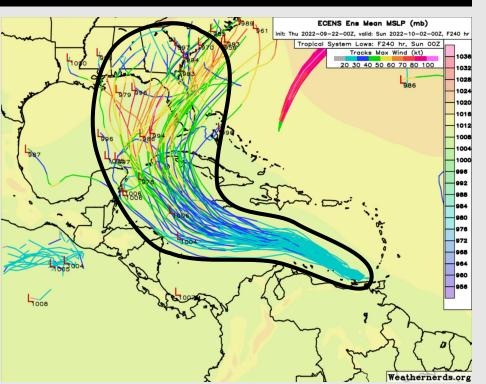
As always, please do not hesitate to reach out to us with any forecast questions via the chat option on the Weather Porthole or our on-call number, (317)-560-8122 press 1 for forecast questions.

Houston Pilots Extended Range Tropical Report

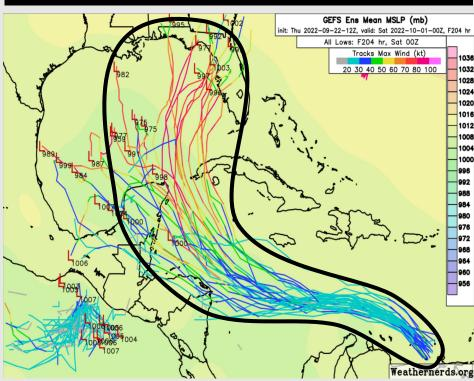




European Data Tracks Next 10 Days



American Data Tracks Next 10 Days



No immediate tropical threats over the next 7 days for SETX

Continuing to expect development of a tropical wave over the next few days in the Caribbean. While there are still SEVERAL solutions at play in terms of intensity/track/timing (given that the wave has not even formed yet), we continue to favor a solution that brings highest impacts to the Eastern Gulf vs. the Western Gulf.

To be clear, it's still way too early to say this poses 0 threat to SE TX (as there are model members that favor a westward solution, however these are outliers). Expecting this system to enter into the Gulf in the Sep 27-28th window. We will continue to monitor.



Houston Pilots Visibility Report







Time						09-22- 2022 Thu 3pm		09-22- 2022 Thu 5pm		09-22- 2022 Thu 7pm		09-22- 2022 Thu 9pm			09-23- 2022 Fri 12am	09-23- 2022 Fri 1am	09-23- 2022 Fri 2am				09-23- 2022 Fri 6am	09-23- 2022 Fri 7am	09-23- 2022 Fri 8am	09-23- 2022 Fri 9am	09-23- 2022 Fri 10am	09-23- 2022 Fri 11am	09-23- 2022 Fri 12pm	09-23- 2022 Fri 1pm	09-23- 2022 Fri 2pm			09-23- 2022 Fri 5pm	09-23- 2022 Fri 6pm		09-23- 2022 Fri 8pm	09-23- 2022 Fri 9pm
Houston Pilots N - 610 Bridge	10.000	10.000	10.000	10.000	10.000	10.000	10.000	10.000	10.000	10.000	10.000	10.000	10.000	10.000	10.000	10.000	10.000	10.000	10.000	10.000	10.000	10.000	10.000	10.000	10.000	10.000	10.000	10.000	10.000	10.000	10.000	10.000	10.000	10.000	10.000	10.000
Houston Pilots M - Kinder 1	10.000	10.000	10.000	10.000	10.000	10.000	10.000	10.000	10.000	10.000	10.000	10.000	10.000	10.000	10.000	10.000	10.000	10.000	10.000	10.000	10.000	10.000	10.000	10.000	10.000	10.000	10.000	10.000	10.000	10.000	10.000	10.000	10.000	10.000	10.000	10.000
Houston Pilots L - Greens Bayou	10.000	10.000	10.000	10.000	10.000	10.000	10.000	10.000	10.000	10.000	10.000	10.000	10.000	10.000	10.000	10.000	10.000	10.000	10.000	10.000	10.000	10.000	10.000	10.000	10.000	10.000	10.000	10.000	10.000	10.000	10.000	10.000	10.000	10.000	10.000	10.000
Houston Pilots K - Shell Crude	10.000	10.000	10.000	10.000	10.000	10.000	10.000	10.000	10.000	10.000	10.000	10.000	10.000	10.000	10.000	10.000	10.000	10.000	10.000	10.000	10.000	10.000	10.000	10.000	10.000	10.000	10.000	10.000	10.000	10.000	10.000	10.000	10.000	10.000	10.000	10.000
Houston Pilots J - Lynchburg Ferries	10.000	10.000	10.000	10.000	10.000	10.000	10.000	10.000	10.000	10.000	10.000	10.000	10.000	10.000	10.000	10.000	10.000	10.000	10.000	10.000	10.000	10.000	10.000	10.000	10.000	10.000	10.000	10.000	10.000	10.000	10.000	10.000	10.000	10.000	10.000	10.000
Houston Pilots I - Exxon 3	10.000	10.000	10.000	10.000	10.000	10.000	10.000	10.000	10.000	10.000	10.000	10.000	10.000	10.000	10.000	10.000	10.000	10.000	10.000	10.000	10.000	10.000	10.000	10.000	10.000	10.000	10.000	10.000	10.000	10.000	10.000	10.000	10.000	10.000	10.000	10.000
Houston Pilots H - Morgans Point	10.000	10.000	10.000	10.000	10.000	10.000	10.000	10.000	10.000	10.000	10.000	10.000	10.000	10.000	10.000	10.000	10.000	10.000	10.000	10.000	10.000	10.000	10.000	10.000	10.000	10.000	10.000	10.000	10.000	10.000	10.000	10.000	10.000	10.000	10.000	10.000
Houston Pilots G - 75/76	10.000	10.000	10.000	10.000	10.000	10.000	10.000	10.000	10.000	10.000	10.000	10.000	10.000	10.000	10.000	10.000	10.000	10.000	10.000	10.000	10.000	10.000	10.000	10.000	10.000	10.000	10.000	10.000	10.000	10.000	10.000	10.000	10.000	10.000	10.000	10.000
Houston Pilots F - 63/64	10.000	10.000	10.000	10.000	10.000	10.000	10.000	10.000	10.000	10.000	10.000	10.000	10.000	10.000	10.000	10.000	10.000	10.000	10.000	10.000	10.000	10.000	10.000	10.000	10.000	10.000	10.000	10.000	10.000	10.000	10.000	10.000	10.000	10.000	10.000	10.000
Houston Pilots E - 51/52	10.000	10.000	10.000	10.000	10.000	10.000	10.000	10.000	10.000	10.000	10.000	10.000	10.000	10.000	10.000	10.000	10.000	10.000	10.000	10.000	10.000	10.000	10.000	10.000	10.000	10.000	10.000	10.000	10.000	10.000	10.000	10.000	10.000	10.000	10.000	10.000
Houston Pilots D - 37/38	10.000	10.000	10.000	10.000	10.000	10.000	10.000	10.000	10.000	10.000	10.000	10.000	10.000	10.000	10.000	10.000	10.000	10.000	10.000	10.000	10.000	10.000	10.000	10.000	10.000	10.000	10.000	10.000	10.000	10.000	10.000	10.000	10.000	10.000	10.000	10.000
Houston Pilots C - 25/26	10.000	10.000	10.000	10.000	10.000	10.000	10.000	10.000	10.000	10.000	10.000	10.000	10.000	10.000	10.000	10.000	10.000	10.000	10.000	10.000	10.000	10.000	10.000	10.000	10.000	10.000	10.000	10.000	10.000	10.000	10.000	10.000	10.000	10.000	10.000	10.000
Houston Pilots B - 11/12	10.000	10.000	10.000	10.000	10.000	10.000	10.000	10.000	10.000	10.000	10.000	10.000	10.000	10.000	10.000	10.000	10.000	10.000	10.000	10.000	10.000	10.000	10.000	10.000	10.000	10.000	10.000	10.000	10.000	10.000	10.000	10.000	10.000	10.000	10.000	10.000
Houston Pilots A - 1 & 2 Bravo	10.000	10.000	10.000	10.000	10.000	10.000	10.000	10.000	10.000	10.000	10.000	10.000	10.000	10.000	10.000	10.000	10.000	10.000	10.000	10.000	10.000	10.000	10.000	10.000	10.000	10.000	10.000	10.000	10.000	10.000	10.000	10.000	10.000	10.000	10.000	10.000

Houston Pilots Wind Report







Sustained wind 13 MPH

Gusts 18 MPH

Wind from the N

Example

WS: 13

G:18

N

Time			09-22- 2022 Thu 12pm		09-22- 2022 Thu 2pm				09-22- 2022 Thu 6pm			09-22- 2022 Thu 9pm	09-22- 2022 Thu 10pm	09-22- 2022 Thu 11pm	09-23- 2022 Fri 12am	09-23- 2022 Fri 1am	09-23- 2022 Fri 2am		09-23- 2022 Fri 4am	09-23- 2022 Fri 5am	09-23- 2022 Fri 6am	09-23- 2022 Fri 7am	09-23- 2022 Fri 8am	09-23- 2022 Fri 9am	09-23- 2022 Fri 10am	09-23- 2022 Fri 11am				09-23- 2022 Fri 3pm	09-23- 2022 Fri 4pm	09-23- 2022 Fri 5pm	09-23- 2022 Fri 6pm			09-23- 2022 Fri 9pm
Houston Pilots N - 610 Bridge	WS: 7 G:12 NNW	WS: 7 G:10 NNW	WS: 6 G:9 NNW	WS: 6 G:7 SE	WS: 5 G:7 E	WS: 6 G:7 E	WS: 6 G:8 E	WS: 7 G:9 NE	WS: 6 G:9 NE	WS: 3 G:6 NE	WS: 2 G:3 WNW	WS: 3 G:5 S	WS: 5 G:12 S	WS: 4 G:11 SSW	WS: 5 G:11 SSW	WS: 3 G:6 SW	WS: 2 G:5 WSW	WS: 2 G:5 W	WS: 2 G:5 W	WS: 2 G:5 WNW	WS: 2 G:6 NW	WS: 2 G:6 NNW	WS: 3 G:5 NNE	WS: 5 G:7 NE	WS: 5 G:7 ENE	WS: 5 G:7 ENE	WS: 6 G:9 E	WS: 7 G:10 E	WS: 8 G:11 ESE	WS: 8 G:11 ESE	WS: 9 G:12 ESE	WS: 9 G:13 SE	WS: 9 G:12 SE	WS: 10 G:13 SE	WS: 8 G:12 SSE	WS: 7 G:11 SSE
Houston Pilots M - Kinder 1	WS: 7 G:12 NNW	WS: 7 G:10 NNW	WS: 7 G:9 WSW	WS: 6 G:8 ENE	WS: 6 G:7 NE	WS: 6 G:8 NE	WS: 7 G:8 NE	WS: 7 G:9 NE	WS: 6 G:8 NE	WS: 3 G:6 NE	WS: 2 G:3 NNW	WS: 4 G:7 SSE	WS: 5 G:12 S	WS: 5 G:11 SSW	WS: 5 G:12 SSW	WS: 3 G:6 SW	WS: 2 G:5 WSW	WS: 2 G:4 W	WS: 1 G:5 W	WS: 2 G:5 WNW	WS: 2 G:6 NW	WS: 2 G:6 NNW	WS: 3 G:5 NNE	WS: 5 G:7 NE	WS: 5 G:7 ENE	WS: 5 G:7 E	WS: 6 G:9 E	WS: 7 G:10 E	WS: 8 G:11 ESE	WS: 8 G:11 ESE	WS: 9 G:12 ESE	WS: 9 G:13 SE	WS: 9 G:12 SE	WS: 10 G:13 SE	WS: 8 G:11 SSE	WS: 7 G:11 SSE
Houston Pilots L - Greens Bayou	WS: 7 G:12 NNW	WS: 7 G:10 NNW	WS: 7 G:9 E	WS: 7 G:9 NNE	WS: 7 G:8 NE	WS: 6 G:8 NE	WS: 6 G:8 ENE	WS: 7 G:9 NE	WS: 5 G:7 NE	WS: 3 G:6 SSE	WS: 3 G:4 NW	WS: 5 G:10 SE	WS: 5 G:12 S	WS: 5 G:11 SSW	WS: 5 G:12 SSW	WS: 2 G:6 SW	WS: 2 G:5 WSW	WS: 1 G:4 W	WS: 1 G:4 W	WS: 2 G:5 WNW	WS: 2 G:6 NW	WS: 2 G:5 WSW	WS: 3 G:5 NNE	WS: 5 G:7 NE	WS: 5 G:7 ENE	WS: 5 G:7 ENE	WS: 6 G:9 E	WS: 7 G:10 E	WS: 7 G:11 ESE	WS: 8 G:11 ESE	WS: 9 G:11 ESE	WS: 9 G:13 SE	WS: 10 G:12 SE	WS: 10 G:13 SSE	WS: 8 G:11 SSE	WS: 7 G:11 S
Houston Pilots K - Shell Crude	WS: 7 G:12 NNW	WS: 8 G:11 NNW	WS: 8 G:10 SE	WS: 8 G:10 NE	WS: 7 G:9 NNE	WS: 6 G:8 NNE	WS: 6 G:8 ESE	WS: 7 G:8 E	WS: 5 G:8 ESE	WS: 4 G:6 WSW	WS: 3 G:4 WSW	WS: 6 G:13 SSE	WS: 5 G:12 S	WS: 5 G:11 SSW	WS: 5 G:12 SSW	WS: 2 G:6 SW	WS: 2 G:5 SW	WS: 2 G:4 W	WS: 1 G:5 WNW	WS: 2 G:5 NW	WS: 2 G:6 NW	WS: 2 G:5 SE	WS: 3 G:5 NNE	WS: 5 G:7 NE	WS: 5 G:7 ENE	WS: 5 G:7 ENE	WS: 6 G:9 E	WS: 7 G:10 E	WS: 8 G:11 ESE	WS: 8 G:10 ESE	WS: 9 G:11 SE	WS: 10 G:12 SE	WS: 10 G:12 SE	WS: 9 G:13 SSE	WS: 7 G:11 SSE	WS: 7 G:11 S
Houston Pilots J - Lynchburg Ferries	WS: 8 G:12 NNW	WS: 8 G:11 NNW	WS: 8 G:11 WSW	WS: 8 G:10 SSE	WS: 7 G:9 NNE	WS: 6 G:7 NNE	WS: 6 G:7 SE	WS: 7 G:8 SSW	WS: 5 G:8 SW	WS: 4 G:7 NNW	WS: 4 G:5 SSW	WS: 5 G:13 SSE	WS: 6 G:12 S	WS: 5 G:11 SSW	WS: 4 G:11 SSW	WS: 3 G:6 SW	WS: 2 G:5 SW	WS: 2 G:5 W	WS: 2 G:5 WNW	WS: 2 G:5 NW	WS: 3 G:6 WSW	WS: 3 G:6 NE	WS: 4 G:6 NE	WS: 5 G:7 NE	WS: 5 G:7 ENE	WS: 5 G:7 ENE	WS: 6 G:9 E	WS: 7 G:10 E	WS: 7 G:10 ESE	WS: 8 G:10 ESE	WS: 9 G:11 SE	WS: 10 G:12 SE	WS: 10 G:13 SSE	WS: 9 G:13 SSE	WS: 7 G:11 SSE	WS: 7 G:10 S
Houston Pilots I - Exxon 3	WS: 8 G:12 NNW	WS: 8 G:12 NNW	WS: 9 G:12 N	WS: 9 G:11 WSW	WS: 7 G:8 N	WS: 6 G:7 N	WS: 6 G:7 S	WS: 7 G:9 NW	WS: 5 G:9 WNW	WS: 3 G:7 NW	WS: 5 G:9 SE	WS: 6 G:13 S	WS: 6 G:14 S	WS: 5 G:12 SSW	WS: 4 G:11 SSW	WS: 3 G:6 SW	WS: 2 G:5 WSW	WS: 2 G:5 W	WS: 2 G:5 WNW	WS: 2 G:6 NW	WS: 3 G:6 S	WS: 3 G:6 NNE	WS: 4 G:6 NE	WS: 5 G:7 NE	WS: 6 G:7 ENE	WS: 6 G:7 ENE	WS: 6 G:8 E	WS: 7 G:9 ESE	WS: 7 G:10 ESE	WS: 8 G:10 SE	WS: 9 G:11 SE	WS: 10 G:12 SSE	WS: 10 G:13 SSE	WS: 9 G:13 SSE	WS: 7 G:11 SSE	WS: 7 G:10 S
Houston Pilots H - Morgans Point	WS: 9 G:13 NNW	WS: 9 G:13 NNW	WS: 9 G:12 NW	WS: 8 G:11 WSW	WS: 6 G:8 ENE	WS: 4 G:7 E	WS: 5 G:7 SSE	WS: 5 G:8 SSW	WS: 4 G:7 S	WS: 2 G:6 WSW	WS: 8 G:12 SSE	WS: 8 G:14 S	WS: 8 G:16 SSW	WS: 7 G:14 SSW	WS: 6 G:12 SSW	WS: 3 G:7 SW	WS: 3 G:6 WSW	WS: 3 G:6 W	WS: 3 G:6 WNW	WS: 3 G:6 NW	WS: 3 G:6 W	WS: 4 G:7 NNE	WS: 4 G:7 NE	WS: 6 G:8 NE	WS: 6 G:8 ENE	WS: 6 G:7 E	WS: 6 G:8 E	WS: 7 G:9 ESE	WS: 7 G:10 ESE	WS: 8 G:10 SE	WS: 10 G:11 SE	WS: 10 G:12 SSE	WS: 10 G:13 SSE	WS: 9 G:13 SSE	WS: 8 G:12 SSE	WS: 7 G:11 S
Houston Pilots G - 75/76	WS: 11 G:14 NNW	WS: 11 G:14 NNW	WS: 8 G:13 W	WS: 7 G:11 SSW	WS: 4 G:8 SE	WS: 3 G:7 SSE	WS: 4 G:7 S	WS: 3 G:7 SSE	WS: 3 G:6 S	WS: 5 G:7 SSE	WS: 10 G:15 SSE	WS: 10 G:15 SSW	WS: 11 G:16 SSW	WS: 10 G:15 SSW	WS: 9 G:13 SSW	WS: 5 G:8 SW	WS: 4 G:7 WSW	WS: 4 G:7 W	WS: 4 G:7 WNW	WS: 4 G:7 NW	WS: 4 G:7 NNW	WS: 5 G:8 ENE	WS: 5 G:8 NNE	WS: 6 G:9 NE	WS: 7 G:9 ENE	WS: 7 G:8 ENE	WS: 6 G:8 E	WS: 6 G:8 ESE	WS: 7 G:9 SE	WS: 8 G:10 SE	WS: 9 G:11 SSE	WS: 10 G:12 SSE	WS: 10 G:12 SSE	WS: 9 G:13 SSE	WS: 9 G:12 SSE	WS: 8 G:12 S
Houston Pilots F - 63/64	WS: 12 G:16 NNW	WS: 12 G:16 NNW	WS: 8 G:14 WNW	WS: 5 G:12 WSW	WS: 2 G:9 S	WS: 3 G:8 SSW	WS: 4 G:7 WSW	WS: 4 G:7 SW	WS: 3 G:7 WSW	WS: 9 G:12 SE	WS: 10 G:15 SSE	WS: 10 G:14 SSW	WS: 11 G:16 SW	WS: 10 G:14 SSW	WS: 9 G:13 SW	WS: 5 G:9 SW	WS: 5 G:8 WSW	WS: 5 G:8 W	WS: 5 G:8 WNW	WS: 5 G:8 NW	WS: 5 G:8 NNW	WS: 5 G:8 ENE	WS: 6 G:8 NNE	WS: 7 G:9 NE	WS: 7 G:9 ENE	WS: 6 G:8 ENE	WS: 6 G:8 ENE	WS: 6 G:7 E	WS: 7 G:8 SE	WS: 8 G:10 SE	WS: 9 G:11 SE	WS: 9 G:12 SE	WS: 10 G:12 SSE	WS: 9 G:12 SSE	WS: 9 G:12 SSE	WS: 9 G:12 S
Houston Pilots E - 51/52	WS: 14 G:17 NNW	WS: 13 G:18 NNW	WS: 9 G:16 N	WS: 6 G:13 NW	WS: 2 G:10 WSW	WS: 4 G:9 WSW	WS: 5 G:10 WNW	WS: 6 G:10 WNW	WS: 3 G:7 WSW	WS: 11 G:14 SSE	WS: 10 G:14 S	WS: 10 G:14 SSW	WS: 10 G:14 SW	WS: 9 G:13 SW	WS: 8 G:12 SW	WS: 5 G:9 SW	WS: 5 G:8 WSW	WS: 5 G:8 W	WS: 5 G:8 WNW	WS: 5 G:8 NW	WS: 5 G:8 NNW	WS: 5 G:9 NE	WS: 6 G:8 NNE	WS: 7 G:9 NE	WS: 7 G:9 ENE	WS: 6 G:8 ENE	WS: 6 G:7 ENE	WS: 6 G:7 ESE	WS: 7 G:8 SE	WS: 8 G:10 SE	WS: 9 G:11 SE	WS: 9 G:12 SE	WS: 9 G:12 SE	WS: 10 G:12 SSE	WS: 9 G:12 SSE	WS: 9 G:12 S
Houston Pilots D - 37/38	WS: 15 G:18 N	WS: 14 G:19 N	WS: 11 G:17 N	WS: 6 G:14 WNW	WS: 4 G:11 WSW	WS: 6 G:11 W	WS: 7 G:11 NW	WS: 6 G:11 NW	WS: 6 G:8 SSE	WS: 10 G:13 SSE	WS: 9 G:12 S	WS: 9 G:13 SSW	WS: 9 G:14 SW	WS: 9 G:12 SW	WS: 8 G:11 SW	WS: 6 G:8 SW	WS: 5 G:8 WSW	WS: 5 G:8 W	WS: 5 G:8 WNW	WS: 5 G:8 NW	WS: 5 G:8 NNW	WS: 5 G:9 NE	WS: 6 G:8 NNE	WS: 7 G:9 NE	WS: 7 G:9 ENE	WS: 7 G:8 ENE	WS: 6 G:8 ENE	WS: 7 G:8 ESE	WS: 8 G:9 ESE	WS: 8 G:10 SE	WS: 9 G:11 SE	WS: 9 G:12 SE	WS: 9 G:12 SE	WS: 10 G:12 SSE	WS: 9 G:11 SSE	WS: 9 G:12 S
Houston Pilots C - 25/26	WS: 16 G:19 NNW	WS: 14 G:19 N	WS: 11 G:17 NNW	WS: 8 G:14 W	WS: 6 G:12 W	WS: 6 G:11 NW	WS: 7 G:10 NW	WS: 4 G:9 W	WS: 8 G:10 SE	WS: 9 G:12 SSE	WS: 7 G:11 S	WS: 8 G:13 SSW	WS: 8 G:13 SSW	WS: 8 G:12 SW	WS: 7 G:11 SW	WS: 5 G:8 SW	WS: 5 G:7 WSW	WS: 5 G:7 W	WS: 5 G:7 WNW	WS: 5 G:8 NW	WS: 5 G:8 NNW	WS: 5 G:8 ENE	WS: 5 G:8 NNE	WS: 6 G:9 NE	WS: 7 G:9 NE	WS: 7 G:9 ENE	WS: 7 G:9 ENE	WS: 7 G:9 E	WS: 8 G:9 ESE	WS: 8 G:10 ESE	WS: 9 G:11 SE	WS: 9 G:11 SE	WS: 9 G:12 SE	WS: 9 G:12 SSE	WS: 9 G:11 SSE	WS: 9 G:11 SSE
Houston Pilots B - 11/12	WS: 15 G:19 NNW	WS: 14 G:19 NNW	WS: 11 G:16 NNW	WS: 9 G:14 NNW	WS: 8 G:12 NNW	WS: 7 G:10 NW	WS: 5 G:9 NW	WS: 6 G:9 S	WS: 10 G:11 SSE	WS: 10 G:12 SSE	WS: 8 G:12 SSE	WS: 8 G:12 S	WS: 8 G:13 SSW	WS: 7 G:12 SSW	WS: 7 G:10 SW	WS: 5 G:8 SW	WS: 5 G:7 WSW	WS: 5 G:7 W	WS: 5 G:7 WNW	WS: 5 G:8 NW	WS: 5 G:8 NNW	WS: 5 G:8 NE	WS: 6 G:8 NNE	WS: 7 G:9 NE	WS: 7 G:9 NE	WS: 7 G:9 ENE	WS: 7 G:9 ENE	WS: 8 G:9 E	WS: 8 G:10 ESE	WS: 8 G:10 ESE	WS: 9 G:11 ESE	WS: 9 G:11 SE	WS: 9 G:12 SE	WS: 9 G:12 SSE	WS: 9 G:11 SSE	WS: 9 G:11 SSE
Houston Pilots A - 1 & 2 Bravo	WS: 17 G:20 NNW	WS: 14 G:18 N	WS: 9 G:15 NNW	WS: 4 G:10 NW	WS: 4 G:7 W	WS: 5 G:7 SSW	WS: 7 G:9 SSE	WS: 10 G:11 SSE	WS: 12 G:13 SSE	WS: 10 G:11 SSE	WS: 10 G:12 SSE	WS: 10 G:12 S	WS: 10 G:13 S	WS: 10 G:12 SSW	WS: 9 G:11 SW	WS: 6 G:8 SSW	WS: 6 G:8 SW	WS: 5 G:7 W	WS: 5 G:7 WNW	WS: 6 G:8 NW	WS: 6 G:8 N	WS: 6 G:9 NNE	WS: 7 G:9 NE	WS: 8 G:10 NE	WS: 8 G:10 NE	WS: 8 G:10 ENE	WS: 8 G:10 ENE	WS: 8 G:10 E	WS: 8 G:10 E	WS: 8 G:10 ESE	WS: 9 G:11 ESE	WS: 9 G:11 SE	WS: 9 G:11 SE	WS: 9 G:12 SSE	WS: 9 G:11 SSE	WS: 9 G:11 SSE

See slides below for official thoughts on winds.

Houston Pilots: Thurs. 9/22/2022





Forecast Discussion

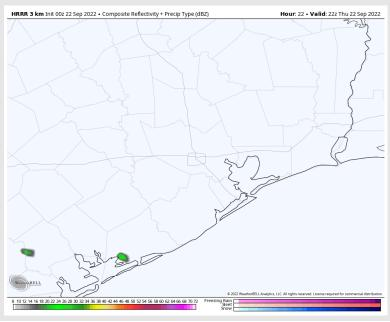
Precip: Favoring dry conditions the rest of the day.

Wind: Winds by 5 PM will be out of the S and will continue at 8-13 MPH sustained with gusts 13-18 MPH. Winds around 11 PM are more out of the SW at the same speeds.

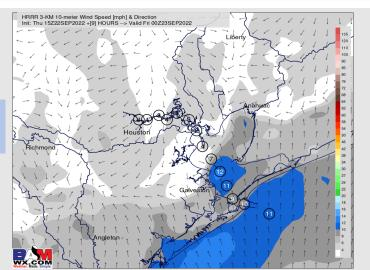
Temps: Lows for most stations will bottom out in the upper 70s to lower 80s, slightly warmer at the boarding station.

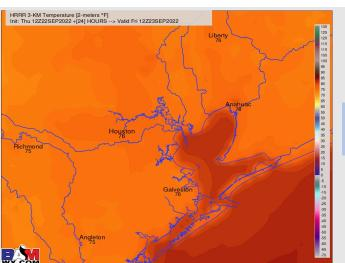
Visibility: Not anticipating fog concerns at this time.

Precip Forecast: 5 PM CT









Low Temps Fri

Houston Pilots: Fri. 9/23/2022





Forecast Discussion

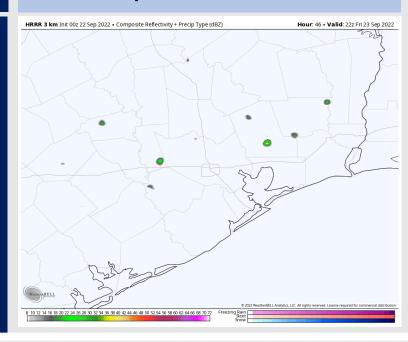
Precip: Anticipating mostly dry conditions Friday outside of a 10% chance for an isolated shower between 4-6PM.

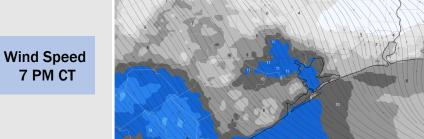
Wind: Variable winds throughout the AM 5-10 MPH. After 1PM, winds pick up 8-13 MPH and continue for the rest of the PM (gusts 13 – 18 MPH possible). Direction will be out of the N through 10 AM, then out of the NE until 4 PM when winds turn from the S.

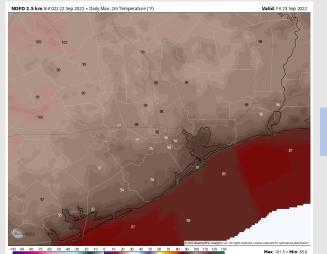
Temps: High temperatures Friday in the upper 80s near the boarding station and mid/upper 90s at all other locations.

Visibility: Not anticipating fog concerns at this time.

Precip Forecast: 5 PM CT







High Temps Friday

Houston Pilots: Sat. 9/24/2022





Forecast Discussion

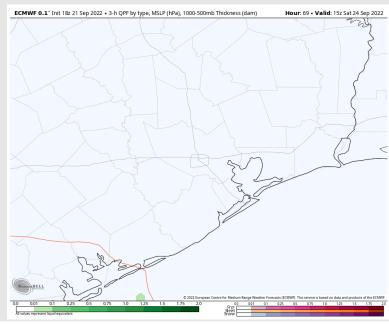
Precip: Anticipating dry conditions Saturday.

Wind: Sustained winds out of the SW 7-12 MPH in the early AM Saturday. After NOON, winds veer out of the SE 3-8MPH then 5-10 MPH after 4PM. Gusts of 21 MPH possible later in the PM.

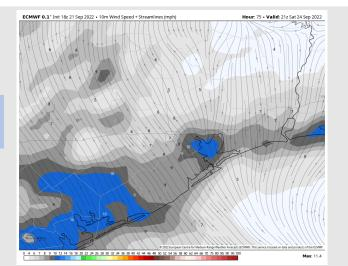
Temps: High temps in the mid 80s F near the boarding station and in the mid 90s F at all other stations.

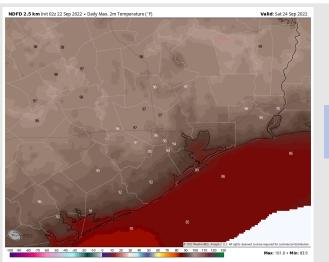
Visibility: Not anticipating fog concerns at this time.

Precip Forecast: 10 AM CT



Wind Speed 4 PM CT



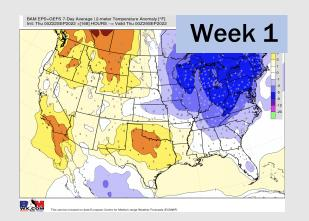


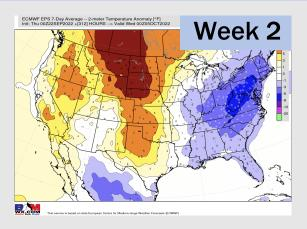
High Temps Saturday

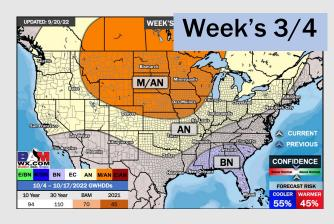
Houston Pilots: 9/22/22

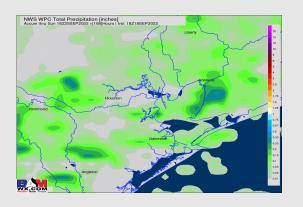


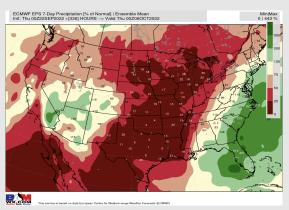


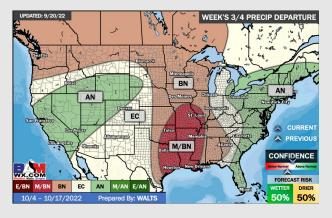












- > Temperatures expected to be above normal for the next week. Expecting the next several days to be drier with only very minor chances later in the week 1 window.
- > Week 2 likely features near normal temperatures and near normal precipitation.
- > The weeks 3/4 timeframe into mid October looks to feature below normal temperatures and below normal risks for precip.