Houston Pilots Forecast Package Houston Pilots

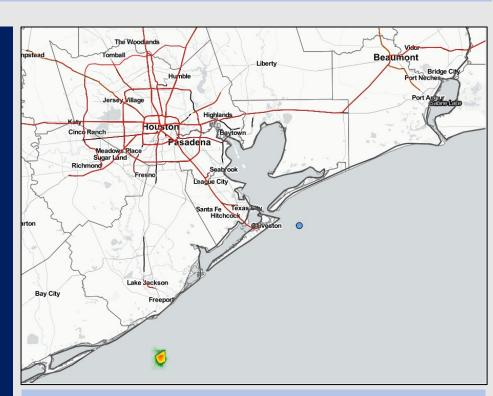
Updated: 5:00 AM CT

Tuesday, September 20, 2022

Forecaster: Vince Bryan

Weather Headlines

- Mainly dry forecast today will give way to a generally drier forecast for most of the remainder of the week.
- No tropical activity is favored in SE TX over the next 7 days. Please check slide below for more thoughts on tropical activity.
- Winds look to remain generally calmer moving forward.



Radar/ NWS Alerts: 5:00 AM CT



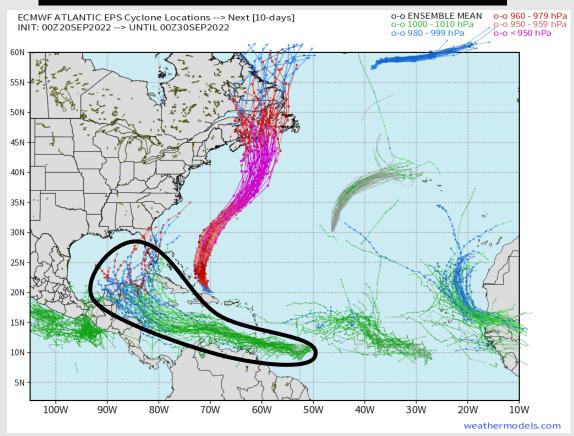
As always, please do not hesitate to reach out to us with any forecast questions via the chat option on the Weather Porthole or our on-call number, (317)-560-8122 press 1 for forecast questions.

Houston Pilots Extended Range Tropical Report





European Data Tracks Next 10 Days



No tropical threats over the next 7 days for SE TX. We are however keeping an eye on a tropical wave that is 100s of miles E of the Lesser Antilles currently. Confidence is slowly increasing in this wave slowly organizing over time. *IF* this wave develops into a tropical system, we would need to watch for it *potentially* working into the Southern Gulf into the Sep 27-29th window. Beyond that, there are not many more details/ answers to questions. Certainly something to keep eyes on.



Houston Pilots Visibility Report







Time								09-20- 2022 Tue 10am				09-20- 2022 Tue 2pm								09-20- 2022 Tue 10pm				09-21- 2022 Wed 2am					09-21- 2022 Wed : 7am	09-21- 2022 Wed 8am	09-21- 2022 Wed : 9am			09-21- 2022 Wed 2 12pm	09-21- 2022 Wed 2 1pm	09-21- 022 Wed 2pm
Houston Pilots N - 610 Bridge	10.000	10.000	10.000	7.924	7.924	8.309	10.000	10.000	10.000	10.000	10.000	10.000	10.000	10.000	10.000	10.000	10.000	10.000	10.000	10.000	10.000	10.000	10.000	10.000	10.000	10.000	10.000	10.000	8.988	6.964	10.000	10.000	10.000	10.000	10.000 1	10.000
Houston Pilots M - Kinder 1	10.000	10.000	10.000	7.924	7.924	8.444	10.000	10.000	10.000	10.000	10.000	10.000	10.000	10.000	10.000	10.000	10.000	10.000	10.000	10.000	10.000	10.000	10.000	10.000	10.000	10.000	10.000	10.000	8.988	6.964	10.000	10.000	10.000	10.000	10.000 1	10.000
Houston Pilots L - Greens Bayou	10.000	10.000	10.000	7.924	7.924	7.924	10.000	10.000	10.000	10.000	10.000	10.000	10.000	10.000	10.000	10.000	10.000	10.000	10.000	10.000	10.000	10.000	10.000	10.000	10.000	10.000	10.000	10.000	8.988	7.706	10.000	10.000	10.000	10.000	10.000 1	10.000
Houston Pilots K - Shell Crude	10.000	10.000	10.000	7.924	7.924	8.447	10.000	10.000	10.000	10.000	10.000	10.000	10.000	10.000	10.000	10.000	10.000	10.000	10.000	10.000	10.000	10.000	10.000	10.000	10.000	10.000	10.000	10.000	8.988	8.988	10.000	10.000	10.000	10.000	10.000 1	10.000
Houston Pilots J - Lynchburg Ferries	10.000	10.000	10.000	7.924	7.924	7.924	10.000	10.000	10.000	10.000	10.000	10.000	10.000	10.000	10.000	10.000	10.000	10.000	10.000	10.000	10.000	10.000	10.000	10.000	10.000	10.000	10.000	9.562	8.988	8.988	10.000	10.000	10.000	10.000	10.000 1	10.000
Houston Pilots I - Exxon 3	10.000	10.000	10.000	7.924	7.924	8.448	10.000	10.000	10.000	10.000	10.000	10.000	10.000	10.000	10.000	10.000	10.000	10.000	10.000	10.000	10.000	10.000	10.000	10.000	10.000	10.000	10.000	9.862	8.988	8.988	10.000	10.000	10.000	10.000	10.000 1	10.000
Houston Pilots H - Morgans Point	10.000	10.000	10.000	10.000	7.924	9.038	10.000	10.000	10.000	10.000	10.000	10.000	10.000	10.000	10.000	10.000	10.000	10.000	10.000	10.000	10.000	10.000	10.000	10.000	10.000	10.000	10.000	9.862	8.988	8.988	10.000	10.000	10.000	10.000	10.000 1	10.000
Houston Pilots G - 75/76	10.000	10.000	10.000	10.000	8.527	9.038	10.000	10.000	10.000	10.000	10.000	10.000	10.000	10.000	10.000	10.000	10.000	10.000	10.000	10.000	10.000	10.000	10.000	10.000	10.000	10.000	10.000	10.000	8.988	8.988	10.000	10.000	10.000	10.000	10.000 1	10.000
Houston Pilots F - 63/64	10.000	10.000	10.000	10.000	9.038	9.640	10.000	10.000	10.000	10.000	10.000	10.000	10.000	10.000	10.000	10.000	10.000	10.000	10.000	10.000	10.000	10.000	10.000	10.000	10.000	10.000	10.000	10.000	10.000	8.988	10.000	10.000	10.000	10.000	10.000 1	10.000
Houston Pilots E - 51/52	10.000	10.000	10.000	10.000	10.000	10.000	10.000	10.000	10.000	10.000	10.000	10.000	10.000	10.000	10.000	10.000	10.000	10.000	10.000	10.000	10.000	10.000	10.000	10.000	10.000	10.000	10.000	10.000	10.000	8.988	10.000	10.000	10.000	10.000	10.000	10.000
Houston Pilots D - 37/38	10.000	10.000	10.000	10.000	10.000	10.000	10.000	10.000	10.000	10.000	10.000	10.000	10.000	10.000	10.000	10.000	10.000	10.000	10.000	10.000	10.000	10.000	10.000	10.000	10.000	10.000	10.000	10.000	10.000	10.000	10.000	10.000	10.000	10.000	10.000 1	10.000
Houston Pilots C - 25/26	10.000	10.000	10.000	10.000	10.000	10.000	10.000	10.000	10.000	10.000	10.000	10.000	10.000	10.000	10.000	10.000	10.000	10.000	10.000	10.000	10.000	10.000	10.000	10.000	10.000	10.000	10.000	10.000	10.000	10.000	10.000	10.000	10.000	10.000	10.000	10.000
Houston Pilots B - 11/12	10.000	10.000	10.000	10.000	10.000	10.000	10.000	10.000	10.000	10.000	10.000	10.000	10.000	10.000	10.000	10.000	10.000	10.000	10.000	10.000	10.000	10.000	10.000	10.000	10.000	10.000	10.000	10.000	10.000	10.000	10.000	10.000	10.000	10.000	10.000 1	10.000
Houston Pilots A - 1 & 2 Bravo	10.000	10.000	10.000	10.000	10.000	10.000	10.000	10.000	10.000	10.000	10.000	10.000	10.000	10.000	10.000	10.000	10.000	10.000	10.000	10.000	10.000	10.000	10.000	10.000	10.000	10.000	10.000	10.000	10.000	10.000	10.000	10.000	10.000	10.000	10.000 1	10.000

Houston Pilots Wind Report







Sustained wind 13 MPH

Gusts 18 MPH

Wind from the N

Was: 13

G:18

N

Time						09-20- 2022 Tue 8am																					09-21- 2022 Wed : 5am					09-21- 2022 Wed : 10am				
Houston Pilots N - 610 Bridge	WS: 1 G:4 E	WS: 2 G:2 NNE	WS: 2 G:2 NNE	WS: 2 G:2 SSE	WS: 2 G:3 NE	WS: 2 G:5 ENE	WS: 3 G:4 ENE	WS: 3 G:4 ENE	WS: 4 G:5 E	WS: 3 G:4 E	WS: 3 G:4 E	WS: 4 G:5 ENE	WS: 5 G:6 ENE	WS: 4 G:5 ENE	WS: 5 G:6 ENE	WS: 7 G:9 ESE	WS: 7 G:9 SE	WS: 7 G:9 SSE	WS: 6 G:9 S	WS: 5 G:7 S	WS: 3 G:6 SSW	WS: 3 G:5 SSW	WS: 2 G:4 SW	WS: 2 G:4 WSW	WS: 2 G:4 W	WS: 2 G:4 WNW	WS: 2 G:4 WNW	WS: 2 G:5 NW	WS: 3 G:5 NNW	WS: 3 G:6 NNW	WS: 5 G:8 N	WS: 6 G:8 N	WS: 5 G:8 NNE	WS: 6 G:9 NE	WS: 6 G:10 ENE	WS: 6 G:11 ENE
Houston Pilots M - Kinder 1	WS: 1 G:4 ENE	WS: 2 G:2 NNE	WS: 2 G:2 N	WS: 2 G:2 ENE	WS: 2 G:4 ENE	WS: 2 G:6 ENE	WS: 3 G:4 ENE	WS: 3 G:4 ENE	WS: 4 G:5 E	WS: 4 G:4 E	WS: 4 G:4 E	WS: 4 G:5 ENE	WS: 4 G:5 ENE	WS: 4 G:5 ENE	WS: 5 G:6 NE	WS: 7 G:9 ESE	WS: 7 G:9 SE	WS: 6 G:9 SSE	WS: 6 G:9 S	WS: 4 G:7 S	WS: 3 G:5 SSW	WS: 3 G:5 SSW	WS: 2 G:5 SW	WS: 2 G:4 WSW	WS: 2 G:4 W	WS: 2 G:4 WNW	WS: 2 G:4 WNW	WS: 2 G:5 NW	WS: 3 G:5 NNW	WS: 3 G:6 NNW	WS: 5 G:8 N	WS: 6 G:8 N	WS: 6 G:8 NNE	WS: 6 G:9 NE	WS: 6 G:10 ENE	WS: 6 G:11 ENE
Houston Pilots L - Greens Bayou	WS: 2 G:4 NE	WS: 2 G:2 NNE	WS: 2 G:3 N	WS: 2 G:3 NE	WS: 2 G:4 ENE	WS: 2 G:6 ENE	WS: 3 G:4 ENE	WS: 3 G:4 ENE	WS: 4 G:5 E	WS: 4 G:4 E	WS: 4 G:4 E	WS: 4 G:5 E	WS: 4 G:5 ENE	WS: 4 G:5 NE	WS: 4 G:5 NE	WS: 7 G:9 SE	WS: 7 G:9 SE	WS: 6 G:9 SSE	WS: 6 G:9 S	WS: 4 G:7 S	WS: 3 G:5 SSW	WS: 3 G:5 SSW	WS: 2 G:5 SW	WS: 2 G:4 WSW	WS: 2 G:4 W	WS: 1 G:4 WNW	WS: 2 G:4 WNW	WS: 2 G:5 NW	WS: 3 G:5 NNW	WS: 3 G:6 NNW	WS: 5 G:8 N	WS: 6 G:8 N	WS: 6 G:8 NNE	WS: 6 G:9 NE	WS: 6 G:10 NE	WS: 6 G:10 ENE
Houston Pilots K - Shell Crude	WS: 2 G:3 NE	WS: 2 G:3 NNE	WS: 2 G:4 N	WS: 2 G:4 E	WS: 2 G:5 NE	WS: 2 G:6 ENE	WS: 3 G:4 ENE	WS: 2 G:4 ENE	WS: 4 G:5 E	WS: 4 G:5 E	WS: 4 G:5 E	WS: 4 G:5 E	WS: 3 G:5 E	WS: 4 G:5 ENE	WS: 4 G:5 E	WS: 7 G:9 SE	WS: 7 G:9 SSE	WS: 6 G:9 SSE	WS: 5 G:9 S	WS: 4 G:7 S	WS: 3 G:5 SSW	WS: 2 G:5 SSW	WS: 2 G:5 SW	WS: 1 G:4 WSW	WS: 2 G:4 W	WS: 2 G:4 WNW	WS: 2 G:4 WNW	WS: 2 G:5 NW	WS: 3 G:5 NNW	WS: 3 G:6 NNW	WS: 5 G:8 N	WS: 6 G:8 N	WS: 6 G:8 NNE	WS: 6 G:9 NE	WS: 6 G:10 NE	WS: 6 G:10 ENE
Houston Pilots J - Lynchburg Ferries	WS: 2 G:3 NE	WS: 2 G:3 NNE	WS: 2 G:5 NNE	WS: 2 G:4 E	WS: 2 G:5 NE	WS: 2 G:7 ENE	WS: 3 G:4 ENE	WS: 2 G:4 ENE	WS: 4 G:5 E	WS: 3 G:4 E	WS: 3 G:4 ESE	WS: 3 G:5 ESE	WS: 3 G:5 ENE	WS: 4 G:5 ESE	WS: 4 G:6 SSE	WS: 7 G:10 SE	WS: 7 G:10 SSE	WS: 6 G:9 SSE	WS: 5 G:9 S	WS: 4 G:7 S	WS: 4 G:6 SSW	WS: 3 G:5 SSW	WS: 2 G:5 SW	WS: 2 G:4 WSW	WS: 2 G:4 W	WS: 2 G:4 WNW	WS: 3 G:4 NW	WS: 3 G:5 NW	WS: 4 G:5 NNW	WS: 4 G:6 NNW	WS: 5 G:9 N	WS: 6 G:9 N	WS: 6 G:8 NNE	WS: 6 G:9 NNE	WS: 6 G:9 NE	WS: 6 G:10 ENE
Houston Pilots I - Exxon 3	WS: 2 G:3 NE	WS: 3 G:3 NNE	WS: 2 G:5 NNE	WS: 2 G:5 ESE	WS: 2 G:5 NE	WS: 2 G:7 ENE	WS: 3 G:4 ENE	WS: 3 G:4 ENE	WS: 3 G:5 E	WS: 4 G:5 ESE	WS: 5 G:6 SE	WS: 5 G:6 SE	WS: 4 G:6 SE	WS: 4 G:6 SE	WS: 6 G:8 SSE	WS: 8 G:10 SE	WS: 7 G:10 SSE	WS: 6 G:9 SSE	WS: 5 G:9 S	WS: 4 G:7 S	WS: 4 G:6 SSW	WS: 3 G:6 SSW	WS: 3 G:5 SW	WS: 2 G:5 WSW	WS: 2 G:5 W	WS: 2 G:5 WNW	WS: 3 G:5 NW	WS: 3 G:6 NW	WS: 4 G:6 NNW	WS: 4 G:7 NNW	WS: 6 G:9 N	WS: 6 G:9 N	WS: 6 G:9 N	WS: 6 G:9 NNE	WS: 6 G:9 ENE	WS: 6 G:9 E
Houston Pilots H - Morgans Point	WS: 2 G:4 ENE	WS: 2 G:3 NE	WS: 3 G:5 NNE	WS: 3 G:4 ENE	WS: 3 G:5 NE	WS: 4 G:7 ENE	WS: 4 G:5 ENE	WS: 3 G:4 ENE	WS: 4 G:5 E	WS: 5 G:6 ESE	WS: 5 G:6 SE	WS: 6 G:7 SSE	WS: 6 G:8 SSE	WS: 7 G:8 SSE	WS: 9 G:10 SSE	WS: 8 G:10 SSE	WS: 8 G:10 SSE	WS: 6 G:10 S	WS: 6 G:9 S	WS: 5 G:8 SSW	WS: 4 G:7 SSW	WS: 4 G:7 SSW	WS: 3 G:6 SW	WS: 3 G:6 WSW	WS: 3 G:6 W	WS: 3 G:6 WNW	WS: 4 G:6 NW	WS: 4 G:7 NW	WS: 5 G:7 NNW	WS: 5 G:8 NNW	WS: 6 G:9 N	WS: 7 G:10 N	WS: 6 G:9 N	WS: 6 G:8 NE	WS: 6 G:8 E	WS: 6 G:8 ESE
Houston Pilots G - 75/76	WS: 3 G:5 SE	WS: 2 G:3 ESE	WS: 3 G:3 ESE	WS: 3 G:3 E	WS: 4 G:4 NE	WS: 6 G:6 ENE	WS: 6 G:6 ENE	WS: 6 G:6 ENE	WS: 5 G:6 ENE	WS: 4 G:5 E	WS: 3 G:4 SE	WS: 4 G:6 SSE	WS: 7 G:8 SSE	WS: 9 G:10 SSE	WS: 11 G:12 SSE	WS: 8 G:10 SSE	WS: 8 G:10 SSE	WS: 7 G:10 S	WS: 6 G:10 S	WS: 6 G:9 SSW	WS: 5 G:8 SSW	WS: 5 G:7 SSW	WS: 4 G:7 SW	WS: 4 G:7 WSW	WS: 4 G:7 W	WS: 5 G:7 WNW	WS: 5 G:7 WNW	WS: 5 G:8 NW	WS: 6 G:8 NNW	WS: 6 G:9 NNW	WS: 7 G:10 N	WS: 7 G:10 NNW	WS: 7 G:9 NNE	WS: 5 G:8 NE	WS: 5 G:8 E	WS: 5 G:8 SE
Houston Pilots F - 63/64	WS: 4 G:6 SE	WS: 2 G:3 SE	WS: 2 G:2 SSE	WS: 3 G:3 S	WS: 3 G:3 ESE	WS: 6 G:6 ENE	WS: 7 G:7 NE	WS: 7 G:7 NE	WS: 6 G:6 NE	WS: 4 G:4 NE	WS: 2 G:3 SE	WS: 3 G:5 SSE	WS: 6 G:8 SSE	WS: 10 G:11 SSE	WS: 11 G:12 SSE	WS: 8 G:10 SSE	WS: 8 G:10 SSE	WS: 7 G:10 S	WS: 7 G:10 S	WS: 6 G:9 SSW	WS: 6 G:8 SSW	WS: 5 G:8 SSW	WS: 5 G:7 SW	WS: 5 G:7 WSW	WS: 5 G:7 W	WS: 5 G:7 WNW	WS: 6 G:8 WNW	WS: 6 G:8 NW	WS: 7 G:9 NNW	WS: 7 G:10 NNW	WS: 8 G:10 N	WS: 8 G:11 S	WS: 7 G:9 NNE	WS: 6 G:8 NE	WS: 5 G:7 ENE	WS: 5 G:7 SE
Houston Pilots E - 51/52	WS: 4 G:6 SSE	WS: 2 G:4 SSE	WS: 3 G:3 SSW	WS: 3 G:3 SSW	WS: 4 G:4 ESE	WS: 6 G:6 ENE	WS: 7 G:7 NE	WS: 6 G:7 NE	WS: 5 G:5 NNE	WS: 3 G:4 ESE	WS: 2 G:4 S	WS: 2 G:5 SSE	WS: 5 G:7 SSE	WS: 9 G:10 SSE	WS: 11 G:12 SSE	WS: 8 G:10 SSE	WS: 8 G:10 S	WS: 7 G:10 S	WS: 7 G:9 S	WS: 6 G:9 SSW	WS: 6 G:8 SSW	WS: 5 G:7 SSW	WS: 5 G:7 SW	WS: 5 G:7 WSW	WS: 5 G:7 W	WS: 5 G:7 WNW	WS: 6 G:8 WNW	WS: 7 G:8 NW	WS: 7 G:10 NNW	WS: 8 G:10 NNW	WS: 8 G:11 N	WS: 9 G:11 NE	WS: 8 G:10 N	WS: 6 G:9 NNE	WS: 5 G:8 ESE	WS: 5 G:7 S
Houston Pilots D - 37/38	WS: 3 G:5 SSE	WS: 2 G:4 SSW	WS: 2 G:3 WSW	WS: 4 G:4 SSW	WS: 4 G:5 E	WS: 6 G:6 NE	WS: 7 G:7 NE	WS: 7 G:7 NE	WS: 5 G:5 NNE	WS: 3 G:4 ESE	WS: 2 G:4 S	WS: 3 G:5 SSE	WS: 5 G:6 SSE	WS: 9 G:9 SSE	WS: 10 G:11 SSE	WS: 8 G:9 SSE	WS: 7 G:9 S	WS: 7 G:9 S	WS: 6 G:9 S	WS: 6 G:8 S	WS: 6 G:8 SSW	WS: 5 G:7 SSW	WS: 5 G:7 SW	WS: 5 G:7 WSW	WS: 5 G:7 W	WS: 5 G:7 WNW	WS: 6 G:8 NW	WS: 7 G:9 NW	WS: 8 G:10 NNW	WS: 8 G:11 N	WS: 9 G:11 N	WS: 9 G:12 NNE	WS: 8 G:11 N	WS: 7 G:9 NE	WS: 6 G:8 SE	WS: 5 G:7 S
Houston Pilots C - 25/26	WS: 3 G:5 S	WS: 3 G:4 SW	WS: 2 G:3 WNW	WS: 4 G:4 W	WS: 5 G:5 ESE	WS: 5 G:6 NNE	WS: 7 G:7 NNE	WS: 6 G:6 NE	WS: 5 G:6 NE	WS: 4 G:5 ENE	WS: 4 G:5 SE	WS: 5 G:6 SE	WS: 6 G:6 SE	WS: 8 G:8 SE	WS: 10 G:10 SSE	WS: 7 G:9 SSE	WS: 7 G:9 S	WS: 6 G:8 S	WS: 6 G:8 S	WS: 5 G:8 S	WS: 5 G:8 SSW	WS: 5 G:7 SSW	WS: 4 G:6 SW	WS: 4 G:6 WSW	WS: 5 G:7 W	WS: 5 G:7 WNW	WS: 6 G:7 NW	WS: 7 G:9 NW	WS: 8 G:10 NNW	WS: 8 G:11 N	WS: 9 G:12 N	WS: 9 G:12 ENE	WS: 9 G:11 N	WS: 8 G:10 NNE	WS: 6 G:9 NE	WS: 6 G:8 ESE
Houston Pilots B - 11/12	WS: 4 G:5 SSW	WS: 3 G:5 SW	WS: 2 G:3 W	WS: 4 G:4 WNW	WS: 6 G:6 ESE	WS: 6 G:6 NNE	WS: 6 G:7 NNE	WS: 6 G:6 NE	WS: 6 G:6 ENE	WS: 6 G:6 E	WS: 6 G:6 ESE	WS: 6 G:6 SE	WS: 6 G:6 SE	WS: 8 G:8 SSE	WS: 9 G:10 SSE	WS: 7 G:8 SSE	WS: 7 G:8 S	WS: 6 G:8 S	WS: 6 G:8 S	WS: 5 G:8 S	WS: 5 G:8 S	WS: 5 G:7 SSW	WS: 4 G:6 SSW	WS: 4 G:6 SW	WS: 5 G:6 W	WS: 5 G:7 WNW	WS: 6 G:7 NW	WS: 7 G:9 NW	WS: 8 G:10 NNW	WS: 9 G:11 N	WS: 9 G:12 N	WS: 10 G:12 E	WS: 9 G:11 N	WS: 8 G:10 NNE	WS: 6 G:8 NE	WS: 6 G:7 E
Houston Pilots A - 1 & 2 Bravo	WS: 5 G:6 SSW	WS: 4 G:5 SSW	WS: 2 G:3 WSW	WS: 4 G:4 NW	WS: 6 G:6 SSW	WS: 7 G:7 NNE	WS: 8 G:8 NNE	WS: 9 G:9 NE	WS: 8 G:8 NE	WS: 8 G:8 ENE	WS: 7 G:7 E	WS: 7 G:7 SE	WS: 6 G:6 SE	WS: 6 G:6 SSE	WS: 7 G:7 SSE	WS: 6 G:7 SSE	WS: 7 G:8 S	WS: 7 G:8 S	WS: 7 G:8 S	WS: 6 G:8 S	WS: 6 G:7 S	WS: 5 G:7 S	WS: 5 G:7 SSW	WS: 4 G:6 SSW	WS: 4 G:6 W	WS: 5 G:7 NW	WS: 6 G:8 NW	WS: 8 G:9 NNW	WS: 9 G:11 NNW	WS: 10 G:12 N	WS: 10 G:12 NNW	WS: 10 G:13 N	WS: 9 G:11 N	WS: 8 G:10 NNE	WS: 6 G:8 NE	WS: 6 G:8 E

See slides below for official thoughts on winds.

Houston Pilots: Tue. 9/20/2022





Forecast Discussion

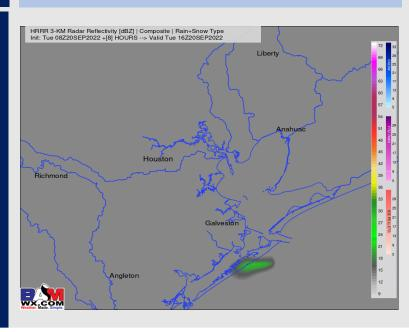
Precip: Anticipating mainly dry conditions for all stations throughout the day outside of a 10-20% chance for a very isolated shower/storm between 11A – 5 P.

Wind: Winds at 3-8 MPH will turn more out of the NE by ~8 AM. Winds then turn out of the SE at 8-13 MPH after ~3 PM. An occasional gust to 15 MPH possible at the boarding station. Expecting winds to be more out of the south by sundown.

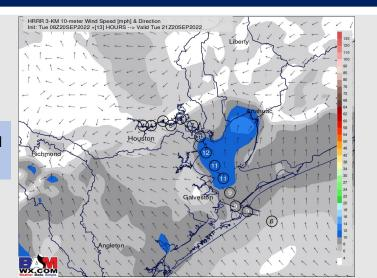
Temps: High temps in the mid 80s F near the boarding station and in the low 90s for all other stations.

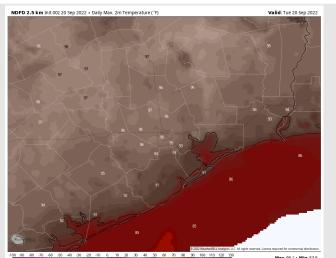
Visibility: Fog does not look to be a concern this AM.

Precip Forecast: 3 PM CT









High Temps Today

Houston Pilots: Wed. 9/21/2022





Forecast Discussion

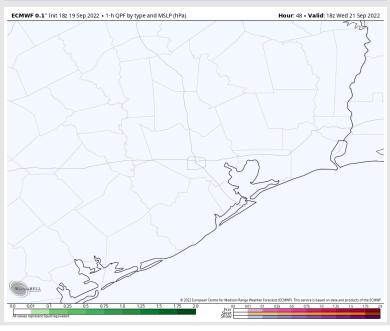
Precip: Anticipating dry conditions Wednesday.

Wind: Variable winds throughout the entire day Wednesday at 5-10 MPH (occasional gust 10 – 15 MPH possible at the boarding station).

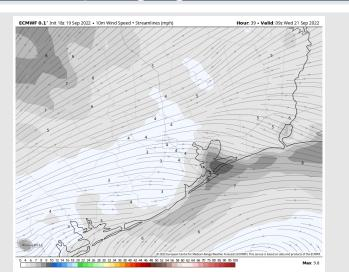
Temps: High temps Wednesday in the mid 80s F near the boarding station and in the low 90s F at all other stations.

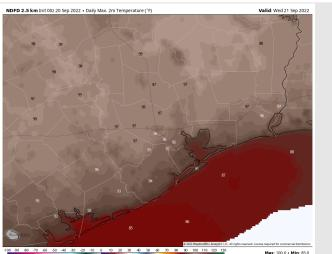
Visibility: Not anticipating fog concerns at this time.

Precip Forecast: 1 PM CT



Wind Speed 4 AM CT





High Temps Wednesday

Houston Pilots: Thurs. 9/22/2022





Forecast Discussion

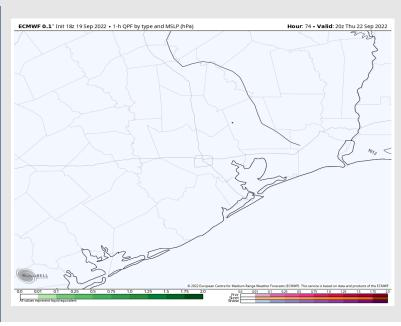
Precip: Favoring dry conditions throughout the day Thursday for all stations.

Wind: Winds out of the NW at 8-13 MPH for all stations early Thursday AM. Around noon, winds shift to out of the N at 7-12 MPH for all stations until 2 PM. After 2 PM winds become more variable and decrease to 4-7 MPH until 9 PM. After 9 PM winds shift to out of the SW at 9-12 MPH for all stations for the rest of the night.

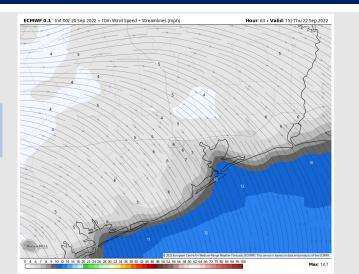
Temps: High temps Thursday in the upper 80s near the boarding station and mid 90s at all other stations.

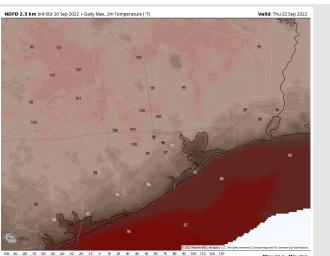
Visibility: No fog concerns this evening for our stations.

Precip Forecast: 3 PM CT



Wind Speed 10 AM CT

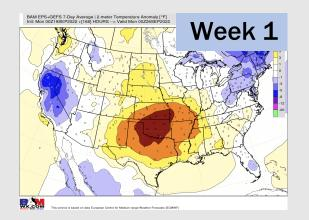


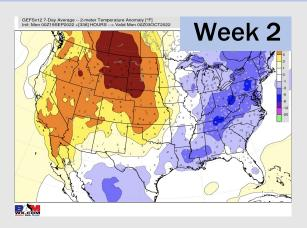


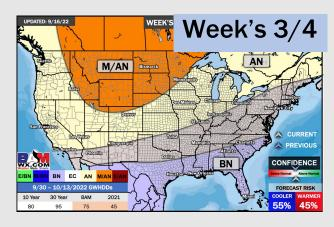
High Temps Thursday

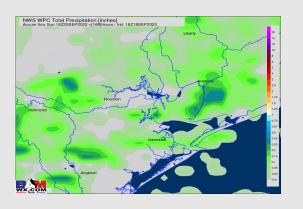
Houston Pilots: 9/20/22

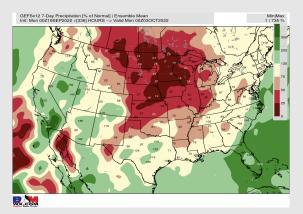


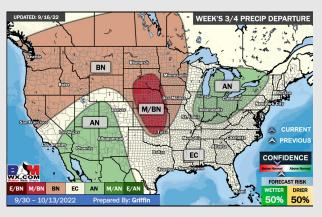












- > Temperatures expected to be above normal for the next week. Early part of this week has isolated chances before we work into a drier pattern to end the week.
- > Week 2 likely features below normal temperatures and near normal precipitation.
- > The weeks 3/4 timeframe into mid October looks to feature below normal temperatures and near normal risks for precip.