Houston Pilots Forecast Package Houston Pilots

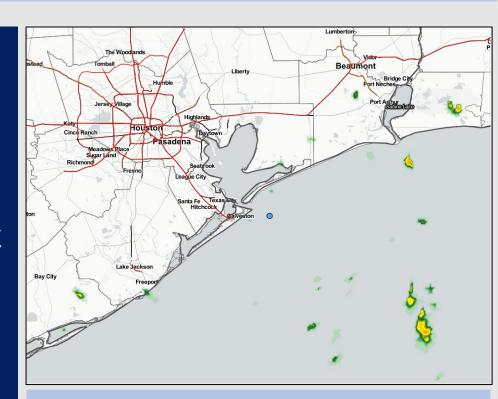
Updated: 5:00 AM CT

Monday, September 19, 2022

Forecaster: Vince Bryan

Weather Headlines

- Isolated chances today will give way to a generally drier forecast for most of the remainder of the week.
- No tropical activity is favored in SE TX over the next 7-10 days.
- Winds look to remain generally calmer moving forward.



Radar/ NWS Alerts: 5:00 AM CT



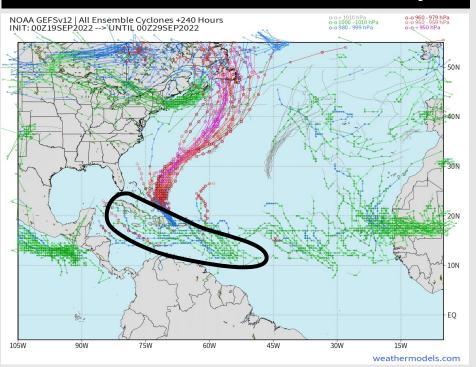
As always, please do not hesitate to reach out to us with any forecast questions via the chat option on the Weather Porthole or our on-call number, (317)-560-8122 press 1 for forecast questions.

Houston Pilots Extended Range Tropical Report

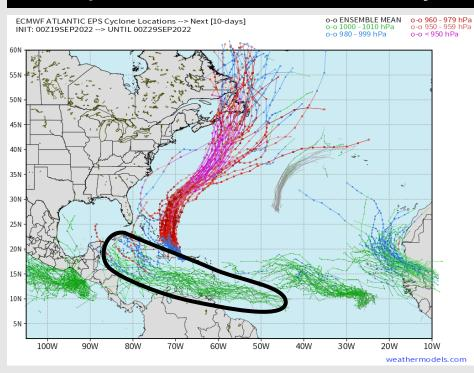




American Data Tracks Next 10 Days



European Data Tracks Next 10 Days



Still no tropical threats over the next 7 days for SE TX. Fiona poses 0 threat moving forward. Going to keep an eye on the area near the Lesser Antilles over the next few days for any development of a tropical wave. We'd need to see actual development/ organization before discussing any potential timing/risks/tracks, but just something to watch for now.



Houston Pilots Visibility Report







Time	09-19- 2022 Mon 4am	09-19- 2022 Mon 5am	09-19- 2022 Mon 6am	09-19- 2022 Mon 7am	09-19- 2022 Mon 8am	09-19- 2022 Mon 9am	09-19- 2022 Mon 10am	09-19- 2022 Mon 11am	09-19- 2022 Mon 12pm	09-19- 2022 Mon 1pm	09-19- 2022 Mon 2pm	09-19- 2022 Mon 3pm	09-19- 2022 Mon 4pm	09-19- 2022 Mon 5pm	09-19- 2022 Mon 6pm		09-19- 2022 Mon 8pm		09-19- 2022 Mon 10pm		09-20- 2022 Tue 12am	09-20- 2022 Tue 1am	09-20- 2022 Tue 2am	09-20- 2022 Tue 3am		09-20- 2022 Tue 5am	09-20- 2022 Tue 6am	09-20- 2022 Tue 7am	09-20- 2022 Tue 8am	09-20- 2022 Tue 9am					09-20- 2022 Tue 2pm	09-20- 2022 Tue 3pm
Houston Pilots N - 610 Bridge	10.000	10.000	10.000	7.924	7.924	10.000	10.000	10.000	10.000	10.000	10.000	10.000	10.000	10.000	10.000	10.000	10.000	10.000	10.000	10.000	10.000	10.000	10.000	10.000	10.000	7.954	6.964	6.513	5.930	10.000	10.000	10.000	10.000	10.000	10.000	10.000
Houston Pilots M - Kinder 1	10.000	10.000	10.000	7.924	7.924	10.000	10.000	10.000	10.000	10.000	10.000	10.000	10.000	10.000	10.000	10.000	10.000	10.000	10.000	10.000	10.000	10.000	10.000	10.000	10.000	7.954	6.964	6.513	5.930	10.000	10.000	10.000	10.000	10.000	10.000	10.000
Houston Pilots L - Greens Bayou	10.000	10.000	10.000	7.924	7.924	10.000	10.000	10.000	10.000	10.000	10.000	10.000	10.000	10.000	10.000	10.000	10.000	10.000	10.000	10.000	10.000	10.000	10.000	10.000	10.000	8.158	6.966	6.539	5.888	10.000	10.000	10.000	10.000	10.000	10.000	10.000
Houston Pilots K - Shell Crude	10.000	10.000	10.000	8.199	7.924	10.000	10.000	10.000	10.000	10.000	10.000	10.000	10.000	10.000	10.000	10.000	10.000	10.000	10.000	10.000	10.000	10.000	10.000	10.000	10.000	8.988	8.455	8.033	5.898	10.000	10.000	10.000	10.000	10.000	10.000	10.000
Houston Pilots J - Lynchburg Ferries	10.000	10.000	10.000	8.128	7.924	10.000	10.000	10.000	10.000	10.000	10.000	10.000	10.000	10.000	10.000	10.000	10.000	10.000	10.000	10.000	10.000	10.000	10.000	10.000	10.000	8.988	8.455	8.033	5.886	10.000	10.000	10.000	10.000	10.000	10.000	10.000
Houston Pilots I - Exxon 3	10.000	10.000	10.000	10.000	7.924	10.000	10.000	10.000	10.000	10.000	10.000	10.000	10.000	10.000	10.000	10.000	10.000	10.000	10.000	10.000	10.000	10.000	10.000	10.000	10.000	8.988	8.988	8.988	6.999	10.000	10.000	10.000	10.000	10.000	10.000	10.000
Houston Pilots H - Morgans Point	10.000	10.000	10.000	10.000	7.924	10.000	10.000	10.000	10.000	10.000	10.000	10.000	10.000	10.000	10.000	10.000	10.000	10.000	10.000	10.000	10.000	10.000	10.000	10.000	10.000	10.000	10.000	8.988	8.508	10.000	10.000	10.000	10.000	10.000	10.000	10.000
Houston Pilots G - 75/76	10.000	10.000	10.000	10.000	9.038	10.000	10.000	10.000	10.000	10.000	10.000	10.000	10.000	10.000	10.000	10.000	10.000	10.000	10.000	10.000	10.000	10.000	10.000	10.000	10.000	10.000	10.000	10.000	10.000	10.000	10.000	10.000	10.000	10.000	10.000	10.000
Houston Pilots F - 63/64	10.000	10.000	10.000	10.000	9.640	10.000	10.000	10.000	10.000	10.000	10.000	10.000	10.000	10.000	10.000	10.000	10.000	10.000	10.000	10.000	10.000	10.000	10.000	10.000	10.000	10.000	10.000	10.000	10.000	10.000	10.000	10.000	10.000	10.000	10.000	10.000
Houston Pilots E - 51/52	10.000	10.000	10.000	10.000	10.000	10.000	10.000	10.000	10.000	10.000	10.000	10.000	10.000	10.000	10.000	10.000	10.000	10.000	10.000	10.000	10.000	10.000	10.000	10.000	10.000	10.000	10.000	10.000	10.000	10.000	10.000	10.000	10.000	10.000	10.000	10.000
Houston Pilots D - 37/38	10.000	10.000	10.000	10.000	10.000	10.000	10.000	10.000	10.000	10.000	10.000	10.000	10.000	10.000	10.000	10.000	10.000	10.000	10.000	10.000	10.000	10.000	10.000	10.000	10.000	10.000	10.000	10.000	10.000	10.000	10.000	10.000	10.000	10.000	10.000	10.000
Houston Pilots C - 25/26	10.000	10.000	10.000	10.000	10.000	10.000	10.000	10.000	10.000	10.000	10.000	10.000	10.000	10.000	10.000	10.000	10.000	10.000	10.000	10.000	10.000	10.000	10.000	10.000	10.000	10.000	10.000	10.000	10.000	10.000	10.000	10.000	10.000	10.000	10.000	10.000
Houston Pilots B - 11/12	10.000	10.000	10.000	10.000	10.000	10.000	10.000	10.000	10.000	10.000	10.000	10.000	10.000	10.000	10.000	10.000	10.000	10.000	10.000	10.000	10.000	10.000	10.000	10.000	10.000	10.000	10.000	10.000	10.000	10.000	10.000	10.000	10.000	10.000	10.000	10.000
Houston Pilots A - 1 & 2 Bravo	10.000	10.000	10.000	10.000	10.000	10.000	10.000	10.000	10.000	10.000	10.000	10.000	10.000	10.000	10.000	10.000	10.000	10.000	10.000	10.000	10.000	10.000	10.000	10.000	10.000	10.000	10.000	10.000	10.000	10.000	10.000	10.000	10.000	10.000	10.000	10.000

Houston Pilots Wind Report







Sustained wind 13 MPH

Gusts 18 MPH

WS: 13

G:18

N

Time	09-19- 2022 Mon 4am	09-19- 2022 Mon 5am	09-19- 2022 Mon 6am				09-19- 2022 Mon 10am				09-19- 2022 Mon 2pm	09-19- 2022 Mon 3pm		09-19- 2022 Mon 5pm					09-19- 2022 Mon 10pm					09-20- 2022 Tue 3am		09-20- 2022 Tue 5am	09-20- 2022 Tue 6am			09-20- 2022 Tue 9am	09-20- 2022 Tue 10am	09-20- 2022 Tue 11am		09-20- 2022 Tue 1pm	09-20- 2022 Tue 2pm	
Houston Pilots N - 610 Bridge	WS: 2 G:2 NNE	WS: 2 G:3 E	WS: 3 G:4 N	WS: 3 G:5 NE	WS: 3 G:8 NE	WS: 4 G:6 NE	WS: 4 G:5 ENE	WS: 4 G:5 E	WS: 4 G:5 E	WS: 4 G:5 E	WS: 7 G:9 ESE	WS: 8 G:10 ESE	WS: 7 G:9 SE	WS: 8 G:11 ESE	WS: 8 G:10 SE	WS: 9 G:12 SE	WS: 7 G:11 SE	WS: 6 G:10 SE	WS: 5 G:8 SSE	WS: 3 G:6 SSE	WS: 3 G:5 SSE	WS: 2 G:4 SSE	WS: 1 G:3 SSE	WS: 1 G:2 S	WS: 1 G:1 E	WS: 1 G:1 NE	WS: 1 G:1 NNE	WS: 2 G:2 NE	WS: 2 G:2 NNE	WS: 4 G:4 NNE	WS: 4 G:4 NNE	WS: 4 G:5 NE	WS: 5 G:7 ENE	WS: 6 G:9 ENE	WS: 7 G:11 E	WS: 7 G:10 E
Houston Pilots M - Kinder 1	WS: 2 G:2 ENE	WS: 2 G:3 NE	WS: 3 G:4 N	WS: 3 G:5 NNE	WS: 3 G:8 NE	WS: 4 G:6 NE	WS: 4 G:5 ENE	WS: 4 G:5 E	WS: 4 G:5 E	WS: 5 G:6 E	WS: 8 G:9 ESE	WS: 8 G:11 ESE	WS: 7 G:9 SE	WS: 9 G:11 ESE	WS: 8 G:11 SE	WS: 9 G:12 SE	WS: 7 G:10 SE	WS: 6 G:10 SSE	WS: 5 G:8 SSE	WS: 3 G:6 SSE	WS: 3 G:5 SE	WS: 2 G:4 SSE	WS: 1 G:3 SSE	WS: 1 G:2 S	WS: 1 G:1 ESE	WS: 1 G:1 NNE	WS: 1 G:1 NNE	WS: 2 G:2 NE	WS: 2 G:2 NNE	WS: 4 G:4 NNE	WS: 4 G:4 NNE	WS: 4 G:5 NE	WS: 5 G:7 ENE	WS: 6 G:9 ENE	WS: 7 G:10 E	WS: 7 G:10 E
Houston Pilots L - Greens Bayou	WS: 2 G:2 SSE	WS: 2 G:2 E	WS: 3 G:4 N	WS: 3 G:6 NNE	WS: 4 G:8 NE	WS: 4 G:6 NE	WS: 4 G:5 ENE	WS: 4 G:6 E	WS: 4 G:5 E	WS: 5 G:6 ESE	WS: 8 G:10 ESE	WS: 9 G:11 SE	WS: 8 G:10 SE	WS: 10 G:12 SE	WS: 8 G:12 SE	WS: 9 G:12 SE	WS: 7 G:10 SE	WS: 6 G:10 SSE	WS: 5 G:8 SSE	WS: 3 G:6 SSE	WS: 3 G:5 SE	WS: 2 G:4 SSE	WS: 1 G:3 SSE	WS: 1 G:2 SSW	WS: 1 G:1 S	WS: 1 G:1 E	WS: 1 G:1 NNE	WS: 2 G:2 E	WS: 2 G:3 NNE	WS: 4 G:4 NNE	WS: 4 G:4 NNE	WS: 4 G:5 NE	WS: 5 G:7 ENE	WS: 6 G:9 ENE	WS: 7 G:10 E	WS: 7 G:10 E
Houston Pilots K - Shell Crude	WS: 2 G:2 SSE	WS: 2 G:2 E	WS: 3 G:4 NNE	WS: 3 G:6 NNE	WS: 4 G:8 NE	WS: 5 G:6 NE	WS: 4 G:6 ENE	WS: 5 G:6 E	WS: 4 G:5 ESE	WS: 6 G:7 ESE	WS: 9 G:10 ESE	WS: 9 G:11 SE	WS: 9 G:11 SE	WS: 10 G:13 SE	WS: 9 G:12 SE	WS: 9 G:13 SE	WS: 7 G:11 SE	WS: 6 G:10 SSE	WS: 4 G:8 SSE	WS: 4 G:6 SSE	WS: 3 G:5 SE	WS: 2 G:4 SSE	WS: 1 G:3 SSE	WS: 1 G:2 SSW	WS: 1 G:1 WSW	WS: 1 G:1 SSE	WS: 2 G:2 NNE	WS: 2 G:2 SSE	WS: 2 G:3 N	WS: 4 G:4 NNE	WS: 4 G:4 NNE	WS: 4 G:5 NE	WS: 5 G:7 ENE	WS: 6 G:9 ENE	WS: 7 G:10 E	WS: 7 G:10 E
Houston Pilots J - Lynchburg Ferries	WS: 2 G:2 WSW	WS: 3 G:3 S	WS: 3 G:4 N	WS: 3 G:6 NNE	WS: 4 G:8 NE	WS: 5 G:7 NE	WS: 4 G:5 ENE	WS: 4 G:5 E	WS: 4 G:5 ESE	WS: 6 G:7 SE	WS: 8 G:10 SE	WS: 9 G:11 SE	WS: 9 G:11 SE	WS: 10 G:14 SE	WS: 9 G:13 SE	WS: 9 G:13 SE	WS: 7 G:11 SSE	WS: 6 G:10 SSE	WS: 5 G:8 SSE	WS: 4 G:6 SSE	WS: 3 G:5 SSE	WS: 2 G:4 SSE	WS: 2 G:3 SSE	WS: 1 G:2 SW	WS: 1 G:2 WNW	WS: 2 G:2 SSW	WS: 2 G:2 E	WS: 3 G:3 ESE	WS: 3 G:3 N	WS: 4 G:4 NNE	WS: 4 G:4 NNE	WS: 4 G:5 NE	WS: 5 G:7 NE	WS: 6 G:9 ENE	WS: 6 G:10 E	WS: 7 G:9 E
Houston Pilots I - Exxon 3	WS: 2 G:3 SW	WS: 3 G:3 S	WS: 3 G:5 NNE	WS: 3 G:7 NNE	WS: 4 G:9 NE	WS: 5 G:7 NE	WS: 4 G:6 ENE	WS: 4 G:5 ESE	WS: 5 G:6 SE	WS: 7 G:9 SE	WS: 9 G:11 SE	WS: 9 G:12 SSE	WS: 10 G:12 SSE	WS: 11 G:14 SSE	WS: 10 G:14 SSE	WS: 9 G:13 SSE	WS: 7 G:11 SSE	WS: 6 G:10 SSE	WS: 5 G:9 SSE	WS: 4 G:8 SSE	WS: 3 G:6 SSE	WS: 3 G:5 SSE	WS: 2 G:4 S	WS: 2 G:3 SW	WS: 1 G:3 WNW	WS: 2 G:2 NW	WS: 2 G:3 WSW	WS: 3 G:3 S	WS: 3 G:4 N	WS: 4 G:5 NNE	WS: 4 G:5 NNE	WS: 5 G:6 NNE	WS: 5 G:7 ENE	WS: 6 G:9 E	WS: 6 G:10 ESE	WS: 7 G:9 ESE
Houston Pilots H - Morgans Point	WS: 2 G:5 SW	WS: 2 G:4 WSW	WS: 3 G:4 NNE	WS: 4 G:8 NNE	WS: 5 G:9 NNE	WS: 6 G:7 NE	WS: 4 G:6 ENE	WS: 5 G:6 ESE	WS: 6 G:7 ESE	WS: 8 G:10 SE	WS: 8 G:11 SE	WS: 10 G:12 SSE	WS: 11 G:14 SSE	WS: 12 G:15 SSE	WS: 11 G:14 SSE	WS: 9 G:13 SSE	WS: 7 G:12 SSE	WS: 7 G:11 SSE	WS: 6 G:10 SSE	WS: 5 G:9 SSE	WS: 4 G:7 SSE	WS: 4 G:6 SSE	WS: 3 G:5 S	WS: 3 G:5 SSW	WS: 2 G:4 W	WS: 2 G:3 NNW	WS: 3 G:3 NNW	WS: 3 G:4 SW	WS: 3 G:5 N	WS: 5 G:5 NNE	WS: 5 G:6 NNE	WS: 5 G:6 NE	WS: 5 G:7 ENE	WS: 6 G:9 ESE	WS: 6 G:9 ESE	WS: 7 G:10 ESE
Houston Pilots G - 75/76	WS: 3 G:7 S	WS: 2 G:5 SW	WS: 3 G:4 ENE	WS: 6 G:7 NNE	WS: 8 G:9 NE	WS: 8 G:9 NE	WS: 7 G:7 NE	WS: 7 G:8 ENE	WS: 6 G:8 E	WS: 6 G:10 SE	WS: 7 G:11 SE	WS: 9 G:12 SSE	WS: 12 G:14 SSE	WS: 14 G:16 SE	WS: 13 G:15 SSE	WS: 9 G:13 SSE	WS: 8 G:12 SSE	WS: 8 G:11 SSE	WS: 7 G:11 SSE	WS: 7 G:10 SSE	WS: 6 G:9 SSE	WS: 5 G:8 SSE	WS: 4 G:7 S	WS: 4 G:6 S	WS: 3 G:5 SW	WS: 3 G:4 WNW	WS: 3 G:4 NNW	WS: 4 G:4 NNW	WS: 4 G:5 N	WS: 5 G:6 NNE	WS: 5 G:6 NNE	WS: 5 G:6 NE	WS: 5 G:7 E	WS: 6 G:8 ESE	WS: 6 G:9 ESE	WS: 7 G:10 SE
Houston Pilots F - 63/64	WS: 4 G:8 SSE	WS: 3 G:6 SE	WS: 2 G:5 E	WS: 5 G:5 NE	WS: 8 G:9 NE	WS: 9 G:9 NE	WS: 9 G:9 NE	WS: 8 G:9 E	WS: 5 G:8 ESE	WS: 5 G:10 SE	WS: 6 G:11 SE	WS: 10 G:12 SE	WS: 12 G:14 SE	WS: 13 G:15 SE	WS: 12 G:14 SE	WS: 10 G:13 SE	WS: 9 G:12 SSE	WS: 8 G:12 SSE	WS: 8 G:11 SSE	WS: 7 G:10 SSE	WS: 7 G:10 SSE	WS: 6 G:8 SSE	WS: 5 G:7 S	WS: 4 G:6 S	WS: 3 G:5 SSW	WS: 3 G:5 W	WS: 3 G:4 NNW	WS: 4 G:4 N	WS: 5 G:5 N	WS: 6 G:6 NNE	WS: 6 G:7 NNE	WS: 6 G:7 NE	WS: 6 G:7 ENE	WS: 5 G:7 ENE	WS: 5 G:8 ESE	WS: 7 G:9 SE
Houston Pilots E - 51/52	WS: 5 G:9 SSE	WS: 3 G:6 SE	WS: 3 G:6 ESE	WS: 5 G:6 ENE	WS: 8 G:8 NE	WS: 9 G:9 NE	WS: 9 G:10 NE	WS: 8 G:9 SSE	WS: 3 G:8 SE	WS: 4 G:10 SE	WS: 8 G:11 SE	WS: 10 G:12 SE	WS: 12 G:13 SE	WS: 12 G:14 SE	WS: 12 G:13 SE	WS: 10 G:13 SE	WS: 9 G:12 SE	WS: 9 G:12 SSE	WS: 8 G:11 SSE	WS: 8 G:11 SSE	WS: 7 G:10 SSE	WS: 6 G:9 SSE	WS: 5 G:8 S	WS: 4 G:7 S	WS: 3 G:5 SSW	WS: 3 G:5 WSW	WS: 3 G:4 NNW	WS: 4 G:4 NNW	WS: 5 G:5 N	WS: 6 G:7 NNE	WS: 7 G:8 NNE	WS: 6 G:8 NE	WS: 6 G:7 NE	WS: 5 G:7 NE	WS: 5 G:8 ESE	WS: 7 G:9 SE
Houston Pilots D - 37/38	WS: 5 G:8 SE	WS: 4 G:7 ESE	WS: 3 G:7 ESE	WS: 5 G:5 ENE	WS: 8 G:8 NE	WS: 9 G:9 NE	WS: 9 G:11 ENE	WS: 8 G:8 SW	WS: 2 G:8 ESE	WS: 6 G:10 ESE	WS: 10 G:12 ESE	WS: 11 G:12 ESE	WS: 12 G:13 SE	WS: 12 G:14 SE	WS: 11 G:12 SE	WS: 10 G:12 SE	WS: 9 G:12 SE	WS: 9 G:12 SE	WS: 8 G:11 SSE	WS: 8 G:11 SSE	WS: 7 G:10 SSE	WS: 6 G:9 SSE	WS: 6 G:8 S	WS: 5 G:7 S	WS: 4 G:6 S	WS: 3 G:5 WSW	WS: 3 G:4 NNW	WS: 4 G:4 WSW	WS: 5 G:6 NNE	WS: 6 G:7 NNE	WS: 7 G:8 NNE	WS: 7 G:8 NNE	WS: 6 G:7 NE	WS: 6 G:7 NE	WS: 5 G:7 E	WS: 7 G:8 SE
Houston Pilots C - 25/26	WS: 5 G:9 SE	WS: 4 G:8 ESE	WS: 4 G:7 ESE	WS: 4 G:5 E	WS: 6 G:7 NE	WS: 8 G:10 NE	WS: 9 G:11 E	WS: 6 G:7 W	WS: 4 G:8 E	WS: 9 G:11 ESE	WS: 11 G:12 ESE	WS: 11 G:12 ESE	WS: 12 G:13 ESE	WS: 11 G:13 SE	WS: 10 G:12 SE	WS: 9 G:12 SE	WS: 9 G:12 SE	WS: 9 G:12 SE	WS: 8 G:11 SE	WS: 8 G:11 SSE	WS: 7 G:10 SSE	WS: 6 G:9 SSE	WS: 6 G:8 SSE	WS: 5 G:7 S	WS: 4 G:6 S	WS: 3 G:5 SSW	WS: 3 G:4 NW	WS: 4 G:4 E	WS: 5 G:5 NNE	WS: 6 G:7 NNE	WS: 7 G:9 NNE	WS: 7 G:8 NE	WS: 7 G:8 NE	WS: 6 G:7 ENE	WS: 6 G:7 E	WS: 7 G:8 ESE
Houston Pilots B - 11/12	WS: 6 G:10 SE	WS: 5 G:8 SE	WS: 4 G:7 SE	WS: 4 G:6 E	WS: 6 G:6 ENE	WS: 9 G:10 ENE	WS: 10 G:11 E	WS: 4 G:6 SSE	WS: 7 G:10 E	WS: 9 G:11 E	WS: 11 G:12 ESE	WS: 12 G:13 ESE	WS: 12 G:13 ESE	WS: 12 G:13 SE	WS: 11 G:13 SE	WS: 10 G:12 SE	WS: 9 G:12 SE	WS: 9 G:12 SE	WS: 9 G:11 SE	WS: 8 G:11 SSE	WS: 8 G:10 SSE	WS: 7 G:9 SSE	WS: 6 G:8 SSE	WS: 5 G:7 SSE	WS: 4 G:6 S	WS: 3 G:5 S	WS: 3 G:4 W	WS: 4 G:4 NNE	WS: 5 G:6 NNE	WS: 6 G:7 NNE	WS: 8 G:9 NE	WS: 7 G:8 NE	WS: 7 G:8 NE	WS: 6 G:7 ENE	WS: 6 G:8 ESE	WS: 7 G:8 ESE
Houston Pilots A - 1 & 2 Bravo	WS: 8 G:10 SE	WS: 6 G:9 SE	WS: 5 G:8 SE	WS: 4 G:6 ESE	WS: 5 G:5 ENE	WS: 14 G:14 ESE	WS: 8 G:8 E	WS: 6 G:7 E	WS: 9 G:11 E	WS: 9 G:12 E	WS: 12 G:13 E	WS: 12 G:13 ESE	WS: 11 G:13 ESE	WS: 12 G:14 ESE	WS: 12 G:13 SE	WS: 10 G:12 SE	WS: 10 G:12 SE	WS: 10 G:12 SE	WS: 10 G:12 SE	WS: 9 G:11 SSE	WS: 8 G:10 SSE	WS: 7 G:9 SSE	WS: 7 G:8 SSE	WS: 6 G:7 SSE	WS: 4 G:6 S	WS: 4 G:5 S	WS: 3 G:4 SSW	WS: 4 G:4 NNE	WS: 5 G:6 NNE	WS: 7 G:8 NNE	WS: 8 G:9 NNE	WS: 8 G:8 NE	WS: 7 G:8 NE	WS: 7 G:7 ENE	WS: 7 G:8 ESE	WS: 7 G:8 ESE

See slides below for official thoughts on winds.

Houston Pilots: Mon. 9/19/2022





Forecast Discussion

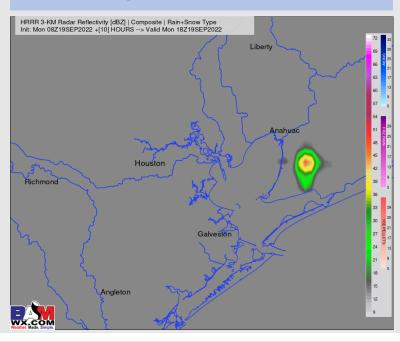
Precip: Isolated chances (20-30%) for showers/storms through 5-6PM today. Coverage will be rather spotty and any rain is certainly not "guaranteed". A locally moderate downpour would be possible under any cell, however severe weather is not anticipated.

Wind: Sustained winds will be 5-10 MPH out of the E/NE this AM for the boarding station. After ~5 PM, winds pick up to 8-13 MPH out of the SE and continue for the rest of the day. Gusts to 15 MPH possible mainly for stations South of Morgan's Point.

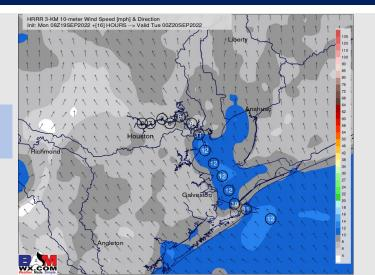
Temps: High temps in the mid 80s F near the boarding station and in the low 90s F at all other stations.

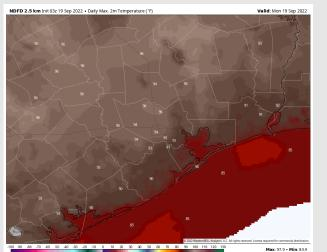
Visibility: No fog concerns this AM for our stations.

Precip Forecast: 2 PM CT



Wind Speed 7 PM CT





High Temps Today

Houston Pilots: Tue. 9/20/2022





Forecast Discussion

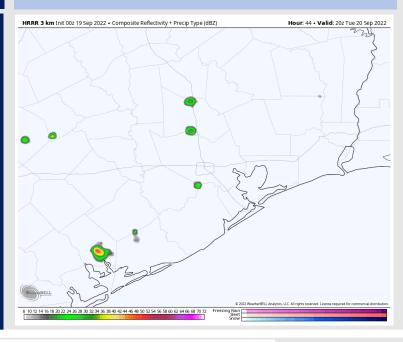
Precip: Anticipating mostly dry conditions for all stations throughout the day Tuesday outside of a 10% chance for a very isolated shower/storm between 1-5 PM near the boarding station.

Wind: Winds variable throughout the morning Tuesday at 3-8 MPH. Winds then turn out of the SE at 5-10 MPH after ~4 PM. An occasional gust to 15 MPH possible at the boarding station.

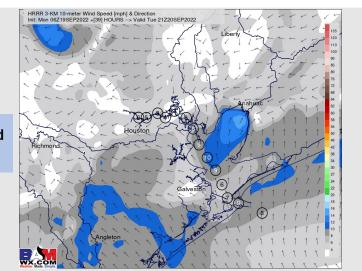
Temps: High temps in the mid 80s F near the boarding station and in the low 90s for all other stations.

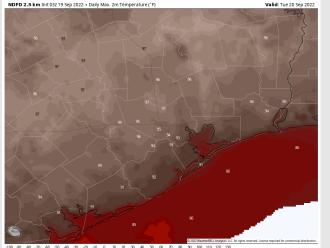
Visibility: Low end risk of patchy fog development Tuesday AM, however right now this is favored not to impact our stations and stay north. Will monitor trends into the PM.

Precip Forecast: 11 AM CT



Wind Speed 4 PM CT





High Temps Tuesday

Houston Pilots: Wed. 9/21/2022





Forecast Discussion

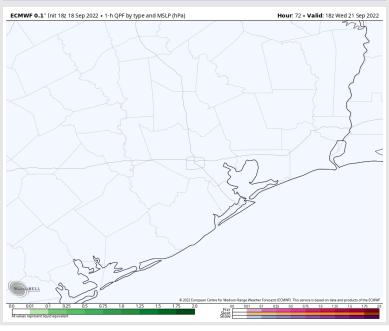
Precip: Anticipating dry conditions Wednesday.

Wind: Variable winds throughout the entire day Wednesday at 5-10 MPH.

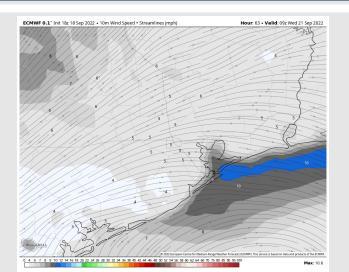
Temps: High temps Wednesday in the mid 80s F near the boarding station and in the mid 90s F at all other stations.

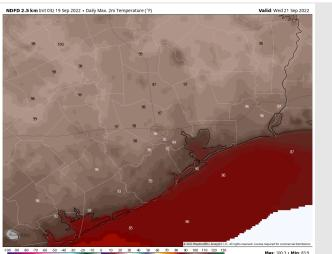
Visibility: Not anticipating fog concerns at this time.

Precip Forecast: 1 PM CT



Wind Speed 4 AM CT



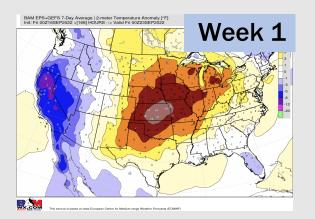


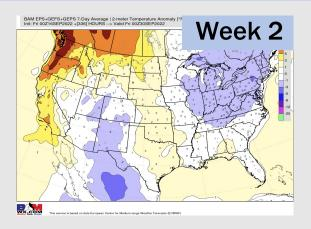
High Temps Wednesday

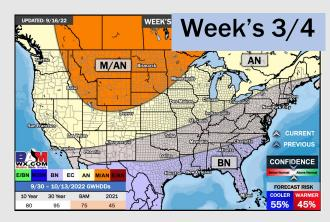
Houston Pilots: 9/19/22

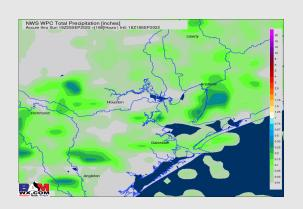


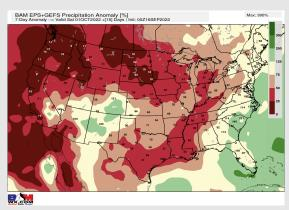


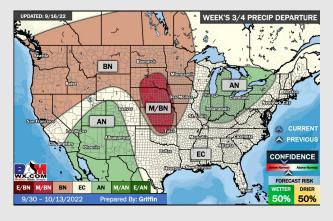












- > Temperatures expected to be above normal for the next week. Early part of this week has isolated chances before we work into a drier pattern to end the week.
- > Week 2 likely features above normal temperatures and below normal precipitation.
- > The weeks 3/4 timeframe into mid October looks to feature below normal temperatures and near normal risks for precip.