Houston Pilots Forecast Package Houston Pilots

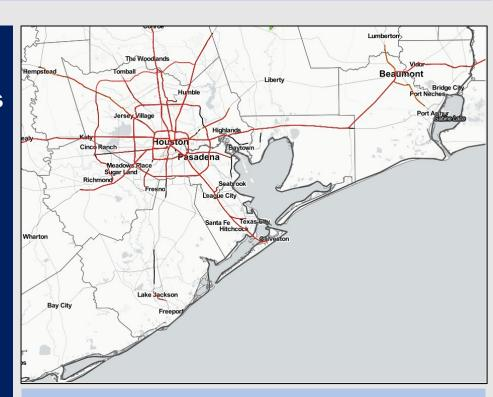
Updated: 4:30 AM CT

Thursday, September 8, 2022

Forecaster: Vince Bryan

Weather Headlines

- Active pattern is slowly winding down as daily chances the next several days will remain a bit more isolated and be mainly confined to the PM hours.
- No tropical activity is favored in the Gulf over the next 7-10 days with Danielle and Earl remaining in the Atlantic.
- Winds to remain generally calmer with any elevated winds/gusts likely coming from pockets of stronger precipitation.



Radar/ NWS Alerts: 4:30 AM CT



As always, please do not hesitate to reach out to us with any forecast questions via the chat option on the Weather Porthole or our on-call number, (317)-560-8122 press 1 for forecast questions.

Houston Pilots Extended Range Tropical Report

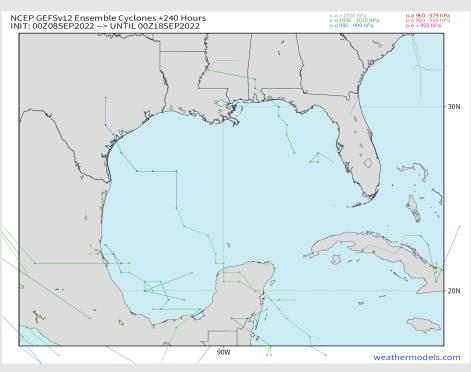




European Data Tracks Next 10 Days



American Data Tracks Next 10 Days



No tropical threats over the next 7 days in the Gulf Of Mexico. Any tropical activity will stay confined to the Atlantic.



Houston Pilots Visibility Report







Time	09-08- 2022 Thu 3am			09-08- 2022 Thu 6am	09-08- 2022 Thu 7am	09-08- 2022 Thu 8am	09-08- 2022 Thu 9am	09-08- 2022 Thu 10am	09-08- 2022 Thu 11am	09-08- 2022 Thu 12pm			09-08- 2022 Thu 3pm								09-08- 2022 Thu 11pm	09-09- 2022 Fri 12am	09-09- 2022 Fri 1am	09-09- 2022 Fri 2am	09-09- 2022 Fri 3am	09-09- 2022 Fri 4am	09-09- 2022 Fri 5am	09-09- 2022 Fri 6am	09-09- 2022 Fri 7am	09-09- 2022 Fri 8am	09-09- 2022 Fri 9am	09-09- 2022 Fri 10am	09-09- 2022 Fri 11am	09-09- 2022 Fri 12pm	09-09- 2022 Fri 1pm	09-09- 2022 Fri 2pm
Houston Pilots N - 610 Bridge	10.000	10.000	10.000	10.000	10.000	9.038	10.000	10.000	10.000	10.000	10.000	10.000	10.000	10.000	10.000	10.000	10.000	10.000	10.000	10.000	10.000	10.000	10.000	10.000	10.000	10.000	10.000	10.000	10.000	10.000	10.000	10.000	10.000	10.000	10.000	10.000
Houston Pilots M - Kinder 1	10.000	10.000	10.000	10.000	10.000	9.038	10.000	10.000	10.000	10.000	10.000	10.000	10.000	10.000	10.000	10.000	10.000	10.000	10.000	10.000	10.000	10.000	10.000	10.000	10.000	10.000	10.000	10.000	10.000	10.000	10.000	10.000	10.000	10.000	10.000	10.000
Houston Pilots L - Greens Bayou	10.000	10.000	10.000	10.000	10.000	9.038	10.000	10.000	10.000	10.000	10.000	10.000	10.000	10.000	10.000	10.000	10.000	10.000	10.000	10.000	10.000	10.000	10.000	10.000	10.000	10.000	10.000	10.000	10.000	10.000	10.000	10.000	10.000	10.000	10.000	10.000
Houston Pilots K - Shell Crude	10.000	10.000	10.000	10.000	10.000	9.038	10.000	10.000	10.000	10.000	10.000	10.000	10.000	10.000	10.000	10.000	10.000	10.000	10.000	10.000	10.000	10.000	10.000	10.000	10.000	10.000	10.000	10.000	10.000	10.000	10.000	10.000	10.000	10.000	10.000	10.000
Houston Pilots J - Lynchburg Ferries	10.000	10.000	10.000	10.000	10.000	9.038	10.000	10.000	10.000	10.000	10.000	10.000	10.000	10.000	10.000	10.000	10.000	10.000	10.000	10.000	10.000	10.000	10.000	10.000	10.000	10.000	10.000	10.000	10.000	10.000	10.000	10.000	10.000	10.000	10.000	10.000
Houston Pilots I - Exxon 3	10.000	10.000	10.000	10.000	10.000	9.038	10.000	10.000	10.000	10.000	10.000	10.000	10.000	10.000	10.000	10.000	10.000	10.000	10.000	10.000	10.000	10.000	10.000	10.000	10.000	10.000	10.000	10.000	10.000	9.343	10.000	10.000	10.000	10.000	10.000	10.000
Houston Pilots H - Morgans Point		10.000	10.000	10.000	10.000	8.479	10.000	10.000	10.000	10.000	10.000	10.000	10.000	10.000	10.000	10.000	10.000	10.000	10.000	10.000	10.000	10.000	10.000	10.000	10.000	10.000	10.000	10.000	10.000	8.988	10.000	10.000	10.000	10.000	10.000	10.000
Houston Pilots G - 75/76	10.000	10.000	10.000	10.000	10.000	9.038	10.000	10.000	10.000	10.000	10.000	10.000	10.000	10.000	10.000	10.000	10.000	10.000	10.000	10.000	10.000	10.000	10.000	10.000	10.000	10.000	10.000	10.000	10.000	10.000	10.000	10.000	10.000	10.000	10.000	10.000
Houston Pilots F - 63/64	10.000	10.000	10.000	10.000	10.000	9.038	10.000	10.000	10.000	10.000	10.000	10.000	10.000	10.000	10.000	10.000	10.000	10.000	10.000	10.000	10.000	10.000	10.000	10.000	10.000	10.000	10.000	10.000	10.000	10.000	10.000	10.000	10.000	10.000	10.000	10.000
Houston Pilots E - 51/52	10.000	10.000	10.000	10.000	10.000	9.038	10.000	10.000	10.000	10.000	10.000	10.000	10.000	10.000	10.000	10.000	10.000	10.000	10.000	10.000	10.000	10.000	10.000	10.000	10.000	10.000	10.000	10.000	10.000	10.000	10.000	10.000	10.000	10.000	10.000	10.000
Houston Pilots D - 37/38	10.000	10.000	10.000	10.000	10.000	10.000	10.000	10.000	10.000	10.000	10.000	10.000	10.000	10.000	10.000	10.000	10.000	10.000	10.000	10.000	10.000	10.000	10.000	10.000	10.000	10.000	10.000	10.000	10.000	10.000	10.000	10.000	10.000	10.000	10.000	10.000
Houston Pilots C - 25/26	10.000	10.000	10.000	10.000	10.000	10.000	10.000	10.000	10.000	10.000	10.000	10.000	10.000	10.000	10.000	10.000	10.000	10.000	10.000	10.000	10.000	10.000	10.000	10.000	10.000	10.000	10.000	10.000	10.000	10.000	10.000	10.000	10.000	10.000	10.000	10.000
Houston Pilots B - 11/12	10.000	10.000	10.000	10.000	10.000	10.000	10.000	10.000	10.000	10.000	10.000	10.000	10.000	10.000	10.000	10.000	10.000	10.000	10.000	10.000	10.000	10.000	10.000	10.000	10.000	10.000	10.000	10.000	10.000	10.000	10.000	10.000	10.000	10.000	10.000	10.000
Houston Pilots A - 1 & 2 Bravo	10.000	10.000	10.000	10.000	10.000	10.000	10.000	10.000	10.000	10.000	10.000	10.000	10.000	10.000	10.000	10.000	10.000	10.000	10.000	10.000	10.000	10.000	10.000	10.000	10.000	10.000	10.000	10.000	10.000	10.000	10.000	10.000	10.000	10.000	10.000	10.000
																																		_		-

Houston Pilots Wind Report







Sustained wind 13 MPH

Gusts 18 MPH

Wind from the N

WS: 13

G:18

N

Time							2022 Thu	2022 Thu	09-08- 2022 Thu 11am																										09-09- 2022 Fri 1pm	
Houston Pilots N - 610 Bridge	WS: 2 G:4 NW	WS: 2 G:6 NNW	WS: 2 G:7 N	WS: 2 G:7 NE	WS: 2 G:7 NNE	WS: 3 G:8 SSE	WS: 4 G:10 N	WS: 5 G:8 SE	WS: 5 G:6 SSE	WS: 5 G:8 SSE	WS: 6 G:11 SE	WS: 7 G:11 ENE	WS: 8 G:11 ENE	WS: 9 G:11 NNE	WS: 9 G:12 NE	WS: 6 G:10 NE	WS: 6 G:9 E	WS: 4 G:7 ESE	WS: 4 G:6 SE	WS: 3 G:4 SSE	WS: 2 G:3 S	WS: 2 G:3 S	WS: 2 G:2 ENE	WS: 2 G:2 ENE	WS: 1 G:1 NE	WS: 1 G:1 NE	WS: 2 G:2 NE	WS: 2 G:2 NNE	WS: 3 G:3 NNE	WS: 3 G:3 NNE	WS: 4 G:5 NE	WS: 4 G:5 NE	WS: 5 G:6 NE	WS: 5 G:8 NNE	WS: 7 G:9 NNE	WS: 7 G:11 NE
Houston Pilots M - Kinder 1	WS: 2 G:4 NW	WS: 2 G:6 NNW	WS: 2 G:7 N	WS: 2 G:7 NNE	WS: 2 G:7 NNE	WS: 3 G:9 WSW	WS: 4 G:10 NNW	WS: 5 G:8 NE	WS: 5 G:6 ENE	WS: 5 G:8 ENE	WS: 6 G:11 ENE	WS: 7 G:12 NNE	WS: 8 G:11 NNE	WS: 9 G:12 NNE	WS: 9 G:12 NE	WS: 6 G:10 NE	WS: 6 G:9 E	WS: 4 G:6 ESE	WS: 4 G:5 SE	WS: 3 G:4 SSE	WS: 2 G:3 S	WS: 2 G:3 SSE	WS: 2 G:2 NE	WS: 2 G:2 NE	WS: 1 G:1 NE	WS: 1 G:1 NNE	WS: 2 G:2 NE	WS: 2 G:2 NNE	WS: 3 G:3 NNE	WS: 3 G:4 NNE	WS: 4 G:5 NE	WS: 4 G:5 NE	WS: 5 G:6 NE	WS: 5 G:8 NNE	WS: 7 G:9 NNE	WS: 7 G:10 ESE
Houston Pilots L - Greens Bayou	WS: 2 G:5 NW	WS: 2 G:6 NNW	WS: 2 G:7 N	WS: 2 G:7 N	WS: 2 G:7 NNE	WS: 3 G:10 NW	WS: 4 G:11 SW	WS: 5 G:8 NNE	WS: 5 G:6 NNE	WS: 5 G:8 NNE	WS: 7 G:11 NNE	WS: 7 G:12 NNE	WS: 9 G:12 NNE	WS: 9 G:12 NNE	WS: 9 G:12 NE	WS: 6 G:9 NE	WS: 6 G:9 E	WS: 4 G:6 ESE	WS: 4 G:5 SE	WS: 3 G:4 SSE	WS: 2 G:3 SSE	WS: 2 G:3 E	WS: 2 G:2 NE	WS: 2 G:2 NE	WS: 1 G:1 NE	WS: 1 G:1 NNE	WS: 2 G:2 NE	WS: 2 G:2 NNE	WS: 3 G:3 NNE	WS: 3 G:4 NNE	WS: 4 G:5 NE	WS: 4 G:5 NE	WS: 5 G:7 NE	WS: 6 G:8 NNE	WS: 7 G:9 NE	WS: 7 G:10 SSE
Houston Pilots K - Shell Crude	WS: 3 G:5 NW	WS: 2 G:6 NNW	WS: 2 G:7 N	WS: 2 G:7 ENE	WS: 3 G:7 NNE	WS: 3 G:10 N	WS: 4 G:11 SSE	WS: 5 G:8 NNE	WS: 5 G:6 NNE	WS: 5 G:8 NNE	WS: 7 G:11 NNE	WS: 7 G:12 NNE	WS: 9 G:12 NNE	WS: 9 G:12 NNE	WS: 9 G:12 NE	WS: 6 G:9 ENE	WS: 6 G:8 ESE	WS: 4 G:6 SE	WS: 4 G:5 SE	WS: 3 G:4 SSE	WS: 2 G:3 SE	WS: 2 G:3 ESE	WS: 2 G:2 ENE	WS: 2 G:2 NE	WS: 2 G:2 NE	WS: 1 G:2 NNE	WS: 2 G:2 NNE	WS: 3 G:3 NNE	WS: 3 G:3 NNE	WS: 3 G:4 NNE	WS: 4 G:5 NE	WS: 5 G:5 NE	WS: 5 G:7 NE	WS: 6 G:9 NNE	WS: 7 G:9 NE	WS: 7 G:10 SE
Houston Pilots J - Lynchburg Ferries	WS: 2 G:5 NNW	WS: 2 G:6 NNW	WS: 2 G:7 N	WS: 2 G:8 ENE	WS: 2 G:8 NNE	WS: 3 G:10 N	WS: 4 G:11 NNE	WS: 5 G:9 NNE	WS: 5 G:6 NNE	WS: 5 G:7 NNE	WS: 6 G:10 NNE	WS: 7 G:12 N	WS: 8 G:11 NNE	WS: 8 G:11 NNE	WS: 9 G:11 NNE	WS: 6 G:8 ENE	WS: 6 G:8 ESE	WS: 4 G:6 SE	WS: 4 G:5 SE	WS: 3 G:4 SE	WS: 3 G:3 SE	WS: 3 G:3 ENE	WS: 2 G:3 NE	WS: 3 G:3 NE	WS: 2 G:2 NE	WS: 2 G:2 NNE	WS: 3 G:3 NNE	WS: 3 G:3 NNE	WS: 3 G:4 NNE	WS: 4 G:4 NNE	WS: 4 G:6 NE	WS: 5 G:5 NE	WS: 5 G:7 NE	WS: 6 G:8 NNE	WS: 7 G:9 NE	WS: 7 G:9 NE
Houston Pilots I - Exxon 3	WS: 2 G:5 NW	WS: 2 G:6 NNW	WS: 3 G:7 NNW	WS: 3 G:8 SSW	WS: 3 G:9 N	WS: 4 G:10 NW	WS: 4 G:11 NNE	WS: 5 G:9 NNE	WS: 5 G:6 NNE	WS: 5 G:7 N	WS: 6 G:8 NNE	WS: 6 G:10 NNE	WS: 8 G:10 N	WS: 8 G:10 NNE	WS: 8 G:11 NNE	WS: 6 G:8 E	WS: 5 G:7 SE	WS: 4 G:6 SE	WS: 4 G:5 SE	WS: 3 G:4 SE	WS: 3 G:4 SE	WS: 3 G:4 E	WS: 2 G:3 NE	WS: 3 G:3 NE	WS: 2 G:3 NE	WS: 3 G:3 NE	WS: 3 G:3 NNE	WS: 3 G:3 N	WS: 4 G:4 NNE	WS: 4 G:5 NNE	WS: 5 G:6 NNE	WS: 5 G:6 NE	WS: 5 G:7 NE	WS: 6 G:8 NE	WS: 7 G:9 NE	WS: 6 G:9 NE
Houston Pilots H - Morgans Point	WS: 3 G:6 NW	WS: 3 G:6 NNW	WS: 4 G:7 NNW	WS: 4 G:9 WSW	WS: 5 G:9 NNE	WS: 5 G:10 SW	WS: 5 G:11 ESE	WS: 5 G:9 NNE	WS: 4 G:7 NE	WS: 4 G:6 NE	WS: 5 G:8 ENE	WS: 5 G:9 ENE	WS: 6 G:9 E	WS: 6 G:9 NE	WS: 7 G:10 ENE	WS: 6 G:8 ESE	WS: 5 G:7 SE	WS: 5 G:6 SE	WS: 4 G:5 SE	WS: 3 G:5 SE	WS: 3 G:4 SE	WS: 3 G:4 SE	WS: 3 G:4 E	WS: 3 G:4 NE	WS: 3 G:4 NNE	WS: 3 G:4 NNE	WS: 4 G:4 NNE	WS: 4 G:4 N	WS: 4 G:5 NNE	WS: 5 G:6 NNE	WS: 5 G:6 NNE	WS: 6 G:6 NE	WS: 5 G:7 NE	WS: 6 G:8 NE	WS: 6 G:8 ENE	WS: 6 G:8 E
Houston Pilots G - 75/76	WS: 5 G:7 WNW	WS: 5 G:7 NNW	WS: 5 G:7 NNW	WS: 6 G:8 WSW	WS: 8 G:10 N	WS: 8 G:10 ESE	WS: 7 G:10 SSE	WS: 6 G:10 NNE	WS: 4 G:8 NE	WS: 3 G:7 ENE	WS: 4 G:8 ESE	WS: 4 G:8 SE	WS: 4 G:9 SSE	WS: 4 G:9 ESE	WS: 10 G:11 ESE	WS: 6 G:8 SE	WS: 5 G:7 SE	WS: 5 G:6 SE	WS: 5 G:6 SE	WS: 4 G:5 SSE	WS: 4 G:5 SSE	WS: 4 G:5 SE	WS: 4 G:5 E	WS: 4 G:5 NE	WS: 4 G:5 NNE	WS: 4 G:5 NNE	WS: 5 G:5 NE	WS: 5 G:6 NNE	WS: 6 G:6 NNE	WS: 6 G:7 NNE	WS: 6 G:7 NNE	WS: 6 G:7 NE	WS: 6 G:7 NE	WS: 6 G:7 ENE	WS: 6 G:7 E	WS: 5 G:7 ESE
Houston Pilots F - 63/64	WS: 6 G:6 WNW	WS: 6 G:7 NW	WS: 6 G:6 NNW	WS: 7 G:7 NNW	WS: 9 G:9 N	WS: 9 G:10 N	WS: 8 G:9 NE	WS: 7 G:10 NNE	WS: 5 G:9 NNE	WS: 3 G:8 NE	WS: 3 G:8 ENE	WS: 2 G:8 S	WS: 3 G:9 SSE	WS: 4 G:9 SE	WS: 11 G:12 SE	WS: 6 G:8 SE	WS: 6 G:8 SE	WS: 6 G:7 SE	WS: 4 G:6 SE	WS: 4 G:5 SSE	WS: 4 G:5 S	WS: 4 G:5 ESE	WS: 5 G:5 ENE	WS: 5 G:5 NNE	WS: 5 G:5 NNE	WS: 5 G:6 NE	WS: 5 G:6 NNE	WS: 6 G:6 NNE	WS: 6 G:7 NNE	WS: 7 G:8 NNE	WS: 7 G:8 NNE	WS: 7 G:8 NE	WS: 6 G:7 NE	WS: 6 G:7 NE	WS: 5 G:7 ENE	WS: 5 G:7 E
Houston Pilots E - 51/52	WS: 4 G:5 W	WS: 6 G:7 NW	WS: 6 G:6 NNW	WS: 6 G:7 NNW	WS: 8 G:9 NE	WS: 9 G:10 NNE	WS: 8 G:9 N	WS: 8 G:10 N	WS: 6 G:9 NNE	WS: 5 G:9 S	WS: 4 G:9 S	WS: 1 G:8 SSW	WS: 2 G:9 S	WS: 5 G:10 SE	WS: 9 G:10 SE	WS: 6 G:8 SE	WS: 6 G:8 SE	WS: 5 G:7 SE	WS: 4 G:6 SE	WS: 4 G:5 SSE	WS: 4 G:5 SSE	WS: 4 G:5 E	WS: 5 G:6 ENE	WS: 5 G:6 NE	WS: 5 G:6 NNE	WS: 5 G:6 NE	WS: 6 G:6 NNE	WS: 6 G:7 NNE	WS: 7 G:7 NNE	WS: 7 G:8 NNE	WS: 7 G:8 NNE	WS: 7 G:8 NNE	WS: 7 G:7 NE	WS: 6 G:8 NE	WS: 5 G:7 NE	WS: 5 G:6 E
Houston Pilots D - 37/38	WS: 4 G:5 WNW	WS: 6 G:7 NW	WS: 6 G:7 NNW	WS: 6 G:7 NNW	WS: 8 G:8 SE	WS: 9 G:10 NNE	WS: 8 G:10 NNE	WS: 8 G:10 N	WS: 6 G:9 NNE	WS: 5 G:8 WSW	WS: 4 G:9 WSW	WS: 2 G:7 SSW	WS: 2 G:8 SSE	WS: 6 G:10 SE	WS: 9 G:9 ESE	WS: 6 G:8 SE	WS: 6 G:8 ESE	WS: 5 G:7 SE	WS: 4 G:6 SE	WS: 4 G:5 SE	WS: 4 G:5 SE	WS: 4 G:5 ENE	WS: 5 G:6 NE	WS: 5 G:6 NE	WS: 5 G:6 NNE	WS: 5 G:6 NNE	WS: 6 G:6 NNE	WS: 6 G:7 NNE	WS: 7 G:8 NNE	WS: 7 G:8 NNE	WS: 8 G:8 NNE	WS: 8 G:8 NNE	WS: 7 G:8 NNE	WS: 6 G:8 NNE	WS: 6 G:7 NE	WS: 5 G:6 E
Houston Pilots C - 25/26	WS: 4 G:5 NW	WS: 6 G:7 NW	WS: 6 G:7 NW	WS: 6 G:7 WNW	WS: 7 G:8 SE	WS: 8 G:9 NNE	WS: 8 G:10 NNE	WS: 8 G:11 NNE	WS: 6 G:9 N	WS: 5 G:8 SSW	WS: 4 G:8 SSW	WS: 2 G:6 S	WS: 2 G:6 SE	WS: 5 G:8 ESE	WS: 8 G:9 ESE	WS: 5 G:8 ESE	WS: 5 G:7 ESE	WS: 4 G:6 ESE	WS: 3 G:5 ESE	WS: 3 G:4 ESE	WS: 4 G:5 ESE	WS: 4 G:5 NE	WS: 5 G:5 NE	WS: 5 G:5 NE	WS: 5 G:6 NNE	WS: 6 G:6 NNE	WS: 6 G:6 NNE	WS: 6 G:7 NNE	WS: 7 G:7 NNE	WS: 7 G:8 NNE	WS: 8 G:8 NNE	WS: 8 G:8 NNE	WS: 7 G:8 NNE	WS: 7 G:8 NNE	WS: 6 G:7 NE	WS: 6 G:7 ENE
Houston Pilots B - 11/12	WS: 4 G:5 WNW	WS: 5 G:7 NW	WS: 6 G:7 W	WS: 6 G:7 SSE	WS: 7 G:8 NE	WS: 8 G:9 NNE	WS: 8 G:10 NNE	WS: 7 G:11 NNE	WS: 6 G:9 NNE	WS: 5 G:8 SE	WS: 4 G:8 SE	WS: 3 G:6 SSE	WS: 4 G:5 SE	WS: 6 G:7 ESE	WS: 7 G:8 ESE	WS: 5 G:8 ESE	WS: 5 G:7 ESE	WS: 4 G:6 ESE	WS: 3 G:5 ESE	WS: 3 G:5 E	WS: 4 G:5 ENE	WS: 5 G:5 NE	WS: 5 G:6 NE	WS: 5 G:6 NE	WS: 5 G:6 NNE	WS: 6 G:6 NNE	WS: 6 G:7 NNE	WS: 7 G:7 NNE	WS: 7 G:8 NNE	WS: 7 G:8 NNE	WS: 8 G:9 NNE	WS: 8 G:9 NNE	WS: 7 G:8 NE	WS: 7 G:8 NE	WS: 6 G:7 NE	WS: 6 G:6 E
Houston Pilots A - 1 & 2 Bravo	WS: 5 G:6 NNW	WS: 6 G:7 SW	WS: 6 G:7 NW	WS: 7 G:8 SE	WS: 9 G:9 NNE	WS: 10 G:10 NNE	WS: 10 G:11 NNE	WS: 9 G:12 NNE	WS: 8 G:10 NNE	WS: 6 G:9 NNE	WS: 5 G:9 ENE	WS: 4 G:7 E	WS: 5 G:5 ESE	WS: 5 G:5 ESE	WS: 7 G:7 SE	WS: 5 G:7 E	WS: 5 G:7 ENE	WS: 5 G:7 E	WS: 4 G:6 E	WS: 5 G:5 ENE	WS: 5 G:6 NE	WS: 6 G:6 NE	WS: 6 G:7 NE	WS: 6 G:7 NE	WS: 6 G:7 NNE	WS: 7 G:7 NNE	WS: 7 G:7 NNE	WS: 8 G:8 NNE	WS: 8 G:8 NNE	WS: 8 G:9 NNE	WS: 9 G:9 NNE	WS: 9 G:9 NNE	WS: 8 G:9 NE	WS: 7 G:8 NE	WS: 6 G:7 ENE	WS: 6 G:6 E

See slides below for official thoughts on winds.

Houston Pilots: Thu. 9/8/2022





Forecast Discussion

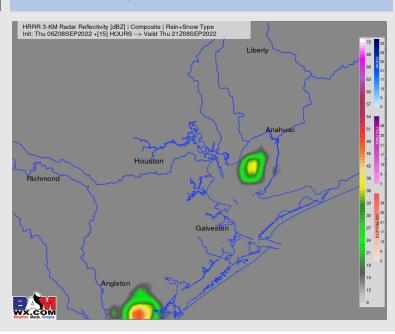
Precip: Aside from a 10% chance for precip this morning, anticipate a dry AM. After 3-4PM, chances for precip increase to 20-30% for all stations for the rest of the afternoon/ evening as a round of isolated showers and storms moves in from the North.

Wind: Sustained winds out of the N (variations to NE/NW at times) at 5-10 MPH. Eyeing late afternoon ~4 PM for winds to shift out of the SE. By 8 PM, winds turn to 3-8 MPH for the evening and overnight.

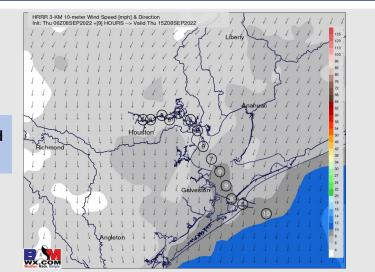
Temps: High temperatures in the mid 80s near the boarding station and near 90s F at all other stations.

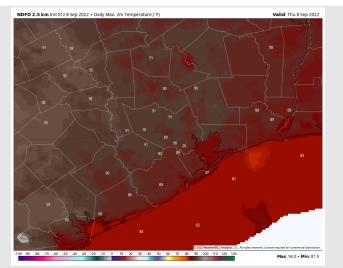
Visibility: Not anticipating any fog concerns at this time.

Precip Forecast: 5 PM CT



Wind Speed **10 AM CT**





Today

High Temps

Houston Pilots: Fri. 9/9/2022





Forecast Discussion

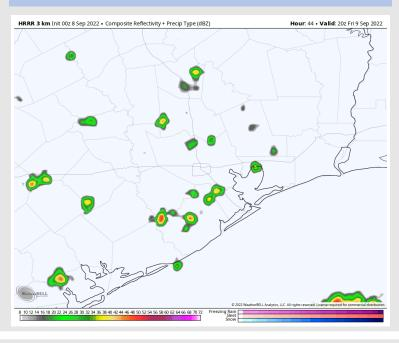
Precip: Favoring a 10-20% chance for scattered showers and thunderstorms Friday AM offshore near the boarding station until 12 PM. From 12 PM – 3PM favoring a 20% chance for an isolated shower/thunderstorm for all stations. After 3PM rain chances increase to 30% for all stations until 6PM. After 6 PM, favoring dry conditions for all stations for the rest of the evening.

Wind: Winds mostly out of the NE Friday at for all locations. Winds at 5-10 MPH near the boarding station. Winds at 3-8 MPH at all other stations. Winds shift out of the SE around 4PM and continue for the rest of the evening.

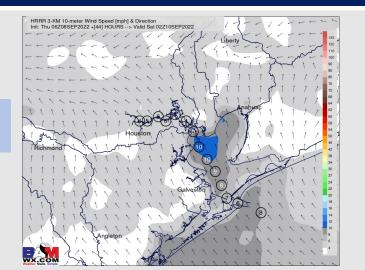
Temps: High temps Friday in the mid 80s F near the boarding station and near 90s F at all other stations

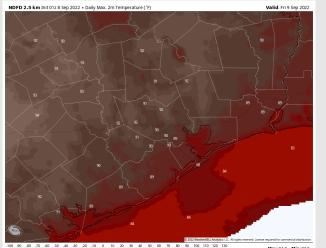
Visibility: Not anticipating fog concerns for Friday for the stations.

Precip Forecast: 4 PM CT



Wind Speed 8 PM CT





High Temps Friday

Houston Pilots: Sat. 9/10/2022





Forecast Discussion

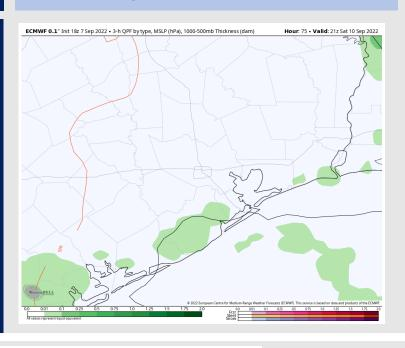
Precip: Expecting a 10-20% chance for isolated showers/storms Saturday with better coverage further into the Gulf

Wind: Variable winds of 3-8 MPH anticipated until 3PM. After 3PM winds will veer out of the SSE at 5-10 MPH. Gusts of 18 MPH possible under stronger storms.

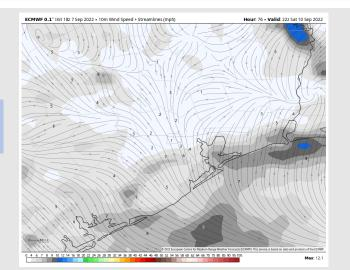
Temps: High temps Saturday in the mid 80s F near the boarding station and in the low 90s F for all other stations.

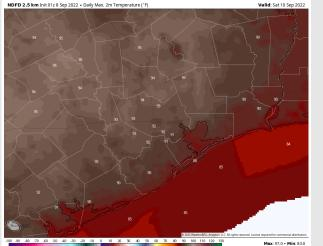
Visibility: Not anticipating any fog concerns at this time.

Precip Forecast: 4 PM CT



Wind Speed 5 PM CT



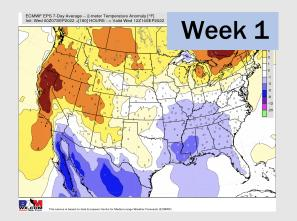


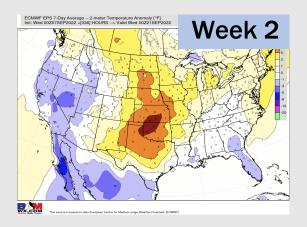
High Temps Saturday

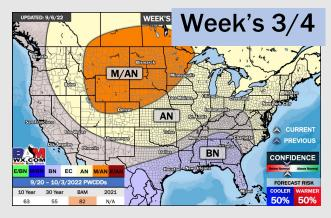
Houston Pilots: 9/8/22

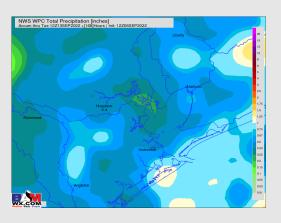


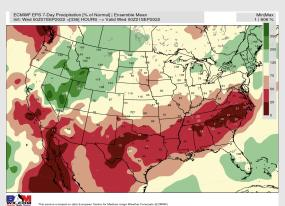


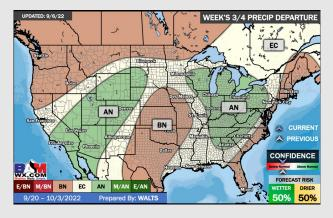












- > Temperatures expected to be below normal for the next week. Daily rainfall chances continue as precip move through the area the next couple days.
- > Week 2 likely features near normal temperatures and below normal precipitation.
- > The weeks 3/4 timeframe into mid September looks to feature below normal temperatures and above normal risks for precip.