Houston Pilots Forecast Package Houston Pilots

Updated: 1:00 PM CT Saturday, August 27, 2022

Forecaster: John Kemper

Weather Headlines

- Hit and miss shower/storm activity will continue the next several days. A stronger storm with lightning and wind gusts of 20-30 MPH will be the possible.
- More tropical details on slides below as there are some limited risks we are monitoring.
- Active pattern looks to continue into the upcoming week with daily chances of rain. In this pattern, lower confidence in exact timing and magnitude.



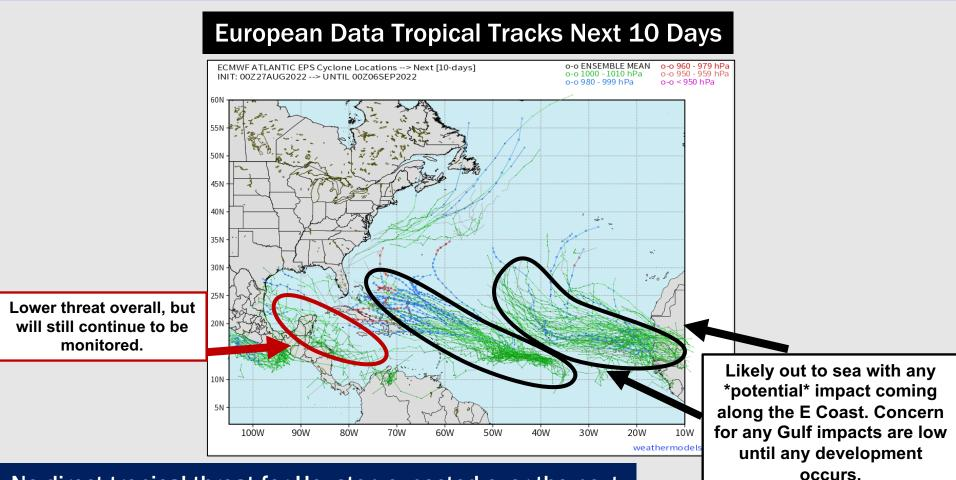
Radar/ NWS Alerts: 1:00 PM CT



As always, please do not hesitate to reach out to us with any forecast questions via the chat option on the Weather Porthole or our on-call number, (317)-560-8122 press 1 for forecast questions.

Houston Pilots Extended Range Tropical Report





No direct tropical threat for Houston expected over the next 7 days, however continuing to monitor increasing activity activity in the Atlantic. While a limited window exists in the Caribbean for development of a tropical system, favoring activity to remain south of Houston area at this time due to upper level winds.



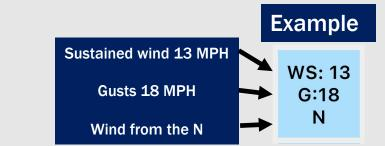
Houston Pilots Visibility Report





Time	08-27- 2022 Sat 10am	08-27- 2022 Sat 11am	08-27- 2022 Sat 12pm	08-27- 2022 Sat 1pm	08-27- 2022 Sat 2pm	08-27- 2022 Sat 3pm	08-27- 2022 Sat 4pm	08-27- 2022 Sat 5pm	08-27- 2022 Sat 6pm	08-27- 2022 Sat 7pm	08-27- 2022 Sat 8pm	08-27- 2022 Sat 9pm	08-27- 2022 Sat 10pm	08-27- 2022 Sat 11pm	08-28- 2022 Sun 12am	08-28- 2022 Sun 1am	08-28- 2022 Sun 2am	08-28- 2022 Sun 3am	08-28- 2022 Sun 4am	08-28- 2022 Sun 5am	08-28- 2022 Sun 6am	08-28- 2022 Sun 7am	08-28- 2022 Sun 8am	08-28- 2022 Sun 9am	08-28- 2022 Sun 10am	08-28- 2022 Sun 11am	08-28- 2022 Sun 12pm	08-28- 2022 Sun 1pm	08-28- 2022 Sun 2pm	08-28- 2022 Sun 3pm	08-28- 2022 Sun 4pm	08-28- 2022 Sun 5pm		08-28- 2022 Sun 7pm	08-28- 2022 Sun 8pm	08-28- 2022 Sun 9pm
Houston Pilots N - 610 Bridge	10.000	10.000	10.000	10.000	10.000	10.000	10.000	10.000	10.000	10.000	10.000	10.000	10.000	10.000	10.000	10.000	10.000	10.000	10.000	10.000	10.000	10.000	10.000	10.000	10.000	10.000	10.000	10.000	10.000	10.000	10.000	10.000	10.000	10.000	10.000	10.000
Houston Pilots M - Kinder 1	10.000	10.000	10.000	10.000	10.000	10.000	10.000	10.000	10.000	10.000	10.000	10.000	10.000	10.000	10.000	10.000	10.000	10.000	10.000	10.000	10.000	10.000	10.000	10.000	10.000	10.000	10.000	10.000	10.000	10.000	10.000	10.000	10.000	10.000	10.000	10.000
Houston Pilots L - Greens Bayou	10.000	10.000	10.000	10.000	10.000	10.000	10.000	10.000	10.000	10.000	10.000	10.000	10.000	10.000	10.000	10.000	10.000	10.000	10.000	10.000	10.000	10.000	10.000	10.000	10.000	10.000	10.000	10.000	10.000	10.000	10.000	10.000	10.000	10.000	10.000	10.000
Houston Pilots K - Shell Crude	10.000	10.000	10.000	10.000	10.000	10.000	10.000	10.000	10.000	10.000	10.000	10.000	10.000	10.000	10.000	10.000	10.000	10.000	10.000	10.000	10.000	10.000	10.000	10.000	10.000	10.000	10.000	10.000	10.000	10.000	10.000	10.000	10.000	10.000	10.000	10.000
Houston Pilots J - Lynchburg Ferries	10.000	10.000	10.000	10.000	10.000	10.000	10.000	10.000	10.000	10.000	10.000	10.000	10.000	10.000	10.000	10.000	10.000	10.000	10.000	10.000	10.000	10.000	10.000	10.000	10.000	10.000	10.000	10.000	10.000	10.000	10.000	10.000	10.000	10.000	10.000	10.000
Houston Pilots I - Exxon 3	10.000	10.000	10.000	10.000	10.000	10.000	10.000	10.000	10.000	10.000	10.000	10.000	10.000	10.000	10.000	10.000	10.000	10.000	10.000	10.000	10.000	10.000	10.000	10.000	10.000	10.000	10.000	10.000	10.000	10.000	10.000	10.000	10.000	10.000	10.000	10.000
Houston Pilots H - Morgans Point	10.000	10.000	10.000	10.000	10.000	10.000	10.000	10.000	10.000	10.000	10.000	10.000	10.000	10.000	10.000	10.000	10.000	10.000	10.000	10.000	10.000	10.000	10.000	10.000	10.000	10.000	10.000	10.000	10.000	10.000	10.000	10.000	10.000	10.000	10.000	10.000
Houston Pilots G - 75/76	10.000	10.000	10.000	10.000	10.000	10.000	10.000	10.000	10.000	10.000	10.000	10.000	10.000	10.000	10.000	10.000	10.000	10.000	10.000	10.000	10.000	10.000	10.000	10.000	10.000	10.000	10.000	10.000	10.000	10.000	10.000	10.000	10.000	10.000	10.000	10.000
Houston Pilots F - 63/64	10.000	10.000	10.000	10.000	10.000	10.000	10.000	10.000	10.000	10.000	10.000	10.000	10.000	10.000	10.000	10.000	10.000	10.000	10.000	10.000	10.000	10.000	10.000	10.000	10.000	10.000	10.000	10.000	10.000	10.000	10.000	10.000	10.000	10.000	10.000	10.000
Houston Pilots E - 51/52	10.000	10.000	10.000	10.000	10.000	10.000	10.000	10.000	10.000	10.000	10.000	10.000	10.000	10.000	10.000	10.000	10.000	10.000	10.000	10.000	10.000	10.000	10.000	10.000	10.000	10.000	10.000	10.000	10.000	10.000	10.000	10.000	10.000	10.000	10.000	10.000
Houston Pilots D - 37/38	10.000	10.000	10.000	10.000	10.000	10.000	10.000	10.000	10.000	10.000	10.000	10.000	10.000	10.000	10.000	10.000	10.000	10.000	10.000	10.000	10.000	10.000	10.000	10.000	10.000	10.000	10.000	10.000	10.000	10.000	10.000	10.000	10.000	10.000	10.000	10.000
Houston Pilots C - 25/26	10.000	10.000	10.000	10.000	10.000	10.000	10.000	10.000	10.000	10.000	10.000	10.000	10.000	10.000	10.000	10.000	10.000	10.000	10.000	10.000	10.000	10.000	10.000	10.000	10.000	10.000	10.000	10.000	10.000	10.000	10.000	10.000	10.000	10.000	10.000	10.000
Houston Pilots B - 11/12	10.000	10.000	10.000	10.000	10.000	10.000	10.000	10.000	10.000	10.000	10.000	10.000	10.000	10.000	10.000	10.000	10.000	10.000	10.000	10.000	10.000	10.000	10.000	10.000	10.000	10.000	10.000	10.000	10.000	10.000	10.000	10.000	10.000	10.000	10.000	9.502
Houston Pilots A - 1 & 2 Bravo	9.753	10.000	10.000	10.000	10.000	10.000	10.000	10.000	10.000	10.000	10.000	10.000	10.000	10.000	10.000	10.000	10.000	10.000	10.000	10.000	10.000	10.000	10.000	10.000	10.000	9.822	9.822	10.000	10.000	10.000	10.000	10.000	10.000	10.000	10.000	8.988

Houston Pilots Wind Report





Time	08-27- 2022 Sat 10am	08-27- 2022 Sat 11am		08-27- 2022 Sat 1pm	08-27- 2022 Sat 2pm	08-27- 2022 Sat 3pm	08-27- 2022 Sat 4pm	08-27- 2022 Sat 5pm	08-27- 2022 Sat 6pm	08-27- 2022 Sat 7pm	08-27- 2022 Sat 8pm	08-27- 2022 Sat 9pm	08-27- 2022 Sat 10pm	08-27- 2022 Sat 11pm	08-28- 2022 Sun 12am	08-28- 2022 Sun 1am	08-28- 2022 Sun 2am	08-28- 2022 Sun 3am	08-28- 2022 Sun 4am	08-28- 2022 Sun 5am	08-28- 2022 Sun 6am	08-28- 2022 Sun 7am	08-28- 2022 Sun 8am	08-28- 2022 Sun 9am	08-28- 2022 Sun 10am	08-28- 2022 Sun 11am	08-28- 2022 Sun 12pm	08-28- 2022 Sun 1pm	08-28- 2022 Sun 2pm	08-28- 2022 Sun 3pm	08-28- 2022 Sun 4pm		08-28- 2022 Sun 6pm	08-28- 2022 Sun 7pm	08-28- 2022 Sun 8pm	
Houston Pilots N - 610 Bridge	WS: 3 G:6 WSW	WS: 3 G:6 WSW	WS: 3 G:4 SW	WS: 15 G:22 SSE	WS: 5 G:6 SE	WS: 6 G:7 SSE	WS: 5 G:6 S	WS: 4 G:5 S	WS: 6 G:8 S	WS: 11 G:18 SSE	WS: 5 G:14 ESE	WS: 4 G:15 SSE	WS: 2 G:11 SSE	WS: 2 G:12 SE	WS: 2 G:13 S	WS: 3 G:6 S	WS: 3 G:4 SSE	WS: 2 G:3 SSE	WS: 2 G:3 SSE	WS: 2 G:3 SSE	WS: 2 G:3 SE	WS: 2 G:3 SE	WS: 3 G:5 SE	WS: 6 G:8 SSE	WS: 7 G:10 SSE	WS: 7 G:11 SSE	WS: 8 G:11 SSE	WS: 9 G:13 SE	WS: 9 G:15 SE	WS: 9 G:16 SE	WS: 10 G:15 SE	WS: 10 G:16 SE	WS: 10 G:16 SE	WS: 10 G:16 SSE	WS: 8 G:13 SSE	WS: 7 G:12 SE
Houston Pilots M - Kinder 1	WS: 3 G:6 WSW	WS: 3 G:6 WSW	WS: 3 G:4 SSW	WS: 15 G:23 S	WS: 4 G:6 SE	WS: 6 G:8 S	WS: 5 G:6 S	WS: 4 G:5 SSE	WS: 6 G:8 SSE	WS: 11 G:18 SSE	WS: 4 G:13 SE	WS: 5 G:16 SSE	WS: 2 G:12 S	WS: 2 G:12 SE	WS: 2 G:13 SSE	WS: 3 G:6 S	WS: 2 G:4 SSE	WS: 2 G:3 SSE	WS: 2 G:3 SSE	WS: 2 G:3 SSE	WS: 2 G:3 SE	WS: 2 G:3 SE	WS: 3 G:5 SE	WS: 6 G:8 SSE	WS: 7 G:10 SSE	WS: 7 G:11 SSE	WS: 8 G:11 SE	WS: 9 G:13 SE	WS: 9 G:15 SE	WS: 10 G:15 SE	WS: 10 G:15 SE	WS: 11 G:16 SE	WS: 11 G:16 SE	WS: 10 G:16 SSE	WS: 8 G:13 SSE	WS: 7 G:12 SSE
Houston Pilots L - Greens Bayou	WS: 3 G:6 WSW	WS: 3 G:5 SW	WS: 3 G:5 S	WS: 12 G:19 S	WS: 3 G:6 SSE	WS: 5 G:7 S	WS: 5 G:6 SSW	WS: 4 G:5 SSE	WS: 7 G:9 SE	WS: 9 G:17 SE	WS: 4 G:11 SSW	WS: 5 G:16 SSE	WS: 2 G:12 SW	WS: 2 G:12 SSE	WS: 2 G:11 SE	WS: 3 G:5 S	WS: 2 G:4 SSE	WS: 2 G:3 SSE	WS: 2 G:3 SSE	WS: 2 G:2 SSE	WS: 2 G:2 SE	WS: 2 G:3 SE	WS: 3 G:5 SE	WS: 6 G:8 SSE	WS: 7 G:10 SSE	WS: 7 G:11 SE	WS: 9 G:12 SE	WS: 9 G:13 SE	WS: 10 G:15 SE	WS: 10 G:15 SE	WS: 10 G:15 SE	WS: 11 G:17 SE	WS: 11 G:16 SE	WS: 10 G:16 SSE	WS: 8 G:13 SSE	WS: 7 G:12 SE
Houston Pilots K - Shell Crude	WS: 3 G:6 WSW	WS: 2 G:5 SW	WS: 5 G:7 SSE	WS: 10 G:17 SSW	WS: 3 G:6 S	WS: 5 G:7 S	WS: 5 G:6 SSW	WS: 4 G:5 SSE	WS: 7 G:10 SE	WS: 10 G:18 SSE	WS: 4 G:13 SSW	WS: 6 G:17 S	WS: 3 G:14 SSW	WS: 2 G:13 SSE	WS: 2 G:12 SE	WS: 3 G:6 S	WS: 3 G:5 S	WS: 2 G:4 SSE	WS: 2 G:4 SSE	WS: 2 G:3 SSE	WS: 2 G:2 SSE	WS: 2 G:3 SE	WS: 3 G:5 SE	WS: 6 G:8 SSE	WS: 7 G:10 SSE	WS: 8 G:11 SE	WS: 9 G:12 SE	WS: 10 G:13 SE	WS: 10 G:15 SE	WS: 10 G:15 SE	WS: 11 G:15 SE	WS: 11 G:17 SE	WS: 11 G:16 SSE	WS: 11 G:16 SSE	WS: 8 G:13 SE	WS: 7 G:12 SSE
Houston Pilots J - Lynchburg Ferries	WS: 3 G:6 WSW	WS: 3 G:5 SSW	WS: 5 G:7 SSE	WS: 7 G:11 S	WS: 4 G:7 SW	WS: 5 G:7 SSE	WS: 5 G:6 SSW	WS: 5 G:6 SE	WS: 9 G:13 SE	WS: 11 G:18 SE	WS: 5 G:13 SSW	WS: 6 G:16 S	WS: 3 G:14 SSW	WS: 2 G:13 SSE	WS: 2 G:12 SSE	WS: 3 G:6 S	WS: 3 G:5 S	WS: 2 G:4 S	WS: 2 G:4 SSE	WS: 3 G:3 SSE	WS: 2 G:3 SSE	WS: 2 G:3 SSE	WS: 3 G:6 SE	WS: 6 G:8 SSE	WS: 7 G:10 SSE	WS: 8 G:11 SE	WS: 9 G:12 SE	WS: 10 G:13 SE	WS: 10 G:15 SE	WS: 10 G:15 SE	WS: 11 G:16 SE	WS: 12 G:17 SE	WS: 12 G:16 SSE	WS: 11 G:16 SSE	WS: 8 G:13 SSE	WS: 7 G:12 SE
Houston Pilots I - Exxon 3	WS: 3 G:6 W	WS: 3 G:5 SSE	WS: 7 G:8 SSE	WS: 7 G:9 S	WS: 4 G:7 SW	WS: 6 G:7 SSE	WS: 7 G:8 S	WS: 7 G:9 SE	WS: 11 G:15 SE	WS: 11 G:18 SSE	WS: 7 G:15 S	WS: 8 G:17 S	WS: 5 G:15 S	WS: 4 G:14 S	WS: 3 G:14 SSE	WS: 4 G:7 S	WS: 4 G:7 S	WS: 3 G:6 S	WS: 3 G:6 S	WS: 3 G:5 SSE	WS: 3 G:4 SSE	WS: 3 G:5 SSE	WS: 3 G:6 SSE	WS: 6 G:9 SSE	WS: 7 G:10 SSE	WS: 8 G:11 SE	WS: 9 G:12 SE	WS: 11 G:14 SE	WS: 11 G:15 SE	WS: 11 G:15 SE	WS: 11 G:16 SSE	WS: 12 G:17 SSE	WS: 12 G:16 SSE	WS: 11 G:16 SSE	WS: 9 G:13 SSE	WS: 8 G:13 SE
Houston Pilots H - Morgans Point	WS: 2 G:5 W	WS: 5 G:6 SE	WS: 7 G:8 SSE	WS: 8 G:10 S	WS: 6 G:7 SSW	WS: 7 G:8 SSE	WS: 8 G:10 SSE	WS: 9 G:11 SE	WS: 13 G:17 SSE	WS: 13 G:19 SSE	WS: 11 G:18 S	WS: 11 G:18 S	WS: 8 G:16 SSW	WS: 7 G:15 S	WS: 7 G:16 S	WS: 6 G:9 S	WS: 5 G:8 S	WS: 5 G:8 S	WS: 5 G:8 S	WS: 5 G:7 S	WS: 4 G:6 SSE	WS: 4 G:7 SSE	WS: 5 G:8 SSE	WS: 7 G:9 SSE	WS: 8 G:10 SSE	WS: 8 G:11 SE	WS: 9 G:12 SE	WS: 11 G:14 SE	WS: 11 G:15 SSE	WS: 12 G:15 SSE	WS: 11 G:16 SSE	WS: 12 G:17 SSE	WS: 12 G:16 SSE	WS: 11 G:16 SSE	WS: 9 G:14 SSE	WS: 9 G:14 SSE
Houston Pilots G - 75/76	WS: 1 G:5 WNW	WS: 6 G:6 SE	WS: 7 G:7 SSE	WS: 9 G:10 SSE	WS: 9 G:9 SSE	WS: 9 G:10 SSE	WS: 8 G:10 SSE	WS: 10 G:11 SSE	WS: 16 G:18 SSE	WS: 17 G:20 SSE	WS: 16 G:20 S	WS: 14 G:19 S	WS: 11 G:17 S	WS: 11 G:16 S	WS: 11 G:17 S	WS: 8 G:11 S	WS: 7 G:11 S	WS: 7 G:10 S	WS: 6 G:9 S	WS: 6 G:9 S	WS: 6 G:9 S	WS: 6 G:9 SSE	WS: 6 G:10 SSE	WS: 7 G:10 SSE	WS: 8 G:11 SSE	WS: 9 G:11 SE	WS: 9 G:13 SE	WS: 11 G:13 SE	WS: 11 G:15 SSE	WS: 12 G:15 SE	WS: 12 G:16 SE	WS: 12 G:17 SSE	WS: 12 G:16 SSE	WS: 12 G:16 SSE	WS: 11 G:16 SSE	WS: 11 G:16 SSE
Houston Pilots F - 63/64	WS: 2 G:5 NW	WS: 5 G:5 SE	WS: 6 G:6 SSE	WS: 9 G:10 S	WS: 9 G:10 S	WS: 10 G:11 SSE	WS: 8 G:10 S	WS: 10 G:11 SSE	WS: 16 G:17 SSE	WS: 17 G:20 SSE	WS: 16 G:19 S	WS: 14 G:20 S	WS: 11 G:17 S	WS: 11 G:16 S	WS: 11 G:16 S	WS: 9 G:12 S	WS: 8 G:11 S	WS: 8 G:11 S	WS: 7 G:10 S	WS: 7 G:10 S	WS: 7 G:10 S	WS: 7 G:10 SSE	WS: 7 G:10 SSE	WS: 8 G:11 SSE	WS: 8 G:11 SSE	WS: 9 G:12 SE	WS: 10 G:12 SE	WS: 11 G:13 SE	WS: 11 G:15 SE	WS: 12 G:15 SE	WS: 12 G:16 SE	WS: 12 G:16 SSE	WS: 12 G:16 SSE	WS: 12 G:16 SSE	WS: 11 G:16 SSE	WS: 12 G:16 SSE
Houston Pilots E - 51/52	WS: 1 G:4 WNW	WS: 4 G:5 SE	WS: 5 G:6 SSE	WS: 7 G:8 S	WS: 8 G:8 S	WS: 10 G:11 S	WS: 10 G:12 S	WS: 11 G:12 S	WS: 15 G:16 SSE	WS: 16 G:19 SSE	WS: 16 G:19 S	WS: 14 G:20 S	WS: 12 G:17 S	WS: 11 G:17 S	WS: 11 G:16 S	WS: 10 G:13 S	WS: 9 G:12 S	WS: 8 G:11 S	WS: 8 G:11 S	WS: 7 G:10 S	WS: 7 G:10 S	WS: 7 G:10 SSE	WS: 8 G:11 SSE	WS: 8 G:11 SSE	WS: 8 G:12 SSE	WS: 9 G:12 SE	WS: 10 G:13 SE	WS: 11 G:13 SE	WS: 11 G:15 SE	WS: 12 G:15 SE	WS: 12 G:16 SE	WS: 13 G:16 SSE	WS: 12 G:16 SSE	WS: 12 G:16 SSE	WS: 12 G:17 SSE	WS: 12 G:16 SSE
Houston Pilots D - 37/38	WS: 1 G:4 W	WS: 4 G:5 SSE	WS: 4 G:6 S	WS: 6 G:7 S	WS: 7 G:7 SSW	WS: 9 G:10 SSW	WS: 12 G:14 S	WS: 12 G:13 S	WS: 13 G:15 SSE	WS: 15 G:17 SSE	WS: 15 G:19 S	WS: 13 G:19 S	WS: 11 G:16 S	WS: 11 G:17 S	WS: 12 G:16 S	WS: 10 G:13 S	WS: 9 G:12 S	WS: 9 G:11 S	WS: 8 G:11 S	WS: 8 G:10 S	WS: 8 G:10 SSE	WS: 8 G:11 SSE	WS: 8 G:11 SSE	WS: 8 G:11 SSE	WS: 9 G:12 SSE	WS: 9 G:12 SE	WS: 10 G:13 SE	WS: 11 G:13 SE	WS: 12 G:15 SE	WS: 12 G:15 SE	WS: 12 G:16 SE	WS: 12 G:16 SSE	WS: 12 G:15 SSE	WS: 12 G:16 SSE	WS: 12 G:17 SSE	WS: 13 G:16 SE
Houston Pilots C - 25/26	WS: 2 G:5 WNW	WS: 3 G:5 S	WS: 5 G:6 SSW	WS: 6 G:7 S	WS: 7 G:8 S	WS: 8 G:9 SSW	WS: 12 G:14 SSW	WS: 11 G:14 S	WS: 12 G:14 SSE	WS: 13 G:17 SSE	WS: 13 G:17 S	WS: 11 G:18 S	WS: 10 G:16 S	WS: 10 G:16 S	WS: 10 G:16 S	WS: 10 G:13 S	WS: 9 G:12 S	WS: 9 G:11 S	WS: 8 G:10 S	WS: 8 G:10 S	WS: 8 G:11 SSE	WS: 8 G:11 SSE	WS: 8 G:11 SSE	WS: 8 G:12 SSE	WS: 9 G:12 SSE	WS: 9 G:12 SE	WS: 10 G:13 SE	WS: 11 G:13 SSE	WS: 11 G:15 SE	WS: 12 G:15 SE	WS: 12 G:16 SE	WS: 12 G:16 SSE	WS: 12 G:15 SE	WS: 11 G:15 SSE	WS: 12 G:16 SSE	WS: 12 G:16 SE
Houston Pilots B - 11/12	WS: 3 G:5 W	WS: 4 G:5 S	WS: 6 G:7 S	WS: 7 G:8 SSE	WS: 9 G:9 S	WS: 9 G:10 SSW	WS: 11 G:14 SSW	WS: 11 G:13 S	WS: 12 G:14 SSE	WS: 13 G:16 SSE	WS: 12 G:16 S	WS: 11 G:16 S	WS: 11 G:16 S	WS: 12 G:16 S	WS: 10 G:15 S	WS: 10 G:13 S	WS: 9 G:12 S	WS: 9 G:11 S	WS: 8 G:11 S	WS: 8 G:11 S	WS: 8 G:11 SSE	WS: 8 G:11 SSE	WS: 8 G:11 SSE	WS: 9 G:12 SSE	WS: 9 G:12 SSE	WS: 9 G:12 SE	WS: 10 G:13 SE	WS: 11 G:13 SSE	WS: 11 G:14 SE	WS: 11 G:15 SE	WS: 12 G:16 SE	WS: 12 G:16 SSE	WS: 12 G:15 SSE	WS: 11 G:15 SSE	WS: 12 G:16 SSE	WS: 13 G:16 SE
Houston Pilots A - 1 & 2 Bravo	WS: 7 G:8 W	WS: 11 G:11 SSE	WS: 6 G:7 S	WS: 3 G:5 SSE	WS: 8 G:10 SSW	WS: 10 G:10 SW	WS: 10 G:13 SSW	WS: 11 G:12 SSE	WS: 13 G:14 SSE	WS: 13 G:15 S	WS: 13 G:14 S	WS: 14 G:17 S	WS: 14 G:16 S	WS: 14 G:17 S	WS: 12 G:16 S	WS: 11 G:14 S	WS: 10 G:13 S	WS: 10 G:12 S	WS: 10 G:12 S	WS: 9 G:11 S	WS: 9 G:12 SSE	WS: 10 G:12 SSE	WS: 10 G:12 SE	WS: 11 G:13 SE	WS: 11 G:14 SE	WS: 11 G:14 SE	WS: 12 G:15 SE	WS: 13 G:16 SSE	WS: 12 G:15 SSE	WS: 12 G:15 SSE	WS: 14 G:16 SE	WS: 14 G:17 SE				

See slides below for official thoughts on winds.

Houston Pilots: Sat. 8/27/2022



Forecast Discussion

Wind Speed 4 PM CT

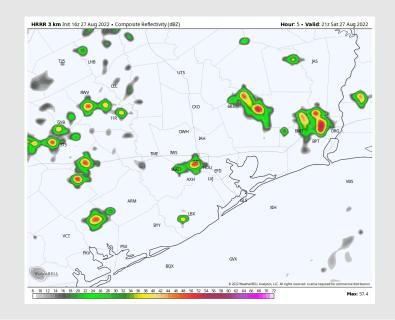
Precip: Anticipating 30%-50% chances of scattered showers and storms from 1PM-CT through 7PM-CT for all stations. Brief periods of moderate to heavy rain are likely with all storms.

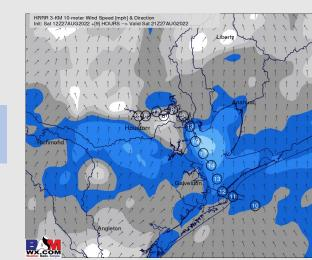
Wind: Sustained winds of 10-15MPH out of the S/SSE likely to continue through the late evening. An occasional gust of up to 20-25MPH will be possible in all storms.

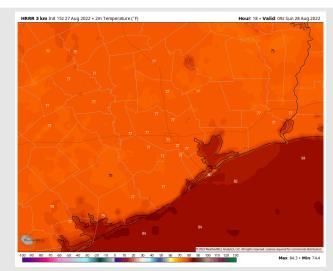
Temps: High temps Saturday in the mid 80s F near the boarding station and in the upper 80s F / lower 90s F at all other stations. Overnight lows in the upper 70's to lower 80's.

Visibility: Not anticipating fog concerns at this time.

Precip Forecast: 4 PM CT







Low Temps Saturday PM

Houston Pilots: Sun. 8/28/2022



Forecast Discussion

Precip Forecast: 2 PM CT

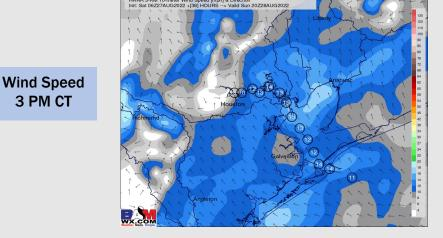
<complex-block>

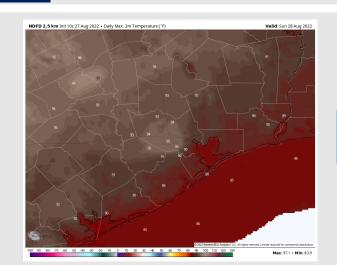
Precip: Scattered, 20% showers/storms along the coastline and near the boarding station beginning as early as 7AM. By 1PM, scattered storm chances to move inland likely impacting all stations in a hit and miss fashion through 10 PM. Locally heavy downpours, wind gusts and lightning are possible under the strongest cells.

Wind: Winds out of the SE 10-15 MPH in the early AM. Winds shift from the SE around 11 AM and pick up to 10-15MPH for the rest of the evening. Wind gusts of up to30 MPH possible under stronger storms.

Temps: High temps Sunday in the mid 80s F near the boarding station and in the upper 80s F / near 90 F at all other stations.

Visibility: Not anticipating fog concerns at this time.





High Temps Sunday

Houston Pilots: Mon. 8/29/2022



Forecast Discussion

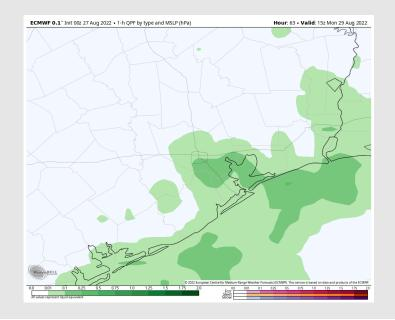
Precip: Scattered showers/storms beginning in the early AM with better storm coverage in the Gulf. After 6 AM, storm coverage will move inland and last until 6 PM. Expecting drier conditions thereafter. Locally heavy downpours possible under any of these stronger storms.

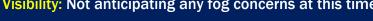
Wind: Winds out of the SE at 13-18 MPH with winds north of Morgan's Point 3-8 MPH. Around noon, winds become to 10-15 MPH still out of the SE and continue the rest of the night for all stations. Gusts up to 30 MPH possible under stronger storms.

Temps: High temps Monday will be in the mid 80s F near the boarding station and in the upper 80s F at all other stations.

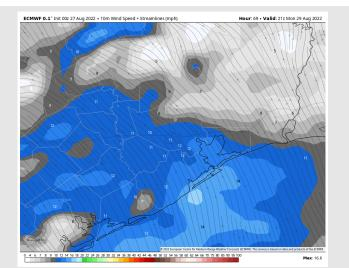
Visibility: Not anticipating any fog concerns at this time.

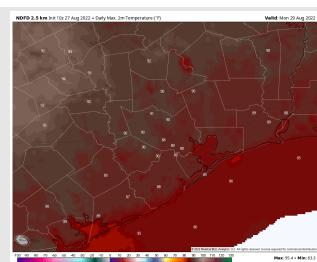
Precip Forecast: 10 AM CT







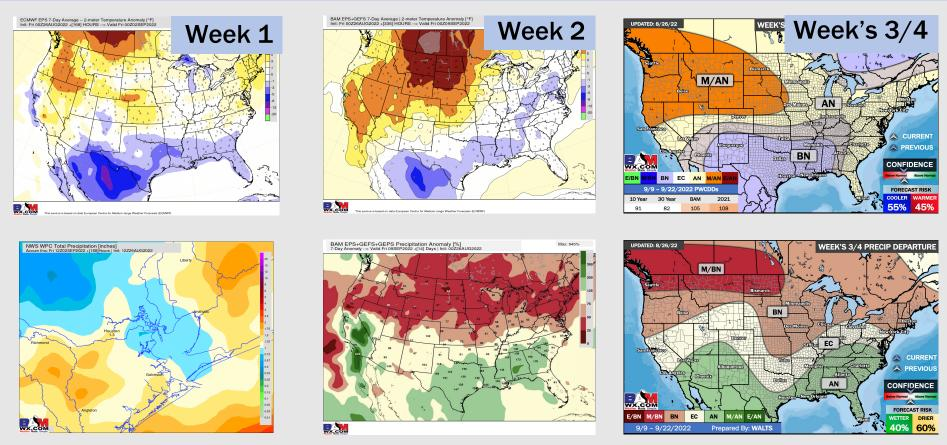




High Temps Monday

Houston Pilots: 8/27/22





- Temperatures expected to be below normal for the next week. Increased rainfall chances as storms move through the area the next several days.
- > Week 2 likely features below normal temperatures and above normal precipitation.
- The weeks ³/₄ timeframe into mid September looks to feature below normal temperatures and above normal risks for precip.