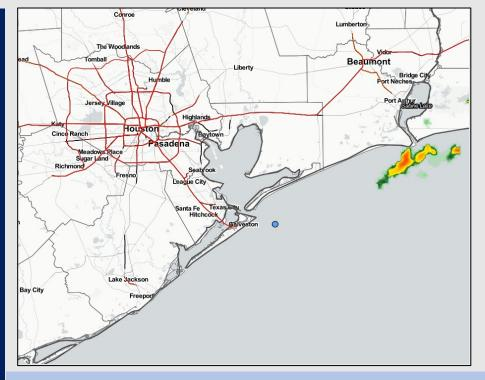
Houston Pilots Forecast Package Houston Pilots

Updated: 5:00 AM CT Friday, August 26, 2022

Forecaster: Vince Bryan

Weather Headlines

- Hit and miss shower/storm activity will continue the next several days. A stronger storm with lightning and wind gusts 20-25 MPH will be the primary hazards.
- More tropical details on slides below as there are some risks we are monitoring.
- Active pattern looks to continue into the upcoming week with daily chances. In this pattern, exact details will be hard to pinpoint given the sporadic nature.



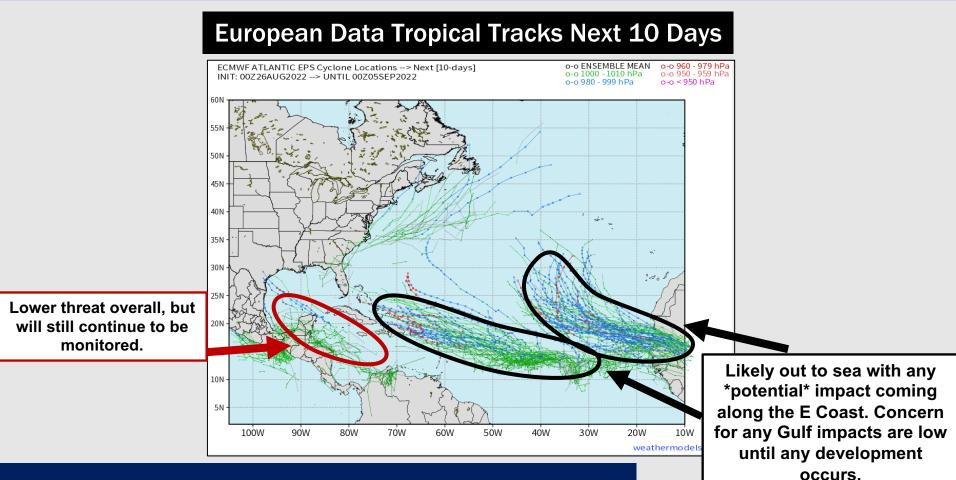
Radar/ NWS Alerts: 5:00 AM CT



As always, please do not hesitate to reach out to us with any forecast questions via the chat option on the Weather Porthole or our on-call number, (317)-560-8122 press 1 for forecast questions.

Houston Pilots Extended Range Tropical Report





No direct tropical threat for Houston expected over the next 7 days, however we will continue to keep eyes on a few waves. The threat for something developing in the Caribbean is still there, however data is a bit less excited than 24-48 hours ago. Still certainly worth watching for strengthening of any tropical wave, and still would eye the Sep 3-6th window for any *potential* risk IF anything forms. Other potential systems to watch in the Atlantic have yet to develop, but would initially be favored to stay in the Atlantic as of now.



Houston Pilots Visibility Report





Time			08-26- 2022 Fri 5am	08-26- 2022 Fri 6am	08-26- 2022 Fri 7am	08-26- 2022 Fri 8am	08-26- 2022 Fri 9am	08-26- 2022 Fri 10am	08-26- 2022 Fri 11am	08-26- 2022 Fri 12pm	08-26- 2022 Fri 1pm		08-26- 2022 Fri 3pm		08-26- 2022 Fri 5pm	08-26- 2022 Fri 6pm	08-26- 2022 Fri 7pm		08-26- 2022 Fri 9pm		08-26- 2022 Fri 11pm		08-27- 2022 Sat 1am	08-27- 2022 Sat 2am							08-27- 2022 Sat 9am				08-27- 2022 Sat 1pm	08-27- 2022 Sat 2pm
Houston Pilots N - 610 Bridge	10.000	10.000	10.000	10.000	10.000	10.000	10.000	10.000	10.000	10.000	10.000	10.000	10.000	10.000	10.000	10.000	10.000	10.000	10.000	10.000	10.000	10.000	10.000	10.000	10.000	10.000	10.000	10.000	8.988	8.988	10.000	10.000	10.000	10.000	10.000	10.000
Houston Pilots M - Kinder 1	10.000	10.000	10.000	10.000	10.000	10.000	10.000	10.000	10.000	10.000	10.000	10.000	10.000	10.000	10.000	10.000	10.000	10.000	10.000	10.000	10.000	10.000	10.000	10.000	10.000	10.000	10.000	10.000	8.988	8.988	10.000	10.000	10.000	10.000	10.000	10.000
Houston Pilots L - Greens Bayou	10.000	10.000	10.000	10.000	10.000	10.000	10.000	10.000	10.000	10.000	10.000	10.000	10.000	10.000	10.000	10.000	10.000	10.000	10.000	10.000	10.000	10.000	10.000	10.000	10.000	10.000	10.000	10.000	8.988	8.988	10.000	10.000	10.000	10.000	10.000	10.000
Houston Pilots K - Shell Crude	10.000	10.000	10.000	10.000	10.000	10.000	10.000	10.000	10.000	10.000	10.000	10.000	10.000	10.000	10.000	10.000	10.000	10.000	10.000	10.000	10.000	10.000	10.000	10.000	10.000	10.000	10.000	10.000	9.130	8.988	10.000	10.000	10.000	10.000	10.000	10.000
Houston Pilots J - Lynchburg Ferries	10.000	10.000	10.000	10.000	10.000	10.000	10.000	10.000	10.000	10.000	10.000	10.000	10.000	10.000	10.000	10.000	10.000	10.000	10.000	10.000	10.000	10.000	10.000	10.000	10.000	10.000	10.000	10.000	8.988	8.988	10.000	10.000	10.000	10.000	10.000	10.000
Houston Pilots I - Exxon 3	10.000	10.000	10.000	10.000	10.000	10.000	10.000	10.000	10.000	10.000	10.000	10.000	10.000	10.000	10.000	10.000	10.000	10.000	10.000	10.000	10.000	10.000	10.000	10.000	10.000	10.000	10.000	10.000	9.862	8.988	10.000	10.000	10.000	10.000	10.000	10.000
Houston Pilots H - Morgans Point	10.000	10.000	10.000	10.000	10.000	10.000	10.000	10.000	10.000	10.000	10.000	10.000	10.000	10.000	10.000	10.000	10.000	10.000	10.000	10.000	10.000	10.000	10.000	10.000	10.000	10.000	10.000	10.000	10.000	9.789	10.000	10.000	10.000	10.000	10.000	10.000
Houston Pilots G - 75/76	10.000	10.000	10.000	10.000	10.000	10.000	10.000	10.000	10.000	10.000	10.000	10.000	10.000	10.000	10.000	10.000	10.000	10.000	10.000	10.000	10.000	10.000	10.000	10.000	10.000	10.000	10.000	10.000	10.000	10.000	10.000	10.000	10.000	10.000	10.000	10.000
Houston Pilots F - 63/64	10.000	10.000	10.000	10.000	10.000	10.000	10.000	10.000	10.000	10.000	10.000	10.000	10.000	10.000	10.000	10.000	10.000	10.000	10.000	10.000	10.000	10.000	10.000	10.000	10.000	10.000	10.000	10.000	10.000	10.000	10.000	10.000	10.000	10.000	10.000	10.000
Houston Pilots E - 51/52	10.000	10.000	10.000	10.000	10.000	10.000	10.000	10.000	10.000	10.000	10.000	10.000	10.000	10.000	10.000	10.000	10.000	10.000	10.000	10.000	10.000	10.000	10.000	10.000	10.000	10.000	10.000	10.000	10.000	10.000	10.000	10.000	10.000	10.000	10.000	10.000
Houston Pilots D - 37/38	10.000	10.000	10.000	10.000	10.000	10.000	10.000	10.000	10.000	10.000	10.000	10.000	10.000	10.000	10.000	10.000	10.000	10.000	10.000	10.000	10.000	10.000	10.000	10.000	10.000	10.000	10.000	10.000	10.000	10.000	10.000	10.000	10.000	10.000	10.000	10.000
Houston Pilots C - 25/26	10.000	10.000	10.000	10.000	10.000	10.000	10.000	10.000	10.000	10.000	10.000	10.000	10.000	10.000	10.000	10.000	10.000	10.000	10.000	10.000	10.000	10.000	10.000	10.000	10.000	10.000	10.000	10.000	10.000	10.000	10.000	10.000	10.000	10.000	10.000	10.000
Houston Pilots B - 11/12	10.000	10.000	10.000	10.000	10.000	10.000	10.000	10.000	10.000	10.000	10.000	10.000	10.000	10.000	10.000	10.000	10.000	10.000	10.000	10.000	10.000	10.000	10.000	10.000	10.000	10.000	10.000	10.000	10.000	10.000	10.000	10.000	10.000	10.000	10.000	10.000
Houston Pilots A - 1 & 2 Bravo	10.000	10.000	10.000	10.000	10.000	10.000	10.000	10.000	10.000	10.000	10.000	10.000	10.000	10.000	10.000	10.000	10.000	10.000	10.000	10.000	10.000	9.822	10.000	10.000	10.000	10.000	10.000	10.000	10.000	10.000	10.000	10.000	10.000	10.000	10.000	10.000

Houston Pilots Wind Report

Time

Houston Pilots N - 610 Bridge Houston Pilots M - Kinder 1

Houston Pilots L - Greens Bavou Houston Pilots K - Shell Crude Houston Pilots J - Lynchburg Ferries Houston Pilots I - Exxon 3 Houston Pilots H Morgans Point Houston Pilots G - 75/76 Houston Pilots F - 63/64 Houston Pilots E - 51/52 Houston Pilots D - 37/38

Houston Pilots C

Houston Pilots B

Houston Pilots A

- 1 & 2 Bravo

- 11/12

- 25/26

G:5 G:7 G:11 G:11 G:10 G:11 G:10 G:8 G:5 G:5 G:6 G:10 G:10 G:15 G:13 G:12 G:11 G:11 G:11 G:10 G:11 G:11 G:11 G:12 S G:11 SSW G:11 G:10 G:9 G:8 G:7 G:7 G:6 G:7 S G:9 SSE G:10 G:11 S

SW wsw

WS: 5

G:6 G:7 G:12 G:12 G:10 G:11 G:9 G:7 G:6 G:8 G:8 G:10 G:10 G:14 G:13 G:12 G:11 G:11 G:11 G:10 G:11 G:11 G:12 G:12 G:12 G:11 G:10 G:9 G:8 G:7 G:7 G:7 G:7 G:8 G:10 G:11

SW WSW WSW w WSW w w w WNW s s s s SSE SSW s S S s s s s S S SSW SSW SSW SW SW WSW SSW SSW s

G:5 G:7

WSW WSW

WS: 5 WS: 5

WS: 5 WS: 6

wsw w

> WS: 6 WS: 5 WS: 5 WS: 5

WS: 9 WS: 10 G:13 G:13 WSW W

w w

WS: 8 G:11

WNW

WNW WNW

WNW

WS: 4

WNW

WS: 4 WS: 7 WS: 8 WS: 10 WS: 9 WS: 13 WS: 12 WS: 10 WS: 9

G:6 W

w

WS: 9 G:12 W

SSE SSE s SSE SSE SSW

SSW

 WS: 6
 WS: 3
 WS: 10
 WS: 9
 WS: 9
 WS: 10
 WS: 13
 WS: 13
 WS: 10

 G:8
 G:6
 G:6
 G:10
 G:9
 G:10
 G:10
 G:14
 G:14
 G:12

s

G:10 S

G:9 S



s

S S

WS: 7 G:9

SSW

WS: 8 G:10 S

SSE

G:8 S

WS: 6 WS: 6 WS: 6 WS: 6

G:8

	Confidence																				Example															
Co										onndence														Sus	stair	ned	wind	d 13			\ \ /C	:. 1	2	_		
	Above Normal														elow ma												MPł					WS: 13 G:18 N				
																								Wir	nd fi	om	the									
				08-26- 2022 Fri 6am	08-26- 2022 Fri 7am	08-26- 2022 Fri 8am	08-26- 2022 Fri 9am	08-26- 2022 Fri 10am	08-26- 2022 Fri 11am	08-26- 2022 Fri 12pm	08-26- 2022 Fri 1pm		08-26- 2022 Fri 3pm	08-26- 2022 Fri 4pm	08-26- 2022 Fri 5pm	08-26- 2022 Fri 6pm	08-26- 2022 Fri 7pm	08-26- 2022 Fri 8pm	08-26- 2022 Fri 9pm			08-27- 2022 Sat 12am				08-27- 2022 Sat 4am								08-27- 2022 Sat 12pm		08-27- 2022 Sat 2pm
N	WS: 1	WS: 3	WS: 2	WS: 0	WS: 1	WS: 1	WS: 2	WS: 2	WS: 3	WS: 4	WS: 5	WS: 5	WS: 5	WS: 6	WS: 12	WS: 7	WS: 7	WS: 5	WS: 5	WS: 4	WS: 3	WS: 3	WS: 2	WS: 2	WS: 1	WS: 1	WS: 1	WS: 1	WS: 2	WS: 2	WS: 4	WS: 4	WS: 5	WS: 5	WS: 6	WS: 7
	G:2	G:5	G:6	G:4	G:2	G:3	G:4	G:4	G:3	G:5	G:6	G:5	G:5	G:7	G:16	G:12	G:11	G:9	G:8	G:6	G:6	G:5	G:5	G:4	G:3	G:3	G:2	G:2	G:2	G:2	G:5	G:6	G:7	G:8	G:10	G:11
	SSE	S	SW	SSE	E	SW	NW	WNW	NW	NW	NW	NW	NW	W	SSE	SSE	SSE	S	SSE	S	SSE	S	S	S	S	S	S	S	S	SSE	S	SSW	SSW	S	SSE	S
м	WS: 1	WS: 3	WS: 2	WS: 1	WS: 1	WS: 1	WS: 1	WS: 2	WS: 2	WS: 3	WS: 4	WS: 4	WS: 4	WS: 5	WS: 13	WS: 7	WS: 7	WS: 5	WS: 5	WS: 3	WS: 3	WS: 3	WS: 2	WS: 2	WS: 1	WS: 1	WS: 1	WS: 1	WS: 2	WS: 2	WS: 3	WS: 4	WS: 5	WS: 5	WS: 6	WS: 7
	G:3	G:5	G:6	G:3	G:2	G:3	G:4	G:4	G:3	G:4	G:5	G:4	G:5	G:7	G:18	G:12	G:11	G:9	G:8	G:6	G:6	G:5	G:5	G:4	G:3	G:2	G:2	G:2	G:2	G:2	G:5	G:6	G:7	G:8	G:10	G:11
	SSW	S	SW	SSW	ENE	W	NW	WSW	WNW	NW	NW	NNW	WNW	SSW	SSE	SSE	SSE	SSE	SSE	S	SSE	S	S	S	S	S	S	S	S	SSE	S	SSW	SSW	S	SSE	SSE
L	WS: 1	WS: 3	WS: 2	WS: 1	WS: 2	WS: 1	WS: 1	WS: 2	WS: 2	WS: 2	WS: 3	WS: 2	WS: 3	WS: 5	WS: 12	WS: 7	WS: 7	WS: 5	WS: 5	WS: 3	WS: 3	WS: 3	WS: 2	WS: 2	WS: 1	WS: 1	WS: 1	WS: 1	WS: 1	WS: 2	WS: 4	WS: 4	WS: 5	WS: 5	WS: 6	WS: 7
	G:5	G:5	G:7	G:3	G:2	G:3	G:4	G:4	G:3	G:3	G:4	G:3	G:4	G:7	G:16	G:11	G:10	G:9	G:8	G:6	G:6	G:5	G:5	G:4	G:2	G:2	G:2	G:1	G:1	G:2	G:5	G:6	G:7	G:8	G:9	G:11
	WSW	SSE	SW	SSW	NE	NNW	W	SSE	WNW	WSW	W	W	SW	ENE	SSE	SSE	S	SSE	SSE	S	SSE	S	S	S	S	S	S	SSW	SSW	S	SSW	SSW	SSW	S	SSE	SSE
к	WS: 1	WS: 3	WS: 2	WS: 2	WS: 1	WS: 2	WS: 1	WS: 3	WS: 2	WS: 2	WS: 3	WS: 2	WS: 3	WS: 5	WS: 12	WS: 8	WS: 7	WS: 5	WS: 4	WS: 3	WS: 3	WS: 3	WS: 2	WS: 2	WS: 1	WS: 1	WS: 1	WS: 1	WS: 1	WS: 2	WS: 4	WS: 4	WS: 5	WS: 5	WS: 6	WS: 7
	G:5	G:6	G:6	G:3	G:2	G:3	G:3	G:4	G:3	G:3	G:4	G:3	G:4	G:8	G:17	G:11	G:10	G:9	G:8	G:7	G:6	G:5	G:5	G:4	G:3	G:2	G:2	G:2	G:2	G:3	G:5	G:6	G:7	G:8	G:9	G:11
	W	S	SSW	WNW	NE	NNW	W	SW	WNW	WNW	WNW	W	SSW	E	S	SSE	S	SSE	SSE	SSE	SSE	S	S	S	S	SSW	SSW	SSW	SW	S	SSW	SSW	SSW	S	SSE	SSE
J	WS: 1	WS: 3	WS: 2	WS: 2	WS: 2	WS: 2	WS: 1	WS: 2	WS: 2	WS: 2	WS: 3	WS: 2	WS: 3	WS: 5	WS: 12	WS: 8	WS: 8	WS: 5	WS: 5	WS: 4	WS: 4	WS: 3	WS: 2	WS: 3	WS: 2	WS: 1	WS: 2	WS: 2	WS: 2	WS: 2	WS: 4	WS: 4	WS: 5	WS: 6	WS: 6	WS: 7
	G:6	G:5	G:7	G:3	G:2	G:3	G:3	G:4	G:3	G:3	G:4	G:3	G:4	G:7	G:17	G:11	G:11	G:9	G:8	G:7	G:6	G:6	G:5	G:5	G:4	G:3	G:3	G:2	G:2	G:3	G:5	G:6	G:7	G:8	G:9	G:11
	WSW	SSE	SSW	NW	NE	NNW	W	WSW	WNW	W	W	W	SW	SE	SSE	SSE	S	SSE	SSE	SSE	SSE	S	S	S	S	SSW	SSW	SSW	SW	S	SSW	SSW	SSW	S	SE	SSE
ı	WS: 1	WS: 3	WS: 2	WS: 2	WS: 1	WS: 2	WS: 2	WS: 3	WS: 2	WS: 2	WS: 4	WS: 4	WS: 5	WS: 6	WS: 9	WS: 8	WS: 8	WS: 6	WS: 5	WS: 4	WS: 4	WS: 4	WS: 3	WS: 3	WS: 3	WS: 2	WS: 2	WS: 2	WS: 2	WS: 2	WS: 4	WS: 4	WS: 5	WS: 6	WS: 7	WS: 8
	G:6	G:5	G:7	G:4	G:2	G:4	G:3	G:5	G:3	G:3	G:4	G:4	G:6	G:8	G:13	G:12	G:11	G:9	G:8	G:8	G:7	G:6	G:6	G:6	G:5	G:5	G:4	G:3	G:3	G:4	G:5	G:6	G:7	G:8	G:10	G:12
	W	S	SSW	NNW	ENE	SW	N	NW	WNW	W	W	SW	SSW	SSE	S	SSE	S	S	S	S	S	S	S	S	S	SSW	SSW	SW	WSW	SSW	SW	SSW	S	SSE	SSE	SSE
H	WS: 2	WS: 4	WS: 4	WS: 3	WS: 2	WS: 2	WS: 2	WS: 3	WS: 2	WS: 3	WS: 6	WS: 6	WS: 9	WS: 10	WS: 10	WS: 9	WS: 8	WS: 6	WS: 6	WS: 5	WS: 5	WS: 5	WS: 4	WS: 4	WS: 4	WS: 3	WS: 3	WS: 3	WS: 3	WS: 3	WS: 4	WS: 4	WS: 5	WS: 6	WS: 8	WS: 9
	G:5	G:6	G:7	G:5	G:4	G:4	G:5	G:5	G:4	G:4	G:6	G:7	G:11	G:12	G:13	G:12	G:11	G:10	G:9	G:8	G:8	G:8	G:8	G:8	G:7	G:7	G:6	G:5	G:5	G:5	G:6	G:6	G:7	G:9	G:11	G:13
	WSW	SSW	SW	WNW	S	SW	NNW	WSW	SSW	S	S	SSE	SSE	SSE	SSW	SSE	S	S	S	S	S	S	S	S	SSW	SSW	SW	SW	W	SW	SW	SSW	SSE	SSE	SSE	SSE
G	WS: 4	WS: 7	WS: 6	WS: 4	WS: 4	WS: 3	WS: 3	WS: 4	WS: 2	WS: 4	WS: 7	WS: 9	WS: 12	WS: 14	WS: 16	WS: 9	WS: 9	WS: 8	WS: 7	WS: 7	WS: 7	WS: 6	WS: 6	WS: 6	WS: 5	WS: 5	WS: 4	WS: 4	WS: 5	WS: 6	WS: 8	WS: 9				
	G:5	G:8	G:8	G:6	G:7	G:7	G:7	G:7	G:5	G:5	G:7	G:9	G:13	G:15	G:18	G:12	G:11	G:11	G:10	G:10	G:10	G:9	G:10	G:10	G:9	G:9	G:8	G:7	G:6	G:6	G:6	G:6	G:7	G:9	G:11	G:12
	SW	SSW	SW	WSW	W	W	NW	WSW	SE	SE	SE	SSE	SSE	SSE	SW	S	S	S	S	S	S	S	S	SSW	SSW	SW	SW	SW	WSW	WSW	SW	S	SSE	SE	SSE	SSE
F	WS: 5	WS: 7	WS: 7	WS: 4	WS: 5	WS: 5	WS: 4	WS: 5	WS: 2	WS: 4	WS: 5	WS: 10	WS: 12	WS: 15	WS: 18	WS: 10	WS: 9	WS: 8	WS: 8	WS: 7	WS: 7	WS: 7	WS: 7	WS: 7	WS: 6	WS: 6	WS: 5	WS: 5	WS: 4	WS: 4	WS: 4	WS: 4	WS: 5	WS: 6	WS: 8	WS: 9
	G:6	G:9	G:9	G:8	G:10	G:9	G:9	G:8	G:6	G:5	G:5	G:10	G:13	G:16	G:21	G:12	G:12	G:11	G:11	G:10	G:10	G:10	G:10	G:10	G:10	G:10	G:9	G:8	G:7	G:6	G:6	G:6	G:7	G:9	G:11	G:11
	SW	SSW	SW	WSW	WSW	W	W	NNW	SW	ESE	ESE	SSE	SSE	SSE	WSW	S	S	S	S	S	S	S	S	SSW	SSW	SSW	SW	SW	WSW	WSW	SW	S	SSE	SE	SSE	SSE
E	WS: 5	WS: 6	WS: 7	WS: 5	WS: 6	WS: 7	WS: 5	WS: 5	WS: 2	WS: 2	WS: 4	WS: 10	WS: 11	WS: 14	WS: 16	WS: 10	WS: 9	WS: 9	WS: 8	WS: 8	WS: 8	WS: 8	WS: 7	WS: 7	WS: 7	WS: 6	WS: 5	WS: 5	WS: 4	WS: 4	WS: 4	WS: 4	WS: 5	WS: 6	WS: 8	WS: 9
	G:6	G:8	G:9	G:9	G:11	G:11	G:9	G:7	G:6	G:4	G:4	G:10	G:12	G:16	G:19	G:12	G:12	G:11	G:11	G:11	G:10	G:10	G:11	G:11	G:11	G:10	G:9	G:8	G:7	G:7	G:6	G:6	G:7	G:8	G:10	G:11
	SW	SW	SW	W	W	W	W	NW	NW	ESE	ESE	SSE	SSE	SSE	SW	S	S	S	S	S	S	S	S	SSW	SSW	SSW	SW	SW	WSW	WSW	SW	S	SSE	SE	SSE	SSE
D	WS: 4	WS: 5	WS: 6	WS: 6	WS: 6	WS: 8	WS: 5	WS: 6	WS: 3	WS: 1	WS: 4	WS: 10	WS: 10	WS: 14	WS: 13	WS: 10	WS: 9	WS: 9	WS: 8	WS: 8	WS: 8	WS: 8	WS: 8	WS: 8	WS: 8	WS: 7	WS: 6	WS: 6	WS: 5	WS: 5	WS: 5	WS: 5	WS: 5	WS: 6	WS: 8	WS: 9
	G:5	G:7	G:9	G:11	G:10	G:11	G:10	G:8	G:5	G:4	G:5	G:10	G:10	G:16	G:15	G:12	G:12	G:11	G:11	G:11	G:11	G:11	G:11	G:11	G:11	G:11	G:10	G:8	G:7	G:7	G:7	G:6	G:7	G:8	G:10	G:11
	WSW	SW	WSW	W	W	W	W	WNW	NW	SE	SE	SSE	SSE	SSE	SSW	S	S	S	S	S	S	S	S	SSW	SSW	SSW	SSW	SW	WSW	WSW	SW	S	SSE	SSE	S	S
с	WS: 4	WS: 5	WS: 5	WS: 6	WS: 5	WS: 7	WS: 5	WS: 6	WS: 3	WS: 3	WS: 5	WS: 10	WS: 9	WS: 13	WS: 11	WS: 10	WS: 9	WS: 8	WS: 8	WS: 8	WS: 8	WS: 8	WS: 8	WS: 8	WS: 8	WS: 7	WS: 7	WS: 6	WS: 5	WS: 5	WS: 5	WS: 5	WS: 5	WS: 6	WS: 7	WS: 8
	G:5	G:7	G:11	G:11	G:10	G:11	G:10	G:8	G:5	G:5	G:6	G:10	G:10	G:15	G:13	G:12	G:11	G:11	G:11	G:10	G:11	G:11	G:11	G:12	G:11	G:11	G:10	G:9	G:8	G:7	G:7	G:6	G:7	G:9	G:10	G:11

See slides below for official thoughts on winds.

s s s

WS: 9 G:11 S WS: 9 G:11 S WS: 9 G:11 S s s s

WS: 9

G:11 S

WS: 8 WS: 8 WS: 8 WS: 9 WS: 9 WS: 9

WS: 9

S

G:14 S G:12 S

SSE

s

 WS: 9
 WS: 10
 WS: 10
 WS: 10
 WS: 10

 G:12
 G:12
 G:13
 G:13
 G:13

 S
 S
 S
 S
 S

SSW SSW sw wsw wsw sw s

WS: 9 WS: 8

G:12

SSW SSW

G:11

WS: 8 WS: 8 WS: 7 WS: 7 WS: 6 WS: 5 WS: 5 WS: 5 WS: 5 WS: 6 WS: 7 WS: 8

WS: 8 G:11 SW

WS: 7

G:9 G:9 G:8 G:7

SW wsw SW SW SSW

Houston Pilots: Fri. 8/26/2022



Forecast Discussion

Precip Forecast: 3 PM CT

HRRR 3-KM Radar Reflectivity [dBZ] | 1-KM | Rain+Snow Type Init: Fri 08Z26AUG2022 +[12] HOURS --> Valid Fri 20Z26AUG2022 Bichmo

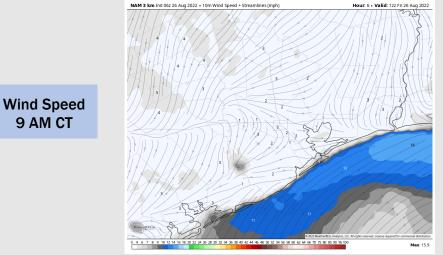
Precip: While today will by no means be a washout, it will be another day of hit and miss rain chances. Expecting slightly less coverage this AM with a 20% chance through ~1PM (most precip stays further E in the Gulf). Plenty of dry time, but enough energy overhead to keep the mention of an iso cell popping at any time. Coverage likely increases between 1-8PM with chances 30-40% coming at any point. Expecting drier conditions after 8PM and through the overnight. Locally heavier rains and lightning continue to be the main hazards.

Wind: Slightly lower confidence on winds as data has really struggled regarding consistency / accuracy. Winds at the boarding station will remain out of the W/SW at 10-15 with gusts 15-20 MPH through 10-11 AM before weakening (winds for N stations will be calmer). After this, winds remain 8-13 MPH at the boarding station (5-10 MPH elsewhere) generally out of the S/SSW. A locally heavier pocket of rain could provide gusts 20-25 MPH.

Temps: Highs today will be in the lower 90s for most places and mid 80s near the boarding station.

Visibility: Not anticipating fog concerns at this time.

9 AM CT



NDED 2.5 km Init 097 25 Aug 2022 • Daily Max, 2m Temperature (*F Valid: Fri 26 Aug 202

High Temps

Houston Pilots: Sat. 8/27/2022



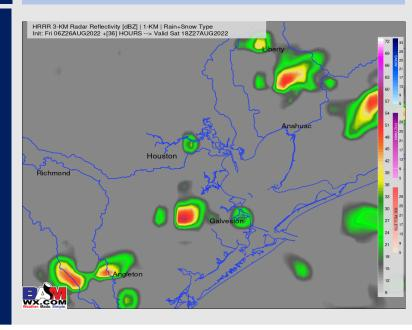
Forecast Discussion

Precip: A "rinse and repeat" pattern Saturday with isolated to scattered shower and thunderstorm. The pattern will continue to remain difficult to nail down specific timing given the sporadic nature of things / not a defined wave of energy passing through the area.

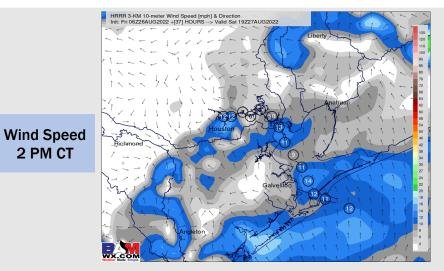
Wind: Variable winds throughout the AM Saturday 5-10 MPH. After 1PM, winds veer out of the S at 8-13 MPH and continue for the rest of Sat evening. Gusts of 10-15 MPH possible.

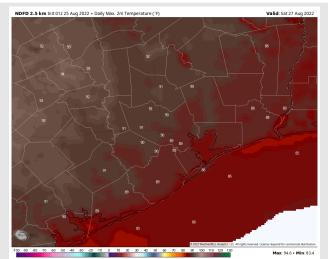
Temps: High temps Saturday in the mid 80s F near the boarding station and in the upper 80s F near 90 F at all other stations.

Precip Forecast: 4 PM CT



Visibility: Not anticipating fog concerns at this time.





High Temps Saturday

Houston Pilots: Sun. 8/28/2022



Forecast Discussion

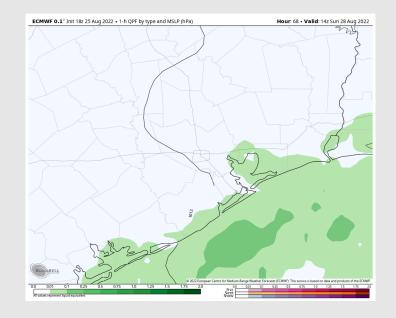
Precip: Scattered showers/storms along the coastline and near the boarding station in the early AM. Around ~9AM, storms will start to move inland and will be north of HOU Metro by 1PM. Chances become much more isolated/sporadic beyond 1PM.

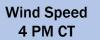
Wind: Winds out of the S 8-13 MPH in the early AM. Winds veer from the SE around 1PM still 8-13MPH. Wind gusts of 25MPH possible under stronger storms.

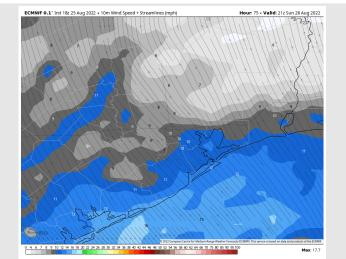
Temps: High temps Sunday in the mid 80s F near the boarding station and in the upper 80s F / near 90 F at all other stations.

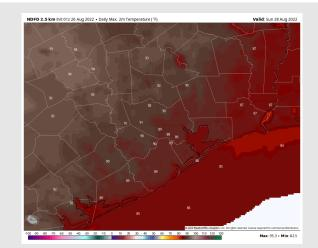
Visibility: Not anticipating fog concerns at this time.

Precip Forecast: 9 AM CT





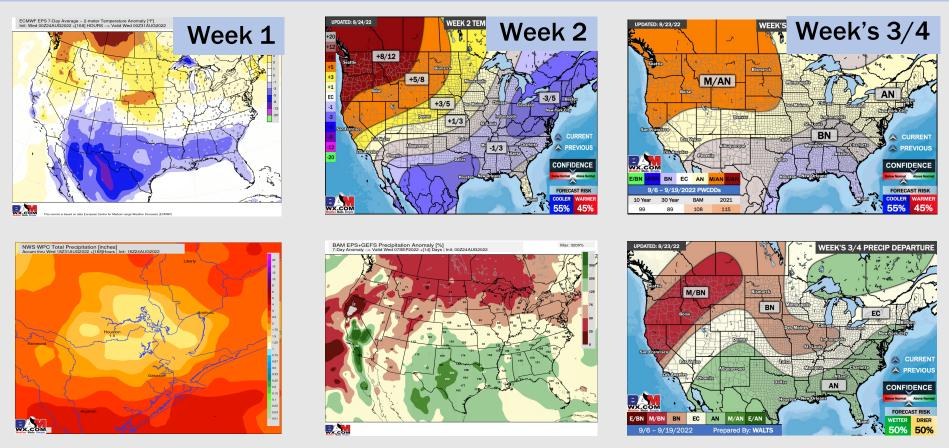




High Temps Sunday

Houston Pilots: 8/26/22





- Temperatures expected to be below normal this week. Increased rainfall chances as storms move through the area the next several days.
- > Week 2 likely features below normal temperatures and above normal precipitation.
- The weeks ³/₄ timeframe into mid September looks to feature below normal temperatures and above normal risks for precip.