Houston Pilots Forecast Package Houston Pilots

Updated: 1:00 PM CT

Tuesday, August 23, 2022

Forecaster: Vince Bryan

Weather Headlines

- Increasing hit or miss storm activity will continue the next few days. A stronger storm with lightning and wind gusts 20-30 MPH will be the primary hazards.
- No tropical threat for Houston expected over the next 7-10 days, however we are keeping tabs on the Atlantic as noted on slides below.
- Active pattern looks to continue into the weekend with daily precip chances.



Radar/ NWS Alerts: 1:00 PM CT



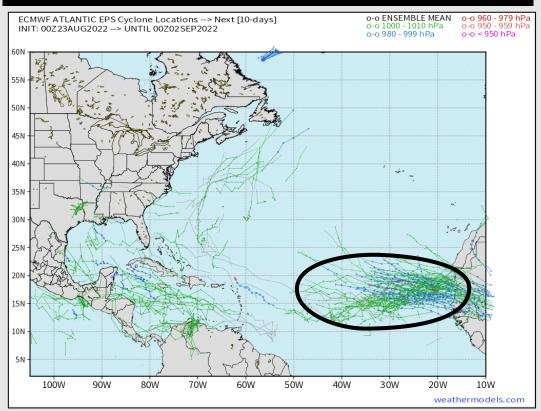
As always, please do not hesitate to reach out to us with any forecast questions via the chat option on the Weather Porthole or our on-call number, (317)-560-8122 press 1 for forecast questions.

Houston Pilots Extended Range Tropical Report





Various model tracks next 10 days



No tropical threat for Houston expected over the next 7 days, however there are some suggestions that the Atlantic may try and become a bit more active here over the next 1-2 weeks. Something we will be watching for any implications into early Sep.



Houston Pilots Visibility Report







Time							08-23- 2022 Tue 5pm	08-23- 2022 Tue : 6pm							08-24- 2022 Wed 1am		08-24- 2022 Wed 3am			08-24- 2022 Wed 2 6am					08-24- 2022 Wed 2 11am											08-24- 2022 Wed 10pm
Houston Pilots N - 610 Bridge	10.000	10.000	10.000	10.000	10.000	10.000	10.000	10.000	10.000	10.000	10.000	10.000	10.000	10.000	10.000	10.000	10.000	10.000	10.000	10.000	10.000	10.000	10.000	10.000	10.000	10.000	10.000	10.000	10.000	10.000	10.000	10.000	10.000	10.000	10.000 1	10.000
Houston Pilots M - Kinder 1	10.000	10.000	10.000	10.000	10.000	10.000	10.000	10.000	10.000	10.000	10.000	10.000	10.000	10.000	10.000	10.000	10.000	10.000	10.000	10.000	10.000	10.000	10.000	10.000	10.000	10.000	10.000	10.000	10.000	10.000	10.000	10.000	10.000	10.000	10.000	10.000
Houston Pilots L - Greens Bayou	10.000	10.000	10.000	10.000	10.000	10.000	10.000	10.000	10.000	10.000	10.000	10.000	10.000	10.000	10.000	10.000	10.000	10.000	10.000	10.000	10.000	10.000	10.000	10.000	10.000	10.000	10.000	10.000	10.000	10.000	10.000	10.000	10.000	10.000	10.000 1	10.000
Houston Pilots K - Shell Crude	10.000	10.000	10.000	10.000	10.000	10.000	10.000	10.000	10.000	10.000	10.000	10.000	10.000	10.000	10.000	10.000	10.000	10.000	10.000	10.000	10.000	10.000	10.000	10.000	10.000	10.000	10.000	10.000	10.000	10.000	10.000	10.000	10.000	10.000	10.000	10.000
Houston Pilots J - Lynchburg Ferries	10.000	10.000	10.000	10.000	10.000	10.000	10.000	10.000	10.000	10.000	10.000	10.000	10.000	10.000	10.000	10.000	10.000	10.000	10.000	10.000	10.000	10.000	10.000	10.000	10.000	10.000	8.988	10.000	10.000	10.000	10.000	10.000	10.000	10.000	10.000	10.000
Houston Pilots I - Exxon 3	10.000	10.000	10.000	10.000	10.000	10.000	10.000	10.000	10.000	10.000	10.000	10.000	10.000	10.000	10.000	10.000	10.000	10.000	10.000	10.000	10.000	10.000	10.000	10.000	10.000	10.000	8.988	10.000	10.000	10.000	10.000	10.000	10.000	10.000	10.000	10.000
Houston Pilots H - Morgans Point	10.000	10.000	10.000	10.000	10.000	10.000	10.000	10.000	10.000	10.000	10.000	10.000	10.000	10.000	10.000	10.000	10.000	10.000	10.000	10.000	10.000	10.000	10.000	10.000	10.000	10.000	8.988	10.000	10.000	10.000	10.000	10.000	10.000	10.000	10.000	10.000
Houston Pilots G - 75/76	10.000	10.000	10.000	10.000	10.000	10.000	10.000	10.000	10.000	10.000	10.000	10.000	10.000	10.000	10.000	10.000	10.000	10.000	10.000	10.000	10.000	10.000	10.000	10.000	10.000	10.000	8.988	10.000	10.000	10.000	10.000	10.000	10.000	10.000	10.000	10.000
Houston Pilots F - 63/64	10.000	10.000	10.000	10.000	10.000	10.000	10.000	10.000	10.000	10.000	10.000	10.000	10.000	10.000	10.000	10.000	10.000	10.000	10.000	10.000	10.000	10.000	10.000	10.000	10.000	10.000	10.000	10.000	10.000	10.000	10.000	10.000	10.000	10.000	10.000	10.000
Houston Pilots E - 51/52	10.000	10.000	10.000	10.000	10.000	10.000	10.000	10.000	10.000	10.000	10.000	10.000	10.000	10.000	10.000	10.000	10.000	10.000	10.000	10.000	10.000	10.000	10.000	10.000	10.000	10.000	10.000	10.000	10.000	10.000	10.000	10.000	10.000	10.000	10.000	10.000
Houston Pilots D - 37/38	10.000	10.000	10.000	10.000	10.000	10.000	10.000	10.000	10.000	10.000	10.000	10.000	10.000	10.000	10.000	10.000	10.000	10.000	10.000	10.000	10.000	10.000	10.000	10.000	10.000	10.000	10.000	10.000	10.000	10.000	10.000	10.000	10.000	10.000	10.000	10.000
Houston Pilots C - 25/26	10.000	10.000	10.000	10.000	10.000	10.000	10.000	10.000	10.000	10.000	10.000	10.000	10.000	10.000	10.000	10.000	10.000	10.000	10.000	10.000	10.000	10.000	10.000	10.000	10.000	10.000	10.000	10.000	10.000	10.000	10.000	10.000	10.000	10.000	10.000	10.000
Houston Pilots B - 11/12	10.000	10.000	10.000	10.000	10.000	10.000	10.000	10.000	10.000	10.000	10.000	10.000	10.000	10.000	10.000	10.000	10.000	10.000	10.000	10.000	10.000	10.000	10.000	10.000	10.000	10.000	10.000	10.000	10.000	10.000	10.000	10.000	10.000	10.000	10.000	10.000
Houston Pilots A - 1 & 2 Bravo	10.000	10.000	10.000	10.000	10.000	10.000	10.000	10.000	10.000	10.000	10.000	10.000	10.000	10.000	10.000	10.000	10.000	10.000	10.000	10.000	10.000	10.000	10.000	10.000	10.000	10.000	10.000	10.000	10.000	10.000	10.000	9.822	9.822	9.822	9.822	9.822

Houston Pilots Wind Report







Sustained wind 13 MPH

Gusts 18 MPH

Wind from the N

WS: 13

G:18

N

Time																																			08-24- 2022 Wed 2 9pm	
Houston Pilots N - 610 Bridge	WS: 5 G:12 WNW	WS: 4 G:13 W	WS: 7 G:12 WNW	WS: 6 G:11 WNW	WS: 7 G:12 W	WS: 6 G:10 WSW	WS: 6 G:8 WSW	WS: 5 G:8 SW	WS: 6 G:9 WSW	WS: 7 G:13 SW	WS: 10 G:19 SSW	WS: 7 G:17 SSW	WS: 6 G:14 WSW	WS: 2 G:9 W	WS: 2 G:10 S	WS: 3 G:6 SSW	WS: 2 G:6 WSW	WS: 2 G:6 WSW	WS: 3 G:6 WSW	WS: 2 G:6 SW	WS: 3 G:6 SW	WS: 3 G:7 WSW	WS: 6 G:10 WSW	WS: 6 G:11 WSW	WS: 6 G:12 WSW	WS: 6 G:12 W	WS: 7 G:14 W	WS: 6 G:13 WSW	WS: 5 G:13 WSW	WS: 5 G:11 SSW	WS: 5 G:12 SSE	WS: 5 G:11 S	WS: 5 G:10 S	WS: 4 G:9 S	WS: 4 G:8 SSW	WS: 3 G:7 SSW
Houston Pilots M - Kinder 1	WS: 5 G:12 WNW	WS: 4 G:14 W	WS: 6 G:12 WNW	WS: 6 G:11 WNW	WS: 6 G:12 WNW	WS: 6 G:9 WSW	WS: 5 G:8 SW	WS: 4 G:8 SSW	WS: 5 G:9 SW	WS: 7 G:13 SSW	WS: 10 G:20 SSW	WS: 7 G:17 SSW	WS: 6 G:15 SW	WS: 2 G:9 W	WS: 2 G:10 SSW	WS: 3 G:6 SSW	WS: 2 G:6 WSW	WS: 2 G:5 WSW	WS: 2 G:5 WSW	WS: 2 G:6 SW	WS: 3 G:6 SW	WS: 3 G:7 WSW	WS: 6 G:10 WSW	WS: 6 G:11 WSW	WS: 6 G:12 WSW	WS: 6 G:12 W	WS: 7 G:14 W	WS: 6 G:13 WSW	WS: 5 G:13 SW	WS: 5 G:12 S	WS: 6 G:12 SSE	WS: 5 G:11 S	WS: 5 G:10 S	WS: 4 G:8 SSW	WS: 4 G:8 SSW	WS: 3 G:7 SSW
Houston Pilots L - Greens Bayou	WS: 5 G:12 W	WS: 4 G:15 W	WS: 5 G:12 WNW	WS: 6 G:11 WNW	WS: 6 G:12 WNW	WS: 5 G:10 WSW	WS: 6 G:9 S	WS: 6 G:9 SE	WS: 4 G:8 SSE	WS: 7 G:14 S	WS: 10 G:21 SSW	WS: 7 G:18 SSW	WS: 6 G:16 SW	WS: 2 G:9 W	WS: 1 G:8 S	WS: 3 G:6 SSW	WS: 2 G:5 WSW	WS: 2 G:5 WSW	WS: 3 G:5 WSW	WS: 2 G:6 SW	WS: 3 G:6 SW	WS: 3 G:7 WSW	WS: 5 G:10 WSW	WS: 6 G:11 WSW	WS: 7 G:12 WSW	WS: 6 G:12 W	WS: 7 G:13 WSW	WS: 5 G:13 WSW	WS: 5 G:12 SW	WS: 5 G:12 SSE	WS: 6 G:12 S	WS: 5 G:11 S	WS: 6 G:10 S	WS: 4 G:8 SSW	WS: 3 G:8 SSW	WS: 3 G:7 SSW
Houston Pilots K - Shell Crude	WS: 5 G:13 W	WS: 4 G:15 W	WS: 4 G:12 NW	WS: 5 G:11 WNW	WS: 4 G:11 W	WS: 5 G:9 SW	WS: 6 G:9 SSE	WS: 6 G:9 SE	WS: 5 G:9 S	WS: 8 G:16 S	WS: 11 G:22 SSW	WS: 7 G:19 SSW	WS: 7 G:18 SSW	WS: 2 G:10 W	WS: 1 G:9 SSW	WS: 3 G:7 SSW	WS: 2 G:6 WSW	WS: 2 G:6 SW	WS: 3 G:5 WSW	WS: 2 G:6 SW	WS: 3 G:6 SW	WS: 4 G:7 WSW	WS: 5 G:10 WSW	WS: 6 G:11 WSW	WS: 7 G:12 WSW	WS: 6 G:12 WSW	WS: 7 G:13 W	WS: 5 G:13 WSW	WS: 5 G:12 SSW	WS: 6 G:12 SSE	WS: 6 G:12 S	WS: 6 G:11 S	WS: 6 G:10 S	WS: 4 G:8 SSW	WS: 3 G:8 SSW	WS: 3 G:8 SSW
Houston Pilots J - Lynchburg Ferries	WS: 6 G:14 W	WS: 5 G:15 W	WS: 4 G:13 WNW	WS: 5 G:12 WNW	WS: 5 G:11 W	WS: 5 G:10 SSW	WS: 8 G:11 SE	WS: 8 G:12 SE	WS: 6 G:9 SE	WS: 7 G:17 S	WS: 9 G:22 SSW	WS: 7 G:19 SSW	WS: 6 G:18 SW	WS: 3 G:9 WNW	WS: 1 G:8 W	WS: 4 G:8 SSW	WS: 3 G:7 WSW	WS: 3 G:6 SW	WS: 3 G:6 WSW	WS: 3 G:6 SW	WS: 4 G:7 SW	WS: 4 G:7 WSW	WS: 5 G:10 WSW	WS: 6 G:11 WSW	WS: 7 G:12 WSW	WS: 6 G:12 WSW	WS: 7 G:13 WSW	WS: 5 G:12 WSW	WS: 5 G:12 SSW	WS: 6 G:12 SSE	WS: 6 G:12 S	WS: 6 G:11 S	WS: 7 G:10 S	WS: 4 G:8 SSW	WS: 4 G:8 SSW	WS: 4 G:8 S
Houston Pilots I - Exxon 3	WS: 6 G:15 W	WS: 6 G:15 W	WS: 6 G:13 WNW	WS: 5 G:11 NW	WS: 5 G:9 SW	WS: 7 G:9 SSE	WS: 8 G:12 SE	WS: 8 G:13 SSE	WS: 7 G:12 SSE	WS: 8 G:20 S	WS: 11 G:24 SSW	WS: 7 G:18 SSW	WS: 8 G:20 SSW	WS: 4 G:12 W	WS: 1 G:10 WNW	WS: 4 G:9 SSW	WS: 4 G:8 SW	WS: 3 G:8 SW	WS: 4 G:8 WSW	WS: 3 G:8 WSW	WS: 4 G:8 SW	WS: 4 G:8 WSW	WS: 6 G:10 WSW	WS: 6 G:11 WSW	WS: 7 G:12 WSW	WS: 6 G:12 WSW	WS: 7 G:13 WSW	WS: 6 G:12 SW	WS: 6 G:12 SSW	WS: 7 G:12 SSE	WS: 7 G:12 S	WS: 7 G:11 S	WS: 6 G:10 S	WS: 5 G:8 SSW	WS: 4 G:8 SSW	WS: 4 G:8 S
Houston Pilots H - Morgans Point	WS: 8 G:16 W	WS: 7 G:14 W	WS: 6 G:11 WNW	WS: 5 G:10 WSW	WS: 7 G:9 SSE	WS: 9 G:11 SE	WS: 10 G:12 ESE	WS: 10 G:14 SSE	WS: 10 G:15 S	WS: 13 G:22 S	WS: 14 G:24 SSW	WS: 9 G:18 SSW	WS: 11 G:21 SSW	WS: 8 G:16 WSW	WS: 3 G:12 W	WS: 6 G:11 SSW	WS: 5 G:10 SW	WS: 5 G:10 SW	WS: 5 G:10 SW	WS: 5 G:9 SW	WS: 5 G:10 SW	WS: 5 G:9 WSW	WS: 6 G:11 WSW	WS: 6 G:11 WSW	WS: 7 G:12 WSW	WS: 6 G:12 WSW	WS: 7 G:12 WSW	WS: 6 G:13 SW	WS: 7 G:12 SSW	WS: 7 G:12 SSE	WS: 7 G:12 S	WS: 7 G:11 S	WS: 7 G:10 S	WS: 5 G:9 SSW	WS: 5 G:9 SSW	WS: 5 G:9 SSW
Houston Pilots G - 75/76	WS: 9 G:16 WNW	WS: 6 G:13 W	WS: 4 G:10 W	WS: 6 G:10 SE	WS: 9 G:10 ESE	WS: 11 G:11 SE	WS: 12 G:14 SE	WS: 13 G:15 S	WS: 13 G:18 S	WS: 18 G:23 S	WS: 17 G:24 SSW	WS: 13 G:19 SSW	WS: 14 G:21 SSW	WS: 12 G:19 SSW	WS: 8 G:15 WSW	WS: 8 G:13 SSW	WS: 7 G:13 SW	WS: 7 G:12 SW	WS: 7 G:12 SW	WS: 6 G:11 WSW	WS: 7 G:12 WSW	WS: 7 G:11 WSW	WS: 7 G:12 SW	WS: 7 G:11 WSW	WS: 7 G:12 WSW	WS: 6 G:11 WSW	WS: 7 G:12 WSW	WS: 6 G:12 SSW	WS: 7 G:12 SSW	WS: 7 G:11 SSE	WS: 8 G:12 S	WS: 8 G:12 S	WS: 7 G:11 SSW	WS: 7 G:10 SSW	WS: 6 G:10 SW	WS: 6 G:11 SSW
Houston Pilots F - 63/64	WS: 9 G:15 WNW	WS: 6 G:12 W	WS: 3 G:10 WNW	WS: 7 G:9 SE	WS: 9 G:9 ESE	WS: 10 G:11 SE	WS: 12 G:14 SSE	WS: 14 G:16 SSW	WS: 14 G:19 S	WS: 18 G:23 SSW	WS: 17 G:24 SSW	WS: 12 G:19 SSW	WS: 14 G:20 SSW	WS: 12 G:19 SSW	WS: 11 G:18 SW	WS: 9 G:14 SSW	WS: 8 G:13 SW	WS: 8 G:13 SW	WS: 8 G:13 SW	WS: 7 G:12 WSW	WS: 7 G:13 WSW	WS: 7 G:12 WSW	WS: 8 G:12 SW	WS: 7 G:12 WSW	WS: 7 G:12 WSW	WS: 6 G:11 WSW	WS: 7 G:12 WSW	WS: 7 G:12 SW	WS: 7 G:12 SSW	WS: 7 G:11 S	WS: 8 G:12 S	WS: 8 G:12 S	WS: 8 G:11 SSW	WS: 7 G:10 SSW	WS: 7 G:11 SW	WS: 7 G:11 SW
Houston Pilots E - 51/52	WS: 8 G:14 WNW	WS: 8 G:12 WNW	WS: 9 G:14 WSW	WS: 7 G:8 SE	WS: 8 G:8 SE	WS: 10 G:13 SSE	WS: 11 G:14 S	WS: 16 G:19 SSW	WS: 14 G:19 S	WS: 17 G:23 SSW	WS: 17 G:23 SSW	WS: 13 G:19 SSW	WS: 13 G:19 SSW	WS: 12 G:18 SSW	WS: 13 G:19 SSW	WS: 9 G:14 SSW	WS: 9 G:14 SW	WS: 9 G:14 SW	WS: 9 G:13 SW	WS: 8 G:13 WSW	WS: 8 G:13 WSW	WS: 8 G:13 WSW	WS: 8 G:12 WSW	WS: 8 G:12 WSW	WS: 7 G:12 WSW	WS: 6 G:11 SW	WS: 7 G:12 WSW	WS: 7 G:12 SW	WS: 7 G:12 SSW	WS: 7 G:12 S	WS: 8 G:12 S	WS: 8 G:12 SSW	WS: 8 G:12 SSW	WS: 7 G:11 SW	WS: 7 G:12 SW	WS: 7 G:11 SSW
Houston Pilots D - 37/38	WS: 8 G:13 W	WS: 9 G:12 WNW	WS: 19 G:22 SSW	WS: 6 G:8 SE	WS: 6 G:8 SE	WS: 11 G:13 S	WS: 12 G:16 SSW	WS: 16 G:19 SSW	WS: 14 G:18 SSW	WS: 16 G:22 SSW	WS: 17 G:22 SSW	WS: 13 G:19 SSW	WS: 13 G:18 SSW	WS: 12 G:17 SSW	WS: 13 G:18 SSW	WS: 10 G:15 SSW	WS: 10 G:14 SSW	WS: 9 G:14 SW	WS: 9 G:14 SW	WS: 9 G:14 SW	WS: 9 G:14 WSW	WS: 8 G:14 WSW	WS: 8 G:13 WSW	WS: 8 G:12 WSW	WS: 7 G:12 WSW	WS: 6 G:11 SW	WS: 7 G:12 SW	WS: 7 G:12 SW	WS: 7 G:12 S	WS: 8 G:12 S	WS: 8 G:12 SSW	WS: 8 G:12 SSW	WS: 8 G:12 SSW	WS: 8 G:11 SW	WS: 7 G:12 SW	WS: 7 G:12 SSW
Houston Pilots C - 25/26	WS: 9 G:14 W	WS: 8 G:11 W	WS: 20 G:26 SW	WS: 4 G:8 SE	WS: 6 G:9 SSE	WS: 10 G:13 S	WS: 13 G:17 SSW	WS: 13 G:17 SW	WS: 12 G:17 SSW	WS: 14 G:20 S	WS: 14 G:21 SSW	WS: 12 G:19 SSW	WS: 11 G:17 SSW	WS: 11 G:17 SSW	WS: 12 G:18 SSW	WS: 10 G:15 SSW	WS: 10 G:14 SSW	WS: 10 G:14 SW	WS: 9 G:14 SW	WS: 9 G:14 SW	WS: 9 G:14 WSW	WS: 9 G:14 SW	WS: 9 G:13 WSW	WS: 8 G:13 WSW	WS: 7 G:12 SW	WS: 7 G:12 SSW	WS: 7 G:12 SW	WS: 7 G:12 SW	WS: 7 G:12 S	WS: 8 G:12 S	WS: 8 G:12 SSW	WS: 8 G:12 SSW	WS: 8 G:12 SSW	WS: 7 G:11 SW	WS: 7 G:11 SW	WS: 7 G:11 SSW
Houston Pilots B - 11/12	WS: 9 G:14 WSW	WS: 10 G:12 WSW	WS: 18 G:25 WSW	WS: 2 G:7 S	WS: 6 G:9 S	WS: 10 G:13 S	WS: 14 G:18 SSW	WS: 12 G:16 SW	WS: 12 G:17 SSW	WS: 13 G:19 S	WS: 15 G:21 SSW	WS: 13 G:19 SSW	WS: 12 G:17 SSW	WS: 12 G:17 SSW	WS: 12 G:18 SSW	WS: 11 G:15 SSW	WS: 11 G:15 SSW	WS: 10 G:15 SSW	WS: 10 G:14 SW	WS: 10 G:14 SW	WS: 10 G:15 SW	WS: 9 G:14 SW	WS: 9 G:13 WSW	WS: 8 G:13 SW	WS: 8 G:12 WSW	WS: 7 G:12 SW	WS: 7 G:12 SW	WS: 7 G:12 SW	WS: 7 G:12 S	WS: 8 G:11 SSW	WS: 8 G:12 SSW	WS: 8 G:12 SSW	WS: 8 G:12 SSW	WS: 8 G:11 SW	WS: 7 G:11 SW	WS: 7 G:11 SSW
Houston Pilots A - 1 & 2 Bravo	WS: 9 G:15 WSW	WS: 18 G:19 SSW	WS: 15 G:20 WSW	WS: 8 G:10 NW	WS: 5 G:10 SSW	WS: 10 G:14 S	WS: 14 G:17 S	WS: 14 G:17 SSW	WS: 13 G:16 SSW	WS: 15 G:18 SSW	WS: 17 G:20 S	WS: 16 G:18 SSW	WS: 15 G:17 SSW	WS: 14 G:17 SSW	WS: 15 G:17 SSW	WS: 13 G:16 SSW	WS: 13 G:16 SSW	WS: 12 G:16 SSW	WS: 12 G:16 SW	WS: 11 G:16 SW	WS: 11 G:16 SW	WS: 11 G:15 SW	WS: 11 G:14 WSW	WS: 9 G:13 SW	WS: 9 G:12 WSW	WS: 8 G:12 SW	WS: 8 G:11 SSW	WS: 8 G:12 SSW	WS: 8 G:12 SSW	WS: 8 G:11 SSW	WS: 8 G:11 SSW	WS: 8 G:12 SSW	WS: 9 G:13 SSW	WS: 9 G:12 SW	WS: 8 G:12 SW	WS: 8 G:12 SSW

See slides below for official thoughts on winds.

Houston Pilots: Tue. 8/23/2022





Forecast Discussion

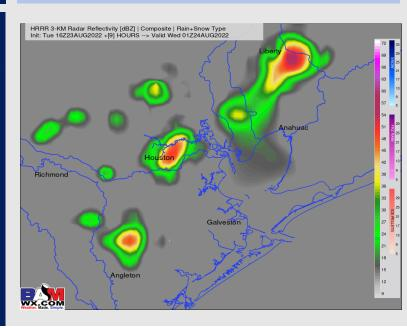
Precip: More hit and miss chances for showers and thunderstorms will continue this afternoon. Chances of seeing precip this PM around ~30% with several drier hours likely in between cells that will be in the area. Any pocket of precip holds the potential fore moderate to briefly heavy rain and lightning. Into the overnight hours, continued 20-30% chances will be possible of a few isolated cells.

Wind: Winds the rest of the day at the boarding station will be coming out of the SW / WSW at 8-13 MPH with gusts 13-18 MPH.

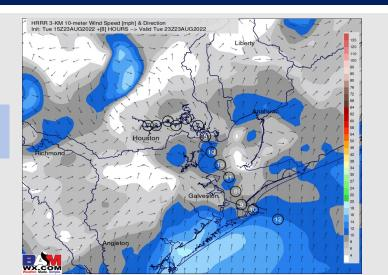
Temps: Lows tonight will be in the upper 70s to lower 80s for most of the overnight.

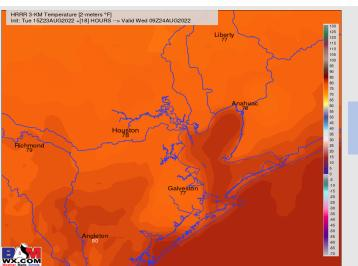
Visibility: Not anticipating fog concerns at this time, however anticipating reduced visibility in the PM will be possible under any heavier pockets of rain.

Precip Forecast: 7 PM CT



Wind Speed 7 PM CT





Lows Wed AM

Houston Pilots: Wed. 8/24/2022





Forecast Discussion

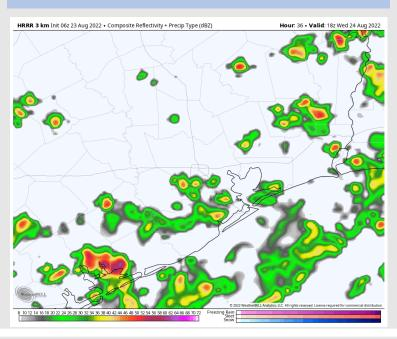
Precip: Scattered showers/storms continue throughout the day. There will continue to be breaks here and there between pockets of precipitation, however there looks to be better coverage of precip on Wednesday. Chances of seeing rain on the day 70%. Pockets of moderate to heavy rain will be possible with lightning.

Wind: Winds will generally be out of the SW at 8-13 MPH with gusts 13-18 MPH possible at the boarding station for much of the day. Pockets of precip may offer up slightly higher wind gusts of 20-25 MPH. Given the on/off nature of precip, winds will likely a vary a bit in speeds.

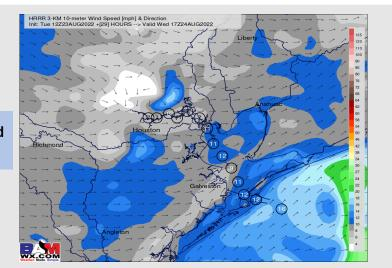
Temps: High temps Wednesday in the mid 80s F near the boarding station and in the upper 80s F / near 90 F at all other stations.

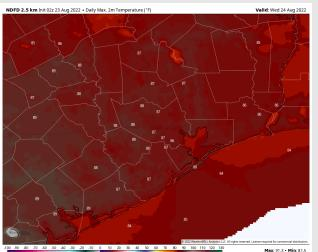
Visibility: Not anticipating fog concerns at this time.

Precip Forecast: 12 PM CT



Wind Speed 2 PM CT





High Temps WED

Houston Pilots: Thurs. 8/25/2022





Forecast Discussion

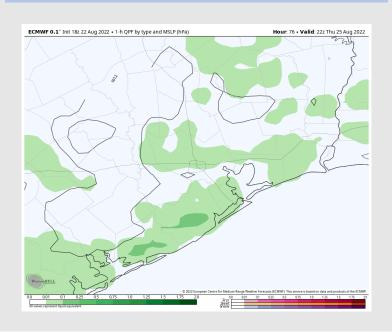
Precip: Scattered showers/storms continue throughout the day there is no particular timeframe that looks to hold drier hours vs. another.

Wind: Sustained winds in the AM out of the S/SW at 8-10 MPH. near the boarding point. Winds lighter north of the boarding point at 3-7 MPH. After 7AM, winds shift to out of the W at 5-7 MPH around the Houston Metro Area, with stronger winds near the boarding point at 9-14 MPH. After 12 PM, winds become more variable and decrease in speed to 3-7 MPH for all locations for the rest of the day.

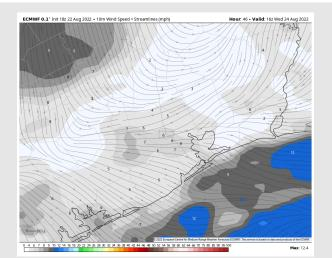
Temps: High temps Thursday in the mid 80s near the boarding point and upper 80s for all other stations.

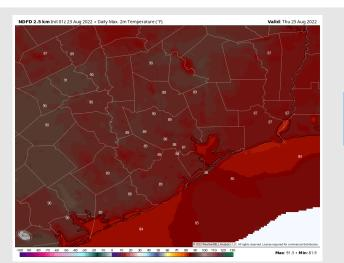
Visibility: Not anticipating fog concerns at this time.

Precip Forecast: 5 PM CT



Wind Speed 11 AM CT

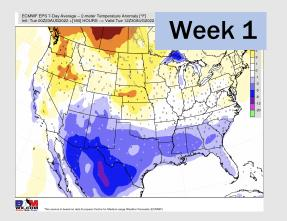


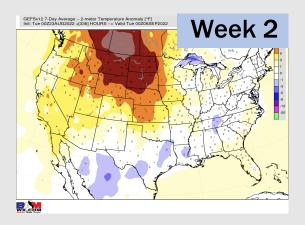


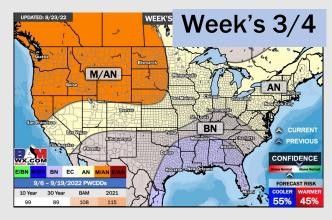
High Temps Thurs

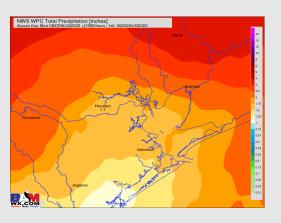
Houston Pilots: 8/23/22

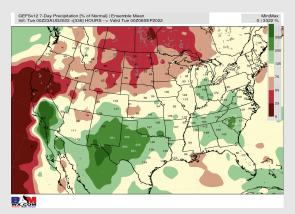














- Temperatures expected to be below normal this week. Increased rainfall chances as storms move through the area the next several days.
- > Week 2 likely features near normal temperatures and near normal precipitation.
- > The weeks 3/4 timeframe into mid September looks to feature below normal temperatures and above normal risks for precip.