Houston Pilots Forecast Package Houston Pilots

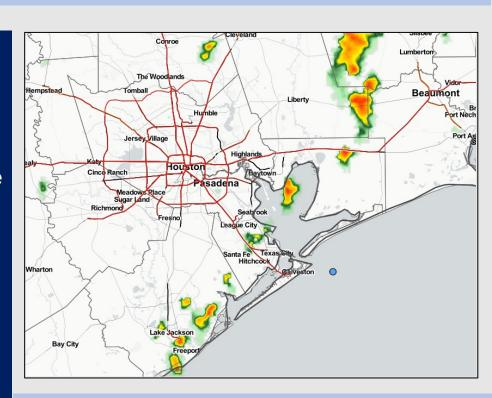
Updated: 1:30 PM CT

Monday, August 22, 2022

Forecaster: Vince Bryan

Weather Headlines

- Increasing hit or miss storm activity will continue the next few days. A stronger storm /wind gusts does remain possible as these develop.
- No tropical threat for Houston expected over the next 7-10 days.
- Biggest wind risks will be associated with storms moving through early this week.



Radar/ NWS Alerts: 1:30 PM CT



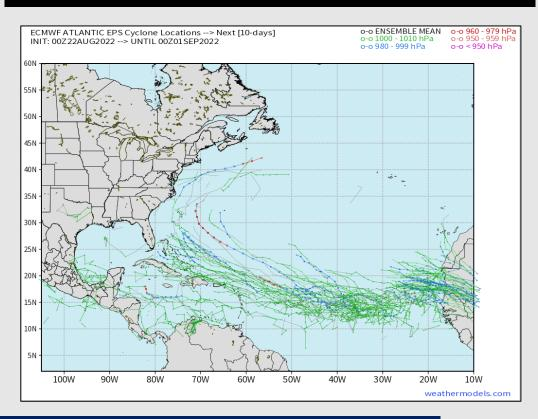
As always, please do not hesitate to reach out to us with any forecast questions via the chat option on the Weather Porthole or our on-call number, (317)-560-8122 press 1 for forecast questions.

Houston Pilots Extended Range Tropical Report





Various model tracks next 10 days



No tropical threat for Houston expected over the next 7-10+ days, however there are some suggestions that the Atlantic may try and become a bit more active here over the next 1-2 weeks. Something we will be watching for any implications into early Sep.



Houston Pilots Visibility Report







Time			08-22- 2022 Mon 12pm	08-22- 2022 Mon 1pm	08-22- 2022 Mon 2pm	08-22- 2022 Mon 3pm	08-22- 2022 Mon 4pm	08-22- 2022 Mon 5pm	08-22- 2022 Mon 6pm	08-22- 2022 Mon 7pm	08-22- 2022 Mon 8pm	08-22- 2022 Mon 9pm	08-22- 2022 Mon 10pm		08-23- 2022 Tue 12am	08-23- 2022 Tue 1am	08-23- 2022 Tue 2am	08-23- 2022 Tue 3am	08-23- 2022 Tue 4am		08-23- 2022 Tue 6am	08-23- 2022 Tue 7am	08-23- 2022 Tue 8am	08-23- 2022 Tue 9am			08-23- 2022 Tue 12pm	08-23- 2022 Tue 1pm	08-23- 2022 Tue 2pm	08-23- 2022 Tue 3pm	08-23- 2022 Tue 4pm	08-23- 2022 Tue 5pm		08-23- 2022 Tue 7pm	08-23- 2022 Tue 2 8pm	08-23- 2022 Tue 9pm
Houston Pilots N - 610 Bridge	10.000	10.000	10.000	10.000	10.000	10.000	10.000	10.000	10.000	10.000	10.000	10.000	10.000	10.000	10.000	10.000	10.000	10.000	10.000	10.000	10.000	10.000	10.000	10.000	6.964	8.988	8.988	10.000	10.000	10.000	10.000	10.000	10.000	8.629	7.954	8.988
Houston Pilots M - Kinder 1	10.000	10.000	10.000	10.000	10.000	10.000	10.000	10.000	10.000	10.000	10.000	10.000	10.000	10.000	10.000	10.000	10.000	10.000	10.000	10.000	10.000	10.000	10.000	10.000	8.256	8.770	9.781	10.000	10.000	10.000	10.000	10.000	10.000	7.954	7.462	8.770
Houston Pilots L - Greens Bayou	10.000	10.000	10.000	10.000	10.000	10.000	10.000	10.000	10.000	10.000	10.000	10.000	10.000	10.000	10.000	10.000	10.000	10.000	10.000	10.000	10.000	10.000	10.000	10.000	9.907	9.907	10.000	10.000	10.000	10.000	10.000	10.000	10.000	9.907	8.133	8.560
Houston Pilots K - Shell Crude	10.000	10.000	10.000	10.000	10.000	10.000	10.000	10.000	10.000	10.000	10.000	10.000	10.000	10.000	10.000	10.000	10.000	10.000	10.000	10.000	10.000	10.000	10.000	10.000	10.000	10.000	10.000	10.000	10.000	10.000	10.000	10.000	10.000	10.000	8.988	8.988
Houston Pilots J - Lynchburg Ferries	10.000	10.000	10.000	10.000	10.000	10.000	10.000	10.000	10.000	10.000	10.000	10.000	10.000	10.000	10.000	10.000	10.000	10.000	10.000	10.000	10.000	10.000	10.000	10.000	10.000	10.000	10.000	10.000	10.000	10.000	10.000	10.000	10.000	10.000	8.988	8.988
Houston Pilots I - Exxon 3	10.000	10.000	10.000	10.000	10.000	10.000	10.000	10.000	10.000	10.000	10.000	10.000	10.000	10.000	10.000	10.000	10.000	10.000	10.000	10.000	10.000	10.000	10.000	10.000	10.000	10.000	10.000	10.000	10.000	10.000	10.000	10.000	10.000	10.000	8.988	8.988
Houston Pilots H - Morgans Point	10.000	10.000	10.000	10.000	10.000	10.000	10.000	10.000	10.000	10.000	10.000	10.000	10.000	10.000	10.000	10.000	10.000	10.000	10.000	10.000	10.000	10.000	10.000	10.000	10.000	10.000	10.000	10.000	10.000	10.000	10.000	10.000	10.000	10.000	10.000	8.988
Houston Pilots G - 75/76	10.000	10.000	10.000	10.000	10.000	10.000	10.000	10.000	10.000	10.000	10.000	10.000	10.000	10.000	10.000	10.000	10.000	10.000	10.000	10.000	10.000	10.000	10.000	10.000	10.000	10.000	10.000	10.000	10.000	10.000	10.000	10.000	10.000	10.000	10.000	10.000
Houston Pilots F - 63/64	10.000	10.000	10.000	10.000	10.000	10.000	10.000	10.000	10.000	10.000	10.000	10.000	10.000	10.000	10.000	10.000	10.000	10.000	10.000	10.000	10.000	10.000	10.000	10.000	10.000	10.000	10.000	10.000	10.000	10.000	10.000	10.000	10.000	10.000	10.000 1	10.000
Houston Pilots E - 51/52	10.000	10.000	10.000	10.000	10.000	10.000	10.000	10.000	10.000	10.000	10.000	10.000	10.000	10.000	10.000	10.000	10.000	10.000	10.000	10.000	10.000	10.000	10.000	10.000	10.000	10.000	10.000	10.000	10.000	10.000	10.000	10.000	10.000	10.000	10.000 1	10.000
Houston Pilots D - 37/38	10.000	10.000	10.000	10.000	10.000	10.000	10.000	10.000	10.000	10.000	10.000	10.000	10.000	10.000	10.000	10.000	10.000	10.000	10.000	10.000	10.000	10.000	10.000	10.000	10.000	10.000	10.000	10.000	10.000	10.000	10.000	10.000	10.000	10.000	10.000 1	10.000
Houston Pilots C - 25/26	10.000	10.000	10.000	10.000	10.000	10.000	10.000	10.000	10.000	10.000	10.000	10.000	10.000	10.000	10.000	10.000	10.000	10.000	10.000	10.000	10.000	10.000	10.000	10.000	10.000	10.000	10.000	10.000	10.000	10.000	10.000	10.000	10.000	10.000	10.000 1	10.000
Houston Pilots B - 11/12	10.000	10.000	10.000	10.000	10.000	10.000	10.000	10.000	10.000	10.000	10.000	10.000	10.000	10.000	10.000	10.000	10.000	10.000	10.000	10.000	10.000	10.000	10.000	10.000	10.000	10.000	10.000	10.000	10.000	10.000	10.000	10.000	10.000	10.000	10.000 1	10.000
Houston Pilots A - 1 & 2 Bravo	10.000	10.000	10.000	10.000	10.000	10.000	10.000	10.000	10.000	10.000	10.000	10.000	10.000	10.000	10.000	10.000	10.000	10.000	10.000	10.000	10.000	10.000	10.000	10.000	10.000	10.000	10.000	10.000	10.000	10.000	10.000	10.000	10.000	10.000	10.000	10.000

Houston Pilots Wind Report







Sustained wind 13 MPH

Gusts 18 MPH

Wind from the N

Example

WS: 13

G:18

N

Time																																			08-23- 2022 Tue 8pm	
Houston Pilots N - 610 Bridge	WS: 11 G:18 SSW	WS: 11 G:17 SSW	WS: 10 G:16 SSW	WS: 10 G:16 SSW	WS: 10 G:15 SSW	WS: 10 G:15 SW	WS: 11 G:16 SW	WS: 9 G:13 SW	WS: 9 G:14 SSW	WS: 10 G:16 SSW	WS: 11 G:21 S	WS: 10 G:22 SSW	WS: 10 G:22 SSW	WS: 8 G:22 SSW	WS: 7 G:19 SW	WS: 4 G:9 S	WS: 4 G:8 S	WS: 3 G:7 S	WS: 3 G:7 SSW	WS: 3 G:7 S	WS: 3 G:7 SSW	WS: 4 G:8 SSW	WS: 4 G:9 SSW	WS: 6 G:11 SW	WS: 7 G:13 SW	WS: 7 G:13 WSW	WS: 6 G:12 WSW	WS: 6 G:13 WSW	WS: 6 G:13 WSW	WS: 5 G:13 SW	WS: 5 G:11 SSW	WS: 4 G:12 S	WS: 5 G:11 SSE	WS: 5 G:10 SSE	WS: 4 G:9 SE	WS: 4 G:9 SSE
Houston Pilots M - Kinder 1	WS: 11 G:18 SSW	WS: 11 G:18 SSW	WS: 10 G:16 SSW	WS: 10 G:16 SSW	WS: 9 G:15 SSW	WS: 10 G:14 SSW	WS: 11 G:15 SW	WS: 9 G:13 SW	WS: 10 G:15 SSW	WS: 10 G:17 S	WS: 11 G:21 S	WS: 10 G:22 SSW	WS: 10 G:22 SSW	WS: 9 G:23 SSW	WS: 7 G:19 SW	WS: 4 G:9 S	WS: 4 G:7 S	WS: 3 G:6 S	WS: 3 G:7 SSW	WS: 3 G:7 SSW	WS: 3 G:7 SSW	WS: 4 G:8 SSW	WS: 4 G:9 SSW	WS: 6 G:11 SW	WS: 7 G:13 SW	WS: 7 G:13 SW	WS: 6 G:12 WSW	WS: 6 G:13 WSW	WS: 6 G:12 WSW	WS: 5 G:12 SW	WS: 5 G:11 SSW	WS: 5 G:12 S	WS: 5 G:11 SSE	WS: 5 G:10 SSE	WS: 4 G:9 SE	WS: 4 G:9 SSE
Houston Pilots L - Greens Bayou	WS: 10 G:17 SSW	WS: 10 G:18 SSW	WS: 11 G:17 SSW	WS: 10 G:16 SSW	WS: 9 G:14 SSW	WS: 9 G:14 SSW	WS: 10 G:15 SW	WS: 8 G:13 SSW	WS: 9 G:15 SSW	WS: 9 G:16 S	WS: 10 G:20 S	WS: 10 G:21 S	WS: 10 G:22 SSW	WS: 8 G:22 SSW	WS: 7 G:19 SW	WS: 4 G:9 S	WS: 4 G:7 S	WS: 3 G:6 S	WS: 3 G:6 SSW	WS: 3 G:6 SSW	WS: 3 G:7 SSW	WS: 4 G:8 SSW	WS: 4 G:9 SSW	WS: 6 G:11 SW	WS: 7 G:13 SW	WS: 7 G:13 SW	WS: 7 G:13 WSW	WS: 7 G:13 WSW	WS: 5 G:12 WSW	WS: 5 G:12 SW	WS: 5 G:11 S	WS: 5 G:12 S	WS: 5 G:10 SSE	WS: 5 G:10 SSE	WS: 4 G:9 SE	WS: 4 G:9 SSE
Houston Pilots K - Shell Crude	WS: 10 G:16 SSW	WS: 10 G:17 SSW	WS: 11 G:17 SW	WS: 10 G:16 SW	WS: 9 G:14 SW	WS: 9 G:14 SSW	WS: 10 G:15 SSW	WS: 9 G:14 SSW	WS: 9 G:15 SSW	WS: 9 G:16 S	WS: 10 G:20 S	WS: 10 G:22 S	WS: 10 G:22 S	WS: 9 G:23 SSW	WS: 7 G:18 SW	WS: 4 G:9 S	WS: 4 G:8 S	WS: 3 G:7 S	WS: 3 G:7 SSW	WS: 3 G:7 SSW	WS: 3 G:7 SSW	WS: 4 G:8 SSW	WS: 4 G:9 SSW	WS: 6 G:11 SW	WS: 7 G:13 SW	WS: 7 G:13 WSW	WS: 7 G:13 WSW	WS: 6 G:13 WSW	WS: 5 G:12 WSW	WS: 5 G:11 SW	WS: 5 G:10 S	WS: 5 G:12 S	WS: 5 G:11 SSE	WS: 6 G:10 SSE	WS: 4 G:9 SSE	WS: 4 G:9 SSE
Houston Pilots J - Lynchburg Ferries	WS: 9 G:15 SSW	WS: 9 G:17 SSW	WS: 11 G:16 SSW	WS: 10 G:16 SW	WS: 8 G:13 SW	WS: 10 G:15 SSW	WS: 10 G:14 SSW	WS: 9 G:14 SSW	WS: 9 G:15 S	WS: 9 G:17 S	WS: 10 G:21 S	WS: 10 G:23 S	WS: 10 G:23 S	WS: 8 G:23 S	WS: 5 G:18 SW	WS: 5 G:10 S	WS: 5 G:9 S	WS: 4 G:8 S	WS: 4 G:7 SSW	WS: 4 G:7 SSW	WS: 4 G:8 SSW	WS: 4 G:8 SSW	WS: 4 G:9 SSW	WS: 6 G:11 SW	WS: 7 G:13 SW	WS: 7 G:13 SW	WS: 7 G:12 WSW	WS: 6 G:13 WSW	WS: 6 G:12 WSW	WS: 5 G:11 SW	WS: 6 G:11 S	WS: 6 G:12 S	WS: 6 G:11 SSE	WS: 6 G:10 SSE	WS: 4 G:9 SSE	WS: 5 G:9 SSE
Houston Pilots I - Exxon 3	WS: 9 G:16 SSW	WS: 10 G:17 SSW	WS: 11 G:16 SSW	WS: 11 G:16 SSW	WS: 9 G:14 SSW	WS: 11 G:17 S	WS: 12 G:17 S	WS: 12 G:18 S	WS: 11 G:17 S	WS: 12 G:20 S	WS: 12 G:23 S	WS: 12 G:25 S	WS: 11 G:24 S	WS: 9 G:24 S	WS: 6 G:18 SW	WS: 6 G:11 S	WS: 5 G:11 S	WS: 5 G:10 SSW	WS: 5 G:9 SSW	WS: 4 G:9 SSW	WS: 4 G:9 SSW	WS: 5 G:10 SSW	WS: 5 G:10 SW	WS: 6 G:12 SW	WS: 7 G:13 SW	WS: 7 G:13 SW	WS: 7 G:13 WSW	WS: 7 G:13 WSW	WS: 6 G:12 SW	WS: 6 G:11 SSW	WS: 6 G:11 S	WS: 6 G:12 SSE	WS: 6 G:11 SSE	WS: 6 G:10 SSE	WS: 5 G:9 SSE	WS: 5 G:9 SSE
Houston Pilots H - Morgans Point	WS: 10 G:17 SSW	WS: 12 G:18 S	WS: 12 G:17 S	WS: 12 G:17 S	WS: 11 G:16 S	WS: 13 G:19 S	WS: 14 G:20 S	WS: 14 G:21 S	WS: 13 G:20 S	WS: 15 G:23 S	WS: 15 G:24 S	WS: 14 G:25 S	WS: 14 G:25 S	WS: 12 G:24 S	WS: 9 G:20 SSW	WS: 7 G:14 S	WS: 7 G:13 S	WS: 7 G:12 SSW	WS: 6 G:12 SSW	WS: 6 G:11 SSW	WS: 6 G:11 SSW	WS: 6 G:12 SSW	WS: 6 G:12 SW	WS: 7 G:12 SW	WS: 7 G:13 SW	WS: 7 G:13 WSW	WS: 7 G:12 WSW	WS: 6 G:12 WSW	WS: 6 G:11 SW	WS: 6 G:11 S	WS: 6 G:11 S	WS: 6 G:11 SSE	WS: 6 G:11 SSE	WS: 6 G:10 SSE	WS: 5 G:10 SSE	WS: 6 G:10 SSE
Houston Pilots G - 75/76	WS: 12 G:17 SSW	WS: 12 G:19 S	WS: 13 G:18 S	WS: 13 G:18 S	WS: 14 G:19 S	WS: 16 G:21 S	WS: 16 G:23 S	WS: 16 G:23 S	WS: 16 G:22 S	WS: 17 G:24 S	WS: 18 G:25 S	WS: 17 G:25 S	WS: 18 G:26 S	WS: 17 G:25 S	WS: 13 G:22 SSW	WS: 10 G:16 S	WS: 9 G:15 S	WS: 9 G:14 SSW	WS: 9 G:14 SSW	WS: 8 G:14 SSW	WS: 8 G:13 SSW	WS: 8 G:14 SSW	WS: 8 G:14 SW	WS: 8 G:13 SW	WS: 8 G:14 SW	WS: 8 G:13 WSW	WS: 7 G:12 SW	WS: 6 G:11 WSW	WS: 6 G:11 SSW	WS: 6 G:10 S	WS: 6 G:10 S	WS: 6 G:10 SSE	WS: 6 G:11 SSE	WS: 7 G:11 SSE	WS: 7 G:11 SSE	WS: 7 G:12 S
Houston Pilots F - 63/64	WS: 13 G:18 SSW	WS: 13 G:19 S	WS: 14 G:20 S	WS: 14 G:20 S	WS: 15 G:21 S	WS: 17 G:22 S	WS: 17 G:23 S	WS: 17 G:23 S	WS: 16 G:22 S	WS: 17 G:23 S	WS: 19 G:25 S	WS: 18 G:24 S	WS: 19 G:26 S	WS: 18 G:26 S	WS: 15 G:22 SSW	WS: 11 G:17 S	WS: 11 G:16 S	WS: 10 G:16 S	WS: 10 G:16 SSW	WS: 10 G:15 SSW	WS: 9 G:15 SSW	WS: 9 G:15 SSW	WS: 9 G:14 SW	WS: 9 G:14 SW	WS: 9 G:14 SW	WS: 8 G:13 WSW	WS: 7 G:12 SW	WS: 6 G:11 WSW	WS: 6 G:11 SSW	WS: 7 G:10 S	WS: 6 G:11 S	WS: 6 G:11 S	WS: 7 G:11 SSE	WS: 7 G:11 SSE	WS: 7 G:12 S	WS: 7 G:13 S
Houston Pilots E - 51/52	WS: 14 G:20 SSW	WS: 15 G:20 S	WS: 17 G:22 SSW	WS: 16 G:21 S	WS: 17 G:22 S	WS: 18 G:23 S	WS: 19 G:24 S	WS: 19 G:24 S	WS: 17 G:23 S	WS: 18 G:23 S	WS: 19 G:25 S	WS: 18 G:24 S	WS: 19 G:25 S	WS: 19 G:26 S	WS: 16 G:23 SSW	WS: 12 G:17 S	WS: 12 G:17 S	WS: 11 G:16 S	WS: 11 G:16 SSW	WS: 10 G:16 SSW	WS: 10 G:15 SSW	WS: 10 G:16 SSW	WS: 10 G:15 SSW	WS: 9 G:14 SW	WS: 9 G:14 SW	WS: 8 G:14 WSW	WS: 8 G:13 SW	WS: 7 G:11 SW	WS: 7 G:11 SW	WS: 7 G:11 SSW	WS: 7 G:11 S	WS: 7 G:11 S	WS: 7 G:11 SSE	WS: 7 G:11 SSE	WS: 8 G:13 S	WS: 8 G:13 S
Houston Pilots D - 37/38	WS: 15 G:21 SSW	WS: 16 G:22 SSW	WS: 18 G:23 SSW	WS: 17 G:22 S	WS: 17 G:22 S	WS: 18 G:23 S	WS: 19 G:24 S	WS: 19 G:24 S	WS: 18 G:23 SSW	WS: 18 G:23 S	WS: 18 G:24 S	WS: 18 G:24 S	WS: 18 G:24 S	WS: 18 G:26 S	WS: 16 G:23 SSW	WS: 13 G:17 S	WS: 12 G:17 S	WS: 12 G:17 S	WS: 12 G:16 SSW	WS: 11 G:16 SSW	WS: 11 G:16 SSW	WS: 11 G:16 SSW	WS: 10 G:15 SSW	WS: 10 G:15 SW	WS: 10 G:15 SW	WS: 9 G:14 WSW	WS: 9 G:14 SW	WS: 8 G:13 SW	WS: 7 G:12 SSW	WS: 7 G:11 SSW	WS: 7 G:11 SSW	WS: 7 G:11 S	WS: 7 G:11 S	WS: 8 G:12 S	WS: 8 G:13 S	WS: 8 G:13 S
Houston Pilots C - 25/26	WS: 14 G:20 SSW	WS: 15 G:22 SSW	WS: 16 G:22 SSW	WS: 16 G:21 SSW	WS: 17 G:22 S	WS: 17 G:23 SSW	WS: 17 G:23 S	WS: 17 G:23 S	WS: 17 G:23 SSW	WS: 16 G:23 S	WS: 15 G:22 S	WS: 16 G:23 S	WS: 16 G:23 S	WS: 17 G:25 S	WS: 15 G:23 SSW	WS: 13 G:17 S	WS: 12 G:17 S	WS: 12 G:17 S	WS: 12 G:16 SSW	WS: 12 G:16 SSW	WS: 11 G:16 SSW	WS: 12 G:16 SW	WS: 11 G:16 SSW	WS: 11 G:15 SW	WS: 10 G:15 SW	WS: 10 G:15 SW	WS: 9 G:14 WSW	WS: 9 G:13 SW	WS: 8 G:13 SW	WS: 8 G:12 SSW	WS: 7 G:12 SSW	WS: 7 G:12 S	WS: 7 G:12 S	WS: 8 G:12 S	WS: 8 G:13 S	WS: 8 G:13 S
Houston Pilots B - 11/12	WS: 13 G:20 SSW	WS: 15 G:22 SSW	WS: 14 G:21 SSW	WS: 15 G:21 SSW	WS: 16 G:22 SSW	WS: 17 G:23 SSW	WS: 17 G:23 S	WS: 17 G:23 SSW	WS: 17 G:23 SSW	WS: 16 G:23 S	WS: 16 G:22 S	WS: 16 G:23 S	WS: 16 G:22 S	WS: 18 G:25 S	WS: 16 G:23 SSW	WS: 13 G:17 S	WS: 13 G:17 S	WS: 13 G:17 S	WS: 13 G:16 S	WS: 12 G:17 SSW	WS: 12 G:17 SSW	WS: 12 G:17 SW	WS: 12 G:16 SSW	WS: 11 G:16 SSW	WS: 10 G:15 SW	WS: 10 G:15 SW	WS: 9 G:14 WSW	WS: 9 G:14 SW	WS: 8 G:13 SW	WS: 8 G:13 SSW	WS: 8 G:12 SW	WS: 7 G:12 SSW	WS: 8 G:12 S	WS: 8 G:12 S	WS: 8 G:13 S	WS: 8 G:13 S
Houston Pilots A - 1 & 2 Bravo	WS: 14 G:20 SSW	WS: 16 G:21 SSW	WS: 14 G:20 SSW	WS: 15 G:19 SSW	WS: 16 G:20 SSW	WS: 17 G:21 SSW	WS: 17 G:22 SSW	WS: 17 G:23 SSW	WS: 17 G:22 SSW	WS: 17 G:21 S	WS: 19 G:22 S	WS: 18 G:22 S	WS: 19 G:22 S	WS: 20 G:25 S	WS: 19 G:23 S	WS: 15 G:18 S	WS: 14 G:18 S	WS: 14 G:18 S	WS: 14 G:17 S	WS: 14 G:17 SSW	WS: 14 G:18 SSW	WS: 14 G:18 SSW	WS: 13 G:17 SSW	WS: 12 G:16 SSW	WS: 11 G:15 SW	WS: 11 G:15 SW	WS: 10 G:15 WSW	WS: 10 G:14 WSW	WS: 9 G:13 WSW	WS: 8 G:12 SW	WS: 8 G:12 SW	WS: 8 G:12 SSW	WS: 8 G:11 S	WS: 8 G:12 S	WS: 9 G:14 S	WS: 10 G:14 S

See slides below for official thoughts on winds.

Houston Pilots: Mon. 8/22/2022





Forecast Discussion

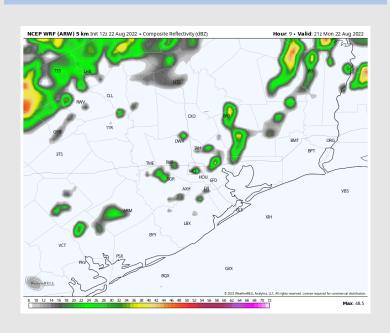
Precip: Continuing to favor hit and miss scattered 30% rain chances through late afternoon. By early evening (6-7 PM), scattered chances look to slowly lift north of most stations and lead to a mainly quieter evening.

Wind: Sustained winds the rest of the day are expected to sit 13-18 MPH with gusts occasionally reaching 18-23 MPH for the boarding station. Wind direction will primarily be out of the S/SSW for the evening and overnight hours. Winds closer to the 610 bridge likely sit 10-15 MPH sustained.

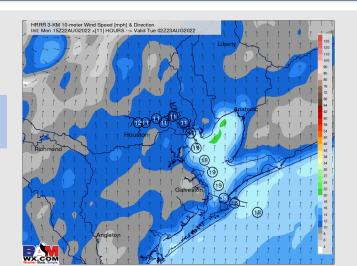
Temps: Lows drop back into the lower to mid 80s for all stations.

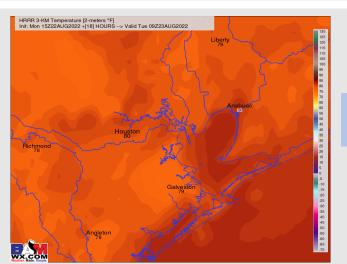
Visibility: Not anticipating fog concerns at this time.

Precip Forecast: 5 PM CT



Wind Speed 11 PM CT





Low Temps Tue AM

Houston Pilots: Tue. 8/23/2022





Forecast Discussion

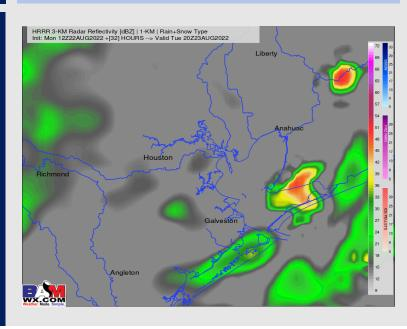
Precip: Expecting scattered showers/thunderstorms to move in beginning around 1-3 AM at 40-50% coverage and linger in the area into the mid morning. Around 10-11 AM, slightly more widespread coverage (60% chances) moves in from the NW and continues through the afternoon with coverage decreasing by ~5-6 PM. There will be drier hours embedded between waves in the late AM & PM hours. Biggest risks will be locally heavy rainfall and lightning.

Wind: Sustained winds at the boarding station are 13-18 MPH out of the S/SSW Tuesday AM, until 6AM when winds begin to veer out of the SW. Winds north of Morgan's Point 5-10 MPH before increasing into the afternoon hours with precip to 10-15 MPH. A few gusts of 20-25+ MPH will be possible under heavier cells, but widespread wind gusts are not favored at this time.

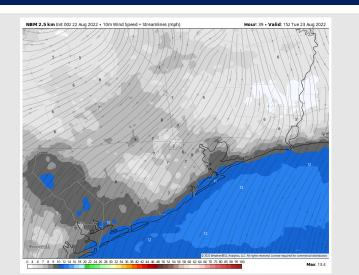
Temps: High temps in the mid to upper 80s F for all stations.

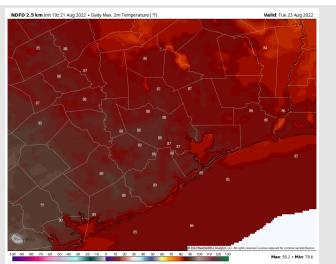
Visibility: Not anticipating fog concerns at this time, however anticipating reduced visibility in the PM as stronger storms move through.

Precip Forecast: 4 PM CT



Wind Speed 10 AM CT





High Temps TUE

Houston Pilots: Wed. 8/24/2022





Forecast Discussion

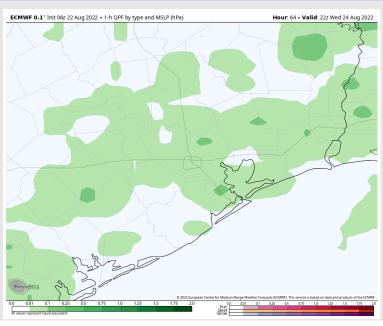
Precip: Scattered showers/storms continue throughout the day. At this distance, there is no particular timeframe that looks to hold drier hours vs. another.

Wind: Sustained winds out of the WSW in the AM 8-13 MPH in the early AM. After 8AM, winds will veer from the NW still at 8-13 MPH. Around 11 AM winds calm 3-8 MPH still out of the NW. At ~3PM, winds begin to veer from the SW. Wind gusts up to 25 MPH under stronger storms.

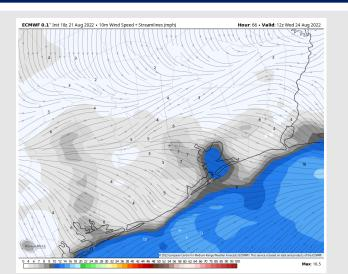
Temps: High temps Wednesday in the mid 80s F near the boarding station and in the upper 80s F / near 90 F at all other stations.

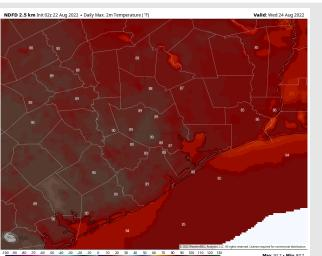
Visibility: Not anticipating fog concerns at this time.

Precip Forecast: 5 PM CT



Wind Speed 7 AM CT

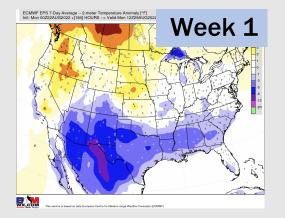


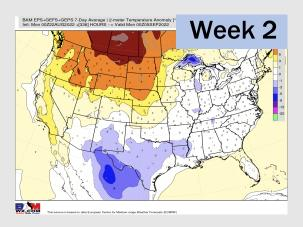


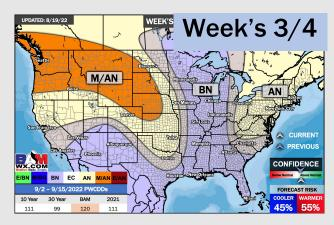
High Temps WED

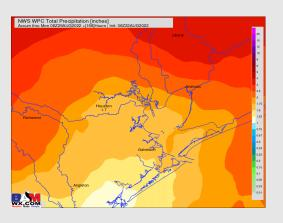
Houston Pilots: 8/22/22

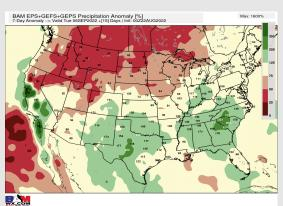


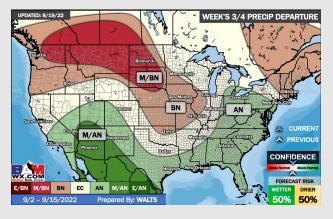












- > Temperatures expected to be below normal this week. Increased rainfall chances as storms move through the area the next several days.
- > Week 2 likely features near normal temperatures and near normal precipitation.
- > The weeks 3/4 timeframe into mid September looks to feature below normal temperatures and above normal risks for precip.