Houston Pilots Forecast Package

Updated: 5:30 AM CT Wednesday, June 1, 2022

Forecaster: Vince Bryan

Weather Headlines

- Not seeing a fog threat over at least the next several days.
- Minor chances over the next few days with the possibility of some scattered storms Thu as a boundary moves through.
- No tropical threats being noted in the forecast for the HOU area. There is an area of interest we are watching – however this will be well East of E TX and not be a concern for the area.



Houston Pilots

Radar/ NWS Alerts: 5:30 AM CT



As always, please do not hesitate to reach out to us with any forecast questions via the chat option on the Weather Porthole or our on-call number, (317)-560-8122 press 1 for forecast questions.

Houston Pilots Visibility Report





								_																_					_				_		_	
Time	06-01- 2022 Wed : 4am	06-01- 2022 Wed 3 5am	06-01- 2022 Wed : 6am	06-01- 2022 Wed 7am	06-01- 2022 Wed 8am	06-01- 2022 Wed 9am	06-01- 2022 Wed 10am	06-01- 2022 Wed 11am	06-01- 2022 Wed 12pm	06-01- 2022 Wed 1pm	06-01- 2022 Wed 2pm	06-01- 2022 Wed 3pm	06-01- 2022 Wed 4pm	06-01- 2022 Wed 5pm	06-01- 2022 Wed 6pm	06-01- 2022 Wed 7pm	06-01- 2022 Wed 8pm	06-01- 2022 Wed 9pm	06-01- 2022 Wed 10pm	06-01- 2022 Wed 11pm	06-02- 2022 Thu 12am	06-02- 2022 Thu 1am	06-02- 2022 Thu 2am	06-02- 2022 Thu 3am	06-02- 2022 Thu 4am	06-02- 2022 Thu 5am	06-02- 2022 Thu 6am	06-02- 2022 Thu 7am	06-02- 2022 Thu 8am	06-02- 2022 Thu 9am	06-02- 2022 Thu 10am	06-02- 2022 Thu 2 11am	06-02- 2022 Thu 3 12pm	06-02- 2022 Thu 1pm	06-02- 2022 Thu 2 2pm	06-02- 2022 Thu 3pm
Houston Pilots N - 610 Bridge	9.940	9.685	9.737	9.525	10.000	10.000	10.000	10.000	10.000	10.000	10.000	10.000	10.000	10.000	10.000	10.000	10.000	10.000	10.000	10.000	10.000	10.000	10.000	10.000	8.988	6.964	6.964	4.931	6.964	10.000	10.000	10.000	10.000	10.000	10.000 ²	10.000
Houston Pilots M - Kinder 1	10.000	9.685	9.982	9.923	10.000	10.000	10.000	10.000	10.000	10.000	10.000	10.000	10.000	10.000	10.000	10.000	10.000	10.000	10.000	10.000	10.000	10.000	10.000	10.000	8.988	7.462	7.462	5.996	7.462	10.000	10.000	10.000	10.000	10.000	10.000	10.000
Houston Pilots L - Greens Bayou	10.000	9.685	9.982	10.000	10.000	10.000	10.000	10.000	10.000	10.000	10.000	10.000	10.000	10.000	10.000	10.000	10.000	10.000	10.000	10.000	10.000	10.000	10.000	10.000	8.988	8.133	8.133	7.312	8.133	10.000	10.000	10.000	10.000	10.000	10.000	10.000
Houston Pilots K - Shell Crude	10.000	10.000	9.974	10.000	10.000	10.000	10.000	10.000	10.000	10.000	10.000	10.000	10.000	10.000	10.000	10.000	10.000	10.000	10.000	10.000	10.000	10.000	10.000	10.000	9.274	9.635	9.635	9.274	10.000	10.000	10.000	10.000	10.000	10.000	10.000	10.000
Houston Pilots J - Lynchburg Ferries	10.000	10.000	10.000	10.000	10.000	10.000	10.000	10.000	10.000	10.000	10.000	10.000	10.000	10.000	10.000	10.000	10.000	10.000	10.000	10.000	10.000	10.000	10.000	10.000	9.274	10.000	10.000	9.434	10.000	10.000	10.000	10.000	10.000	10.000	10.000	10.000
Houston Pilots I - Exxon 3	10.000	10.000	10.000	10.000	10.000	10.000	10.000	10.000	10.000	10.000	10.000	10.000	10.000	10.000	10.000	10.000	10.000	10.000	10.000	10.000	10.000	10.000	10.000	10.000	10.000	10.000	10.000	10.000	10.000	10.000	10.000	10.000	10.000	10.000	10.000	10.000
Houston Pilots H - Morgans Point	10.000	10.000	10.000	10.000	10.000	10.000	10.000	10.000	10.000	10.000	10.000	10.000	10.000	10.000	10.000	10.000	10.000	10.000	10.000	10.000	10.000	10.000	10.000	10.000	10.000	10.000	10.000	10.000	10.000	10.000	10.000	10.000	10.000	10.000	10.000	10.000
Houston Pilots G - 75/76	10.000	10.000	10.000	10.000	10.000	10.000	10.000	10.000	10.000	10.000	10.000	10.000	10.000	10.000	10.000	10.000	10.000	10.000	10.000	10.000	10.000	10.000	10.000	10.000	10.000	10.000	10.000	10.000	10.000	10.000	10.000	10.000	10.000	10.000	10.000	10.000
Houston Pilots F - 63/64	10.000	10.000	10.000	10.000	10.000	10.000	10.000	10.000	10.000	10.000	10.000	10.000	10.000	10.000	10.000	10.000	10.000	10.000	10.000	10.000	10.000	10.000	10.000	10.000	10.000	10.000	10.000	10.000	10.000	10.000	10.000	10.000	10.000	10.000	10.000	10.000
Houston Pilots E - 51/52	10.000	10.000	10.000	10.000	10.000	10.000	10.000	10.000	10.000	10.000	10.000	10.000	10.000	10.000	10.000	10.000	10.000	10.000	10.000	10.000	10.000	10.000	10.000	10.000	10.000	10.000	10.000	10.000	10.000	10.000	10.000	10.000	10.000	10.000	10.000	10.000
Houston Pilots D - 37/38	10.000	10.000	10.000	10.000	10.000	10.000	10.000	10.000	10.000	10.000	10.000	10.000	10.000	10.000	10.000	10.000	10.000	10.000	10.000	10.000	10.000	10.000	10.000	10.000	10.000	10.000	10.000	10.000	10.000	10.000	10.000	10.000	10.000	10.000	10.000	10.000
Houston Pilots C - 25/26	10.000	10.000	10.000	10.000	10.000	10.000	10.000	10.000	10.000	10.000	10.000	10.000	10.000	10.000	10.000	10.000	10.000	10.000	10.000	10.000	10.000	10.000	10.000	10.000	10.000	10.000	10.000	10.000	10.000	10.000	10.000	10.000	10.000	10.000	10.000	10.000
Houston Pilots B - 11/12	10.000	10.000	10.000	10.000	10.000	10.000	10.000	10.000	10.000	10.000	10.000	10.000	10.000	10.000	10.000	10.000	10.000	10.000	10.000	10.000	10.000	10.000	10.000	10.000	10.000	10.000	10.000	10.000	10.000	10.000	10.000	10.000	10.000	10.000	10.000	10.000
Houston Pilots A - 1 & 2 Bravo	10.000	10.000	10.000	10.000	10.000	10.000	10.000	10.000	10.000	10.000	10.000	10.000	10.000	10.000	10.000	10.000	10.000	10.000	10.000	10.000	10.000	10.000	10.000	10.000	10.000	10.000	10.000	10.000	10.000	10.000	10.000	10.000	10.000	10.000	10.000	10.000
																																_		_	_	

Houston Pilots Wind Report

WX.C			
		Example	
Sustained wind 13 MPH			
Gusts 18 MPH		WS: 13 G:18	
Wind from the N	→	N	

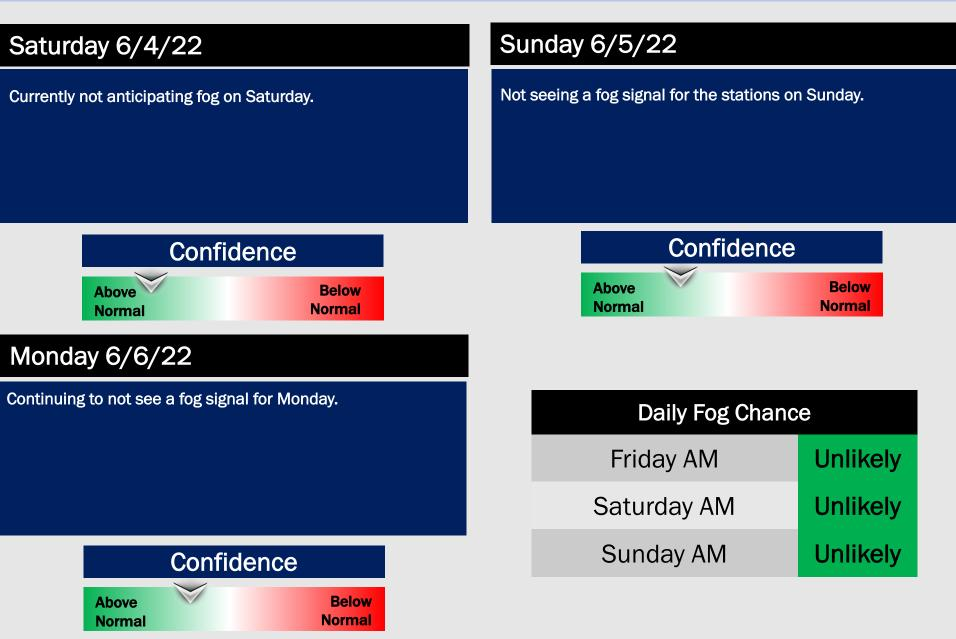
Confide	ence
Above	Below
Normal	Normal

Time		06-01- 2022 Wed 5am			06-01- 2022 Wed 8am																														06-02- 2022 Thu 2pm	
Houston Pilots N - 610 Bridge	WS: 3 G:13 SSE	WS: 5 G:14 SE	WS: 4 G:11 SSE	WS: 5 G:14 SE	WS: 7 G:17 SSE	WS: 9 G:16 SSE	WS: 9 G:14 SE	WS: 9 G:13 SSE	WS: 9 G:13 SE	WS: 8 G:13 SSE	WS: 7 G:12 SE	WS: 8 G:12 SE	WS: 9 G:12 SE	WS: 9 G:13 SE	WS: 10 G:14 SE	WS: 11 G:14 SSE	WS: 9 G:13 SSE	WS: 8 G:12 SSE	WS: 7 G:11 SSE	WS: 5 G:9 SSE	WS: 4 G:7 SSE	WS: 3 G:6 SSE	WS: 2 G:5 SSE	WS: 2 G:5 S	WS: 2 G:3 SSW	WS: 1 G:2 S	WS: 1 G:2 SW	WS: 2 G:2 W	WS: 2 G:3 WNW	WS: 4 G:5 NW	WS: 4 G:6 NW	WS: 5 G:7 NNW	WS: 4 G:7 NNW	WS: 5 G:9 S	WS: 4 G:9 SSW	WS: 4 G:10 E
Houston Pilots M - Kinder 1	WS: 3 G:13 SSE	WS: 5 G:14 SSE	WS: 4 G:11 SSE	WS: 5 G:14 SE	WS: 6 G:17 SSE	WS: 8 G:16 SSE	WS: 9 G:14 SSE	WS: 10 G:14 SSE	WS: 9 G:13 SE	WS: 7 G:12 SSE	WS: 7 G:12 SE	WS: 9 G:12 SE	WS: 9 G:13 SE	WS: 10 G:13 SE	WS: 10 G:14 SE	WS: 11 G:14 SSE	WS: 9 G:13 SSE	WS: 8 G:12 SSE	WS: 7 G:11 SSE	WS: 5 G:9 SSE	WS: 4 G:7 SSE	WS: 3 G:6 SSE	WS: 2 G:5 SSE	WS: 2 G:5 S	WS: 2 G:3 SSW	WS: 1 G:2 S	WS: 1 G:2 SW	WS: 1 G:2 W	WS: 2 G:3 WNW	WS: 4 G:5 NW	WS: 4 G:6 NW	WS: 5 G:7 NNW	WS: 4 G:7 NNW	WS: 5 G:9 SSE	WS: 4 G:9 SSW	WS: 5 G:11 NE
Houston Pilots L - Greens Bayou	WS: 4 G:15 SSE	WS: 5 G:15 S	WS: 3 G:10 S	WS: 5 G:17 SE	WS: 6 G:18 SSE	WS: 7 G:15 SSE	WS: 9 G:14 SSE	WS: 11 G:15 SSE	WS: 9 G:14 SSE	WS: 8 G:13 SSE	WS: 9 G:13 SE	WS: 10 G:14 SE	WS: 10 G:13 SE	WS: 10 G:14 SE	WS: 11 G:15 SE	WS: 11 G:14 SE	WS: 9 G:12 SSE	WS: 8 G:12 SSE	WS: 7 G:10 SSE	WS: 5 G:9 SSE	WS: 4 G:7 SSE	WS: 3 G:6 SSE	WS: 2 G:5 S	WS: 2 G:5 S	WS: 2 G:3 SSW	WS: 1 G:2 S	WS: 1 G:2 SSW	WS: 1 G:2 WNW	WS: 2 G:3 WNW	WS: 4 G:5 NW	WS: 4 G:6 NW	WS: 5 G:7 NNW	WS: 4 G:7 N	WS: 5 G:8 SE	WS: 4 G:9 S	WS: 5 G:11 E
Houston Pilots K - Shell Crude	WS: 4 G:16 SSE	WS: 4 G:16 S	WS: 3 G:12 S	WS: 6 G:17 SSE	WS: 6 G:18 SSE	WS: 8 G:15 SSE	WS: 9 G:14 SSE	WS: 12 G:16 SSE	WS: 9 G:13 SSE	WS: 9 G:14 SE	WS: 10 G:14 SE	WS: 11 G:15 SE	WS: 11 G:14 SE	WS: 11 G:14 SE	WS: 11 G:16 SE	WS: 11 G:14 SSE	WS: 9 G:12 SSE	WS: 8 G:12 SSE	WS: 7 G:10 SSE	WS: 5 G:9 SSE	WS: 4 G:7 SSE	WS: 3 G:6 SSE	WS: 3 G:5 S	WS: 2 G:5 S	WS: 2 G:3 SSW	WS: 1 G:3 SSW	WS: 1 G:2 SW	WS: 1 G:2 WNW	WS: 2 G:3 NW	WS: 4 G:5 NW	WS: 4 G:6 NW	WS: 5 G:6 NNW	WS: 4 G:6 N	WS: 5 G:8 ENE	WS: 4 G:9 E	WS: 6 G:11 SE
Houston Pilots J - Lynchburg Ferries	WS: 4 G:17 SSE	WS: 4 G:17 S	WS: 3 G:13 S	WS: 4 G:17 SSE	WS: 7 G:17 SSE	WS: 9 G:15 SSE	WS: 9 G:14 SSE	WS: 12 G:17 SSE	WS: 10 G:14 SSE	WS: 10 G:15 SSE	WS: 10 G:14 SE	WS: 12 G:15 SE	WS: 11 G:14 SSE	WS: 11 G:15 SE	WS: 12 G:16 SSE	WS: 12 G:15 SSE	WS: 10 G:13 SSE	WS: 8 G:12 SSE	WS: 7 G:11 SSE	WS: 6 G:9 SSE	WS: 5 G:8 SSE	WS: 4 G:7 S	WS: 3 G:5 S	WS: 3 G:5 S	WS: 3 G:4 SSW	WS: 2 G:3 SSW	WS: 1 G:2 SW	WS: 2 G:3 WNW	WS: 2 G:4 NW	WS: 4 G:5 NW	WS: 4 G:6 NW	WS: 5 G:6 NNW	WS: 4 G:6 N	WS: 5 G:8 SSE	WS: 5 G:9 E	WS: 6 G:11 W
Houston Pilots I - Exxon 3	WS: 5 G:17 SSE	WS: 6 G:19 S	WS: 5 G:16 SSE	WS: 5 G:16 S	WS: 8 G:17 SSE	WS: 10 G:16 SSE	WS: 10 G:14 SSE	WS: 12 G:16 SSE	WS: 11 G:14 SSE	WS: 12 G:16 SSE	WS: 12 G:15 SSE	WS: 12 G:16 SSE	WS: 12 G:15 SSE	WS: 12 G:16 SSE	WS: 12 G:16 SSE	WS: 12 G:15 SSE	WS: 10 G:13 SSE	WS: 9 G:13 SSE	WS: 8 G:12 SSE	WS: 7 G:10 SSE	WS: 5 G:9 SSE	WS: 5 G:8 SSE	WS: 4 G:7 S	WS: 3 G:6 S	WS: 3 G:5 SSW	WS: 2 G:4 SSW	WS: 2 G:4 SW	WS: 2 G:3 W	WS: 2 G:4 NW	WS: 4 G:6 NW	WS: 4 G:6 NW	WS: 4 G:6 NNW	WS: 4 G:6 NW	WS: 5 G:7 ESE	WS: 5 G:9 E	WS: 6 G:11 WSW
Houston Pilots H - Morgans Point	WS: 10 G:18 SSE	WS: 10 G:19 S	WS: 9 G:17 SSE	WS: 9 G:17 S	WS: 10 G:17 SSE	WS: 12 G:17 SSE	WS: 11 G:15 SSE	WS: 12 G:15 SSE	WS: 12 G:14 SSE	WS: 14 G:17 SSE	WS: 13 G:16 SSE	WS: 13 G:16 SE	WS: 13 G:15 SSE	WS: 14 G:17 SSE	WS: 13 G:16 SSE	WS: 12 G:15 SSE	WS: 11 G:14 SSE	WS: 10 G:14 SSE	WS: 9 G:13 SSE	WS: 8 G:12 SSE	WS: 7 G:11 SSE	WS: 6 G:9 SSE	WS: 5 G:8 S	WS: 4 G:8 S	WS: 4 G:6 S	WS: 3 G:6 SSW	WS: 3 G:5 SSW	WS: 2 G:4 W	WS: 3 G:5 WNW	WS: 4 G:6 NW	WS: 4 G:6 NNW	WS: 4 G:6 NNW	WS: 4 G:6 SSW	WS: 4 G:7 ENE	WS: 5 G:9 E	WS: 5 G:10 SSE
Houston Pilots G - 75/76	WS: 15 G:20 SSE	WS: 14 G:19 S	WS: 15 G:19 SSE	WS: 12 G:17 S	WS: 14 G:18 SSE	WS: 14 G:17 SSE	WS: 14 G:15 SSE	WS: 14 G:15 SSE	WS: 13 G:15 SSE	WS: 16 G:18 SSE	WS: 15 G:16 SE	WS: 15 G:16 SE	WS: 14 G:15 SE	WS: 16 G:17 SE	WS: 15 G:16 SSE	WS: 13 G:16 SSE	WS: 12 G:15 SSE	WS: 11 G:14 SSE	WS: 11 G:14 SSE	WS: 10 G:13 SSE	WS: 8 G:12 SSE	WS: 8 G:11 SSE	WS: 7 G:10 S	WS: 6 G:9 S	WS: 5 G:8 S	WS: 4 G:7 S	WS: 4 G:6 SSW	WS: 3 G:5 WSW	WS: 3 G:5 WNW	WS: 3 G:5 NW	WS: 3 G:6 NNW	WS: 3 G:6 WSW	WS: 3 G:6 NE	WS: 4 G:7 E	WS: 5 G:8 ESE	WS: 6 G:9 SE
Houston Pilots F - 63/64	WS: 16 G:21 SSE	WS: 14 G:19 S	WS: 16 G:19 SSE	WS: 13 G:18 SSE	WS: 15 G:18 SSE	WS: 13 G:17 SSE	WS: 15 G:16 SSE	WS: 15 G:16 SE	WS: 13 G:14 SSE	WS: 16 G:17 SE	WS: 14 G:15 SE	WS: 14 G:15 SE	WS: 13 G:14 SE	WS: 15 G:16 SE	WS: 14 G:15 SSE	WS: 13 G:16 SSE	WS: 12 G:15 SSE	WS: 11 G:15 SSE	WS: 11 G:15 SSE	WS: 10 G:14 SSE	WS: 9 G:13 SSE	WS: 8 G:11 SSE	WS: 7 G:10 S	WS: 6 G:9 S	WS: 6 G:8 S	WS: 5 G:7 S	WS: 4 G:6 SSW	WS: 3 G:5 SW	WS: 3 G:5 WNW	WS: 3 G:5 NW	WS: 4 G:6 NNW	WS: 4 G:6 SSW	WS: 3 G:6 NNE	WS: 4 G:7 ENE	WS: 5 G:8 ESE	WS: 6 G:9 SE
Houston Pilots E - 51/52	WS: 17 G:22 SSE	WS: 15 G:19 S	WS: 16 G:19 SSE	WS: 15 G:19 SSE	WS: 15 G:18 SSE	WS: 14 G:17 SSE	WS: 15 G:17 SSE	WS: 15 G:16 SSE	WS: 13 G:14 SSE	WS: 14 G:15 SE	WS: 13 G:14 SSE	WS: 13 G:14 SE	WS: 12 G:13 SE	WS: 14 G:15 SE	WS: 13 G:15 SSE	WS: 13 G:15 SSE	WS: 12 G:15 SSE	WS: 12 G:15 SSE	WS: 12 G:15 SSE	WS: 11 G:14 SSE	WS: 10 G:13 SSE	WS: 9 G:12 SSE	WS: 8 G:10 SSE	WS: 6 G:9 S	WS: 6 G:8 S	WS: 5 G:7 S	WS: 4 G:6 S	WS: 3 G:5 SW	WS: 3 G:5 W	WS: 3 G:5 NW	WS: 4 G:6 NNW	WS: 4 G:6 W	WS: 3 G:6 NE	WS: 4 G:6 NE	WS: 5 G:7 ESE	WS: 6 G:9 SE
Houston Pilots D - 37/38	WS: 17 G:21 SSE	WS: 15 G:20 S	WS: 15 G:19 SSE	WS: 15 G:19 SSE	WS: 14 G:18 SSE	WS: 16 G:18 SSE	WS: 15 G:16 SSE	WS: 14 G:15 SSE	WS: 13 G:14 SE	WS: 13 G:14 SE	WS: 12 G:14 SSE	WS: 12 G:13 SE	WS: 13 G:14 SE	WS: 14 G:15 SE	WS: 13 G:14 SSE	WS: 13 G:15 SSE	WS: 12 G:14 SSE	WS: 12 G:15 SSE	WS: 12 G:15 SSE	WS: 11 G:14 SSE	WS: 10 G:13 SSE	WS: 9 G:12 SSE	WS: 8 G:11 SSE	WS: 7 G:9 S	WS: 6 G:9 S	WS: 5 G:7 S	WS: 4 G:6 S	WS: 3 G:5 SSW	WS: 3 G:5 WSW	WS: 3 G:5 NW	WS: 4 G:6 NNW	WS: 4 G:6 W	WS: 4 G:6 ENE	WS: 4 G:6 NE	WS: 5 G:7 E	WS: 6 G:9 SE
Houston Pilots C - 25/26	WS: 15 G:21 SSE	WS: 13 G:19 SSE	WS: 13 G:19 SSE	WS: 13 G:18 SSE	WS: 13 G:18 SSE	WS: 14 G:18 SSE	WS: 14 G:16 SSE	WS: 13 G:14 SE	WS: 13 G:14 SE	WS: 12 G:14 SE	WS: 12 G:14 SSE	WS: 12 G:13 SE	WS: 12 G:14 SE	WS: 13 G:14 SE	WS: 12 G:13 SSE	WS: 12 G:14 SE	WS: 11 G:14 SE	WS: 11 G:14 SE	WS: 11 G:15 SSE	WS: 10 G:14 SSE	WS: 10 G:13 SSE	WS: 9 G:12 SSE	WS: 8 G:10 SSE	WS: 6 G:9 SSE	WS: 6 G:8 SSE	WS: 5 G:7 S	WS: 4 G:6 S	WS: 3 G:4 S	WS: 2 G:4 SW	WS: 3 G:5 NW	WS: 4 G:6 NNW	WS: 4 G:6 WSW	WS: 4 G:6 E	WS: 4 G:6 NE	WS: 5 G:7 ESE	WS: 6 G:8 SE
Houston Pilots B - 11/12	WS: 16 G:21 SSE	WS: 14 G:19 SSE	WS: 14 G:19 SSE	WS: 14 G:18 SSE	WS: 14 G:19 SSE	WS: 15 G:18 SSE	WS: 13 G:15 SSE	WS: 12 G:13 SE	WS: 13 G:14 SE	WS: 11 G:14 SE	WS: 12 G:14 SSE	WS: 11 G:13 SSE	WS: 12 G:14 SE	WS: 12 G:13 SE	WS: 12 G:13 SE	WS: 12 G:14 SE	WS: 12 G:14 SE	WS: 12 G:14 SE	WS: 12 G:15 SSE	WS: 11 G:14 SSE	WS: 10 G:13 SSE	WS: 9 G:12 SSE	WS: 8 G:11 SSE	WS: 7 G:9 SSE	WS: 6 G:9 SSE	WS: 5 G:7 S	WS: 4 G:6 S	WS: 3 G:4 S	WS: 3 G:4 SSW	WS: 3 G:5 WNW	WS: 3 G:5 NNW	WS: 4 G:6 W	WS: 4 G:6 ESE	WS: 4 G:6 ENE	WS: 5 G:7 SE	WS: 6 G:8 SE
Houston Pilots A - 1 & 2 Bravo	WS: 18 G:21 SSE	WS: 17 G:20 SSE	WS: 16 G:19 SSE	WS: 16 G:19 SSE	WS: 16 G:18 SSE	WS: 15 G:17 SSE	WS: 13 G:15 SE	WS: 12 G:13 SE	WS: 12 G:13 SE	WS: 11 G:12 SE	WS: 13 G:15 SE	WS: 12 G:13 SE	WS: 13 G:15 SE	WS: 12 G:14 SE	WS: 12 G:13 SE	WS: 12 G:14 SE	WS: 12 G:15 SE	WS: 13 G:15 SE	WS: 13 G:16 SE	WS: 12 G:15 SSE	WS: 11 G:14 SSE	WS: 10 G:12 SSE	WS: 9 G:11 SSE	WS: 8 G:9 SSE	WS: 7 G:9 SSE	WS: 6 G:8 SSE	WS: 5 G:7 S	WS: 3 G:5 S	WS: 3 G:5 SSE	WS: 3 G:5 NW	WS: 3 G:5 NNW	WS: 3 G:6 SW	WS: 4 G:6 NE	WS: 4 G:6 ENE	WS: 4 G:6 SE	WS: 6 G:8 SSE

See slides below for official thoughts on winds.

Houston Pilots Extended Range Visibility Report





Houston Pilots: Wed. 6/1/2022



Forecast Discussion

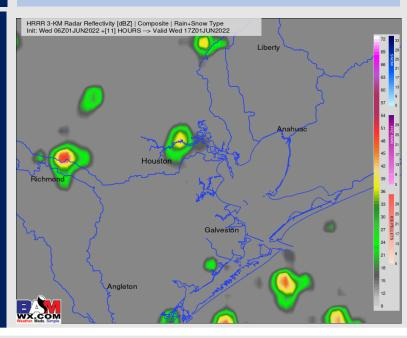
Precip: Ongoing hit and miss pockets of light to at times briefly moderate rain will be possible out through mid-day (~2-3) before a drier late afternoon/evening is favored. Chances the first half of the day around ~30% as precip will be rather hit and miss.

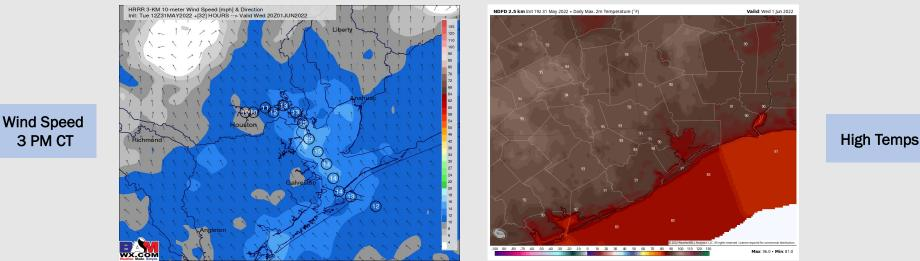
Wind: Winds are 13-18 MPH with gusts to 23 MPH through 9-10 AM, then decrease to 10-15 MPH for the rest of the day with a few gusts 15-20 MPH possible. Winds remain out of the SE.

Temps: Highs will reach the mid to upper 80s F for the stations, warmer further inland.

Visibility: No fog is expected, however visibility may drop a few miles under a shower.

Precip Forecast: 1 PM CT





Houston Pilots: Thu. 6/2/2022



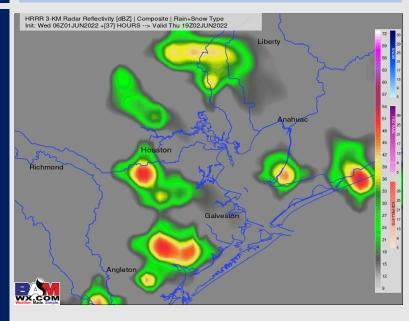
Forecast Discussion

Precip: Expecting to stay precip free through the AM hours before scattered showers and thunderstorms work into the picture for the afternoon/evening hours. ~40% coverage with any cell holding the potential of lightning and a briefly moderate to heavy downpour.

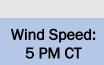
Wind: Winds will vary in direction at 3-8 MPH for the first half of the day. Beyond ~2-3 PM, winds will turn out of the SE at 5-10 MPH sustained with gusts locally higher. Under a stronger thunderstorm, gusts 20-30+ MPH will be possible.

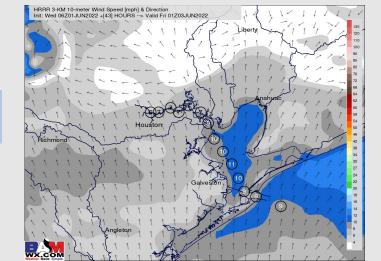
Temps: Highs will reach the upper 80s F to around 90F on Thursday.

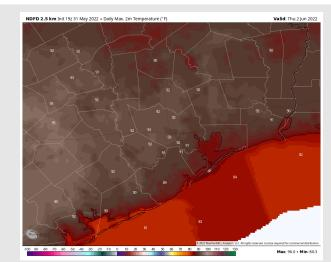
Precip Forecast: 3 PM CT



Visibility: Not anticipating fog issues for Thursday.







High Temps Thursday

Houston Pilots: Fri. 6/3/2022



Forecast Discussion

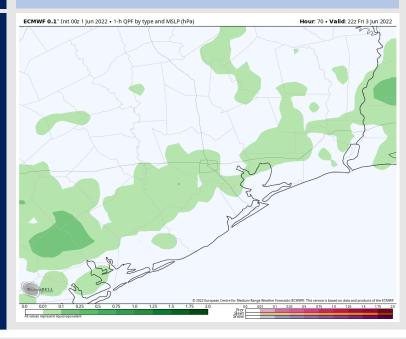
Precip: A few scattered chances for showers and thunderstorms in the afternoon and evening look to be possible (~40%). Anticipating more dry time than not on Friday (esp. the AM).

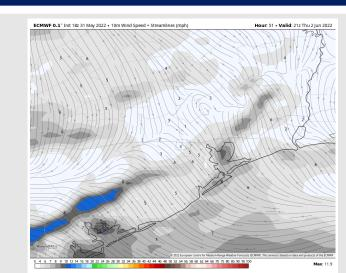
Wind: Winds look to be 3-8 MPH sustained throughout most of Friday. Winds veer from the NW to the NE in the AM, and out of the SE for the PM hours.

Temps: Highs once again reach the upper 80s F for the stations, warmer further inland.

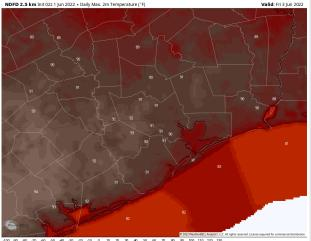
Visibility: Not anticipating fog issues for Friday.

Precip Forecast: 5 PM CT





Wind Speed 4 PM CT

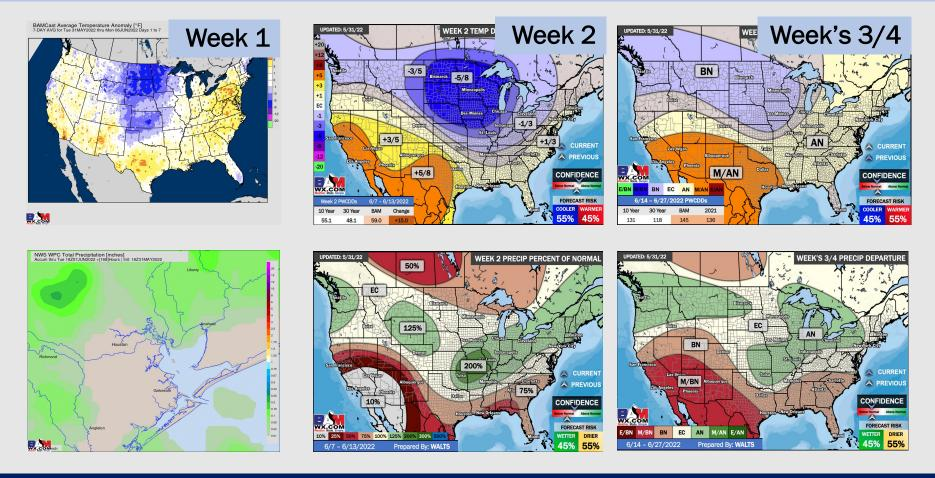


90 80 70 60 50 40 30 20 10 0 10 20 30 40 50 60 70 80 90 100 110 120 130 Max: 94.9 • Min: 81.0

High Temps Friday

Houston Pilots: 6/1/22





- Possibly better precip chances Thu with a boundary moving through, however, totals are not impressive for this week.
- > Week 2 likely features above normal risks for temperatures, and below normal precipitation risks.
- The weeks ³/₄ timeframe looks to features above normal temperatures and below normal risks for precip.