Houston Pilots Forecast Package

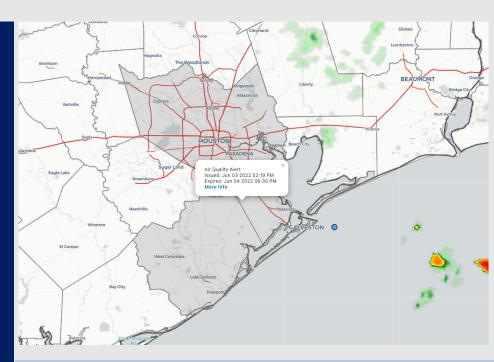
Updated: 6:00 AM CT

Saturday, June 4, 2022

Forecaster: Bret Walts

Weather Headlines

- ***With sea/marine fog season all but over, we will be transitioning from a long term fog slide to hurricane slides (see below)***
- Minor storm chances today before a drier early next week... pattern is overall looking quiet into mid-June.
- No tropical threats being noted in the forecast for the HOU area. There is an area of interest we are watching near Florida however this is already well East of E TX and is not a concern for the area.



Radar/ NWS Alerts: 1:00 PM CT



As always, please do not hesitate to reach out to us with any forecast questions via the chat option on the Weather Porthole or our on-call number, (317)-560-8122 press 1 for forecast questions.

Houston Pilots Extended Range Tropical Report



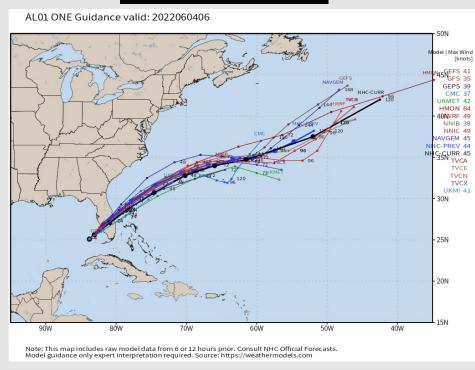


Tropical Model Tracks the Next 10 Days

European Data

All Data





We currently do not see any tropical threats for E TX over the next 7-10 days. A tropical system near Florida will continue to move Northeast out to sea and not be a concern for the Western Gulf. Confidence is higher than normal of no threats over the next week



Houston Pilots Visibility Report







Time	06-04- 2022 Sat 4am	06-04- 2022 Sat 5am	06-04- 2022 Sat 6am	06-04- 2022 Sat 7am	06-04- 2022 Sat 8am	06-04- 2022 Sat 9am		06-04- 2022 Sat 11am	06-04- 2022 Sat 12pm	06-04- 2022 Sat 1pm	06-04- 2022 Sat 2pm	06-04- 2022 Sat 3pm	06-04- 2022 Sat 4pm			06-04- 2022 Sat 7pm	06-04- 2022 Sat 8pm		06-04- 2022 Sat 10pm				06-05- 2022 Sun 2am	06-05- 2022 Sun 3am	06-05- 2022 Sun 4am	06-05- 2022 Sun 5am	06-05- 2022 Sun 6am		06-05- 2022 Sun 8am						06-05- 2022 Sun 2pm	06-05- 2022 Sun 3pm
Houston Pilots N - 610 Bridge	10.000	10.000	9.773	9.261	9.510	10.000	10.000	10.000	10.000	10.000	10.000	10.000	10.000	8.799	10.000	10.000	10.000	10.000	10.000	10.000	10.000	10.000	9.383	8.585	8.078	7.513	7.329	7.458	9.061	10.000	10.000	10.000	10.000	10.000	10.000	10.000
Houston Pilots M - Kinder 1	10.000	10.000	9.485	8.950	9.466	10.000	10.000	10.000	10.000	10.000	10.000	10.000	10.000	8.698	10.000	10.000	10.000	10.000	10.000	10.000	10.000	10.000	9.534	8.685	8.177	7.623	7.476	7.613	9.032	10.000	10.000	10.000	10.000	10.000	10.000	10.000
Houston Pilots L - Greens Bayou	10.000	10.000	9.207	8.539	9.351	10.000	10.000	10.000	10.000	10.000	10.000	10.000	10.000	8.497	10.000	10.000	10.000	10.000	10.000	10.000	10.000	10.000	9.774	8.861	8.166	7.705	7.551	7.820	8.993	10.000	10.000	10.000	10.000	10.000	10.000	10.000
Houston Pilots K - Shell Crude	10.000	10.000	9.294	8.372	9.322	10.000	10.000	10.000	10.000	10.000	10.000	10.000	9.636	8.374	10.000	10.000	10.000	10.000	10.000	10.000	10.000	10.000	9.843	8.888	8.201	7.782	7.556	7.935	9.059	10.000	10.000	10.000	10.000	10.000	10.000	10.000
Houston Pilots J - Lynchburg Ferries	10.000	10.000	9.314	7.810	9.136	10.000	10.000	10.000	10.000	10.000	10.000	10.000	8.431	7.566	10.000	10.000	10.000	10.000	10.000	10.000	10.000	10.000	10.000	9.084	8.359	7.875	7.688	8.076	9.077	10.000	10.000	10.000	10.000	10.000	10.000	10.000
Houston Pilots I - Exxon 3	10.000	10.000	9.763	7.829	9.328	10.000	10.000	10.000	10.000	10.000	10.000	10.000	8.444	7.426	10.000	10.000	10.000	10.000	10.000	10.000	10.000	10.000	10.000	9.203	8.562	8.062	8.026	8.430	9.380	10.000	10.000	10.000	10.000	10.000	10.000	10.000
Houston Pilots H - Morgans Point	10.000	10.000	10.000	8.456	9.662	10.000	10.000	10.000	10.000	10.000	10.000	10.000	9.773	7.942	10.000	10.000	10.000	10.000	10.000	10.000	10.000	10.000	10.000	9.347	8.855	8.519	8.497	9.048	9.761	10.000	10.000	10.000	10.000	10.000	10.000	10.000
Houston Pilots G - 75/76	10.000	10.000	10.000	9.856	9.899	10.000	10.000	10.000	10.000	10.000	10.000	10.000	10.000	9.165	10.000	10.000	10.000	10.000	10.000	10.000	10.000	10.000	10.000	9.502	9.233	9.034	9.040	9.372	10.000	10.000	10.000	10.000	10.000	10.000	10.000	10.000
Houston Pilots F - 63/64	10.000	10.000	10.000	10.000	10.000	10.000	10.000	10.000	10.000	10.000	10.000	10.000	10.000	10.000	10.000	10.000	10.000	10.000	10.000	10.000	10.000	10.000	10.000	9.717	9.669	9.455	9.452	9.683	10.000	10.000	10.000	10.000	10.000	10.000	10.000	10.000
Houston Pilots E - 51/52	10.000	10.000	10.000	10.000	10.000	10.000	10.000	10.000	10.000	10.000	10.000	10.000	10.000	10.000	10.000	10.000	10.000	10.000	10.000	10.000	10.000	10.000	10.000	9.988	10.000	9.877	9.782	9.914	10.000	10.000	10.000	10.000	10.000	10.000	10.000	10.000
Houston Pilots D - 37/38	10.000	10.000	10.000	10.000	10.000	10.000	10.000	10.000	10.000	10.000	10.000	10.000	10.000	10.000	10.000	10.000	10.000	10.000	10.000	10.000	10.000	10.000	10.000	10.000	9.972	9.829	9.836	10.000	10.000	10.000	10.000	10.000	10.000	10.000	10.000	10.000
Houston Pilots C - 25/26	10.000	10.000	10.000	10.000	10.000	10.000	10.000	10.000	10.000	10.000	10.000	10.000	10.000	10.000	10.000	10.000	10.000	10.000	10.000	10.000	10.000	10.000	10.000	10.000	10.000	10.000	10.000	10.000	10.000	10.000	10.000	10.000	10.000	10.000	10.000	10.000
Houston Pilots B - 11/12	10.000	10.000	10.000	10.000	10.000	10.000	10.000	10.000	10.000	10.000	10.000	10.000	10.000	10.000	10.000	10.000	10.000	10.000	10.000	10.000	10.000	10.000	10.000	10.000	10.000	10.000	10.000	10.000	10.000	10.000	10.000	10.000	10.000	10.000	10.000	10.000
Houston Pilots A - 1 & 2 Bravo	10.000	10.000	10.000	10.000	10.000	10.000	10.000	10.000	10.000	10.000	10.000	10.000	10.000	10.000	10.000	10.000	10.000	10.000	10.000	10.000	10.000	10.000	10.000	10.000	10.000	10.000	10.000	10.000	10.000	10.000	10.000	10.000	10.000	10.000	10.000	10.000

Houston Pilots Wind Report







Sustained wind 13 MPH
Gusts 18 MPH

Wind from the N

WS: 13 G:18 N

Example

Time	06-04- 2022 Sat 4am	06-04- 2022 Sat 5am	06-04- 2022 Sat 6am	06-04- 2022 Sat 7am	06-04- 2022 Sat 8am	06-04- 2022 Sat 9am	06-04- 2022 Sat 10am	06-04- 2022 Sat 11am	06-04- 2022 Sat 12pm	06-04- 2022 Sat 1pm	06-04- 2022 Sat 2pm	06-04- 2022 Sat 3pm	06-04- 2022 Sat 4pm	06-04- 2022 Sat 5pm	06-04- 2022 Sat 6pm	06-04- 2022 Sat 7pm	06-04- 2022 Sat 8pm	06-04- 2022 Sat 9pm	06-04- 2022 Sat 10pm	06-04- 2022 Sat 11pm	06-05- 2022 Sun 12am	06-05- 2022 Sun 1am	06-05- 2022 Sun 2am	06-05- 2022 Sun 3am	06-05- 2022 Sun 4am	06-05- 2022 Sun 5am	06-05- 2022 Sun 6am	06-05- 2022 Sun 7am	06-05- 2022 Sun 8am	06-05- 2022 Sun 9am	06-05- 2022 Sun 10am
Houston Pilots N - 610 Bridge	WS: 3 G:8 NNE	WS: 3 G:9 NNE	WS: 4 G:11 NNE	WS: 4 G:11 NNE	WS: 6 G:12 NNE	WS: 5 G:8 ENE	WS: 3 G:3 ENE	WS: 2 G:5 SE	WS: 3 G:5 NW	WS: 4 G:8 SW	WS: 5 G:8 NNE	WS: 5 G:7 NNE	WS: 5 G:9 NE	WS: 6 G:9 NE	WS: 6 G:8 NE	WS: 7 G:9 ESE	WS: 6 G:9 SE	WS: 5 G:9 SSE	WS: 5 G:9 S	WS: 4 G:7 S	WS: 3 G:7 SSW	WS: 3 G:6 SSW	WS: 3 G:6 SSW	WS: 3 G:6 SW	WS: 3 G:5 SW	WS: 2 G:4 SSW	WS: 2 G:4 S	WS: 2 G:4 S	WS: 3 G:6 S	WS: 6 G:9 SSW	WS: 7 G:10 S
Houston Pilots M - Kinder 1	WS: 3 G:8 NNE	WS: 3 G:9 NNE	WS: 4 G:11 NNE	WS: 4 G:11 NNE	WS: 6 G:12 NE	WS: 5 G:8 ENE	WS: 2 G:3 ENE	WS: 2 G:5 NE	WS: 2 G:5 WSW	WS: 3 G:7 SE	WS: 5 G:7 NNE	WS: 5 G:7 NNE	WS: 5 G:8 NE	WS: 6 G:9 NE	WS: 6 G:8 NE	WS: 7 G:9 ESE	WS: 6 G:8 SE	WS: 5 G:9 SSE	WS: 5 G:8 S	WS: 4 G:7 S	WS: 3 G:6 SSW	WS: 3 G:6 SSW	WS: 3 G:6 SSW	WS: 3 G:6 SW	WS: 3 G:5 SW	WS: 2 G:4 SSW	WS: 2 G:4 S	WS: 2 G:4 S	WS: 3 G:6 SSW	WS: 6 G:9 SSW	WS: 7 G:10 S
Houston Pilots L - Greens Bayou	WS: 3 G:9 NNE	WS: 3 G:9 NNE	WS: 5 G:12 NNE	WS: 4 G:11 NNE	WS: 7 G:12 NE	WS: 5 G:9 ENE	WS: 3 G:4 ENE	WS: 1 G:5 NE	WS: 2 G:5 SE	WS: 3 G:7 E	WS: 5 G:7 NNE	WS: 4 G:6 NNE	WS: 5 G:7 NE	WS: 6 G:8 NE	WS: 6 G:8 NE	WS: 7 G:8 ESE	WS: 6 G:8 SE	WS: 5 G:8 SSE	WS: 5 G:8 S	WS: 4 G:7 S	WS: 3 G:6 SSW	WS: 3 G:6 SSW	WS: 3 G:6 SW	WS: 2 G:6 SW	WS: 3 G:5 SW	WS: 2 G:4 SW	WS: 2 G:3 S	WS: 2 G:4 S	WS: 3 G:6 SSW	WS: 6 G:8 S	WS: 7 G:10 S
Houston Pilots K - Shell Crude	WS: 3 G:9 E	WS: 3 G:9 NNE	WS: 4 G:12 N	WS: 4 G:12 NNE	WS: 6 G:11 NE	WS: 5 G:9 ENE	WS: 3 G:4 ENE	WS: 2 G:5 NE	WS: 2 G:5 SE	WS: 3 G:6 E	WS: 5 G:6 NNE	WS: 4 G:6 NE	WS: 4 G:7 NE	WS: 6 G:8 NE	WS: 6 G:8 NE	WS: 7 G:8 ESE	WS: 6 G:8 SE	WS: 5 G:9 S	WS: 5 G:8 S	WS: 4 G:7 S	WS: 3 G:7 SSW	WS: 3 G:7 SW	WS: 3 G:6 SW	WS: 2 G:6 SW	WS: 3 G:5 SW	WS: 2 G:4 SW	WS: 2 G:3 SSW	WS: 2 G:4 S	WS: 3 G:6 SSW	WS: 6 G:8 S	WS: 7 G:10 S
Houston Pilots J - Lynchburg Ferries	WS: 3 G:10 E	WS: 3 G:9 NNE	WS: 5 G:13 N	WS: 4 G:12 NNE	WS: 6 G:11 NE	WS: 5 G:9 ENE	WS: 4 G:5 ENE	WS: 1 G:4 NE	WS: 2 G:5 SE	WS: 4 G:6 ESE	WS: 4 G:6 NNE	WS: 4 G:6 NE	WS: 4 G:6 NNE	WS: 5 G:7 NE	WS: 5 G:7 NNE	WS: 7 G:8 SE	WS: 6 G:8 SSE	WS: 6 G:9 SSE	WS: 5 G:8 S	WS: 5 G:7 S	WS: 4 G:7 SSW	WS: 4 G:7 SSW	WS: 4 G:6 SSW	WS: 3 G:6 SSW	WS: 3 G:5 SSW	WS: 3 G:5 SSW	WS: 2 G:4 S	WS: 3 G:4 S	WS: 3 G:6 SSW	WS: 6 G:8 S	WS: 7 G:10 S
Houston Pilots I - Exxon 3	WS: 4 G:11 S	WS: 3 G:10 NNE	WS: 5 G:14 ENE	WS: 5 G:13 NNE	WS: 6 G:11 NE	WS: 5 G:8 ENE	WS: 4 G:5 ENE	WS: 2 G:4 NE	WS: 2 G:5 SE	WS: 4 G:6 SE	WS: 5 G:6 ENE	WS: 4 G:6 ENE	WS: 4 G:6 E	WS: 4 G:7 E	WS: 5 G:7 NE	WS: 7 G:8 SE	WS: 6 G:8 SSE	WS: 6 G:9 S	WS: 5 G:9 S	WS: 5 G:8 S	WS: 5 G:8 SSW	WS: 5 G:8 SSW	WS: 4 G:7 SW	WS: 4 G:7 SSW	WS: 4 G:6 SW	WS: 3 G:5 SW	WS: 3 G:5 SSW	WS: 3 G:5 SSW	WS: 4 G:7 SSW	WS: 6 G:8 S	WS: 7 G:10 S
Houston Pilots H - Morgans Point	WS: 5 G:12 S	WS: 5 G:11 NNE	WS: 6 G:13 NE	WS: 6 G:13 NNE	WS: 7 G:10 NNE	WS: 6 G:9 ENE	WS: 5 G:6 ENE	WS: 3 G:5 ENE	WS: 5 G:7 ESE	WS: 6 G:8 ESE	WS: 7 G:9 ESE	WS: 6 G:7 ESE	WS: 5 G:8 SE	WS: 5 G:8 ESE	WS: 5 G:7 ESE	WS: 7 G:9 SSE	WS: 7 G:9 SSE	WS: 7 G:10 S	WS: 6 G:10 S	WS: 6 G:9 SSW	WS: 5 G:9 SSW	WS: 5 G:9 SW	WS: 5 G:8 SW	WS: 5 G:8 SW	WS: 4 G:7 SW	WS: 4 G:7 SW	WS: 3 G:6 SSW	WS: 4 G:6 SSW	WS: 4 G:7 SSW	WS: 6 G:9 SSW	WS: 6 G:10 S
Houston Pilots G - 75/76	WS: 9 G:11 E	WS: 9 G:11 NNE	WS: 10 G:12 NNE	WS: 10 G:12 NNE	WS: 9 G:10 NE	WS: 9 G:9 NE	WS: 7 G:7 ENE	WS: 6 G:7 ENE	WS: 7 G:8 E	WS: 8 G:9 E	WS: 9 G:9 E	WS: 8 G:9 E	WS: 7 G:9 ESE	WS: 6 G:9 ESE	WS: 6 G:8 SE	WS: 7 G:10 SSE	WS: 7 G:10 SSE	WS: 8 G:11 S	WS: 7 G:11 S	WS: 7 G:11 SSW	WS: 7 G:10 SSW	WS: 6 G:10 SW	WS: 6 G:10 SW	WS: 6 G:9 SW	WS: 6 G:9 SW	WS: 5 G:8 SW	WS: 4 G:8 SW	WS: 4 G:8 SW	WS: 5 G:8 SSW	WS: 6 G:9 SSW	WS: 6 G:9 S
Houston Pilots F - 63/64	WS: 10 G:10 NNE	WS: 10 G:11 NE	WS: 11 G:12 NE	WS: 11 G:12 NE	WS: 10 G:10 NE	WS: 10 G:10 NE	WS: 8 G:8 NE	WS: 7 G:8 NE	WS: 6 G:7 ENE	WS: 6 G:8 ENE	WS: 7 G:8 ENE	WS: 7 G:8 ENE	WS: 7 G:9 ENE	WS: 7 G:10 E	WS: 6 G:9 SE	WS: 7 G:10 SSE	WS: 8 G:11 S	WS: 8 G:11 S	WS: 7 G:10 S	WS: 7 G:11 SSW	WS: 7 G:10 SSW	WS: 7 G:10 SW	WS: 6 G:10 SW	WS: 6 G:9 SW	WS: 6 G:9 SW	WS: 6 G:9 SW	WS: 5 G:8 SW	WS: 5 G:8 SSW	WS: 5 G:8 SSW	WS: 6 G:9 SSW	WS: 6 G:9 S
Houston Pilots E - 51/52	WS: 9 G:10 NE	WS: 10 G:10 NE	WS: 12 G:12 NE	WS: 12 G:13 NE	WS: 10 G:11 NE	WS: 10 G:11 NE	WS: 8 G:8 NE	WS: 7 G:7 NNE	WS: 5 G:7 ENE	WS: 5 G:7 E	WS: 4 G:7 ESE	WS: 5 G:7 ENE	WS: 5 G:8 ENE	WS: 5 G:9 E	WS: 6 G:9 SSE	WS: 7 G:10 SSE	WS: 8 G:11 S	WS: 8 G:11 S	WS: 7 G:10 S	WS: 7 G:10 SSW	WS: 7 G:10 SSW	WS: 7 G:10 SW	WS: 7 G:10 SW	WS: 6 G:9 SW	WS: 6 G:9 SW	WS: 6 G:9 SW	WS: 5 G:8 SW	WS: 5 G:9 SSW	WS: 5 G:8 SSW	WS: 6 G:9 SSW	WS: 7 G:9 S
Houston Pilots D - 37/38	WS: 9 G:10 NE	WS: 10 G:10 NE	WS: 12 G:12 NE	WS: 12 G:13 NE	WS: 11 G:12 NE	WS: 10 G:11 NE	WS: 8 G:9 NE	WS: 6 G:7 NNE	WS: 5 G:7 ENE	WS: 4 G:7 SSE	WS: 3 G:7 SSE	WS: 3 G:7 E	WS: 3 G:7 ESE	WS: 3 G:9 SE	WS: 7 G:9 SSE	WS: 8 G:10 S	WS: 8 G:10 S	WS: 8 G:10 S	WS: 7 G:10 S	WS: 7 G:10 S	WS: 7 G:10 SSW	WS: 7 G:10 SSW	WS: 7 G:9 SW	WS: 6 G:9 SW	WS: 6 G:9 SW	WS: 6 G:9 SW	WS: 5 G:9 SW	WS: 6 G:9 SSW	WS: 6 G:8 SSW	WS: 7 G:9 S	WS: 7 G:9 S
Houston Pilots C - 25/26	WS: 9 G:10 NNE	WS: 9 G:10 NE	WS: 10 G:12 NE	WS: 11 G:13 NE	WS: 10 G:12 NE	WS: 9 G:10 NE	WS: 8 G:9 NE	WS: 6 G:7 NNE	WS: 5 G:7 E	WS: 5 G:7 ESE	WS: 4 G:6 ESE	WS: 4 G:7 E	WS: 4 G:7 ESE	WS: 4 G:8 SE	WS: 7 G:8 SSE	WS: 7 G:10 S	WS: 7 G:10 S	WS: 7 G:10 S	WS: 7 G:9 S	WS: 7 G:10 S	WS: 7 G:9 SSW	WS: 7 G:10 SSW	WS: 6 G:9 SSW	WS: 6 G:9 SW	WS: 6 G:9 SW	WS: 6 G:9 SW	WS: 5 G:9 SSW	WS: 6 G:9 SSW	WS: 6 G:8 SSW	WS: 7 G:10 S	WS: 7 G:9 S
Houston Pilots B - 11/12	WS: 8 G:10 NNE	WS: 8 G:10 NE	WS: 10 G:12 NNE	WS: 11 G:13 NE	WS: 10 G:12 NE	WS: 9 G:10 NE	WS: 9 G:10 NE	WS: 6 G:8 NE	WS: 5 G:7 E	WS: 5 G:7 ESE	WS: 5 G:6 ESE	WS: 6 G:7 ESE	WS: 8 G:8 SE	WS: 6 G:7 SE	WS: 8 G:8 SSE	WS: 7 G:10 S	WS: 7 G:9 S	WS: 7 G:10 S	WS: 7 G:10 S	WS: 7 G:10 S	WS: 7 G:10 SSW	WS: 7 G:10 SSW	WS: 7 G:9 SSW	WS: 6 G:9 SW	WS: 6 G:9 SW	WS: 6 G:9 SW	WS: 6 G:9 SSW	WS: 6 G:9 SSW	WS: 6 G:8 SSW	WS: 7 G:10 S	WS: 7 G:10 SSW
Houston Pilots A - 1 & 2 Bravo	WS: 10 G:11 NNE	WS: 11 G:11 NNE	WS: 13 G:13 NNE	WS: 14 G:14 NNE	WS: 13 G:13 NE	WS: 11 G:12 NE	WS: 12 G:12 NE	WS: 8 G:8 NE	WS: 7 G:9 ENE	WS: 6 G:7 E	WS: 6 G:7 SE	WS: 7 G:7 SE	WS: 8 G:8 SSE	WS: 8 G:8 SE	WS: 8 G:8 SSE	WS: 7 G:9 S	WS: 7 G:9 S	WS: 7 G:10 S	WS: 8 G:10 S	WS: 8 G:10 S	WS: 8 G:10 SSW	WS: 8 G:10 SSW	WS: 8 G:9 SSW	WS: 8 G:9 SW	WS: 7 G:9 SSW	WS: 7 G:9 SSW	WS: 7 G:9 SSW	WS: 7 G:10 S	WS: 7 G:9 S	WS: 8 G:10 S	WS: 8 G:10 SSW

See slides below for official thoughts on winds.

Houston Pilots: Sat. 6/4/2022





Forecast Discussion

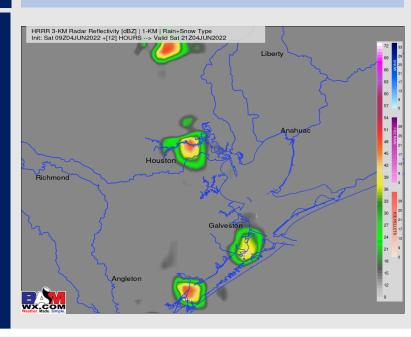
Precip: A few sprinkles are around this morning, but the better threat comes ~mid-afternoon (2-6 PM). A large cluster of storms in Central Texas should move southeast, but miss the area west. However, it could provide a boundary for the development of slightly more potential widespread coverage of showers/thunderstorms ~40% this afternoon. Similar to Friday there's plenty of dry time to be expected through the day.

Wind: Slightly lower confidence, but currently favoring winds to start out of the N at 3-8 MPH with winds then turning out of the SE at 5-10 MPH sustained for the afternoon hours (some gusts to 15 MPH possible). Under a localized t-storm, gusts 20-30+ MPH are possible.

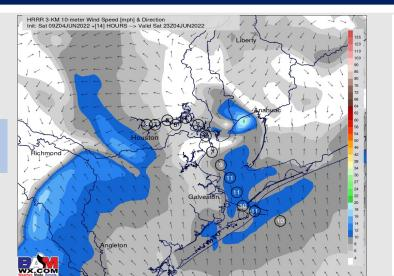
Temps: High temps expected Saturday topping out in the mid to upper 80s.

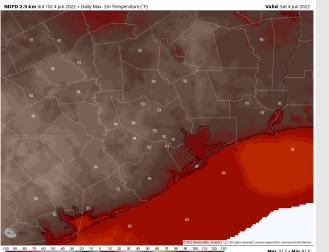
Visibility: No fog is expected for our stations on Saturday.

Precip Forecast: 4 PM CT



Wind Speed 6 PM CT





High Temps Saturday

Houston Pilots: Sun. 6/5/2022





Forecast Discussion

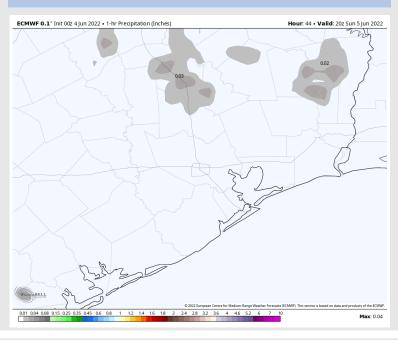
Precip: Favoring Sunday to be a mostly dry day. Similar to Saturday we'll need to watch how AM activity in Central Texas evolves but favoring most, likely all of this to fizzle before it reaches Houston.

Wind: Sunday likely features a SW wind at 10 – 15 MPH sustained with gusts to 20 MPH possible.

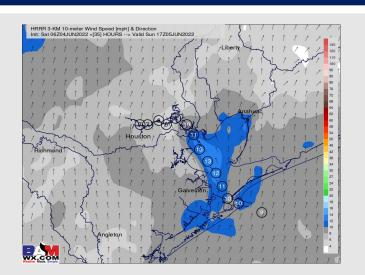
Temps: Highs for most stations will be in the mid to upper 80s.

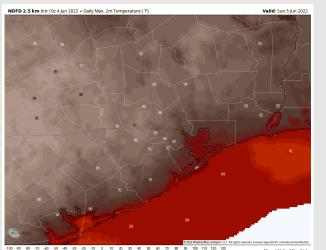
Visibility: Not anticipating fog Sunday.

Precip Forecast: 3 PM CT



Wind Speed: 5 PM CT





High Temps Sunday

Houston Pilots: Mon. 6/6/2022





Forecast Discussion

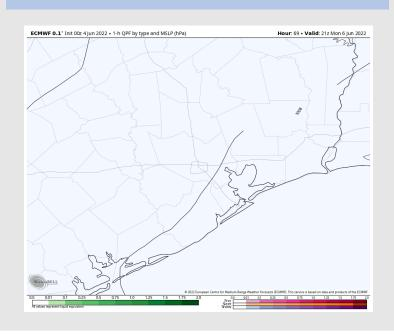
Precip: Anticipating dry conditions for Monday.

Wind: Winds look to be 15-20 MPH sustained out of the south for most of Monday, with gusts to 25 MPH.

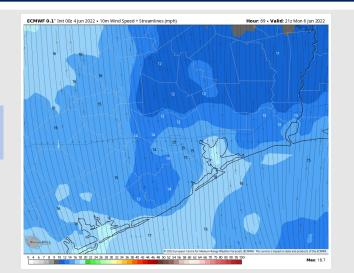
Temps: Highs on Monday once again reach the mid to upper 80s F for the stations, lower 90s F further inland.

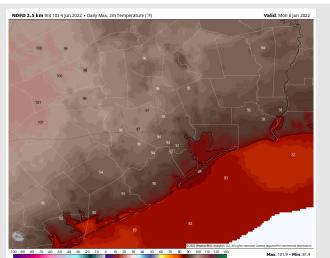
Visibility: Not anticipating fog issues for Monday.

Precip Forecast: 12 PM CT



Wind Speed 3 PM CT



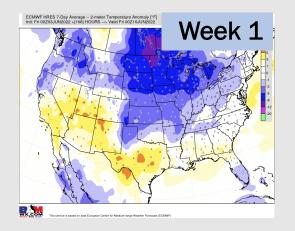


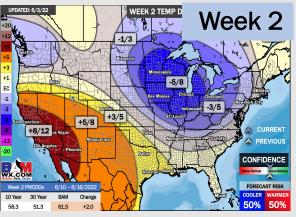
High Temps Monday

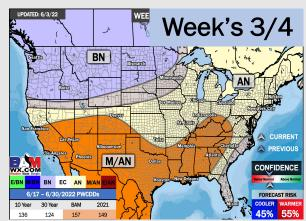
Houston Pilots: 6/4/22

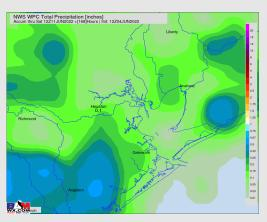


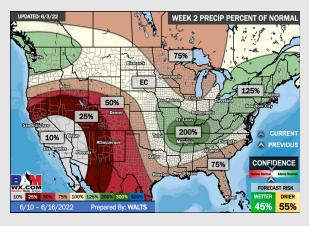


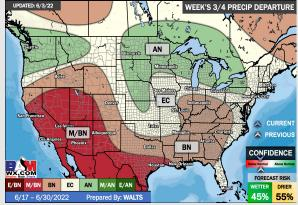












- The week ahead looks to be mostly dry with the greatest chances possibly today with the scattered activity and then perhaps some pop up risks later next week.
- Week 2 likely features above normal risks for temperatures, and below normal precipitation risks.
- ➤ The weeks ¾ timeframe looks to features much above normal temperatures and much below normal risks for precip.