Houston Pilots Forecast Package

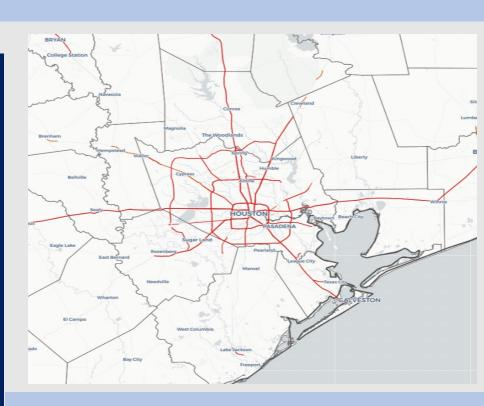
Update: 6:15 AM CT

Sunday, May 8, 2022

Forecaster: John Kemper

Weather Headlines

- Fog signal continues to look weak for at least the next several days. Keeping an eye on isolated potential for Monday morning.
- The pattern should remain dry over the next few days.
- Southerly flow (sometimes varying to SW/SE) will be likely over the next week.
- Temps look to continue to remain above average (80's/90's) for the next several days.



Radar/NWS Alerts: 6:15 AM CT



As always, please do not hesitate to reach out to us with any forecast questions via the chat option on the Weather Porthole or our on-call number, (317)-560-8122 press 1 for forecast questions.

Houston Pilots Visibility Report





													bove orm									Belo orm														
Time	05-08- 2022 Sun 4am	05-08- 2022 Sun 5am	05-08- 2022 Sun 6am	05-08- 2022 Sun 7am	05-08- 2022 Sun 8am	05-08- 2022 Sun 9am	05-08- 2022 Sun : 10am	05-08- 2022 Sun 11am	05-08- 2022 Sun 12pm	05-08- 2022 Sun 1pm	05-08- 2022 Sun 2pm	05-08- 2022 Sun 3pm	05-08- 2022 Sun 4pm	05-08- 2022 Sun 5pm	05-08- 2022 Sun 6pm	05-08- 2022 Sun 7pm	05-08- 2022 Sun 8pm	05-08- 2022 Sun 9pm	05-08- 2022 Sun 10pm	05-08- 2022 Sun 11pm	05-09- 2022 Mon 12am	2022	2022	2022	05-09- 2022 Mon 4am	2022	2022	05-09- 2022 Mon 7am	2022	2022	05-09- 2022 Mon 10am	05-09- 2022 Mon 11am	05-09- 2022 Mon 12pm	2022	05-09- 2022 Mon 2pm M	2022
Houston Pilots N - 610 Bridge	9.521	9.071	9.911	9.345	9.223	10.000	10.000	10.000	10.000	10.000	10.000	10.000	10.000	10.000	10.000	8.060	7.592	8.204	8.510	8.598	8.580	8.582	8.164	7.495	6.882	5.742	5.388	4.086	3.626	4.826	6.092	6.401	6.796	7.389	6.948	7.294
Houston Pilots M - Kinder 1	9.668	9.076	9.819	9.369	9.227	10.000	10.000	10.000	10.000	10.000	10.000	10.000	10.000	10.000	10.000	8.571	8.141	8.648	8.883	8.996	8.941	8.944	8.583	7.831	7.109	5.927	5.526	4.182	3.735	4.970	6.324	6.637	7.164	7.803	7.348	7.691
Houston Pilots L - Greens Bayou		9.049	9.532	9.453	9.218	10.000	10.000	10.000	10.000	10.000	10.000	10.000	10.000	10.000	10.000	9.391	9.071	9.366	9.481	9.633	9.519	9.519	9.250	8.268	7.367	6.203	5.791	4.334	3.990	5.242	6.780	7.035	7.775	8.482	8.019	8.377
Houston Pilots K - Shell Crude	9.877	9.013	9.453	9.256	9.185	10.000	10.000	10.000	10.000	10.000	10.000	10.000	10.000	10.000	10.000	9.734	9.548	9.650	9.740	9.854	9.762	9.762	9.519	8.630	7.694	6.470	5.966	4.575	4.150	5.478	7.034	7.313	8.261	8.983	8.536	8.780
Houston Pilots J - Lynchburg Ferries	9.947	9.033	9.256	9.400	9.170	10.000	10.000	10.000	10.000	10.000	10.000	10.000	10.000	10.000	10.000	10.000	9.935	9.935	9.960	10.000	9.971	9.971	9.781	8.607	7.565	6.468	6.056	4.549	4.198	5.447	7.189	7.325	8.300	9.168	8.680	8.976
Houston Pilots - Exxon 3	9.755	9.083	9.364	9.175	9.160	10.000	10.000	10.000	10.000	10.000	10.000	10.000	10.000	10.000	10.000	10.000	10.000	9.941	9.941	9.941	9.908	9.908	9.874	8.987	7.925	6.893	6.412	5.145	4.711	6.143	7.702	7.836	8.978	9.827	9.300	9.521
Houston Pilots H - Morgans Point	9.507	9.222	9.379	8.925	9.144	10.000	10.000	10.000	10.000	10.000	10.000	10.000	10.000	10.000	10.000	10.000	10.000	9.869	9.734	9.734	9.716	9.716	9.716	9.273	8.416	7.505	7.044	6.123	5.891	7.494	8.646	8.822	9.830	10.000	10.000	10.000
Houston Pilots G - 75/76	9.173	9.272	9.189	8.581	9.086	9.870	10.000	10.000	10.000	10.000	10.000	10.000	10.000	10.000	10.000	10.000	10.000	9.684	9.518	9.518	9.515	9.515	9.515	9.434	8.899	8.023	7.744	7.095	6.946	8.917	9.615	9.769	10.000	10.000	10.000 1	10.000
Houston Pilots F - 63/64	9.006	9.232	8.907	8.435	9.043	9.723	10.000	10.000	10.000	10.000	10.000	10.000	10.000	10.000	10.000	10.000	10.000	9.511	9.346	9.346	9.356	9.356	9.356	9.339	9.119	8.342	8.271	7.721	7.702	9.896	10.000	10.000	10.000	10.000	10.000	9.842
Houston Pilots E - 51/52	9.006	9.019	8.551	8.322	9.024	9.696	10.000	10.000	10.000	10.000	10.000	10.000	10.000	10.000	10.000	10.000	10.000	9.365	9.291	9.291	9.304	9.304	9.284	9.256	9.138	8.445	8.410	7.924	7.775	9.979	9.890	9.653	9.383	9.547	9.292	9.139
Houston Pilots D - 37/38	8.852	8.664	8.251	8.234	8.979	9.587	9.956	10.000	10.000	10.000	10.000	10.000	10.000	10.000	9.669	10.000	10.000	9.365	9.365	9.365	9.373	9.373	9.291	9.250	9.113	8.307	8.197	7.653	7.313	9.058	8.921	8.698	8.345	8.436	8.232	8.203
Houston Pilots C - 25/26	8.621	8.361	8.100	8.191	8.877	9.363	9.732	10.000	10.000	10.000	10.000	10.000	10.000	9.819	9.286	10.000	10.000	9.307	9.307	9.307	9.319	9.319	9.235	9.173	9.091	8.416	8.312	7.873	7.579	8.706	8.480	8.312	8.292	8.286	8.197	8.237
Houston Pilots B - 11/12	8.513	8.199	8.125	8.222	8.801	9.132	9.496	9.893	9.916	10.000	10.000	10.000	9.781	9.461	9.081	10.000	10.000	9.202	9.202	9.202	9.222	9.222	9.124	9.070	8.982	8.610	8.508	8.254	8.057	8.843	8.554	8.466	8.473	8.467	8.373	8.422
Houston Pilots A - 1 & 2 Bravo	8.379	8.078	8.287	8.306	8.720	8.820	9.134	9.456	9.488	9.647	9.655	9.518	9.389	9.145	8.925	10.000	10.000	9.041	9.040	9.040	9.072	9.072	9.033	9.033	8.997	8.910	8.917	8.836	8.797	9.029	8.871	8.871	8.871	8.871	8.841	8.871

Confidence

See slides below for more info on reduced visibility Sunday AM.

Houston Pilots Wind Report







Sustained wind 13 MPH

Gusts 18 MPH

Wind from the N

Ws: 13

G:18

N

																05-08- 2022 Sun 7pm					05-09- 2022 Mon 12am	2022	2022			05-09- 2022 Mon 5am	2022			05-09- 2022 Mon 9am	05-09- 2022 Mon 10am	05-09- 2022 Mon 11am	05-09- 2022 Mon 12pm	2022	05-09- 2022 Mon 2pm	2022
Houston Pilots N - 610 Bridge	WS: 9 G:22 S	WS: 9 G:22 S	WS: 7 G:21 S	WS: 8 G:22 S	WS: 10 G:22 S	WS: 11 G:22 S	WS: 11 G:20 S		WS: 11 G:16 S	WS: 11 G:15 S	WS: 12 G:16 S	WS: 13 G:17 S	WS: 13 G:19 SSE	WS: 14 G:20 SSE	WS: 13 G:20 SSE	WS: 15 G:20 SSE	WS: 13 G:19 SSE	WS: 12 G:17 SSE	WS: 11 G:17 SSE	WS: 10 G:16 SSE	WS: 10 G:17 SSE	WS: 10 G:16 SSE	WS: 9 G:15 SSE	WS: 9 G:15 SSE	WS: 8 G:15 SSE	WS: 8 G:15 SSE	WS: 8 G:14 SSE	WS: 8 G:14 SSE	WS: 9 G:15 SSE	WS: 11 G:16 SSE	WS: 11 G:18 SSE	WS: 12 G:18 SSE	WS: 13 G:20 SSE	WS: 14 G:21 SSE	WS: 15 G:22 SSE	WS: 15 G:22 SSE
Houston Pilots M - Kinder 1	WS: 9 G:22 S	WS: 8 G:21 S	WS: 7 G:21 S	WS: 8 G:22 S	WS: 10 G:22 S	WS: 11 G:22 S	WS: 11 G:20 S	WS: 11 G:19 S	WS: 11 G:16 S	WS: 11 G:15 S	WS: 12 G:16 S	WS: 13 G:17 SSE	WS: 13 G:19 SSE	WS: 14 G:20 SSE	WS: 13 G:20 SSE	WS: 15 G:20 SSE	WS: 13 G:18 SSE	WS: 12 G:17 SSE	WS: 11 G:17 SSE	WS: 10 G:16 SSE	WS: 10 G:17 SSE	WS: 10 G:16 SSE	WS: 9 G:15 SSE	WS: 9 G:15 SSE	WS: 8 G:15 SSE	WS: 8 G:15 SSE	WS: 8 G:14 SSE	WS: 8 G:14 SSE	WS: 9 G:15 SSE	WS: 11 G:16 SSE	WS: 11 G:17 SSE	WS: 12 G:18 SSE	WS: 14 G:20 SSE	WS: 14 G:21 SSE	WS: 15 G:21 SSE	WS: 15 G:22 SSE
Houston Pilots L - Greens Bayou	WS: 9 G:22 S	WS: 8 G:21 S	WS: 7 G:20 S	WS: 8 G:21 S	WS: 10 G:22 S	WS: 11 G:22 S	WS: 11 G:20 S	WS: 10 G:19 S	WS: 11 G:16 S	WS: 11 G:15 S	WS: 12 G:16 SSE	WS: 13 G:18 SSE	WS: 14 G:19 SSE	WS: 14 G:20 SSE	WS: 13 G:20 SSE	WS: 15 G:19 SSE	WS: 13 G:18 SSE	WS: 12 G:17 SSE	WS: 11 G:16 SSE	WS: 10 G:16 SSE	WS: 10 G:16 SSE	WS: 10 G:16 SSE	WS: 9 G:15 SSE	WS: 9 G:15 S	WS: 9 G:15 SSE	WS: 8 G:15 SSE	WS: 8 G:14 SSE	WS: 9 G:14 SSE	WS: 9 G:15 SSE	WS: 11 G:16 SSE	WS: 11 G:17 SSE	WS: 12 G:18 SSE	WS: 14 G:19 SSE	WS: 14 G:20 SSE	WS: 15 G:21 SSE	WS: 16 G:21 SSE
Houston Pilots K - Shell Crude	WS: 9 G:22 S	WS: 8 G:21 S	WS: 8 G:20 S	WS: 8 G:21 S	WS: 10 G:22 S	WS: 11 G:22 S	WS: 11 G:20 S	WS: 11 G:18 S	WS: 11 G:16 S	WS: 11 G:16 S	WS: 12 G:16 SSE	WS: 13 G:18 SSE	WS: 14 G:19 SSE	WS: 14 G:20 SSE	WS: 14 G:20 SSE	WS: 15 G:19 SSE	WS: 13 G:18 SSE	WS: 12 G:17 SSE	WS: 11 G:16 SSE	WS: 11 G:16 SSE	WS: 10 G:17 SSE	WS: 10 G:16 SSE	WS: 10 G:15 SSE	WS: 9 G:15 S	WS: 9 G:15 SSE	WS: 9 G:15 SSE	WS: 9 G:14 SSE	WS: 9 G:14 SSE	WS: 10 G:15 SSE	WS: 11 G:16 SSE	WS: 12 G:18 SSE	WS: 13 G:18 SSE	WS: 14 G:19 SSE	WS: 15 G:20 SSE	WS: 15 G:21 SSE	WS: 16 G:22 SSE
Houston Pilots J - Lynchburg Ferries	WS: 9 G:22 S	WS: 9 G:22 S	WS: 8 G:20 S	WS: 8 G:21 S	WS: 10 G:22 S	WS: 11 G:21 S	WS: 11 G:20 S	WS: 11 G:17 S	WS: 11 G:16 S	WS: 12 G:16 SSE	WS: 13 G:17 SSE	WS: 14 G:18 SSE	WS: 14 G:19 SSE	WS: 14 G:20 SSE	WS: 14 G:21 SSE	WS: 16 G:19 SSE	WS: 14 G:18 SSE	WS: 13 G:17 SSE	WS: 12 G:17 SSE	WS: 12 G:16 SSE	WS: 11 G:17 SSE	WS: 11 G:16 SSE	WS: 11 G:16 SSE	WS: 10 G:16 S	WS: 10 G:15 SSE	WS: 9 G:15 SSE	WS: 9 G:14 SSE	WS: 10 G:15 SSE	WS: 10 G:15 SSE	WS: 12 G:17 SSE	WS: 13 G:18 SSE	WS: 13 G:18 SSE	WS: 14 G:19 SSE	WS: 15 G:20 SSE	WS: 16 G:21 SSE	WS: 17 G:22 SSE
Houston Pilots I - Exxon 3	WS: 11 G:23 S	WS: 10 G:22 S	WS: 9 G:21 S	WS: 9 G:21 S	WS: 11 G:22 S	WS: 12 G:21 S	WS: 12 G:21 S	WS: 12 G:18 S	WS: 12 G:17 S	WS: 12 G:16 SSE	WS: 14 G:18 SSE	WS: 14 G:19 SSE	WS: 15 G:20 SSE	WS: 15 G:21 SSE	WS: 15 G:22 SSE	WS: 16 G:19 SSE	WS: 14 G:18 SSE	WS: 14 G:17 SSE	WS: 13 G:17 SSE	WS: 13 G:17 SSE	WS: 12 G:17 SSE	WS: 12 G:17 SSE	WS: 12 G:17 SSE	WS: 11 G:16 S	WS: 10 G:16 SSE	WS: 10 G:16 S	WS: 10 G:16 SSE	WS: 10 G:16 SSE	WS: 11 G:16 SSE	WS: 13 G:17 SSE	WS: 13 G:18 SSE	WS: 14 G:19 SSE	WS: 15 G:20 SSE	WS: 16 G:21 SSE	WS: 16 G:21 SSE	WS: 17 G:22 SSE
Houston Pilots H - Morgans Point	WS: 15 G:24 S	WS: 12 G:23 S	WS: 12 G:22 S	WS: 12 G:21 S	WS: 13 G:23 S	WS: 13 G:22 S	WS: 13 G:22 S	WS: 13 G:20 S	WS: 13 G:18 S	WS: 13 G:17 SSE	WS: 15 G:18 SSE	WS: 15 G:20 SSE	WS: 16 G:21 SSE	WS: 16 G:21 SSE	WS: 17 G:22 SSE	WS: 16 G:20 SSE	WS: 15 G:19 SSE	WS: 15 G:19 SSE	WS: 14 G:19 SSE	WS: 14 G:18 SSE	WS: 14 G:19 SSE	WS: 13 G:19 SSE	WS: 13 G:18 SSE	WS: 12 G:18 S	WS: 12 G:17 SSE	WS: 12 G:17 S	WS: 11 G:17 SSE	WS: 12 G:17 SSE	WS: 12 G:17 SSE	WS: 13 G:18 SSE	WS: 14 G:19 SSE	WS: 14 G:19 SSE	WS: 15 G:20 SSE	WS: 16 G:20 SSE	WS: 16 G:21 SSE	
Houston Pilots G - 75/76	WS: 19 G:25 S	WS: 16 G:23 S	WS: 15 G:22 S	WS: 15 G:21 S	WS: 16 G:24 S	WS: 16 G:23 S	WS: 16 G:22 S	WS: 15 G:21 S	WS: 15 G:20 S	WS: 15 G:18 SSE	WS: 16 G:19 SSE	WS: 17 G:20 SSE	WS: 18 G:21 SSE	WS: 19 G:22 SSE	WS: 19 G:23 SSE	WS: 17 G:21 SSE	WS: 16 G:20 SSE	WS: 16 G:21 SSE	WS: 16 G:21 SSE	WS: 16 G:21 SSE	WS: 15 G:21 SSE	WS: 15 G:20 S	WS: 15 G:20 S	WS: 14 G:20 S	WS: 14 G:19 S	WS: 14 G:19 S	WS: 13 G:19 S	WS: 13 G:18 SSE	WS: 14 G:18 SSE	WS: 14 G:19 SSE	WS: 15 G:19 SSE	WS: 15 G:20 SSE	WS: 15 G:20 SSE	WS: 16 G:20 SSE	WS: 16 G:20 SE	WS: 17 G:21 SE
	WS: 20 G:26 S	WS: 17 G:24 S	WS: 16 G:23 S	WS: 16 G:22 S	WS: 17 G:24 S	WS: 17 G:24 S	WS: 17 G:22 S	WS: 15 G:20 S	WS: 16 G:20 S	WS: 16 G:19 S	WS: 17 G:19 SSE	WS: 18 G:20 SSE	WS: 19 G:21 SSE	WS: 19 G:22 SSE	WS: 20 G:22 SSE	WS: 17 G:21 SSE	WS: 17 G:21 SSE	WS: 17 G:21 SSE	WS: 17 G:21 SSE	WS: 17 G:21 SSE	WS: 16 G:21 SSE	WS: 16 G:21 S	WS: 16 G:21 S	WS: 15 G:20 S	WS: 15 G:20 S	WS: 15 G:20 S	WS: 15 G:19 SSE	WS: 14 G:19 SSE	WS: 15 G:19 SSE	WS: 15 G:20 SSE	WS: 15 G:20 SSE	WS: 15 G:20 SSE	WS: 16 G:20 SSE	WS: 16 G:20 SSE	WS: 16 G:20 SSE	
Houston Pilots E - 51/52	WS: 19 G:25 S	WS: 18 G:24 S	WS: 16 G:22 S	WS: 16 G:22 S	WS: 17 G:24 S	WS: 18 G:24 S	WS: 17 G:23 S	WS: 16 G:20 S	WS: 16 G:20 S	WS: 16 G:19 S	WS: 17 G:19 S	WS: 18 G:20 S	WS: 18 G:20 S	WS: 19 G:22 SSE	WS: 20 G:22 SSE	WS: 17 G:21 SSE	WS: 17 G:21 SSE	WS: 17 G:21 SSE	WS: 17 G:22 SSE	WS: 17 G:22 SSE	WS: 17 G:21 SSE	WS: 17 G:21 S	WS: 16 G:21 S	WS: 16 G:21 S	WS: 16 G:21 S	WS: 15 G:20 S	WS: 15 G:20 SSE	WS: 15 G:19 SSE	WS: 15 G:19 SSE	WS: 16 G:20 SSE	WS: 16 G:20 SSE	WS: 16 G:20 SSE	WS: 16 G:20 SSE	WS: 16 G:20 SSE	WS: 16 G:20 SSE	
	WS: 18 G:25 S	WS: 17 G:23 S	WS: 16 G:22 S	WS: 16 G:22 S	WS: 17 G:24 S	WS: 18 G:24 S	WS: 17 G:23 S	WS: 16 G:21 S	WS: 16 G:19 S	WS: 16 G:18 S	WS: 16 G:19 S	WS: 17 G:20 S	WS: 18 G:20 S	WS: 18 G:21 SSE	WS: 19 G:22 SSE	WS: 17 G:21 SSE	WS: 17 G:20 SSE	WS: 17 G:21 SSE	WS: 18 G:22 SSE	WS: 17 G:21 SSE	WS: 17 G:21 SSE	WS: 17 G:21 SSE	WS: 17 G:21 S	WS: 16 G:21 S	WS: 16 G:20 SSE	WS: 16 G:21 SSE	WS: 16 G:20 SSE	WS: 15 G:19 SSE	WS: 16 G:20 SSE	WS: 16 G:20 SSE	WS: 16 G:19 SSE	WS: 16 G:20 SSE	WS: 16 G:19 SSE	WS: 16 G:19 SSE	WS: 16 G:19 SSE	
Houston Pilots C - 25/26	WS: 16 G:25 S	WS: 15 G:23 S	WS: 14 G:21 S	WS: 14 G:22 S	WS: 15 G:23 S	WS: 16 G:23 S	WS: 16 G:22 S	WS: 15 G:21 S	WS: 15 G:19 S	WS: 14 G:18 S	WS: 15 G:18 S	WS: 16 G:19 S	WS: 16 G:19 S	WS: 17 G:20 S	WS: 17 G:21 SSE	WS: 17 G:20 SSE	WS: 17 G:20 SSE	WS: 17 G:20 SSE	WS: 17 G:21 SSE	WS: 17 G:21 SSE	WS: 17 G:21 SSE	WS: 17 G:20 SSE	WS: 17 G:20 S	WS: 16 G:20 SSE	WS: 16 G:20 SSE	WS: 16 G:20 SSE	WS: 16 G:20 SSE	WS: 15 G:19 SSE	WS: 16 G:19 SSE	WS: 16 G:19 SSE	WS: 16 G:19 SSE	WS: 15 G:19 SSE	WS: 15 G:19 SSE	WS: 15 G:19 SSE	WS: 15 G:19 SSE	WS: 16 G:19 SE
Houston Pilots B - 11/12	WS: 17 G:25 S	WS: 16 G:23 S	WS: 14 G:21 S	WS: 14 G:22 S	WS: 15 G:22 S		WS: 16 G:23 S	WS: 15 G:21 S	WS: 15 G:19 S	WS: 14 G:18 S	WS: 14 G:18 S	WS: 15 G:19 S	WS: 16 G:19 S	WS: 16 G:20 SSE	WS: 17 G:20 SSE	WS: 17 G:20 SSE	WS: 17 G:20 SSE	WS: 17 G:20 SSE	WS: 18 G:21 SSE	WS: 18 G:21 SSE	WS: 18 G:21 SSE	WS: 17 G:21 SSE	WS: 17 G:20 SSE	WS: 17 G:20 SSE	WS: 16 G:20 SSE	WS: 16 G:20 SSE	WS: 16 G:20 SSE	WS: 16 G:19 SSE	WS: 16 G:19 SSE	WS: 16 G:20 SSE	WS: 16 G:19 SSE	WS: 16 G:19 SSE	WS: 15 G:19 SSE	WS: 15 G:18 SSE	WS: 15 G:19 SSE	WS: 16 G:19 SE
Houston Pilots A - 1 & 2 Bravo	WS: 19 G:26 S	WS: 18 G:24 S	WS: 16 G:21 S	WS: 17 G:22 S	WS: 17 G:22 S	WS: 18 G:23 S	WS: 18 G:23 S	WS: 16 G:21 S	WS: 15 G:19 S	WS: 14 G:18 S	WS: 14 G:18 S	WS: 16 G:19 S	WS: 16 G:19 S	WS: 17 G:20 SSE	WS: 18 G:20 SSE	WS: 17 G:21 SSE	WS: 17 G:21 SSE	WS: 18 G:21 SSE	WS: 19 G:22 SSE	WS: 19 G:22 SSE	WS: 19 G:22 SSE	WS: 19 G:22 SSE	WS: 18 G:21 SSE	WS: 18 G:21 SSE	WS: 17 G:21 SSE	WS: 17 G:21 SSE	WS: 17 G:21 SSE	WS: 17 G:21 SSE	WS: 17 G:21 SSE	WS: 17 G:21 SSE	WS: 17 G:20 SSE	WS: 17 G:20 SSE		WS: 15 G:18 SSE		

See slides below for official thoughts on winds.

Houston Pilots Extended Range Visibility Report





Wednesday, 5/11/22

Not anticipating fog on Wednesday with drier air.

Thursday, 5/12/22

Normal

Currently not favoring fog on Thursday.

Confidence

Above Normal

Below Normal

Confidence Above Below

Normal

Friday, 5/13/22

Not anticipating fog on Friday due to drier air.

Daily Fog Chance

Wednesday AM

Thursday AM

Friday AM

Unlikely

Unlikely

Confidence

Above Normal

Below Normal

Houston Pilots: Sun. 5/8/2022





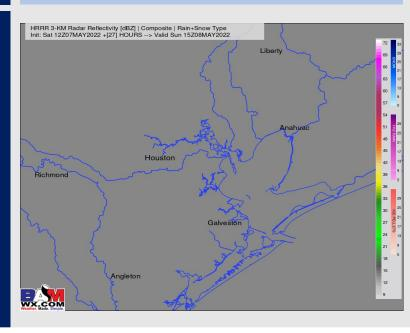
Forecast Discussion

Precip: Favoring dry conditions for today into the overnight period.

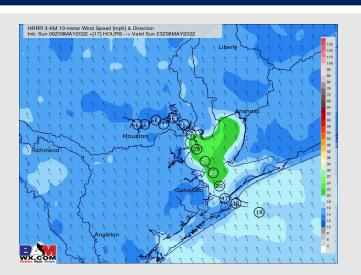
Wind: Sustained winds out of the S are anticipated to be 10-15 MPH through 2PM, with gusts up to 20MPH. Sustained winds increasing to 15-20 MPH for the late afternoon into early evening, with gusts up to 25MPH. Temps: Sunday's highs will be in the mid to upper 80s for much of the Galveston Bay areas, mid to upper 90s for HOU metro and points NW for Sunday.

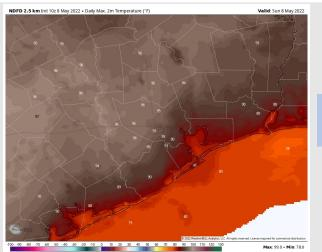
Visibility: Not anticipating widespread fog for Sunday.

Precip Forecast: 10 AM CT



Wind Speed: 6 PM CT





High Temps Sunday

Houston Pilots: Mon. 5/9/2022





Forecast Discussion

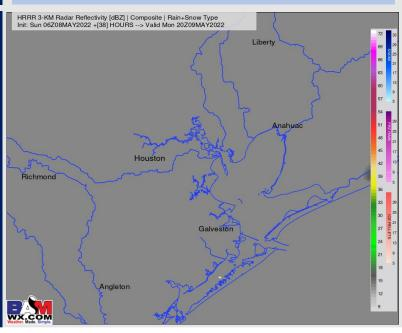
Precip: Dry conditions are favored to continue into Monday.

Wind: Sustained winds look to be 20-25 MPH out of the S through 12PM, with gusts up to 28-30 MPH possible for the entire period. Sustained winds will begin to decrease during the afternoon hours, veering SE at 15-20 MPH. Winds expected to increase to 20-25MPH after dusk.

Temps: High temps on Monday reach the mid to upper 80s F for the stations, low 90s F towards Hou metro area.

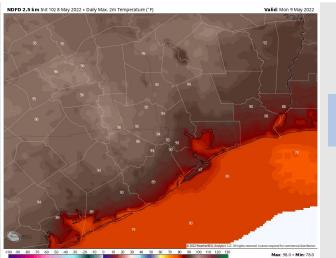
Visibility: Not favoring fog at this time but risk is not 0. Monitoring a potential for isolated, patchy fog, with more details in afternoon update.

Precip Forecast: 3 PM CT



Wind Gusts: 6 PM CT





High Temps Monday

Houston Pilots: Tue. 5/10/2022





Forecast Discussion

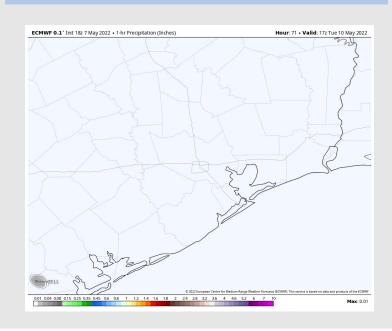
Precip: Favoring dry conditions for Tuesday.

Wind: Winds look to continue at 20-25 MPH out of the SE throughout the morning hours on Tuesday with gusts up to 30 MPH possible. Favoring sustained winds and gusts to decrease into the afternoon at 15-20MPH with gusts up to 30MPH possible.

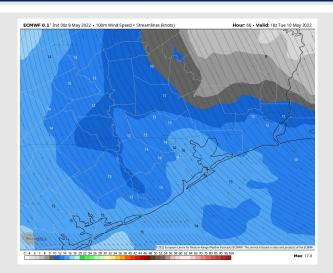
Temps: Highs on Tuesday sit in the mid to upper 80s F, warmer towards Houston metro area.

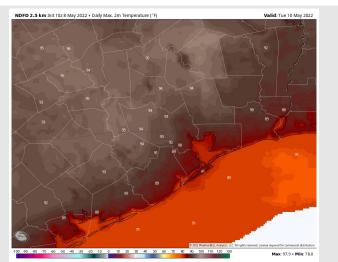
Visibility: Currently not anticipating fog on Tuesday.

Precip Forecast: 12 PM CT



Wind Speed 1 PM CT



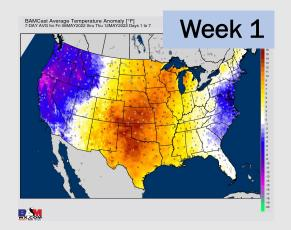


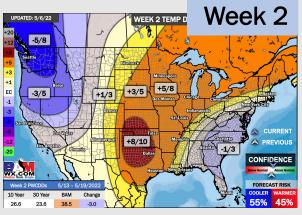
High Temps Tuesday

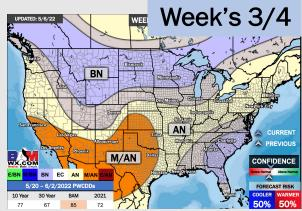
Houston Pilots: 5/8/22

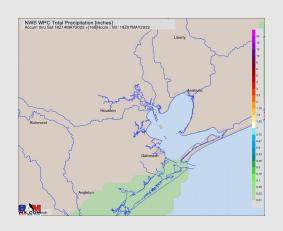


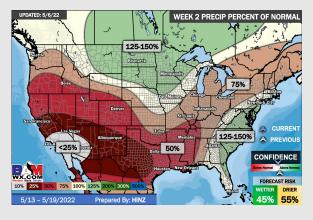


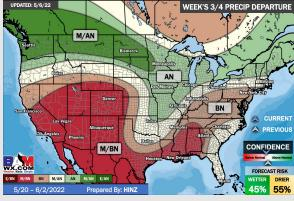












- Anticipating overall dry conditions for this week. Temps continue to average out above normal this week.
- Much below normal precipitation is favored for the week 2 timeframe. Temperatures to continue to run above normal for the weeks 2 timeframe.
- Continue to anticipate the best storm threat to stay north of the HOU area. This will keep temperatures up and moisture risks at below normal for the weeks 3/4.