# Houston Pilots Forecast Package

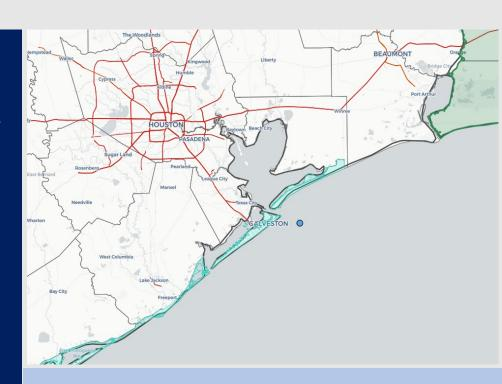
Updated: 2:00 PM CT

Wednesday, May 25, 2022

Forecaster: Vince Bryan

### **Weather Headlines**

- Not seeing a fog threat over at least the next several days.
- With the front behind us, quieter weather is expected over the next few days.
- Winds will generally stay calmer the next few days before the next potential rise in winds into Sunday.



Radar/ NWS Alerts: 2:00 PM CT



As always, please do not hesitate to reach out to us with any forecast questions via the chat option on the Weather Porthole or our on-call number, (317)-560-8122 press 1 for forecast questions.

# **Houston Pilots Visibility Report**







Time			05-25- 2022 Wed 2pm						05-25- I 2022 Wed 8pm	05-25- 2022 Wed 9pm	05-25- 2022 Wed 10pm	05-25- 2022 Wed 11pm	05-26- 2022 Thu 12am	05-26- 2022 Thu 1am											05-26- 2022 Thu 12pm			05-26- 2022 Thu 3pm				05-26- 2022 Thu 7pm			2022 Thu 2	05-26- 2022 Thu 11pm
Houston Pilots N - 610 Bridge	10.000	10.000	10.000	9.475	6.932	7.565	9.608	10.000	10.000	10.000	10.000	10.000	10.000	10.000	10.000	10.000	10.000	10.000	8.417	5.833	8.876	10.000	10.000	10.000	10.000	10.000	10.000	10.000	10.000	10.000	10.000	10.000	10.000	10.000	10.000 1	10.000
Houston Pilots M - Kinder 1	10.000	10.000	10.000	9.368	6.932	7.388	9.435	10.000	10.000	10.000	10.000	10.000	10.000	10.000	10.000	10.000	10.000	10.000	8.391	5.869	8.943	10.000	10.000	10.000	10.000	10.000	10.000	10.000	10.000	10.000	10.000	10.000	10.000	10.000	10.000 1	10.000
Houston Pilots L - Greens Bayou	10.000	10.000	10.000	9.164	6.931	7.093	9.190	10.000	10.000	10.000	10.000	10.000	10.000	10.000	10.000	10.000	10.000	10.000	8.273	5.942	8.962	10.000	10.000	10.000	10.000	10.000	10.000	10.000	10.000	10.000	10.000	10.000	10.000	10.000	10.000 1	10.000
Houston Pilots K - Shell Crude	10.000	10.000	10.000	9.128	6.932	7.013	8.963	10.000	9.981	10.000	10.000	10.000	10.000	10.000	10.000	10.000	10.000	10.000	8.214	6.004	8.958	10.000	10.000	10.000	10.000	10.000	10.000	10.000	10.000	10.000	10.000	10.000	10.000	10.000	10.000 1	10.000
Houston Pilots J - Lynchburg Ferries	10.000	10.000	10.000	9.132	6.940	7.033	8.983	10.000	10.000	10.000	10.000	10.000	10.000	10.000	10.000	10.000	10.000	10.000	8.094	6.040	8.958	10.000	10.000	10.000	10.000	10.000	10.000	10.000	10.000	10.000	10.000	10.000	10.000	10.000	10.000 1	10.000
Houston Pilots I - Exxon 3	10.000	10.000	10.000	9.345	7.099	6.995	8.703	10.000	9.743	10.000	10.000	10.000	10.000	10.000	10.000	10.000	10.000	10.000	8.315	6.339	8.957	10.000	10.000	10.000	10.000	10.000	10.000	10.000	10.000	10.000	10.000	10.000	10.000	10.000	10.000 1	10.000
Houston Pilots H - Morgans Point	10.000	10.000	10.000	9.510	7.259	6.944	8.422	9.814	9.307	10.000	10.000	10.000	10.000	10.000	10.000	10.000	10.000	10.000	8.932	7.092	8.958	10.000	10.000	10.000	10.000	10.000	10.000	10.000	10.000	10.000	10.000	10.000	10.000	10.000	10.000 1	10.000
Houston Pilots G - 75/76	10.000	10.000	10.000	9.656	7.424	6.931	8.061	9.481	8.673	10.000	10.000	10.000	10.000	10.000	10.000	10.000	10.000	10.000	9.851	8.257	9.204	10.000	10.000	10.000	10.000	10.000	10.000	10.000	10.000	10.000	10.000	10.000	10.000	10.000	10.000 1	10.000
Houston Pilots F - 63/64	10.000	10.000	10.000	9.784	7.617	6.931	7.895	9.198	8.154	10.000	10.000	10.000	10.000	10.000	10.000	10.000	10.000	10.000	10.000	9.464	9.697	10.000	10.000	10.000	10.000	10.000	10.000	10.000	10.000	10.000	10.000	10.000	10.000	10.000	10.000 1	10.000
Houston Pilots E - 51/52	10.000	10.000	10.000	9.876	7.879	6.931	7.872	8.992	7.945	9.993	10.000	10.000	10.000	10.000	10.000	10.000	10.000	10.000	10.000	10.000	10.000	10.000	10.000	10.000	10.000	10.000	10.000	10.000	10.000	10.000	10.000	10.000	10.000	10.000	10.000 1	10.000
Houston Pilots D - 37/38	10.000	10.000	10.000	9.888	8.111	7.024	7.815	8.874	7.924	9.823	10.000	10.000	10.000	10.000	10.000	10.000	10.000	10.000	10.000	10.000	10.000	10.000	10.000	10.000	10.000	10.000	10.000	10.000	10.000	10.000	10.000	10.000	10.000	10.000	10.000 1	10.000
Houston Pilots C - 25/26	10.000	10.000	10.000	9.916	8.456	7.381	7.784	8.816	7.924	9.695	10.000	10.000	10.000	10.000	10.000	10.000	10.000	10.000	10.000	10.000	10.000	10.000	10.000	10.000	10.000	10.000	10.000	10.000	10.000	10.000	10.000	10.000	10.000	10.000	10.000 1	10.000
Houston Pilots B - 11/12	10.000	10.000	10.000	10.000	8.938	7.841	7.856	9.086	7.924	9.800	10.000	10.000	10.000	10.000	10.000	10.000	10.000	10.000	10.000	10.000	10.000	10.000	10.000	10.000	10.000	10.000	10.000	10.000	10.000	10.000	10.000	10.000	10.000	10.000	10.000 1	10.000
Houston Pilots A - 1 & 2 Bravo	10.000	10.000	10.000	10.000	9.841	8.788	7.885	9.589	8.149	10.000	10.000	10.000	10.000	10.000	10.000	10.000	10.000	10.000	10.000	10.000	10.000	10.000	10.000	10.000	10.000	10.000	10.000	10.000	10.000	10.000	10.000	10.000	10.000	10.000	10.000 1	10.000

# **Houston Pilots Wind Report**







Sustained wind 13 MPH

Gusts 18 MPH

Wind from the N

Example

WS: 13

G:18

N

Time		05-25- 2022 Wed 1pm			05-25- 2022 Wed 4pm				05-25- 2022 Wed 8pm	05-25- 2022 Wed 9pm				05-26- 2022 Thu 1am	05-26- 2022 Thu 2am		05-26- 2022 Thu 4am			05-26- 2022 Thu 7am			05-26- 2022 Thu 10am		05-26- 2022 Thu 12pm						05-26- 2022 Thu 6pm	05-26- 2022 Thu 7pm	05-26- 2022 Thu 8pm	05-26- 2022 Thu 9pm		05-26- 2022 Thu 11pm
Houston Pilots N - 610 Bridge	WS: 7 G:9 NW	WS: 10 G:16 NW	WS: 12 G:18 NW	WS: 9 G:13 NW	WS: 8 G:12 NW	WS: 7 G:8 WNW	WS: 7 G:10 WNW	WS: 5 G:8 NW	WS: 4 G:8 NW	WS: 5 G:10 NW	WS: 5 G:11 NW	WS: 5 G:13 NNW	WS: 4 G:13 N	WS: 2 G:7 ESE	WS: 4 G:6 SE	WS: 2 G:3 SSE	WS: 2 G:3 S	WS: 2 G:2 SSW	WS: 2 G:2 SW	WS: 2 G:3 SW	WS: 3 G:4 SSW	WS: 5 G:7 SSW	WS: 5 G:9 SW	WS: 7 G:11 SW	WS: 7 G:12 WSW	WS: 7 G:14 W	WS: 6 G:15 W	WS: 5 G:16 WNW	WS: 6 G:16 WNW	WS: 5 G:15 WNW	WS: 5 G:14 WSW	WS: 6 G:12 S	WS: 6 G:12 S	WS: 5 G:13 S	WS: 5 G:12 S	WS: 5 G:11 SSW
Houston Pilots M - Kinder 1	WS: 7 G:9 NW	WS: 10 G:16 NW	WS: 12 G:18 NW	WS: 9 G:13 NW	WS: 8 G:11 NW	WS: 7 G:9 WNW	WS: 7 G:10 WNW	WS: 5 G:8 WNW	WS: 4 G:8 NW	WS: 5 G:10 NW	WS: 5 G:11 NW	WS: 5 G:13 NNW	WS: 4 G:13 N	WS: 3 G:6 ESE	WS: 3 G:6 SE	WS: 2 G:3 SSE	WS: 2 G:2 S	WS: 2 G:2 SSW	WS: 2 G:2 SW	WS: 2 G:2 SW	WS: 3 G:4 SSW	WS: 5 G:7 SSW	WS: 5 G:9 SW	WS: 6 G:11 SW	WS: 7 G:12 WSW	WS: 7 G:14 W	WS: 6 G:15 W	WS: 5 G:15 WNW	WS: 6 G:16 WNW	WS: 5 G:15 WNW	WS: 5 G:14 SW	WS: 6 G:12 S	WS: 5 G:12 S	WS: 5 G:13 S	WS: 5 G:12 S	WS: 5 G:10 SSW
Houston Pilots L - Greens Bayou	WS: 7 G:9 NW	WS: 11 G:16 NW	WS: 12 G:18 NW	WS: 9 G:12 NW	WS: 8 G:11 NW	WS: 7 G:9 WNW	WS: 8 G:11 WNW	WS: 5 G:8 WNW	WS: 4 G:8 NW	WS: 5 G:9 NW	WS: 5 G:11 NNW	WS: 5 G:12 NNW	WS: 4 G:13 N	WS: 3 G:6 ESE	WS: 3 G:6 SE	WS: 2 G:2 SSE	WS: 2 G:2 S	WS: 2 G:2 SSW	WS: 2 G:2 SW	WS: 2 G:2 SW	WS: 3 G:3 SSW	WS: 5 G:6 SSW	WS: 5 G:9 SSW	WS: 6 G:10 SW	WS: 7 G:11 WSW	WS: 7 G:14 W	WS: 6 G:15 W	WS: 6 G:15 WNW	WS: 6 G:15 WNW	WS: 6 G:15 WSW	WS: 6 G:13 SSW	WS: 6 G:12 S	WS: 5 G:12 S	WS: 5 G:13 S	WS: 5 G:12 S	WS: 5 G:10 SSW
Houston Pilots K - Shell Crude	WS: 8 G:12 NW	WS: 11 G:16 NW	WS: 12 G:18 NW	WS: 8 G:11 NW	WS: 8 G:11 NW	WS: 7 G:9 WNW	WS: 9 G:12 WNW	WS: 5 G:8 WNW	WS: 4 G:8 NW	WS: 5 G:10 NW	WS: 4 G:11 NNW	WS: 5 G:12 NNW	WS: 4 G:13 N	WS: 3 G:6 ESE	WS: 3 G:6 ESE	WS: 2 G:3 SSE	WS: 2 G:2 SSE	WS: 2 G:2 SSW	WS: 2 G:2 SW	WS: 2 G:2 WSW	WS: 2 G:3 SW	WS: 5 G:6 SSW	WS: 5 G:9 SSW	WS: 6 G:10 SW	WS: 7 G:11 WSW	WS: 7 G:13 WSW	WS: 6 G:14 W	WS: 6 G:15 WNW	WS: 6 G:15 W	WS: 6 G:14 SW	WS: 6 G:13 S	WS: 6 G:12 S	WS: 5 G:12 S	WS: 6 G:13 S	WS: 5 G:12 SSW	WS: 5 G:11 SSW
Houston Pilots J - Lynchburg Ferries	WS: 8 G:12 WNW	WS: 12 G:16 NW	WS: 12 G:18 NW	WS: 7 G:10 NNW	WS: 8 G:11 NW	WS: 7 G:9 NW	WS: 8 G:12 WNW	WS: 5 G:8 WNW	WS: 4 G:9 NW	WS: 4 G:10 NNW	WS: 4 G:12 NNW	WS: 4 G:12 NNW	WS: 4 G:13 N	WS: 3 G:6 ESE	WS: 3 G:6 ESE	WS: 3 G:3 S	WS: 3 G:3 S	WS: 2 G:3 SSW	WS: 2 G:3 SW	WS: 3 G:3 WSW	WS: 3 G:4 SW	WS: 5 G:6 SSW	WS: 6 G:9 SSW	WS: 7 G:10 SW	WS: 7 G:11 WSW	WS: 8 G:13 WSW	WS: 7 G:14 W	WS: 7 G:15 W	WS: 7 G:15 WSW	WS: 7 G:14 SSW	WS: 7 G:13 S	WS: 7 G:12 S	WS: 6 G:13 S	WS: 6 G:13 S	WS: 6 G:12 SSW	WS: 5 G:11 SSW
Houston Pilots I - Exxon 3	WS: 9 G:13 WNW	WS: 12 G:16 WNW	WS: 13 G:19 NW	WS: 6 G:9 NNW	WS: 8 G:10 NW	WS: 6 G:9 NW	WS: 8 G:12 WNW	WS: 5 G:9 NW	WS: 5 G:10 NW	WS: 4 G:11 NNW	WS: 3 G:13 NNW	WS: 4 G:14 NW	WS: 4 G:15 N	WS: 3 G:8 E	WS: 3 G:7 ENE	WS: 3 G:4 SE	WS: 3 G:3 SE	WS: 3 G:3 S	WS: 3 G:3 SSW	WS: 3 G:4 WSW	WS: 3 G:4 SSW	WS: 5 G:7 SSW	WS: 6 G:9 SSW	WS: 7 G:10 SW	WS: 7 G:11 WSW	WS: 8 G:13 WSW	WS: 7 G:14 WSW	WS: 7 G:14 SW	WS: 7 G:14 SSW	WS: 7 G:14 S	WS: 8 G:14 S	WS: 7 G:13 S	WS: 7 G:14 S	WS: 7 G:14 S	WS: 6 G:13 SSW	WS: 6 G:12 SSW
Houston Pilots H - Morgans Point	WS: 9 G:13 WNW	WS: 12 G:16 WNW	WS: 14 G:20 NW	WS: 6 G:8 NNW	WS: 8 G:11 NW	WS: 7 G:10 NW	WS: 9 G:12 NW	WS: 7 G:10 NW	WS: 6 G:10 NW	WS: 6 G:12 NNW	WS: 5 G:14 NNW	WS: 6 G:15 W	WS: 6 G:17 N	WS: 5 G:11 NE	WS: 5 G:9 NNE	WS: 4 G:5 NE	WS: 3 G:4 E	WS: 3 G:5 S	WS: 3 G:4 SSW	WS: 4 G:5 SW	WS: 4 G:5 SSW	WS: 5 G:7 SSW	WS: 6 G:8 SSW	WS: 6 G:9 SSW	WS: 6 G:11 SW	WS: 7 G:12 SW	WS: 7 G:13 SSW	WS: 7 G:13 S	WS: 8 G:14 SSE	WS: 8 G:14 SSE	WS: 8 G:14 S	WS: 8 G:14 S	WS: 8 G:15 S	WS: 8 G:15 S	WS: 8 G:14 SSW	WS: 7 G:14 SSW
Houston Pilots G - 75/76	WS: 11 G:12 WNW	WS: 14 G:16 WNW	WS: 17 G:19 NW	WS: 6 G:9 NNW	WS: 9 G:11 NW	WS: 7 G:10 NNW	WS: 9 G:13 NW	WS: 10 G:11 NW	WS: 10 G:11 NW	WS: 10 G:12 NNW	WS: 10 G:14 NNW	WS: 10 G:15 NNW	WS: 11 G:17 N	WS: 11 G:14 NNE	WS: 8 G:9 NNE	WS: 5 G:7 NNE	WS: 4 G:6 NE	WS: 4 G:6 ESE	WS: 4 G:6 SSE	WS: 4 G:6 S	WS: 5 G:6 S	WS: 5 G:8 S	WS: 6 G:9 SSW	WS: 6 G:9 SSW	WS: 6 G:10 S	WS: 7 G:11 S	WS: 7 G:12 SSE	WS: 7 G:12 SSE	WS: 8 G:14 SSE	WS: 9 G:14 SSE	WS: 9 G:14 S	WS: 9 G:16 S	WS: 10 G:16 S	WS: 10 G:17 SSW	WS: 9 G:17 SSW	WS: 9 G:17 SSW
Houston Pilots F - 63/64	WS: 10 G:12 WNW	WS: 14 G:17 WNW	WS: 16 G:17 NW	WS: 8 G:11 NNW	WS: 8 G:11 NW	WS: 8 G:10 NNW	WS: 8 G:13 NNW	WS: 10 G:11 NW	WS: 11 G:12 NW	WS: 12 G:13 NW	WS: 13 G:14 NNW	WS: 12 G:13 NNW	WS: 14 G:15 N	WS: 15 G:16 NE	WS: 9 G:9 N	WS: 6 G:8 N	WS: 5 G:7 NNE	WS: 5 G:6 E	WS: 5 G:6 SE	WS: 5 G:6 SSE	WS: 5 G:6 S	WS: 5 G:8 S	WS: 6 G:9 SSW	WS: 6 G:9 SSW	WS: 6 G:10 S	WS: 7 G:11 SSE	WS: 7 G:12 SSE	WS: 8 G:13 SSE	WS: 9 G:14 SSE	WS: 9 G:14 S	WS: 10 G:15 S	WS: 10 G:16 S	WS: 10 G:17 S	WS: 10 G:17 SSW	WS: 10 G:17 SSW	WS: 10 G:17 SSW
Houston Pilots E - 51/52	WS: 10 G:11 WNW	WS: 15 G:18 NW	WS: 14 G:15 NW	WS: 11 G:12 NNW	WS: 9 G:12 NW	WS: 8 G:10 NNW	WS: 7 G:12 NNW	WS: 6 G:10 W	WS: 11 G:11 NW	WS: 12 G:12 NW	WS: 13 G:13 NNW	WS: 11 G:12 NNW	WS: 13 G:14 N	WS: 16 G:17 SSW	WS: 9 G:10 E	WS: 7 G:9 NNE	WS: 6 G:7 NNE	WS: 5 G:7 ENE	WS: 5 G:7 ESE	WS: 5 G:6 SSE	WS: 5 G:7 S	WS: 5 G:8 S	WS: 6 G:9 SSW	WS: 6 G:9 SSW	WS: 6 G:10 SSW	WS: 7 G:11 S	WS: 8 G:12 S	WS: 8 G:13 SSE	WS: 9 G:14 S	WS: 9 G:15 S	WS: 10 G:16 S	WS: 10 G:17 S	WS: 11 G:17 S	WS: 11 G:17 SSW	WS: 10 G:17 SSW	WS: 11 G:17 SSW
Houston Pilots D - 37/38	WS: 10 G:12 WNW	WS: 16 G:20 NW	WS: 11 G:12 NW	WS: 13 G:13 NNW	WS: 10 G:12 NNW	WS: 8 G:10 NW	WS: 7 G:12 NNW	WS: 4 G:9 S	WS: 8 G:9 NW	WS: 10 G:11 NW	WS: 12 G:13 NNW	WS: 11 G:11 NNW	WS: 12 G:13 WNW	WS: 16 G:16 NW	WS: 10 G:10 E	WS: 8 G:10 NNE	WS: 6 G:8 NNE	WS: 5 G:7 ENE	WS: 5 G:7 ESE	WS: 4 G:6 SE	WS: 5 G:7 SSE	WS: 5 G:8 S	WS: 6 G:9 S	WS: 6 G:9 SSW	WS: 7 G:10 SSW	WS: 7 G:11 S	WS: 8 G:12 S	WS: 9 G:13 S	WS: 9 G:14 S	WS: 10 G:14 S	WS: 10 G:16 S	WS: 10 G:17 S	WS: 10 G:17 S	WS: 11 G:17 SSW	WS: 11 G:17 SSW	WS: 11 G:17 SSW
Houston Pilots C - 25/26	WS: 12 G:13 WNW	WS: 15 G:19 WNW	WS: 9 G:10 NNW	WS: 12 G:13 NNW	WS: 11 G:12 NNW	WS: 9 G:10 NNW	WS: 7 G:11 NNW	WS: 4 G:9 S	WS: 5 G:8 SSW	WS: 9 G:10 NW	WS: 11 G:12 NNW	WS: 9 G:10 NNW	WS: 11 G:13 W	WS: 13 G:15 NW	WS: 10 G:12 ENE	WS: 8 G:10 N	WS: 6 G:8 NNE	WS: 5 G:7 NE	WS: 4 G:6 E	WS: 4 G:6 ESE	WS: 4 G:6 SSE	WS: 5 G:8 SSE	WS: 6 G:8 S	WS: 6 G:9 SSW	WS: 7 G:9 SSW	WS: 7 G:10 S	WS: 8 G:11 S	WS: 8 G:12 S	WS: 9 G:13 S	WS: 9 G:14 S	WS: 9 G:15 S	WS: 10 G:16 S	WS: 10 G:16 SSW	WS: 10 G:16 SSW	WS: 10 G:16 SSW	WS: 10 G:16 SSW
Houston Pilots B - 11/12	WS: 13 G:14 WNW	WS: 13 G:18 WNW	WS: 7 G:8 NNW	WS: 12 G:13 NW	WS: 12 G:13 NNW	WS: 10 G:11 NW	WS: 8 G:10 NW	WS: 6 G:10 WNW	WS: 5 G:9 SW	WS: 6 G:8 NW	WS: 9 G:11 NW	WS: 8 G:10 NNW	WS: 10 G:12 WNW	WS: 12 G:14 SW	WS: 11 G:13 NE	WS: 8 G:11 N	WS: 7 G:9 NNE	WS: 6 G:8 NE	WS: 5 G:6 ENE	WS: 4 G:6 ESE	WS: 5 G:7 SE	WS: 5 G:7 SSE	WS: 6 G:8 S	WS: 6 G:9 S	WS: 7 G:9 SSW	WS: 7 G:10 S	WS: 8 G:11 S	WS: 8 G:12 S	WS: 9 G:13 S	WS: 9 G:14 S	WS: 9 G:15 S	WS: 10 G:16 S	WS: 10 G:16 SSW	WS: 10 G:16 SSW	WS: 10 G:17 SSW	WS: 11 G:16 SSW
Houston Pilots A - 1 & 2 Bravo	WS: 11 G:15 W	WS: 12 G:13 WNW	WS: 5 G:8 NW	WS: 11 G:12 NW	WS: 13 G:13 NW	WS: 11 G:12 NW	WS: 10 G:10 NW	WS: 8 G:10 NW	WS: 8 G:11 NNW	WS: 8 G:10 NNW	WS: 11 G:11 NNW	WS: 11 G:11 NNW	WS: 11 G:11 N	WS: 14 G:14 NNW	WS: 15 G:16 N	WS: 10 G:13 N	WS: 9 G:11 NNE	WS: 7 G:9 NE	WS: 6 G:7 ENE	WS: 5 G:7 ENE	WS: 5 G:7 ESE	WS: 5 G:7 SE	WS: 6 G:8 S	WS: 6 G:9 S	WS: 7 G:9 S	WS: 8 G:9 SSW	WS: 8 G:10 SSW	WS: 8 G:11 S	WS: 9 G:12 S	WS: 9 G:13 S	WS: 10 G:15 S	WS: 10 G:16 S	WS: 10 G:16 S	WS: 11 G:17 SSW	WS: 11 G:17 SSW	WS: 12 G:17 SSW

See slides below for official thoughts on winds.

### Houston Pilots Extended Range Visibility Report





#### Saturday 5/28/22

Currently not anticipating fog on Saturday with drier air settling in.

#### Sunday 5/29/22

Normal

Drier air continues for Sunday, not seeing a fog signal for Sunday.



Above Below Normal Normal

# Confidence Above Below

Normal

#### Monday 5/30/22

Currently not anticipating fog on Monday.

Daily Fog Chance

Saturday AM

Sunday AM

Monday AM

Unlikely

Unlikely

### Confidence

Above Below Normal Normal

## Houston Pilots: Wed. 5/25/2022





#### **Forecast Discussion**

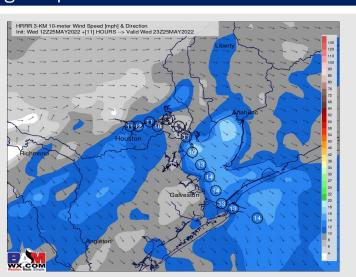
Precip: A 20-30% chance of a very isolated shower will be possible from 9 PM this evening through 5 AM Thursday morning. Any precip is favored to stay primarily east of the stations.

Wind: Winds are expected to be 10-15 MPH sustained with gusts 15-20 MPH the rest of the day out of the NW. Beyond sundown, winds look to weaken to 5-10 MPH sustained.

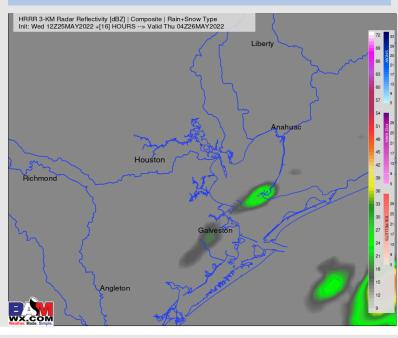
Temps: Lows fall to the lower 60s inland, temps over the boarding station likely stays elevated in the lower 70s.

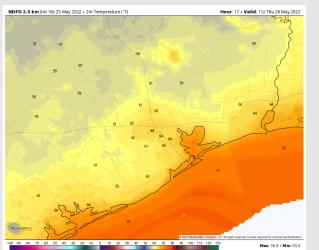
Visibility: No fog is expected.

Wind Speed 7 PM CT



#### Precip Forecast: 10 PM CT





High Temps Today

### Houston Pilots: Thu. 5/26/2022





### **Forecast Discussion**

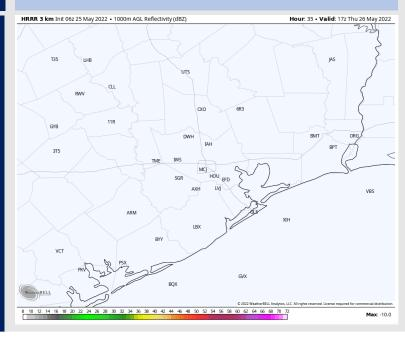
Precip: Anticipating dry conditions on Thursday.

Wind: Winds look to be out of the S at 3-8 MPH until 4 PM. Beyond this, winds become 10-15 MPH sustained with gusts 15-20 MPH into the evening.

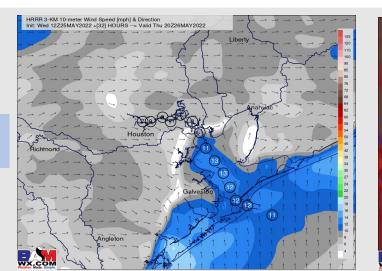
Temps: High temps on Thursday reach the mid 80s F. With upper 80's F near Houston.

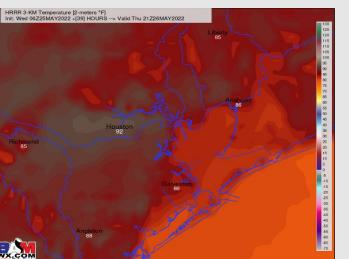
Visibility: Currently not anticipating fog for our stations.

#### **Precip Forecast: Noon CT**



Wind Speed 4 PM CT





High Temps Thursday

# Houston Pilots: Fri. 5/27/2022





### **Forecast Discussion**

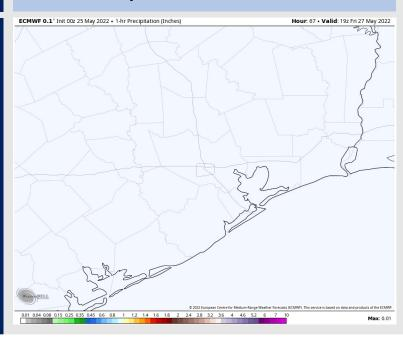
Precip: Dry conditions are anticipated for Friday.

Wind: Winds look to be 8-13 MPH throughout most of Friday shifting from the W/SW. A few gusts to 18 MPH are possible.

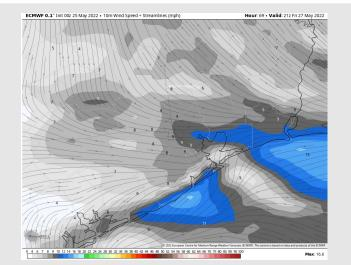
Temps: High temps on Friday look to reach the mid to upper 80s F.

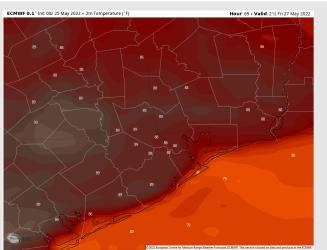
Visibility: Not anticipating fog issues on Friday.

#### Precip Forecast: 2 PM CT



Wind Speed: 4 PM CT



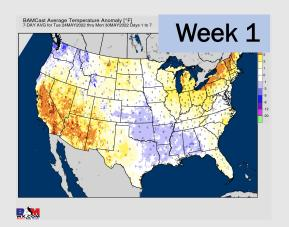


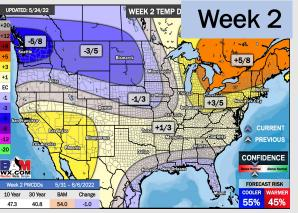
High Temps Friday

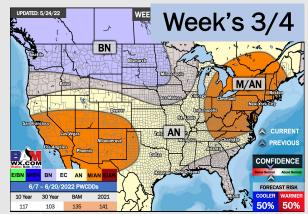
### Houston Pilots: 5/25/22

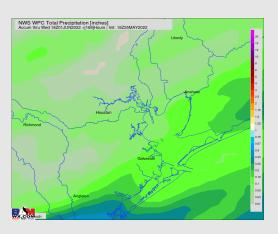


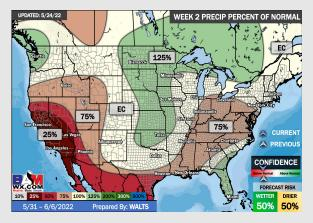


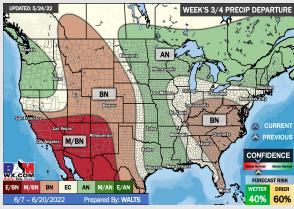












- With the front passed the area, limited precip is favored over the next week. Temps average out near normal this week.
- Week 2 likely features near normal to slightly below normal risks for temperatures, and below normal precipitation.
- The weeks ¾ timeframe looks to features above normal temperatures and slightly above normal risks for precip.