# **Houston Pilots Forecast Package**

Updated: 4:45 AM CT Wednesday, May 25, 2022

Forecaster: Ben Waggoner

### Weather Headlines

- Not seeing a fog threat over at least the next several days.
- A front is moving through this morning bringing showers/t-storms. A few stronger storms are possible.
- Winds look to pick up this morning to 40 MPH in a strong thunderstorms this morning.



Houston Pilots

### Radar/ NWS Alerts: 4:05 AM CT



As always, please do not hesitate to reach out to us with any forecast questions via the chat option on the Weather Porthole or our on-call number, (317)-560-8122 press 1 for forecast questions.

### **Houston Pilots Visibility Report**

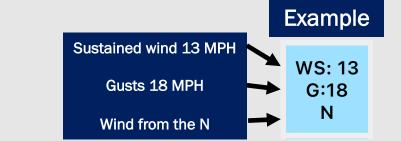




	_							_														_			_											
Time	05-25- 2022 Wed 3am	05-25- 2022 Wed 4am	05-25- 2022 Wed 5am	05-25- 2022 Wed 6am	05-25- 2022 Wed 7am	05-25- 2022 Wed 8am	05-25- 2022 Wed 9am	05-25- 2022 Wed 10am	05-25- 2022 Wed 11am	05-25- 2022 Wed 12pm	05-25- 2022 Wed 1pm	05-25- 2022 Wed 2pm	05-25- 2022 Wed 3pm	05-25- 2022 Wed 4pm	05-25- 2022 Wed 5pm	05-25- 2022 Wed 6pm	05-25- 2022 Wed 7pm	05-25- 2022 Wed 8pm	05-25- 2022 Wed 9pm	05-25- 2022 Wed 10pm	05-25- 2022 Wed 11pm	05-26- 2022 Thu 12am	05-26- 2022 Thu 1am	05-26- 2022 Thu 2am	05-26- 2022 Thu 3am	05-26- 2022 Thu 4am	05-26- 2022 Thu 5am	05-26- 2022 Thu 6am	05-26- 2022 Thu 7am			05-26- 2022 Thu 10am	05-26- 2022 Thu 11am		05-26- 2022 Thu 1pm	05-26- 2022 Thu 2pm
Houston Pilots N - 610 Bridge	8.130	5.415	4.033	6.888	8.980	9.191	9.305	7.943	10.000	10.000	10.000	10.000	10.000	5.919	9.229	10.000	10.000	10.000	10.000	10.000	10.000	10.000	9.542	7.962	7.099	6.614	6.556	6.290	6.511	10.000	10.000	10.000	10.000	10.000	10.000	10.000
Houston Pilots M - Kinder 1	8.265	5.587	4.049	6.745	8.761	9.019	9.472	8.122	10.000	10.000	10.000	10.000	10.000	5.930	9.040	10.000	10.000	10.000	10.000	10.000	10.000	10.000	9.182	7.577	7.010	6.550	6.519	6.405	6.534	10.000	10.000	10.000	10.000	10.000	10.000	10.000
Houston Pilots L - Greens Bayou	8.410	5.944	4.521	6.572	8.150	8.853	9.649	8.453	10.000	10.000	10.000	10.000	10.000	6.547	8.415	10.000	10.000	10.000	10.000	10.000	10.000	9.973	8.916	7.130	6.832	6.519	6.674	6.677	6.903	10.000	10.000	10.000	10.000	10.000	10.000	10.000
Houston Pilots K - Shell Crude	8.524	6.074	4.809	6.117	7.783	8.737	10.000	8.398	10.000	9.998	10.000	10.000	10.000	7.119	7.113	10.000	10.000	10.000	10.000	10.000	10.000	9.867	9.036	7.267	7.085	6.806	7.001	7.214	7.412	10.000	10.000	10.000	10.000	10.000	10.000	10.000
Houston Pilots J - Lynchburg Ferries	8.711	6.459	5.447	5.931	7.621	9.049	10.000	8.646	10.000	9.650	10.000	10.000	9.709	8.297	6.071	10.000	10.000	10.000	10.000	10.000	10.000	10.000	9.213	7.661	7.442	7.240	7.530	7.677	7.777	10.000	10.000	9.525	10.000	10.000	10.000	10.000
Houston Pilots I - Exxon 3	9.110	7.346	5.352	5.761	7.513	9.327	10.000	8.469	9.061	7.345	10.000	10.000	9.765	8.949	4.821	10.000	10.000	10.000	10.000	10.000	10.000	10.000	9.665	8.874	8.899	8.515	8.848	8.955	8.866	10.000	10.000	9.239	10.000	10.000	10.000	10.000
Houston Pilots H - Morgans Point	9.611	8.013	5.169	5.533	7.549	10.000	10.000	8.631	8.301	5.418	10.000	10.000	10.000	9.654	4.648	10.000	10.000	10.000	10.000	10.000	10.000	10.000	10.000	10.000	10.000	9.860	9.931	10.000	9.966	10.000	10.000	9.320	10.000	10.000	10.000	10.000
Houston Pilots G - 75/76	10.000	9.344	5.288	5.097	7.261	10.000	10.000	8.176	6.310	4.359	10.000	10.000	9.611	10.000	4.848	10.000	8.641	10.000	10.000	10.000	10.000	10.000	10.000	10.000	10.000	10.000	10.000	10.000	10.000	10.000	10.000	10.000	10.000	10.000	10.000	10.000
Houston Pilots F - 63/64	10.000	10.000	5.323	4.942	7.061	10.000	9.443	7.561	4.879	4.198	8.924	10.000	9.115	10.000	4.753	9.645	8.429	10.000	10.000	10.000	10.000	10.000	10.000	10.000	10.000	10.000	10.000	10.000	10.000	10.000	10.000	10.000	10.000	10.000	10.000	10.000
Houston Pilots E - 51/52	10.000	10.000	5.106	5.171	6.983	9.514	9.019	7.732	4.137	4.692	5.549	10.000	8.756	9.563	5.233	8.384	8.666	10.000	10.000	10.000	10.000	10.000	10.000	10.000	10.000	10.000	10.000	10.000	10.000	10.000	10.000	10.000	10.000	10.000	10.000	10.000
Houston Pilots D - 37/38	10.000	10.000	4.524	5.558	7.072	8.890	9.688	7.535	4.207	4.753	4.092	10.000	8.154	9.258	5.923	7.627	9.186	10.000	8.802	10.000	10.000	10.000	10.000	10.000	10.000	10.000	10.000	10.000	10.000	10.000	10.000	10.000	10.000	10.000	10.000	10.000
Houston Pilots C - 25/26	10.000	10.000	3.349	5.744	7.121	8.582	9.693	7.092	4.618	3.193	3.678	10.000	7.950	9.142	7.216	7.512	9.313	10.000	8.529	9.235	10.000	10.000	10.000	10.000	10.000	10.000	10.000	10.000	10.000	10.000	10.000	10.000	10.000	10.000	10.000	10.000
Houston Pilots B - 11/12	10.000	10.000	3.713	5.645	6.756	8.579	9.306	7.157	5.054	2.460	3.307	10.000	8.706	9.684	8.797	7.934	8.895	10.000	8.701	8.398	10.000	10.000	10.000	10.000	10.000	10.000	10.000	10.000	10.000	10.000	10.000	10.000	10.000	10.000	10.000	10.000
Houston Pilots A - 1 & 2 Bravo	10.000	10.000	7.040	5.723	6.785	8.851	9.415	7.697	4.880	2.939	2.733	10.000	8.894	9.521	10.000	7.892	9.217	8.630	9.373	7.889	10.000	10.000	10.000	10.000	10.000	10.000	10.000	10.000	10.000	10.000	10.000	10.000	10.000	10.000	10.000	10.000

## **Houston Pilots Wind Report**





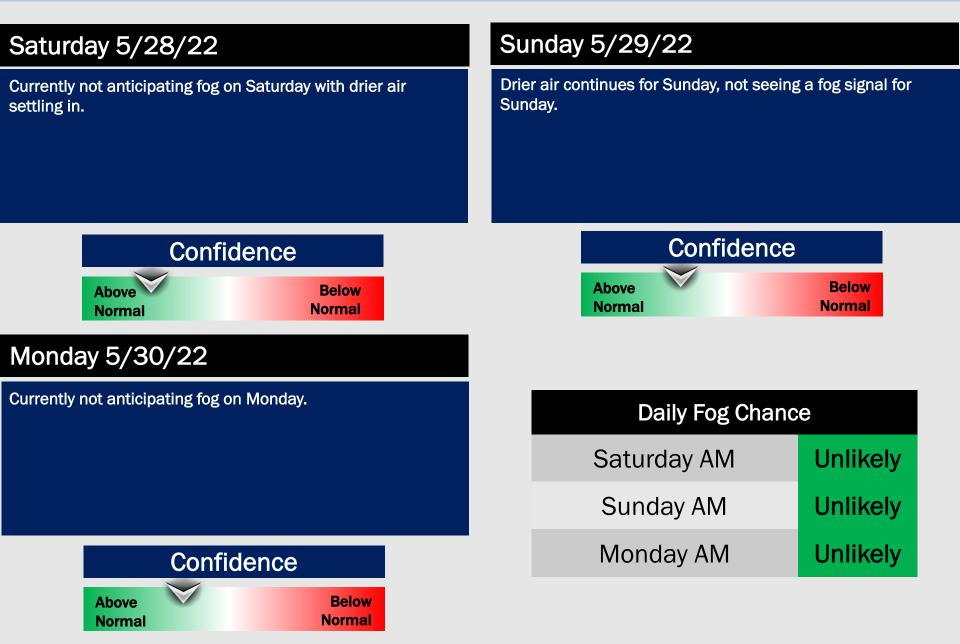


																													_							
Time	05-25- 2022 Wed 3am	05-25- 2022 Wed 4am	05-25- 2022 Wed 5am		05-25- 2022 Wed 7am	05-25- 2022 Wed 8am					05-25- 2022 Wed 1pm							05-25- 2022 Wed 8pm				05-26- 2022 Thu 12am				05-26- 2022 Thu 4am	05-26- 2022 Thu 5am	05-26- 2022 Thu 6am		05-26- 2022 Thu 8am	05-26- 2022 Thu 9am	05-26- 2022 Thu 10am	05-26- 2022 Thu 11am		05-26- 2022 Thu 1pm	05-26- 2022 Thu 2pm
Houston Pilots N - 610 Bridge	WS: 4 G:11 SE	WS: 1 G:7 W	WS: 13 G:28 WNW	WS: 8 G:22 W	WS: 7 G:13 SSE	WS: 8 G:16 SSE	WS: 6 G:15 SW	WS: 5 G:13 W	WS: 6 G:9 NW	WS: 8 G:11 NW	WS: 8 G:11 NW	WS: 10 G:14 WNW	WS: 8 G:13 NW	WS: 7 G:13 WNW	WS: 8 G:14 WNW	WS: 7 G:14 NW	WS: 6 G:11 NW	WS: 5 G:9 NNW	WS: 4 G:8 NNW	WS: 5 G:8 NNW	WS: 4 G:7 NNW	WS: 4 G:7 NNW	W5: 3 G:6 NNW	WS: 3 G:5 NNW	WS: 2 G:3 WNW	WS: 2 G:2 WSW	WS: 2 G:2 SW	WS: 2 G:2 SW	WS: 3 G:4 SW	WS: 3 G:4 SW	WS: 5 G:7 W	WS: 5 G:9 W	WS: 6 G:11 W	WS: 7 G:13 WNW	WS: 8 G:14 W	WS: 8 G:18 WNW
Houston Pilots M - Kinder 1	WS: 3 G:11 SE	WS: 2 G:5 W	WS: 13 G:29 WNW	WS: 9 G:24 WNW	WS: 7 G:14 SSE	WS: 8 G:16 SE	WS: 8 G:18 SSW	WS: 5 G:12 W	WS: 6 G:9 NW	WS: 8 G:11 NW	WS: 8 G:11 NW	WS: 10 G:14 WNW	WS: 9 G:13 NW	WS: 7 G:13 WNW	WS: 9 G:14 WNW	WS: 8 G:14 NW	WS: 6 G:11 NW	WS: 5 G:9 NNW	WS: 4 G:8 NNW	WS: 4 G:8 NNW	WS: 4 G:7 NNW	WS: 4 G:7 NNW	W5: 3 G:6 NNW	WS: 3 G:5 NNW	WS: 2 G:3 WNW	WS: 2 G:2 WSW	WS: 2 G:2 SW	WS: 2 G:2 SW	W5: 3 G:3 SW	WS: 3 G:4 SW	WS: 5 G:7 W	WS: 5 G:9 W	WS: 6 G:11 W	WS: 7 G:12 WNW	WS: 8 G:14 W	WS: 8 G:17 WNW
Houston Pilots L - Greens Bayou	WS: 3 G:10 ESE	WS: 2 G:4 WNW	WS: 13 G:28 W	WS: 11 G:26 NNW	WS: 10 G:18 ESE	WS: 8 G:17 SE	WS: 9 G:20 SSW	WS: 4 G:11 W	WS: 7 G:9 WNW	WS: 8 G:11 WNW	WS: 8 G:11 WNW	WS: 10 G:14 WNW	WS: 9 G:13 NW	WS: 7 G:12 WNW	WS: 9 G:15 WNW	WS: 8 G:13 NW	WS: 6 G:11 NW	WS: 5 G:9 NNW	WS: 4 G:8 NW	WS: 4 G:7 NNW	WS: 4 G:7 NNW	WS: 4 G:7 NNW	WS: 3 G:6 NNW	WS: 3 G:4 NW	WS: 2 G:2 WNW	WS: 2 G:2 WSW	WS: 1 G:2 SW	WS: 2 G:2 SW	WS: 3 G:3 SW	WS: 3 G:4 SW	WS: 5 G:7 W	WS: 5 G:9 W	WS: 6 G:11 W	WS: 7 G:12 WNW	WS: 7 G:14 WNW	WS: 8 G:16 WNW
Houston Pilots K - Shell Crude	WS: 3 G:12 SE	WS: 2 G:6 WNW	WS: 14 G:29 WNW	WS: 12 G:29 NNW	WS: 10 G:17 ESE	WS: 7 G:15 SSE	WS: 10 G:22 S	WS: 4 G:10 W	WS: 6 G:9 NW	WS: 9 G:12 WNW	WS: 8 G:11 NW	WS: 10 G:14 WNW	WS: 9 G:13 NW	WS: 8 G:13 WNW	WS: 10 G:15 WNW	WS: 8 G:13 NW	WS: 7 G:11 NW	WS: 5 G:9 NW	WS: 4 G:8 NW	WS: 4 G:8 NW	WS: 4 G:7 NNW	WS: 4 G:7 NNW	WS: 4 G:6 NNW	WS: 3 G:5 NW	WS: 2 G:3 WNW	WS: 2 G:2 WSW	WS: 2 G:2 SW	WS: 2 G:2 SW	WS: 3 G:4 SW	WS: 3 G:4 SW	WS: 5 G:7 W	WS: 5 G:9 W	WS: 6 G:10 W	WS: 7 G:11 WNW	WS: 7 G:13 WNW	WS: 8 G:16 WNW
Houston Pilots J - Lynchburg Ferries	WS: 3 G:12 ESE	WS: 3 G:8 WNW	WS: 13 G:29 W	WS: 14 G:31 NW	WS: 10 G:16 ESE	WS: 6 G:15 S	WS: 10 G:23 S	WS: 2 G:9 W	WS: 7 G:9 WNW	WS: 9 G:12 WNW	WS: 8 G:10 WNW	WS: 10 G:13 WNW	WS: 9 G:13 NW	WS: 8 G:13 WNW	WS: 9 G:15 WNW	WS: 8 G:13 NW	WS: 7 G:11 NW	WS: 6 G:9 NW	WS: 5 G:9 NW	WS: 5 G:7 NNW	WS: 5 G:7 NNW	WS: 5 G:7 NNW	WS: 5 G:6 NNW	WS: 4 G:5 NW	WS: 3 G:3 WNW	WS: 2 G:3 WSW	WS: 2 G:3 SW	WS: 3 G:3 WSW	WS: 3 G:4 SW	WS: 3 G:4 WSW	WS: 6 G:7 W	WS: 6 G:9 W	WS: 7 G:10 W	WS: 7 G:11 WNW	WS: 8 G:13 WNW	WS: 8 G:16 WNW
Houston Pilots I - Exxon 3	WS: 5 G:19 SE	WS: 5 G:17 WSW	WS: 15 G:31 W	WS: 14 G:35 NW	WS: 9 G:15 E	WS: 6 G:14 S	WS: 11 G:23 S	WS: 3 G:12 SW	WS: 7 G:10 WNW	WS: 9 G:13 WNW	WS: 9 G:11 NW	WS: 10 G:13 NW	WS: 9 G:13 NW	WS: 9 G:14 WNW	WS: 9 G:15 WNW	WS: 9 G:13 NW	WS: 7 G:11 NW	WS: 6 G:9 NNW	WS: 5 G:9 NW	WS: 5 G:8 NNW	WS: 6 G:9 NNW	WS: 6 G:9 NNW	WS: 5 G:8 NNW	WS: 5 G:6 NNW	WS: 3 G:4 NW	WS: 3 G:3 W	WS: 3 G:3 WSW	WS: 3 G:4 WSW	WS: 3 G:5 WSW	WS: 3 G:5 WSW	WS: 6 G:7 W	WS: 6 G:9 W	WS: 7 G:10 W	WS: 7 G:11 WNW	WS: 8 G:13 WNW	WS: 8 G:16 WNW
Houston Pilots H - Morgans Point	WS: 12 G:23 SSE	WS: 11 G:25 SW	WS: 19 G:33 W	WS: 16 G:35 NW	WS: 10 G:13 E	WS: 9 G:14 SSE	WS: 15 G:24 S	WS: 8 G:15 S	WS: 7 G:12 WNW	WS: 10 G:13 WNW	WS: 10 G:12 NW	WS: 11 G:14 NW	WS: 10 G:13 NW	WS: 11 G:14 WNW	WS: 10 G:15 NW	WS: 9 G:14 NW	WS: 8 G:12 NW	WS: 6 G:10 NNW	WS: 6 G:10 NNW	WS: 6 G:10 NNW	WS: 7 G:11 NNW	WS: 7 G:11 NNW	WS: 6 G:10 NNW	WS: 6 G:8 NNW	WS: 4 G:6 NW	WS: 3 G:4 WNW	WS: 3 G:4 W	WS: 4 G:5 SW	WS: 4 G:5 SW	WS: 4 G:6 WSW	WS: 6 G:8 WSW	WS: 6 G:9 W	WS: 6 G:10 W	WS: 7 G:11 WNW	WS: 7 G:12 WNW	WS: 8 G:15 WNW
Houston Pilots G - 75/76	WS: 17 G:26 S	WS: 18 G:29 SSW	WS: 24 G:36 W	WS: 23 G:35 NW	WS: 10 G:11 NE	WS: 11 G:12 SSE	WS: 21 G:24 S	WS: 13 G:17 SSE	WS: 9 G:16 WSW	WS: 9 G:12 WNW	WS: 12 G:13 NW	WS: 13 G:14 NW	WS: 12 G:14 NW	WS: 14 G:16 WNW	WS: 12 G:15 NW	WS: 10 G:15 NW	WS: 8 G:13 NW	WS: 8 G:12 NNW	WS: 8 G:12 NNW	WS: 8 G:11 NNW	WS: 8 G:12 NNW	WS: 9 G:12 NNW	WS: 8 G:12 NNW	WS: 7 G:10 NNW	WS: 6 G:8 NNW	WS: 5 G:6 NW	WS: 4 G:6 W	WS: 5 G:6 SW	WS: 5 G:6 SW	WS: 5 G:7 WSW	WS: 6 G:8 WSW	WS: 6 G:10 W	WS: 6 G:10 W	WS: 6 G:11 W	WS: 7 G:12 WNW	WS: 7 G:12 W
Houston Pilots F - 63/64	WS: 19 G:27 S	WS: 20 G:30 SSW	WS: 26 G:37 WSW	WS: 26 G:34 NW	WS: 10 G:11 NE	WS: 10 G:10 SE	WS: 20 G:21 S	WS: 14 G:17 SSE	WS: 11 G:18 SW	WS: 8 G:11 W	WS: 13 G:13 NW	WS: 13 G:14 NW	WS: 13 G:14 NW	WS: 16 G:17 NW	WS: 13 G:15 NW	WS: 10 G:15 NW	WS: 9 G:14 NW	WS: 9 G:13 NNW	WS: 9 G:13 NNW	WS: 9 G:12 NNW	WS: 10 G:13 NNW	WS: 10 G:13 NNW	WS: 10 G:13 N	WS: 8 G:11 NNW	WS: 7 G:10 NNW	WS: 5 G:8 NNW	WS: 5 G:7 WNW	WS: 5 G:7 WSW	WS: 5 G:7 SW	WS: 5 G:7 WSW	WS: 6 G:8 WSW	WS: 6 G:10 W	WS: 7 G:10 W	WS: 7 G:11 W	WS: 7 G:11 W	WS: 7 G:11 WSW
Houston Pilots E - 51/52	WS: 20 G:28 S	WS: 21 G:29 SSW	WS: 27 G:36 WSW	WS: 27 G:33 WNW	WS: 13 G:14 NNE	WS: 11 G:11 SE	WS: 20 G:21 SSE	WS: 23 G:27 SSE	WS: 12 G:19 SW	WS: 9 G:12 SW	WS: 10 G:12 NW	WS: 15 G:15 NW	WS: 14 G:15 NW	WS: 15 G:17 NW	WS: 14 G:15 NW	WS: 10 G:15 NW	WS: 10 G:15 NW	WS: 9 G:13 NNW	WS: 9 G:13 NNW	WS: 9 G:12 NNW	WS: 10 G:13 NNW	WS: 11 G:14 NNW	WS: 11 G:14 N	WS: 9 G:12 NNW	WS: 8 G:10 NNW	WS: 6 G:8 NNW	WS: 5 G:8 NW	WS: 5 G:7 WSW	WS: 5 G:7 WSW	WS: 5 G:7 WSW	WS: 6 G:8 WSW	WS: 7 G:10 WSW	WS: 7 G:10 W	WS: 7 G:11 W	WS: 7 G:11 W	WS: 7 G:11 WSW
Houston Pilots D - 37/38	WS: 21 G:29 S	WS: 20 G:28 SSW	WS: 23 G:30 SW	WS: 26 G:33 WNW	WS: 15 G:16 NNE	WS: 10 G:10 ESE	WS: 18 G:19 SSE	WS: 29 G:33 SSE	WS: 14 G:18 SSW	WS: 13 G:18 SSW	WS: 10 G:14 W	WS: 16 G:16 NNW	WS: 15 G:16 NW	WS: 15 G:17 NW	WS: 13 G:14 NW	WS: 10 G:15 NW	WS: 11 G:16 NW	WS: 10 G:13 NNW	WS: 10 G:13 NW	WS: 9 G:13 NNW	WS: 10 G:13 NNW	WS: 11 G:14 NNW	WS: 11 G:15 NNW	WS: 10 G:13 NNW	WS: 8 G:11 NNW	WS: 7 G:9 NW	WS: 6 G:8 NNW	WS: 5 G:7 WSW	WS: 5 G:6 WSW	WS: 5 G:7 WSW	WS: 6 G:8 WSW	WS: 7 G:10 WSW	WS: 7 G:10 W	WS: 7 G:11 W	WS: 7 G:11 W	WS: 7 G:11 WSW
Houston Pilots C - 25/26	WS: 19 G:28 S	WS: 17 G:26 SSW	WS: 17 G:25 SW	WS: 22 G:30 WNW	WS: 16 G:19 NE	WS: 10 G:10 ESE	WS: 13 G:15 SSE	WS: 25 G:30 SSE	WS: 15 G:19 SSW	WS: 16 G:22 S	WS: 13 G:16 W	WS: 15 G:16 NNW	WS: 15 G:17 NW	WS: 14 G:17 NW	WS: 12 G:14 NW	WS: 10 G:15 NW	WS: 10 G:15 NW	WS: 9 G:13 NW	WS: 9 G:13 NW	WS: 9 G:13 NNW	WS: 9 G:13 NNW	WS: 10 G:14 NNW	WS: 11 G:14 NNW	WS: 10 G:12 NNW	WS: 8 G:11 N	WS: 6 G:9 NNW	WS: 5 G:8 NNW	WS: 4 G:6 W	WS: 4 G:6 WSW	WS: 5 G:7 WSW	WS: 6 G:8 WSW	WS: 6 G:9 WSW	WS: 7 G:10 W	WS: 7 G:10 W	WS: 7 G:10 W	WS: 7 G:11 WSW
Houston Pilots B - 11/12	WS: 19 G:28 S	WS: 17 G:26 SSW	WS: 17 G:25 SSW	WS: 17 G:27 NW	WS: 18 G:22 S	WS: 10 G:11 ESE	WS: 12 G:14 SSE	WS: 22 G:26 SSE	WS: 16 G:20 S	WS: 17 G:22 S	WS: 14 G:19 WSW	WS: 13 G:14 NW	WS: 16 G:18 NW	WS: 15 G:18 NW	WS: 12 G:14 NW	WS: 11 G:15 NW	WS: 11 G:15 NW	WS: 10 G:14 NW	WS: 10 G:14 NW	WS: 9 G:13 NNW	WS: 10 G:13 NNW	WS: 11 G:14 NNW	WS: 12 G:15 NNW	WS: 10 G:13 N	WS: 9 G:11 N	WS: 7 G:9 NW	WS: 6 G:8 N	WS: 5 G:6 WNW	WS: 4 G:6 WSW	WS: 5 G:7 WSW	WS: 6 G:8 WSW	WS: 7 G:9 WSW	WS: 7 G:10 W	WS: 7 G:10 W	WS: 7 G:10 W	WS: 7 G:10 WSW
Houston Pilots A - 1 & 2 Bravo	WS: 22 G:29 S	WS: 20 G:26 S	WS: 20 G:26 SSW	WS: 27 G:37 NW	WS: 28 G:31 NNW	WS: 9 G:9 ENE	WS: 17 G:17 SE	WS: 15 G:16 S	WS: 22 G:24 S	WS: 19 G:22 S	WS: 21 G:23 WSW	WS: 10 G:12 W	WS: 18 G:19 NW	WS: 18 G:19 NW	WS: 13 G:16 NW	WS: 12 G:15 WNW	WS: 12 G:16 NW	WS: 11 G:16 NW	WS: 11 G:15 NNW	WS: 10 G:14 NNW	WS: 11 G:14 NNW	WS: 12 G:15 NNW	WS: 13 G:16 NNW	WS: 12 G:14 N	WS: 11 G:13 N	WS: 9 G:12 SW	WS: 7 G:9 W	WS: 6 G:8 NNW	WS: 5 G:7 W	WS: 6 G:7 WSW	WS: 7 G:8 WSW	WS: 7 G:10 WSW	WS: 8 G:10 W	WS: 8 G:11 W	WS: 8 G:11 W	WS: 8 G:11 WSW

See slides below for official thoughts on winds.

### Houston Pilots Extended Range Visibility Report





## Houston Pilots: Wed. 5/25/2022



### **Forecast Discussion**

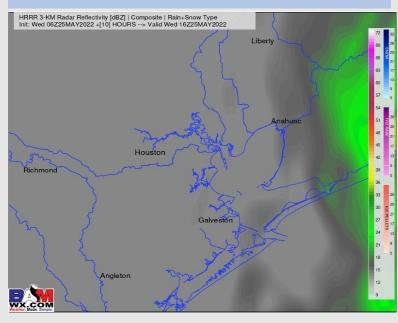
**Precip:** A front is anticipated to arrive around the 4-5 AM timeframe, bringing a line of showers and thunderstorms, with chances continuing throughout the AM and into the early afternoon hours. The bulk of precip looks to be out by 11 AM. A few stronger storms look to be possible, wind and hail being the main risks.

Wind: Winds are 20-25 MPH out of the south until Noon with gusts to 30 MPH. Winds could briefly gust to 40 MPH or higher in stronger thunderstorms in the morning. Becoming 8-13 MPH for the rest of the day, veering to the NW.

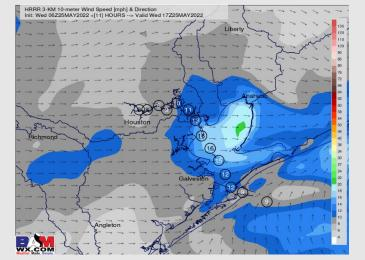
Temps: Highs on today will be around 80 F.

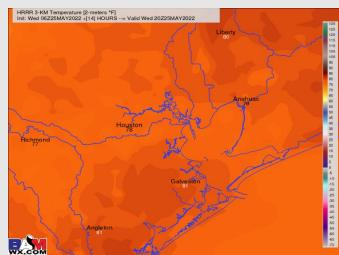
Visibility: Reduced visibility will be possible in heavier rains.

#### Precip Forecast: 11 AM CT



Wind Speed Noon CT





High Temps Today

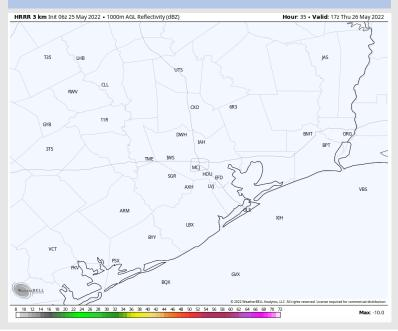
# Houston Pilots: Thu. 5/26/2022

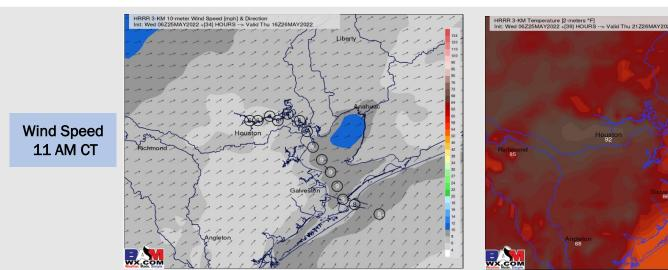


### **Forecast Discussion**

- Precip: Anticipating dry conditions on Thursday.
- Wind: Winds look to be 5-10 MPH until 5 PM. Then becoming 13-18 MPH after 5 PM. Winds will be out of the South.
- Temps: High temps on Thursday reach the mid 80s F. With upper 80's F near Houston.
- Visibility: Currently not anticipating fog for our stations.

#### Precip Forecast: Noon CT



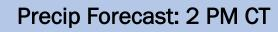


High Temps Thursday

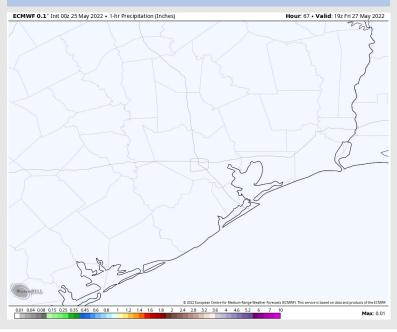
# Houston Pilots: Fri. 5/27/2022



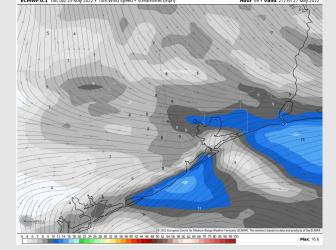
### **Forecast Discussion**

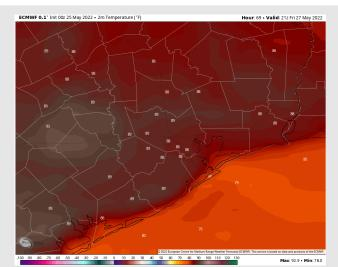


- Precip: Dry conditions are anticipated for Friday.
- Wind: Winds look to be 8-13 MPH throughout most of Friday veering from the W/SW. A few gusts to 18 MPH are possible.
- **Temps:** High temps on Friday look to reach the mid to upper 80s F.
- Visibility: Not anticipating fog issues on Friday.



Wind Speed: 4 PM CT

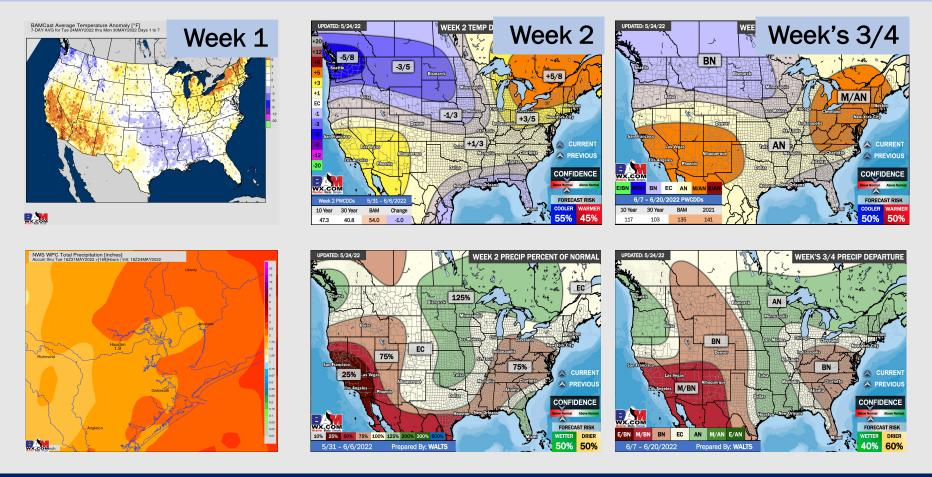




High Temps Friday

### Houston Pilots: 5/25/22





- After Wed with the front moving through, anticipating drier conditions for the rest of the week. Temps average out near normal this week.
- Week 2 likely features near normal to slightly below normal risks for temperatures, and below normal precipitation.
- The weeks <sup>3</sup>/<sub>4</sub> timeframe looks to features above normal temperatures and slightly above normal risks for precip.