Houston Pilots Forecast Package

Updated: 6:30 AM CT

Tuesday, May 3, 2022

Forecaster: Vince Bryan

Weather Headlines

- The signal for fog continues to look weak for the next several days.
- Keeping an eye on Friday for the next best shot at precipitation with a system moving through the area.
- > SE winds likely continue over the next 5+ days. Thursday looks to be the busiest day of the week.



Radar/NWS Alerts: 6:30 AM CT



As always, please do not hesitate to reach out to us with any forecast questions via the chat option on the Weather Porthole or our on-call number, (317)-560-8122 press 1 for forecast questions.

Houston Pilots Visibility Report







Time		05-03- 2022 Tue 5am					05-03- 2022 Tue 10am	05-03- 2022 Tue 11am	05-03- 2022 Tue 12pm	05-03- 2022 Tue 1pm	05-03- 2022 Tue 2pm	05-03- 2022 Tue 3pm	05-03- 2022 Tue 4pm		05-03- 2022 Tue 6pm			05-03- 2022 Tue 9pm						05-04- 2022 Wed 3am		05-04- 2022 Wed 5am	05-04- 2022 Wed 6am	05-04- 2022 Wed 7am	05-04- 2022 Wed 8am	05-04- 2022 Wed 9am		05-04- 2022 Wed 11am	05-04- 2022 Wed 12pm	05-04- 2022 Wed 1pm		05-04- 2022 Wed 3pm
Houston Pilots N - 610 Bridge	8.972	9.778	9.047	9.115	9.419	10.000	10.000	10.000	10.000	10.000	10.000	10.000	10.000	10.000	10.000	10.000	10.000	10.000	10.000	10.000	10.000	10.000	10.000	10.000	9.200	8.522	8.503	6.919	5.887	7.130	9.544	10.000	10.000	10.000	10.000	10.000
Houston Pilots M - Kinder 1	9.013	9.771	9.111	9.126	9.389	10.000	10.000	10.000	10.000	10.000	10.000	10.000	10.000	10.000	10.000	10.000	10.000	10.000	10.000	10.000	10.000	10.000	10.000	10.000	9.232	8.464	8.436	6.925	5.903	7.125	9.540	10.000	10.000	10.000	10.000	9.997
Houston Pilots L - Greens Bayou	9.314	9.713	9.198	9.093	9.289	10.000	10.000	10.000	10.000	10.000	10.000	10.000	10.000	10.000	10.000	10.000	10.000	10.000	10.000	10.000	10.000	10.000	10.000	10.000	9.352	8.465	8.385	6.970	5.967	7.195	9.591	10.000	10.000	10.000	10.000	10.000
Houston Pilots K - Shell Crude	9.563	9.528	9.202	9.010	9.275	10.000	10.000	10.000	10.000	10.000	10.000	10.000	10.000	10.000	10.000	10.000	10.000	10.000	10.000	10.000	10.000	10.000	10.000	10.000	9.260	8.341	8.255	7.015	6.041	7.128	9.461	10.000	10.000	10.000	10.000	9.960
Houston Pilots J - Lynchburg Ferries	9.576	9.433	9.171	8.899	9.317	10.000	10.000	10.000	10.000	10.000	10.000	10.000	10.000	10.000	10.000	10.000	10.000	10.000	10.000	10.000	10.000	10.000	10.000	10.000	9.431	8.422	8.251	7.042	6.069	7.226	9.595	10.000	10.000	10.000	10.000	10.000
Houston Pilots I - Exxon 3	9.878	9.420	9.163	8.850	9.451	10.000	9.541	10.000	10.000	10.000	10.000	10.000	10.000	10.000	10.000	9.890	10.000	10.000	9.930	9.930	9.915	9.922	9.930	9.930	9.271	8.312	8.180	7.237	6.362	7.278	9.405	9.930	10.000	10.000	10.000	10.000
Houston Pilots H - Morgans Point	9.957	9.411	9.137	8.945	9.568	10.000	9.804	10.000	10.000	10.000	10.000	10.000	10.000	10.000	10.000	9.464	10.000	10.000	9.723	9.723	9.708	9.716	9.723	9.723	9.073	8.346	8.304	7.621	6.938	7.688	9.263	9.747	10.000	10.000	10.000	10.000
Houston Pilots G - 75/76	9.917	9.385	9.034	8.951	9.699	9.753	10.000	10.000	10.000	10.000	10.000	10.000	10.000	10.000	10.000	8.722	10.000	10.000	9.507	9.507	9.504	9.480	9.480	9.489	9.001	8.505	8.505	7.998	7.502	8.203	9.005	9.646	10.000	10.000	10.000	10.000
Houston Pilots F - 63/64	9.838	9.501	9.038	8.976	9.897	9.752	10.000	9.709	10.000	10.000	10.000	10.000	10.000	10.000	10.000	7.994	10.000	10.000	9.335	9.335	9.326	9.291	9.291	9.308	9.079	8.736	8.710	8.301	7.896	8.590	8.860	9.575	10.000	10.000	10.000	10.000
Houston Pilots E - 51/52	9.765	9.453	9.107	9.110	9.985	9.932	10.000	9.527	10.000	10.000	10.000	10.000	10.000	10.000	10.000	7.325	10.000	9.889	9.258	9.241	9.249	9.181	9.191	9.219	9.107	8.906	8.830	8.372	7.960	8.582	8.674	9.439	10.000	10.000	10.000	10.000
Houston Pilots D - 37/38	9.641	9.335	9.150	9.281	9.870	9.936	9.477	9.838	10.000	10.000	10.000	10.000	10.000	10.000	10.000	6.893	9.622	8.918	9.237	9.127	9.217	9.140	9.156	9.243	9.093	8.985	8.817	8.161	7.653	8.124	8.429	9.011	10.000	10.000	10.000	10.000
Houston Pilots C - 25/26	9.511	9.245	9.149	9.505	9.657	9.806	8.882	10.000	10.000	10.000	10.000	10.000	10.000	10.000	10.000	6.158	8.968	8.595	9.049	8.840	9.084	9.098	9.067	9.040	8.944	9.012	8.852	8.278	7.865	8.130	8.446	8.767	10.000	10.000	10.000	9.734
Houston Pilots B - 11/12	9.445	9.314	9.170	9.656	9.590	9.770	9.051	10.000	10.000	10.000	10.000	10.000	10.000	10.000	10.000	5.278	8.790	8.647	8.808	8.553	8.989	8.987	8.902	8.836	8.692	8.941	8.850	8.466	8.246	8.421	8.610	8.802	9.714	9.757	9.991	9.587
Houston Pilots A - 1 & 2 Bravo	9.328	9.213	9.078	9.534	9.486	9.612	8.931	10.000	10.000	10.000	9.643	9.500	9.432	9.480	9.245	4.213	8.871	8.910	8.481	8.133	8.988	8.960	8.755	8.588	8.401	8.954	8.949	8.871	8.836	8.871	8.910	8.932	9.046	8.962	9.393	9.024

Not anticipating fog tonight or Tuesday.

Houston Pilots Wind Report







Sustained wind 13 MPH

Gusts 18 MPH

Wind from the N

Example

WS: 13

G:18

N

Time	05-03- 2022 Tue 4am	05-03- 2022 Tue 5am		05-03- 2022 Tue 7am	05-03- 2022 Tue 8am	05-03- 2022 Tue 9am	05-03- 2022 Tue 10am	05-03- 2022 Tue 11am	05-03- 2022 Tue 12pm	05-03- 2022 Tue 1pm	05-03- 2022 Tue 2pm	05-03- 2022 Tue 3pm	05-03- 2022 Tue 4pm	05-03- 2022 Tue 5pm	05-03- 2022 Tue 6pm	05-03- 2022 Tue 7pm						05-04- 2022 Wed 1am		05-04- 2022 Wed 3am				05-04- 2022 Wed 7am	05-04- 2022 Wed 8am	05-04- 2022 Wed 9am	05-04- 2022 Wed 10am	05-04- 2022 Wed 11am	05-04- 2022 Wed 12pm		05-04- 2022 Wed 2 2pm	05-04- 2022 Wed 3pm
Houston Pilots N - 610 Bridge	WS: 10 G:25 S	WS: 8 G:21 S	WS: 7 G:21 S	WS: 8 G:22 S	WS: 8 G:22 SSE	WS: 9 G:19 S	WS: 9 G:15 S	WS: 10 G:14 S	WS: 9 G:13 SSW	WS: 8 G:11 S	WS: 9 G:12 SSE	WS: 12 G:16 SSE	WS: 13 G:17 SSE	WS: 13 G:18 SSE	WS: 12 G:18 SSE	WS: 12 G:17 SSE	WS: 10 G:15 SSE	WS: 9 G:14 SSE	WS: 8 G:13 SSE	WS: 7 G:12 SSE	WS: 7 G:12 SSE	WS: 6 G:12 SE	WS: 6 G:12 SE	WS: 7 G:12 SE	WS: 7 G:13 SE	WS: 7 G:14 SE	WS: 7 G:14 SSE	WS: 8 G:13 SSE	WS: 8 G:15 SSE	WS: 11 G:16 SSE	WS: 12 G:18 SSE	WS: 13 G:19 SSE	WS: 14 G:21 SSE	WS: 15 G:23 SSE	WS: 16 G:23 SSE	WS: 16 G:23 SSE
Houston Pilots M - Kinder 1	WS: 10 G:26 S	WS: 8 G:21 S	WS: 7 G:21 S	WS: 8 G:22 S	WS: 8 G:21 SSE	WS: 10 G:19 S	WS: 9 G:16 S	WS: 9 G:14 S	WS: 9 G:13 S	WS: 9 G:11 S	WS: 10 G:13 SSE	WS: 12 G:16 SSE	WS: 13 G:17 SSE	WS: 13 G:18 SSE	WS: 12 G:18 SSE	WS: 12 G:17 SSE	WS: 10 G:14 SSE	WS: 9 G:14 SSE	WS: 8 G:13 SSE	WS: 7 G:12 SSE	WS: 7 G:12 SSE	WS: 6 G:12 SSE	WS: 6 G:11 SSE	WS: 7 G:12 SE	WS: 7 G:13 SE	WS: 7 G:14 SE	WS: 7 G:14 SSE	WS: 8 G:14 SSE	WS: 8 G:15 SSE	WS: 11 G:16 SSE	WS: 12 G:18 SSE	WS: 13 G:19 SSE	WS: 14 G:21 SSE	WS: 15 G:22 SSE	WS: 16 G:23 SSE	WS: 16 G:23 SSE
Houston Pilots L - Greens Bayou	WS: 9 G:26 S	WS: 8 G:21 S	WS: 6 G:21 S	WS: 7 G:22 S	WS: 7 G:20 SSE	WS: 9 G:19 S	WS: 9 G:16 S	WS: 10 G:15 S	WS: 9 G:13 S	WS: 9 G:12 S	WS: 11 G:14 SSE	WS: 13 G:17 SSE	WS: 13 G:17 SSE	WS: 13 G:17 SSE	WS: 12 G:18 SSE	WS: 12 G:17 SSE	WS: 10 G:14 SSE	WS: 9 G:14 SSE	WS: 8 G:13 SSE	WS: 7 G:11 SSE	WS: 7 G:12 SSE	WS: 6 G:11 SSE	WS: 6 G:11 SSE	WS: 7 G:12 SE	WS: 7 G:12 SE	WS: 7 G:13 SSE	WS: 7 G:13 SSE	WS: 8 G:14 SSE	WS: 9 G:15 SSE	WS: 11 G:16 SSE	WS: 12 G:18 SSE	WS: 13 G:19 SSE	WS: 14 G:21 SSE	WS: 15 G:22 SSE	WS: 16 G:22 SSE	WS: 16 G:23 SSE
Houston Pilots K - Shell Crude	WS: 10 G:27 S	WS: 8 G:21 S	WS: 7 G:22 S	WS: 7 G:22 S	WS: 7 G:19 SSE	WS: 10 G:19 S	WS: 9 G:17 S	WS: 10 G:15 S	WS: 10 G:14 S	WS: 10 G:14 SSE	WS: 12 G:15 SSE	WS: 13 G:18 SSE	WS: 13 G:18 SSE	WS: 13 G:18 SSE	WS: 13 G:18 SSE	WS: 12 G:17 SSE	WS: 10 G:14 SSE	WS: 9 G:14 SSE	WS: 8 G:13 SSE	WS: 7 G:12 SSE	WS: 7 G:12 SSE	WS: 7 G:12 SSE	WS: 6 G:12 SSE	WS: 7 G:13 SSE	WS: 7 G:13 SE	WS: 7 G:14 SSE	WS: 8 G:14 SSE	WS: 8 G:14 SSE	WS: 9 G:15 SSE	WS: 11 G:16 SSE	WS: 13 G:18 SSE	WS: 14 G:19 SSE	WS: 15 G:21 SSE	WS: 16 G:22 SSE	WS: 16 G:22 SSE	WS: 17 G:22 SSE
Houston Pilots J - Lynchburg Ferries	WS: 10 G:27 S	WS: 8 G:21 S	WS: 7 G:22 S	WS: 7 G:22 S	WS: 8 G:19 SSE	WS: 10 G:19 S	WS: 8 G:16 S	WS: 9 G:16 S	WS: 10 G:14 S	WS: 12 G:15 SSE	WS: 13 G:17 SSE	WS: 14 G:19 SSE	WS: 14 G:19 SSE	WS: 14 G:19 SSE	WS: 13 G:20 SSE	WS: 13 G:17 SSE	WS: 11 G:15 SSE	WS: 10 G:15 SSE	WS: 8 G:13 SSE	WS: 7 G:12 SSE	WS: 7 G:12 SSE	WS: 7 G:11 SSE	WS: 7 G:12 SSE	WS: 7 G:13 SSE	WS: 8 G:13 SE	WS: 8 G:14 SSE	WS: 8 G:14 SSE	WS: 9 G:14 SSE	WS: 10 G:15 SSE	WS: 12 G:17 SSE	WS: 13 G:18 SSE	WS: 14 G:19 SSE	WS: 15 G:20 SSE	WS: 16 G:21 SSE	WS: 17 G:22 SSE	WS: 17 G:22 SSE
Houston Pilots I - Exxon 3	WS: 12 G:27 S	WS: 10 G:22 S	WS: 8 G:23 S	WS: 8 G:22 S	WS: 9 G:19 S	WS: 10 G:19 S	WS: 7 G:17 S	WS: 8 G:16 S	WS: 11 G:17 SSE	WS: 13 G:18 SSE	WS: 14 G:18 SSE	WS: 15 G:21 SSE	WS: 15 G:20 SSE	WS: 15 G:20 SSE	WS: 14 G:21 SSE	WS: 13 G:17 SSE	WS: 11 G:16 SSE	WS: 10 G:15 SSE	WS: 9 G:14 SSE	WS: 8 G:14 SSE	WS: 8 G:13 SSE	WS: 8 G:13 SSE	WS: 8 G:13 SSE	WS: 8 G:14 SSE	WS: 8 G:14 SE	WS: 9 G:15 SSE	WS: 9 G:15 SSE	WS: 10 G:15 SSE	WS: 11 G:16 SSE	WS: 13 G:17 SSE	WS: 14 G:19 SSE	WS: 15 G:20 SSE	WS: 16 G:20 SSE	WS: 17 G:21 SSE	WS: 17 G:22 SSE	WS: 17 G:22 SSE
Houston Pilots H - Morgans Point	WS: 15 G:28 S	WS: 12 G:24 S	WS: 11 G:24 S	WS: 11 G:23 S	WS: 11 G:20 S	WS: 11 G:19 S	WS: 9 G:18 S	WS: 10 G:16 S	WS: 14 G:18 S	WS: 14 G:18 SSE	WS: 15 G:19 SSE	WS: 17 G:21 SSE	WS: 17 G:21 SSE	WS: 16 G:21 SSE	WS: 16 G:21 SSE	WS: 13 G:18 SSE	WS: 12 G:16 SSE	WS: 11 G:16 SSE	WS: 10 G:15 SSE	WS: 10 G:15 SSE	WS: 10 G:15 SSE	WS: 9 G:14 SSE	WS: 9 G:15 SSE	WS: 9 G:15 SSE	WS: 10 G:16 SE	WS: 10 G:16 SSE	WS: 11 G:17 SSE	WS: 12 G:17 SSE	WS: 12 G:17 SSE	WS: 13 G:18 SSE	WS: 15 G:19 SSE	WS: 15 G:20 SSE	WS: 16 G:21 SSE	WS: 17 G:21 SSE	WS: 17 G:21 SSE	WS: 17 G:21 SSE
Houston Pilots G - 75/76	WS: 19 G:29 S	WS: 17 G:24 S	WS: 16 G:24 S	WS: 16 G:23 S	WS: 15 G:21 S	WS: 14 G:20 S	WS: 13 G:19 S	WS: 15 G:18 S	WS: 17 G:20 S	WS: 16 G:19 S	WS: 17 G:20 SSE	WS: 19 G:22 SSE	WS: 18 G:22 SSE	WS: 18 G:21 SSE	WS: 18 G:21 SSE	WS: 14 G:18 SSE	WS: 12 G:17 SSE	WS: 12 G:17 SSE	WS: 12 G:17 SSE	WS: 11 G:16 SSE	WS: 11 G:16 SSE	WS: 11 G:16 SSE	WS: 11 G:16 SSE	WS: 11 G:17 SSE	WS: 12 G:17 SSE	WS: 13 G:18 SSE	WS: 13 G:18 SSE	WS: 13 G:19 SSE	WS: 13 G:19 SSE	WS: 15 G:20 SSE	WS: 15 G:20 SSE	WS: 16 G:21 SSE	WS: 17 G:21 SSE	WS: 17 G:21 SSE	WS: 17 G:21 SSE	WS: 17 G:21 SSE
Houston Pilots F - 63/64	WS: 20 G:29 S	WS: 18 G:25 S	WS: 16 G:24 S	WS: 17 G:24 S	WS: 17 G:21 S	WS: 16 G:21 S	WS: 15 G:19 S	WS: 16 G:20 S	WS: 16 G:20 S	WS: 16 G:19 S	WS: 18 G:20 SSE	WS: 19 G:22 SSE	WS: 18 G:21 SSE	WS: 17 G:20 SSE	WS: 18 G:20 SSE	WS: 14 G:18 SSE	WS: 13 G:17 SSE	WS: 12 G:17 SSE	WS: 12 G:18 SSE	WS: 12 G:17 SSE	WS: 12 G:17 SSE	WS: 12 G:17 SSE	WS: 12 G:17 SSE	WS: 12 G:17 SSE	WS: 13 G:18 SE	WS: 14 G:18 SSE	WS: 14 G:19 SSE	WS: 14 G:19 SSE	WS: 14 G:20 SSE	WS: 15 G:20 SSE	WS: 16 G:20 SSE	WS: 16 G:21 SSE	WS: 17 G:21 SSE	WS: 17 G:21 SSE	WS: 17 G:21 SSE	WS: 17 G:21 SSE
Houston Pilots E - 51/52	WS: 21 G:29 S	WS: 19 G:25 S	WS: 17 G:24 S	WS: 18 G:25 S	WS: 17 G:22 S	WS: 17 G:22 S	WS: 16 G:20 S	WS: 15 G:20 S	WS: 16 G:19 S	WS: 17 G:19 SSE	WS: 17 G:19 SSE	WS: 18 G:21 SSE	WS: 18 G:20 SSE	WS: 17 G:19 SSE	WS: 17 G:19 SSE	WS: 13 G:18 SSE	WS: 13 G:17 SSE	WS: 13 G:18 SSE	WS: 13 G:18 SSE	WS: 12 G:17 SSE	WS: 12 G:17 SSE	WS: 12 G:17 SSE	WS: 12 G:17 SSE	WS: 13 G:17 SSE	WS: 13 G:18 SE	WS: 14 G:19 SSE	WS: 14 G:19 SSE	WS: 15 G:20 SSE	WS: 15 G:20 SSE	WS: 16 G:20 SSE	WS: 16 G:20 SSE	WS: 16 G:21 SSE	WS: 17 G:21 SSE	WS: 17 G:21 SSE	WS: 17 G:21 SSE	WS: 17 G:21 SSE
Houston Pilots D - 37/38	WS: 20 G:29 S	WS: 18 G:26 S	WS: 17 G:23 S	WS: 18 G:24 S	WS: 16 G:22 SSE	WS: 17 G:22 S	WS: 17 G:20 S	WS: 16 G:20 S	WS: 15 G:18 S	WS: 16 G:18 SSE	WS: 16 G:18 SSE	WS: 17 G:20 SSE	WS: 17 G:20 S	WS: 16 G:18 SSE	WS: 16 G:18 SSE	WS: 13 G:17 SSE	WS: 13 G:17 SSE	WS: 13 G:17 SSE	WS: 13 G:18 SSE	WS: 13 G:17 SSE	WS: 12 G:17 SSE	WS: 12 G:17 SSE	WS: 13 G:17 SSE	WS: 13 G:18 SSE	WS: 14 G:18 SE	WS: 14 G:19 SSE	WS: 15 G:19 SSE	WS: 15 G:20 SSE	WS: 15 G:20 SSE	WS: 16 G:20 SSE	WS: 16 G:20 SSE	WS: 16 G:20 SSE	WS: 17 G:20 SSE	WS: 17 G:21 SSE	WS: 17 G:21 SSE	WS: 17 G:21 SSE
Houston Pilots C - 25/26	WS: 18 G:29 S	WS: 16 G:25 S	WS: 14 G:22 S	WS: 16 G:24 S	WS: 15 G:22 SSE	WS: 15 G:22 S	WS: 14 G:20 S	WS: 15 G:19 S	WS: 14 G:19 S	WS: 14 G:17 SSE	WS: 14 G:17 SSE	WS: 16 G:19 SSE	WS: 16 G:19 SSE	WS: 14 G:16 SSE	WS: 14 G:17 SSE	WS: 12 G:17 SSE	WS: 12 G:17 SSE	WS: 12 G:17 SSE	WS: 12 G:17 SSE	WS: 12 G:17 SSE	WS: 12 G:17 SSE	WS: 12 G:16 SSE	WS: 12 G:17 SSE	WS: 12 G:17 SSE	WS: 13 G:18 SE	WS: 14 G:18 SE	WS: 14 G:19 SSE	WS: 14 G:19 SSE	WS: 15 G:19 SSE	WS: 15 G:19 SSE	WS: 16 G:20 SSE	WS: 16 G:20 SSE	WS: 16 G:20 SSE	WS: 16 G:20 SSE	WS: 16 G:20 SSE	WS: 16 G:20 SSE
Houston Pilots B - 11/12	WS: 18 G:28 S	WS: 16 G:25 S	WS: 15 G:23 S	WS: 17 G:24 S	WS: 15 G:22 SSE	WS: 15 G:22 S	WS: 14 G:21 S	WS: 15 G:19 S	WS: 13 G:18 SSE	WS: 14 G:18 SSE	WS: 13 G:17 SSE	WS: 14 G:18 SSE	WS: 15 G:19 SSE	WS: 13 G:16 SSE	WS: 13 G:17 SSE	WS: 12 G:16 SSE	WS: 13 G:17 SSE	WS: 12 G:17 SSE	WS: 12 G:17 SSE	WS: 13 G:17 SSE	WS: 12 G:17 SSE	WS: 12 G:17 SSE	WS: 13 G:17 SSE	WS: 13 G:17 SSE	WS: 13 G:18 SE	WS: 14 G:18 SE	WS: 15 G:19 SSE	WS: 15 G:19 SSE	WS: 15 G:19 SSE	WS: 16 G:19 SSE	WS: 16 G:20 SSE	WS: 16 G:20 SSE	WS: 16 G:20 SSE	WS: 16 G:20 SSE	WS: 16 G:20 SSE	WS: 16 G:20 SE
Houston Pilots A - 1 & 2 Bravo	WS: 20 G:29 S	WS: 18 G:26 S	WS: 17 G:23 S	WS: 16 G:22 S	WS: 16 G:22 SSE	WS: 18 G:23 SSE	WS: 15 G:22 SSE	WS: 15 G:19 S	WS: 12 G:17 SSE	WS: 12 G:17 SSE	WS: 13 G:16 SSE	WS: 13 G:16 SSE	WS: 15 G:19 SSE	WS: 13 G:16 SSE	WS: 14 G:17 SE	WS: 13 G:17 SSE	WS: 13 G:18 SSE	WS: 13 G:18 SSE	WS: 13 G:18 SE	WS: 14 G:18 SSE	WS: 13 G:18 SSE	WS: 13 G:17 SSE	WS: 14 G:18 SSE	WS: 14 G:19 SSE	WS: 14 G:18 SE	WS: 15 G:19 SE	WS: 16 G:20 SSE	WS: 16 G:20 SSE	WS: 16 G:20 SSE	WS: 17 G:20 SSE	WS: 17 G:20 SSE	WS: 17 G:20 SSE	WS: 17 G:20 SSE	WS: 17 G:20 SSE	WS: 17 G:20 SE	WS: 16 G:20 SE

See slides below for official thoughts on winds.

Houston Pilots Extended Range Visibility Report



Normal



Friday, 5/6/22

Currently not favoring fog on Friday with showers/thunderstorms moving through.

Saturday, 5/7/22

Normal

No anticipating fog at this distance on Saturday with drier air settling in.

Confidence

Above Below Normal Normal

Confidence Above Below

Sunday, 5/8/22

Currently not anticipating fog on Sunday with drier air in the area.

Friday AM Saturday AM Sunday AM Unlikely Unlikely Unlikely

Confidence

Above Below Normal

Houston Pilots: Tue. 5/3/2022





Forecast Discussion

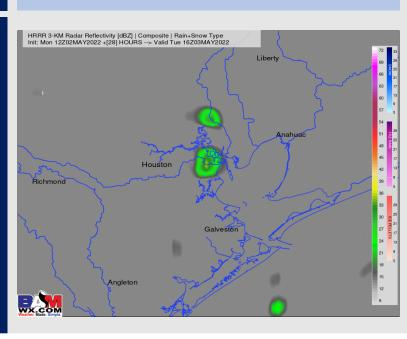
Precip: A 10-20% for a few spotty showers looks to be possible from the morning through the afternoon hours. Favoring much more dry time than not.

Wind: Winds look to continue 13-18 MPH sustained out of the south for Tuesday AM with gusts 18-23 MPH. Winds are closer to 10-15 MPH out of the SE for the afternoon hours before increasing again to 13-18 MPH after sundown.

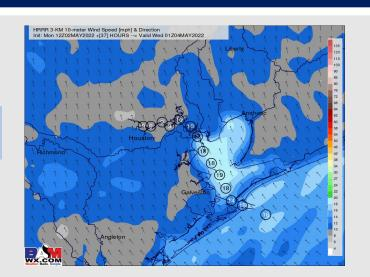
Temps: Another day of low to mid 80s are anticipated at the stations.

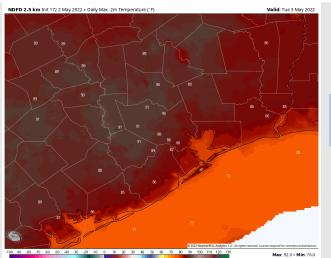
Visibility: Not anticipating fog.

Precip Forecast: 11 AM CT



Wind Speed: 8 PM CT





High Temps Tuesday

Houston Pilots: Wed. 5/4/2022





Forecast Discussion

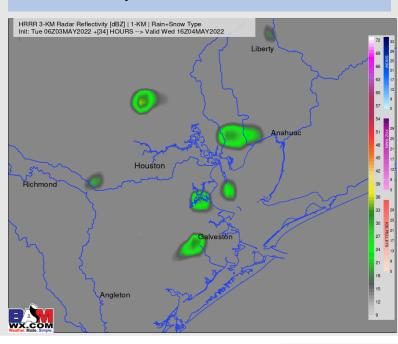
Precip: Anticipating overall dry conditions Wednesday. A 10-20% chance of a drizzle/light shower in the late AM/ early afternoon hours.

Wind: Winds look to continue 13-18 MPH out of the SE through most of the daytime hours of Wednesday with gusts to 18-23 MPH possible. After sundown winds increase to 15-20 MPH through midnight with gusts to 25 MPH.

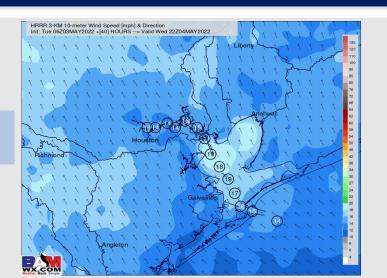
Temps: Highs on Wednesday reach the low 80s for the stations.

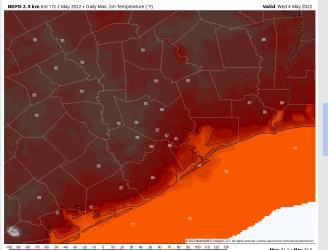
Visibility: Currently not anticipating fog on Wednesday.

Precip Forecast: 1 PM CT



Wind Speed 2 PM CT





High Temps Wed

Houston Pilots: Thu. 5/5/2022





Forecast Discussion

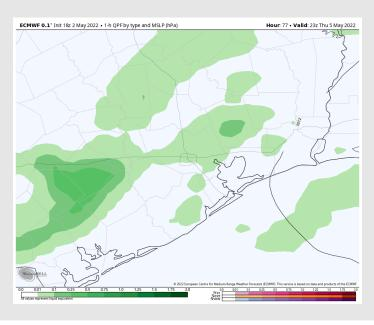
Precip: Anticipating dry conditions until the late afternoon/evening hours with the arrival of the upcoming front bringing scattered showers/thunderstorms.

Wind: Winds out of the SSE increase to 20-25 MPH by 5-6 AM with gusts to 32 MPH. By 1-2PM winds calm to 10-15 MPH for the afternoon, increasing again by sundown to 18-23 MPH out of the SE with gusts to 30 MPH possible through midnight.

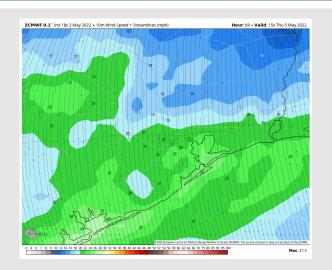
Temps: Highs on Thursday reach the mid 80s F for the stations, upper 80s towards Hou metro area.

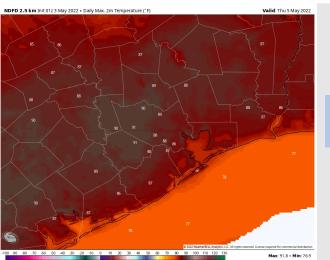
Visibility: Not fog is in the forecast Thursday.

Precip Forecast: 6 PM CT



Wind Speed: 10 AM CT



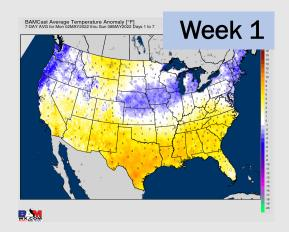


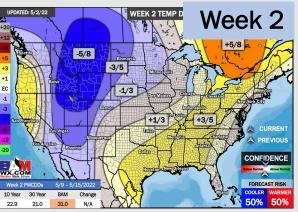
High Temps Thu

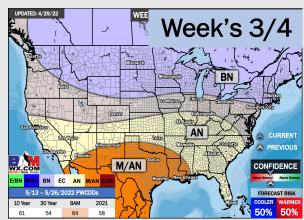
Houston Pilots: 5/3/22

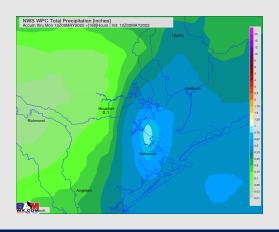


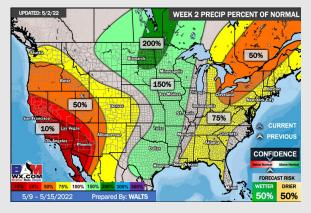


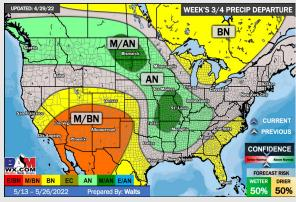












- Anticipating overall dry conditions over the next few days before next best shot at moisture on Friday. Temps average out above normal this week.
- Will likely be some chances of moisture in the week 2 timeframe, slightly above normal precip is favored. Temperatures to continue to run above normal.
- Continue to anticipate the best storm threat to stay north of the HOU area. This will keep temperatures up and moisture risks at near normal normal for the weeks ¾ timeframe.