# Houston Pilots Forecast Package

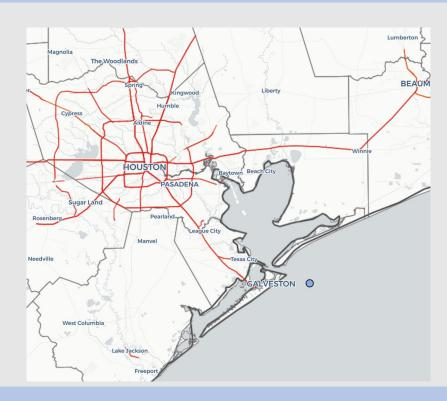
Updated: 5:30 AM CT

Friday, November 26, 2021



## **Weather Headlines**

- \*\*There will be no PM update today. Our 24/7 on-call option, however, is always available for additional questions.
- Winds stay elevated today (esp from the Boarding Station, Galveston and out to sea) through mid to late afternoon before starting to weaken into the evening.
- Next shot for precip then comes Saturday PM through mid-day Sunday.
- Slightly elevated potential for fog risks this coming Sun-Tues.



Houston Pilots

Radar/NWS Alerts: 5:30 AM CT



As always, please do not hesitate to reach out to us with any forecast questions via the chat option on the Weather Porthole or our on-call number, (317)-560-8122 press 1 for forecast questions.

# **Houston Pilots Visibility Report**







Time	11-26- 2021 Fri 4am	11-26- 2021 Fri 5am	11-26- 2021 Fri 6am	11-26- 2021 Fri 7am	11-26- 2021 Fri 8am	11-26- 2021 Fri 9am	11-26- 2021 Fri 10am	11-26- 2021 Fri 11am			11-26- 2021 Fri 2pm		11-26- 2021 Fri 4pm	11-26- 2021 Fri 5pm	11-26- 2021 Fri 6pm	11-26- 2021 Fri 7pm			11-26- 2021 Fri 10pm				11-27- 2021 Sat 2am		11-27- 2021 Sat 4am	11-27- 2021 Sat 5am				11-27- 2021 Sat 9am			11-27- 2021 Sat 12pm	11-27- 2021 Sat 1pm	11-27- 2021 Sat 2pm	11-27- 2021 Sat 3pm
Houston Pilots N - 610 Bridge	10.000	10.000	10.000	10.000	10.000	10.000	10.000	10.000	10.000	10.000	10.000	10.000	10.000	10.000	10.000	10.000	10.000	10.000	10.000	10.000	10.000	10.000	10.000	10.000	10.000	10.000	10.000	10.000	10.000	10.000	10.000	10.000	10.000	10.000	8.007	6.145
Houston Pilots M - Kinder 1	10.000	10.000	10.000	10.000	10.000	10.000	10.000	10.000	10.000	10.000	10.000	10.000	10.000	10.000	10.000	10.000	10.000	10.000	10.000	10.000	10.000	10.000	10.000	10.000	10.000	10.000	10.000	10.000	10.000	10.000	10.000	10.000	10.000	10.000	8.265	6.244
Houston Pilots L - Greens Bayou	10.000	10.000	10.000	10.000	10.000	10.000	10.000	10.000	10.000	10.000	10.000	10.000	10.000	10.000	10.000	10.000	10.000	10.000	10.000	10.000	10.000	10.000	10.000	10.000	10.000	10.000	10.000	10.000	10.000	10.000	10.000	10.000	10.000	10.000	8.602	6.416
Houston Pilots K - Shell Crude	10.000	10.000	10.000	10.000	10.000	10.000	10.000	10.000	10.000	10.000	10.000	10.000	10.000	10.000	10.000	10.000	10.000	10.000	10.000	10.000	10.000	10.000	10.000	10.000	10.000	10.000	10.000	10.000	10.000	10.000	10.000	10.000	10.000	10.000	9.069	6.698
Houston Pilots J - Lynchburg Ferries	10.000	10.000	10.000	10.000	10.000	10.000	10.000	10.000	10.000	10.000	10.000	10.000	10.000	10.000	10.000	10.000	10.000	10.000	10.000	10.000	10.000	10.000	10.000	10.000	10.000	10.000	10.000	10.000	10.000	10.000	10.000	10.000	10.000	10.000	9.102	6.729
Houston Pilots I - Exxon 3	10.000	10.000	10.000	10.000	10.000	10.000	10.000	10.000	10.000	10.000	10.000	10.000	10.000	10.000	10.000	10.000	10.000	10.000	10.000	10.000	10.000	10.000	10.000	10.000	10.000	10.000	10.000	10.000	10.000	10.000	10.000	10.000	10.000	10.000	9.813	7.458
Houston Pilots H - Morgans Point	10.000	10.000	10.000	10.000	10.000	10.000	10.000	10.000	10.000	10.000	10.000	10.000	10.000	10.000	10.000	10.000	10.000	10.000	10.000	10.000	10.000	10.000	10.000	10.000	10.000	10.000	10.000	10.000	10.000	10.000	10.000	10.000	10.000	10.000	10.000	8.596
Houston Pilots G - 75/76	10.000	10.000	10.000	10.000	10.000	10.000	10.000	10.000	10.000	10.000	10.000	10.000	10.000	10.000	10.000	10.000	10.000	10.000	10.000	10.000	10.000	10.000	10.000	10.000	10.000	10.000	10.000	10.000	10.000	10.000	10.000	10.000	10.000	10.000	10.000	9.673
Houston Pilots F - 63/64	10.000	10.000	10.000	10.000	10.000	10.000	10.000	10.000	10.000	10.000	10.000	10.000	10.000	10.000	10.000	10.000	10.000	10.000	10.000	10.000	10.000	10.000	10.000	10.000	10.000	10.000	10.000	10.000	10.000	10.000	10.000	10.000	10.000	10.000	10.000	10.000
Houston Pilots E - 51/52	10.000	10.000	10.000	10.000	10.000	10.000	10.000	10.000	10.000	10.000	10.000	10.000	10.000	10.000	10.000	10.000	10.000	10.000	10.000	10.000	10.000	10.000	10.000	10.000	10.000	10.000	10.000	10.000	10.000	10.000	10.000	10.000	10.000	10.000	10.000	10.000
Houston Pilots D - 37/38	10.000	10.000	10.000	10.000	10.000	10.000	10.000	10.000	10.000	10.000	10.000	10.000	10.000	10.000	10.000	10.000	10.000	10.000	10.000	10.000	10.000	10.000	10.000	10.000	10.000	10.000	10.000	10.000	10.000	10.000	10.000	10.000	10.000	10.000	10.000	10.000
Houston Pilots C - 25/26	10.000	10.000	10.000	10.000	10.000	10.000	10.000	10.000	10.000	10.000	10.000	10.000	10.000	10.000	10.000	10.000	10.000	10.000	10.000	10.000	10.000	10.000	10.000	10.000	10.000	10.000	10.000	10.000	10.000	10.000	10.000	10.000	10.000	10.000	10.000	10.000
Houston Pilots B - 11/12	10.000	10.000	10.000	10.000	10.000	10.000	10.000	10.000	10.000	10.000	10.000	10.000	10.000	10.000	10.000	10.000	10.000	10.000	10.000	10.000	10.000	10.000	10.000	10.000	10.000	10.000	10.000	10.000	10.000	10.000	10.000	10.000	10.000	10.000	10.000	10.000
Houston Pilots A - 1 & 2 Bravo	10.000	10.000	10.000	10.000	10.000	10.000	10.000	10.000	10.000	10.000	10.000	10.000	10.000	10.000	10.000	10.000	10.000	10.000	10.000	10.000	10.000	10.000	10.000	10.000	10.000	10.000	10.000	10.000	10.000	10.000	10.000	10.000	10.000	10.000	10.000	10.000

## Houston Pilots Extended Range Visibility Report



Normal



#### Sunday, 11/28/21

Not anticipating widespread fog for our stations on Sun, however, if the frontal boundary speeds up its exit in the morning, locations along and northwest of the HOU metro may have a slightly increased risk for patchy fog.

#### Monday, 11/29/21

Normal

Keeping an eye on fog potential with light winds and leftover moisture from Sunday's precip on Mon AM.

## Confidence

Above Below Normal Normal

# Confidence

#### Tuesday, 11/30/21

Fog at this distance is also possible next Tuesday, however it is still too far out for specifics. Given more cold front working through the area recently, fog chances will likely start to be on the rise.

# Daily Fog Chance Sunday AM Monday AM Possible Tuesday AM Possible

#### Confidence

Above Below Normal Normal

## Houston Pilots: Fri. 11/26/2021





#### **Forecast Discussion**

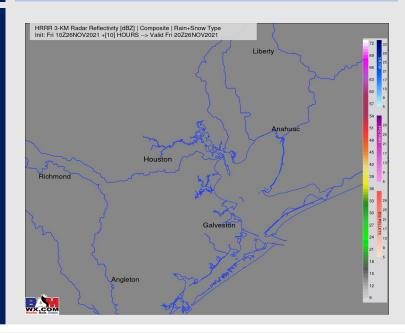
**Precip:** Anticipating dry conditions for our stations today.

Wind: Elevated winds from the NNE @ 20-25 MPH sustained timeframe with gusts 30-35 MPH possible at the boarding station continue through 9-11 AM. Winds slowly taper off after this period, 13-18 MPH sustained (gusts 15-20 MPH) by the noon-1PM timeframe, and 5-10 MPH sustained (gusts to 15 MPH) by sundown at the boarding station.

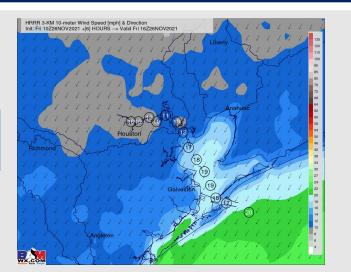
Temps: High temperatures today look to only get into the low 60s F.

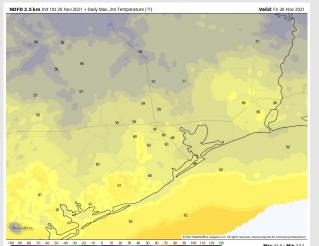
Visibility: Not anticipating fog for our stations today to tonight.

#### Sim Radar Snapshot: 2 PM CT



Wind Speed: 10 AM CT





High Temps Friday

## Houston Pilots: Sat. 11/27/2021





### **Forecast Discussion**

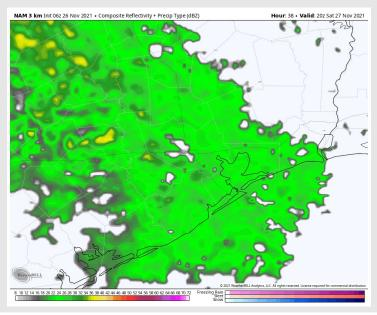
**Precip:** Saturday AM looks to start off drier before a wet afternoon (esp after 2pm) and evening when the next round of light rain works in.

Wind: Winds likely continue out of the NE at 8-13 MPH with gusts 13-18 MPH possible.

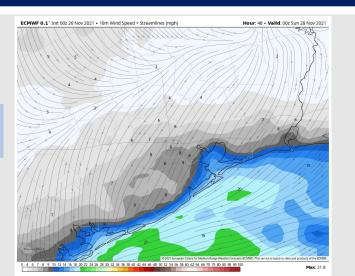
Temps: Highs look to reach the lower 60s F.

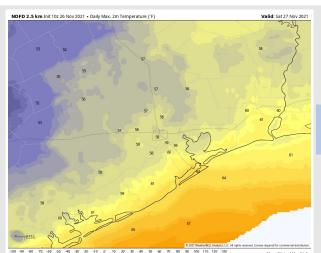
Visibility: Not anticipating fog at our stations.

#### Sim Radar Snapshot: 2 PM CT



Wind Speed 6 PM CT





High Temps

## Houston Pilots: Sun. 11/28/2021





### **Forecast Discussion**

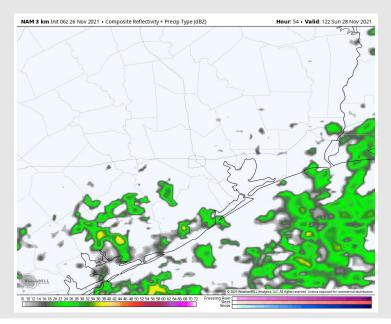
**Precip:** Right now seeing an overall departure of light rain from 6-8amCT Sunday AM; drier the remainder of the day.

Wind: Winds likely continue out of the N/NW at 8-13 MPH with gusts 15-20 MPH possible.

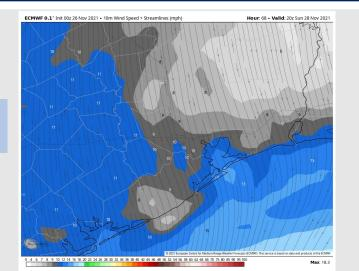
Temps: Highs look to reach the low to mid 60s F.

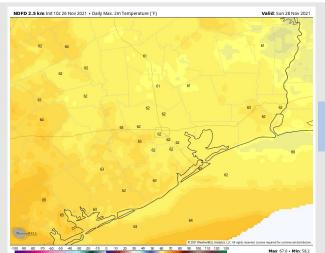
Visibility: Slightly increased chance for fog along and north / east of the HOU metro MON AM; lower confidence at this time.

#### Sim Radar Snapshot: 6 AM CT



Wind Speed 2 PM CT



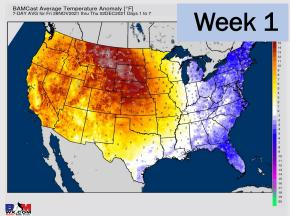


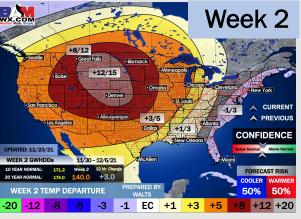
High Temps

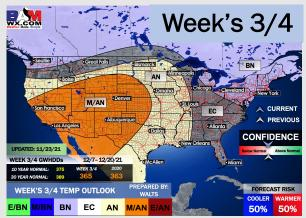
## Houston Pilots: 11/26/21



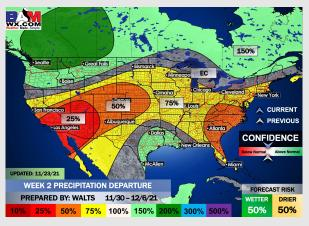


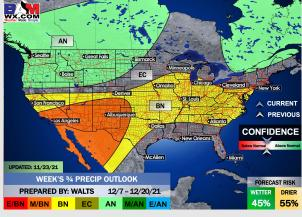












- Anticipating another round of rain starting Saturday PM and continuing through mid-day Sunday. Temps look to average out to near normal this week.
- > The week 2 timeframe is expected to have above normal temperatures and slightly above normal risks for precip.
- Right now, we are favoring slightly above normal risks for temperatures and near normal to slightly below normal risks for precip for the first half of December.